1 2 3 4	ARTHUR PUGSLEY, Bar No. 252200 MELISSA KELLY, Bar No. 300817 LOS ANGELES WATERKEEPER 120 Broadway, Suite 105 Santa Monica, CA 90401 (310) 394-6162
5 6	Attorneys for LOS ANGELES WATERKEEPER
7 8 9 10 11	DANIEL COOPER, Bar No. 153576 LAWYERS FOR CLEAN WATER, INC. 1004A O'Reilly Avenue San Francisco, CA 94129 (415) 440-6520 Attorney for LOS ANGELES WATERKEEPER
12	BECKY HAYAT, Bar No. 293986
13	NATURAL RESOURCES DEFENSE COUNCIL, INC. 1314 Second Street
14 15	Santa Monica, CA 90401 (310) 434-2300
16	Attorney for NATURAL RESOURCES DEFENSE COUNCIL, INC.
17	
18	STATE OF CALIFORNIA STATE WATER RESOURCES CONTROL BOARD
19	STATE WATER RESOURCES COLURED BOLIND
20	Petition of Natural Resources Defense Council Ond Los Angeles Weterkeaper for Paview of Los CALIFORNIA WATER CODE §13320
21	and Los Angeles Waterkeeper for Review of Los Angeles Regional Water Quality Board's PETITION FOR REVIEW OF LOS
22	September 7 Vote to Take No Further Action to Review Executive Officer's Approval of the OUALITY CONTROL BOARD'S
23	North Santa Monica Bay Enhanced Watershed) SEPTEMBER 7 VOTE TO TAKE NO
24	Management Program Pursuant to the L.A. County MS4 Permit Output Description: County MS4 Permit Description: County MS4 Permit Description: Descript
25) SANTA MONICA BAY ENHANCED) WATERSHED MANAGEMENT
26) WATERSTIED MANAGEMENT) PROGRAM PURSUANT TO THE L.A. COUNTY MS4 PERMIT
27	L.A. COUNTI MISTI ERIMIT
28	

In accordance with Section 13320 of the California Water Code and Section 2050 of Title 23 of the California Code of Regulations, Petitioners hereby petition the State Water Resources Control Board ("State Board" or "SWRCB") to review the September 7, 2016 vote of the Los Angeles Regional Water Quality Control Board (Regional Board) to take no further action to review the Executive Officer's April 19, 2016 approval of the North Santa Monica Bay Enhanced Watershed Management Program ("EWMP"). The April 19 approval is the subject of a previous Petition (SWRCB/OCC File No. A-2477) currently held in indefinite abeyance. This Petition is closely related to the first as both challenges concern the Executive Officer's April 19 EWMP approval. However, this Petition presents two new issues arising as a result of the September 7 hearing by the Regional Board. Petitioners request that to the extent possible, the SWRCB consolidate the review of the two Petitions.

1. NAMES, ADDRESSES, TELEPHONE NUMBERS, AND E-MAIL ADDRESSES OF THE PETITIONERS:

Los Angeles Waterkeeper 120 Broadway, Suite 105 Santa Monica, CA 90401

Attention: Arthur Pugsley, Esq. (arthur@lawaterkeeper.org)

Melissa Kelly, Esq. (melissa@lawaterkeeper.org)

(310) 394-6162

Natural Resources Defense Council, Inc.

1314 Second Street

Santa Monica, CA 90401

Attention: Becky Hayat, Esq. (bhayat@nrdc.org)

(310) 434-2300

2. THE SPECIFIC ACTION OR INACTION OF THE REGIONAL BOARD WHICH THE STATE BOARD IS REQUESTED TO REVIEW AND A COPY OF ANY ORDER OR RESOLUTION OF THE REGIONAL BOARD WHICH IS REFERRED TO IN THE PETITION:

Petitioners seek review of the Regional Board's September 7 vote to take no further action to review the Executive Officer's action to approve the North Santa Monica Bay EWMP pursuant to the 2012 MS4 Permit, effectively ratifying the Executive Officer's April 19 approval.

28

3. THE DATE ON WHICH THE REGIONAL BOARD ACTED OR REFUSED TO ACT OR ON WHICH THE REGIONAL BOARD WAS REQUESTED TO ACT:

September 7, 2016

4. A FULL AND COMPLETE STATEMENT OF THE REASONS THE ACTION OR FAILURE TO ACT WAS INAPPROPRIATE OR IMPROPER:

The first additional issue arising from the September 7 Regional Board proceeding is refusal by the Board to separate the staff attorney's function of advocating on behalf of staff (including participating in the staff presentation on September 7 whereby counsel defended the Executive Offficer's approval of the EWMP) from the role of advising the Regional Board on the legality and appropriateness of that same approval. The Regional Board convened the proceeding because Petitioners exercised their rights contained in the 2012 MS4 Permit to seek Regional Board review of the Executive Officer's delegated approval of any WMP or EWMP. (MS 4 Permit Part VI.A.6) This provision of the Permit thus creates a situation in which the Regional Board, at a public hearing, must pass judgement on a delegated staff decision. If the same staff attorney who advocates for a staff decision now also has the role of advising the Board Members on how, if at all, they should review that staff decision, a potential conflict of interest exists. The apparent conflict created by the combined staff attorney roles denied Petitioners their due process protections guaranteed under the California Constitution and is a violation of the Administrative Procedures Act. Petitioners contacted the Regional Board staff counsel prior to the hearing raising concerns about at least an appearance of conflict if the same attorney advocated for staff's approval of the EWMP while simultaneously advising the Regional Board in its capacity to review and potentially overturn that staff approval. The staff counsel requested that Petitioners put their concern in writing prior to the public comment deadline for the September 7 proceeding. Petitioners therefore filed a Request to Appoint Separate Counsel to the Regional Board, and on September 5, the Regional Board issued a written denial of Petitioners' Request. Petitioners orally objected to the denial on the record at the September 7 proceeding. Written communications between Petitioners and Regional Board staff regarding the staff attorney's appearance of conflict issue are included as Exhibits J, N, O, and Q.

The second issue arising from the September 7 proceeding is related to the first and involves the public notice and appropriate standard of review governing the September 7 proceeding. The Regional Board noticed the September 7 proceedings as a "meeting," not a hearing, and the noticed purpose was solely to decide whether to accept the Petition for full review on the merits at a later date. (Exhibit M.) The Regional Board staff used the meeting/hearing distinction (and a related distinction between Petitioners "appealing" the Executive Officer's approval versus requesting a "reconsideration" of a Regional Board action) as a justification for refusing to separate the potentially conflicting roles of its staff attorney. (Exhibit O.) Specifically, the Board's written denial of Petitioners' Request to Appoint Separate Counsel indicated that the September 7 proceeding would not be an adjudicative proceeding "because the Board will not taking evidence or issuing a decision regarding the Petition." (Exhibit Q.) However, regardless of what the Regional Board decided to call the September 7 proceeding –it quickly became apparent that the September 7 proceeding would adjudicate important legal rights, as the Board took evidence and issued a decision regarding the merits of the Petition. The staff's lengthy slide show presentation (which went well over the officially allotted time) presented evidence that purported to refute the merits of Petitioners' claims point by point and the Board ultimately sided with staff by denying review of the Petition altogether. That action clearly qualifies as "issuing a decision regarding the Petition" and thus the September 7 proceeding was not properly noticed.

At the beginning of the staff presentation, several Board Members expressed confusion over the nature of the proceedings, including whether the merits of the Petition were an appropriate topic and what standard of review governed the proceeding. One Board Member's view was that an "obvious mistake" standard should be the applicable standard of review, especially in situations where the Board is asked to review a staff action, which the Board has explicitly delegated to staff to perform. There were mixed responses to this Board Member's articulation of an "obvious mistake" standard, including one Board Member's clear disagreement. As a result, it remains unclear what standard of review Board Members applied. Because the September 7 "meeting" functioned as an improperly noticed hearing that allowed the Board Members to address the merits of the Petition, the standard of review contained in Cal. Water Code section 13320 should have

been the governing standard.¹ Clarification from the State Board would greatly aid in reducing similar confusion if in the future, programs akin to the LA MS4 Permit's EWMPs are appealed to other Regional Boards pursuant to the MS4 Permit.

In addition, since the Regional Board actually did address the merits of the Petition, but voted to take no further action to review the challenged approval by the Executive Officer, all of Petitioners' substantive claims originally made in SWRCB/OCC File No. A-2477 are still relevant and have not been adequately addressed.

5. THE MANNER IN WHICH THE PETITIONERS ARE AGGRIEVED:

Petitioners are non-profit, environmental organizations that have a direct interest in protecting the quality of Los Angeles County's aquatic resources, including Santa Monica Bay, the portion of the Bay designated as an Area of Special Biological Significance between Laguna Point and Latigo Point ("ASBS 24"), and other Los Angeles area waters, as well as the health of beachgoers and other users. NRDC is a non-profit organization whose purpose is to safeguard the Earth: its people, its plants and animals, and the natural systems on which all life depends. NRDC represents approximately 70,100 members in California, approximately 14,029 of whom reside in Los Angeles County. Los Angeles Waterkeeper is a non-profit organization dedicated to the preservation, protection, and defense of the coastal and inland surface and ground waters of Los Angeles County from all sources of pollution and degradation. Los Angeles Waterkeeper represents approximately 3,000 members who live and/or recreate in and around the Los Angeles area, including the City of Malibu and adjacent unincorporated areas of Los Angeles County.

¹ "Upon finding that the action of the regional board, or the failure of the regional board to act, was inappropriate or improper, the state board may direct that the appropriate action be taken by the regional board, refer the matter to any other state agency having jurisdiction, take the appropriate action itself, or take any combination of those actions." Cal. Water Code § 13320. In reviewing the Executive Officer's action pursuant to either the Permit process or Water Code section 13320, the Board must exercise its independent judgment as to whether the action was reasonable and in order to uphold the action, the Board must find that the action was based on substantial evidence. See State Water Resources Control Board, *In the Matter of the Petition of Stinnes-Western Chemical Corporation*, September 18, 1986, at 11.

Petitioners have members who regularly use and enjoy waters in the Los Angeles region that are affected by the discharges authorized by the 2012 MS4 Permit. Those members depend on clean water for a variety of sustenance-related, recreational, aesthetic, educational, and scientific purposes, including drinking, hiking, fishing, swimming, boating, wildlife observation, scientific research, photography, nature study, and aesthetic appreciation. Petitioners' members are impacted by polluted stormwater runoff and its resulting health impacts, particularly by beach closures that restrict the ability of residents and visitors in Los Angeles County to use the beach and local waters for recreation and other purposes.

Petitioners' members are aggrieved by the September 7 vote of the Regional Board because such action is an obstruction to achieving the MS4 Permit's ultimate goal of meeting Water Quality Standards ("WQS"), as required by the Clean Water Act and Porter-Cologne Water Quality Act. Specifically, the vote effectively ratifies the Executive Officer's April 19 approval of the North Santa Monica Bay EWMP. As explained in the previously submitted May 2016 Petition, the Executive Officer's approval has enormous consequences for Los Angeles County residents and Petitioners' members. The North Santa Monica Bay EWMP is unique in that its geographical scope includes ASBS 24, which requires special protection of species and/or biological communities. The Water Quality Control Plan for Ocean Waters of California ("Ocean Plan") prohibits all discharge of waste to ASBSs, subject to narrow exceptions articulated in State Board Resolution 2012-0012 (the "ASBS Exception")(Exhibit F). The County and Malibu applied for and were granted an ASBS exception in 2012, which requires them to abide by the ASBS Exception's conditions.

Unfortunately, the North Santa Monica Bay EWMP fails to protect ASBS 24 and to comply with the 2012 MS4 Permit and ASBS Exception. Before an EWMP can be approved, the Permit requires that it contain a Reasonable Assurance Analysis (RAA) calibrated with available data, and apply relevant water quality standards. (Exhibit A, Exhibit F.) Unfortunately, the EWMP fails on both counts.

The EWMP claims no discharge data is available to input into the RAA used in preparing the EWMP, and instead bases its modeling on general land use data. The claim that data is

unavailable is clearly wrong. Data has been collected on discharges into the ASBS since at least 2008. (Exhibit H.) In the case of 2013/2014 stormwater data, the Permittees themselves collected the data and attached it as an appendix to the EWMP. In addition, the EWMP fails to incorporate the standards and requirements in the Ocean Plan or the ASBS Exception, relying instead on the less protective standards from the Santa Monica Bay Beaches Bacteria TMDL. Approving the North Santa Monica Bay EWMP despite its failure to calibrate modeling with all relevant and readily available data and to apply all applicable water quality standards equates to a failure to adequately control discharges into ASBS 24. Failure to adequately control discharges risks continued degradation of water quality in ASBS 24. Monitoring data collected by the County and City of Malibu show exceedances of Ocean Plan Instantaneous Limits for ammonia, cadmium, chromium, copper, lead, nickel, and zinc. Both the Regional and State Board have defined the EWMPs as the means by which compliance with WQSs is determined. By effectively ratifying the approval of the deficient EWMP, however, the Regional Board is allowing Permittees to defer compliance with applicable WQSs, resulting in ongoing negative impacts to water quality in North Santa Monica Bay and ASBS 24.

All of these documented facts demonstrate the considerable negative impact on Petitioners' members and the water quality impairment that continues today as a result of the Regional Board's action on September 7 to take no further action with respect to the Executive Officer's approval of the EWMP.

6. THE SPECIFIC ACTION BY THE REGIONAL OR STATE BOARD WHICH PETITIONERS REQUEST:

Petitioners seek an order by the State Board that:

Vacates the Regional Board vote taken at the September 7 proceeding; invalidates the Regional Board Executive Officer's April 19, 2016 final approval of the North Santa Monica Bay EWMP; and remands the matter to the Regional Board with instructions for staff to require compliance with Permit requirements.

7. A STATEMENT IN SUPPORT OF LEGAL ISSUES RAISED IN THE PETITION:

See Section 4 above, including attached exhibits, and the attached memorandum of points and authorities in support of this petition.

1 2 **PROOF OF SERVICE** 3 I am employed in the County of Los Angeles, State of California. I am over the age of 18 and not a party to the within action. My business address is: 1314 Second Street, Santa Monica, 4 California 90401. 5 On [date], I served the within documents described as PETITION FOR [name] on the 6 following interested parties in said action by placing a true copy thereof in the United States mail enclosed in a sealed envelope with postage prepaid, addressed as follows: 7 Renee Purdy, Section Chief Adrianna Crowl, Staff Services Analyst 8 California Regional Water Quality State Water Resources Control Board 9 Control Board, Los Angeles Region Office of Chief Counsel 320 West 4th Street, Suite 200 P.O. Box 100 10 Los Angeles, CA 90013 Sacramento, CA 95814 11 12 I am "readily familiar" with the firm's practice of collection and processing 13 correspondence for mailing. It is deposited with U.S. postal service on that same day in the ordinary course of business. I am aware that on motion of party served, service is presumed 14 invalid if postal cancellation date or postage meter date is more than 1 day after date of deposit for 15 mailing in affidavit. 16 I declare under penalty of perjury under the laws of the State of California that the foregoing is true and correct. 17 18 Executed on 7 October 2017, at Santa Monica, California. 19 20 **Arthur Pugsley** 21 22 23 24 25 26 27 28

1 2 3 4	ARTHUR PUGSLEY, Bar No. 252200 MELISSA KELLY, Bar No. 300817 LOS ANGELES WATERKEEPER 120 Broadway, Suite 105 Santa Monica, CA 90401 (310) 394-6162
5	DANIEL COOPER, Bar No. 153576 LAWYERS FOR CLEAN WATER, INC. 1004A O'Reilly Avenue
6 7	San Francisco, CA 94129 (415) 440-6520
8	Attorneys for LOS ANGELES WATERKEEPER
9	
10	BECKY HAYAT, Bar No. 293986 NATURAL RESOURCES DEFENSE COUNCIL, INC. 1314 Second Street
11	Santa Monica, CA 90401 (310) 434-2300
12	
13	Attorney for NATURAL RESOURCES DEFENSE COUNCIL, INC.
14	
15	
16	STATE OF CALIFORNIA STATE WATER RESOURCES CONTROL BOARD
17	
18	Petition of Los Angeles Waterkeeper and NRDC) MEMORANDUM OF POINTS AND
19	for Review by the State Water Resources Control AUTHORITIES IN SUPPORT OF DETITION FOR REVIEW OF LOS
20	Board of the Regional Board's September 7 Vote to Take No Further Action Regarding Executive CUALITY CONTROL BOARD VOTE
21	Officer Approval of North Santa Monica Bay ON SEPTEMBER 7 TO TAKE NO
22	Pursuant to the Los Angeles County Municipal TO EXECUTIVE OFFICER APPROVAL OF NORTH SANTA
23	Separate Storm Sewer System Permit, NPDES Permit No. CAS004001; Order No. R4-2012- TATRICAL TO THE LACTOR TO THE SHATE OF
24	0175 as amended by State Water Board Order
25	WQ 2015-0075
26	
27	

I. INTRODUCTION

This Petition for Review seeks to correct both procedural and substantive flaws in the Los Angeles Regional Water Quality Control Board's ("Regional Board") approval of the North Santa Monica Bay Enhanced Watershed Management Program ("EWMP") prepared by Los Angeles County, the Los Angeles County Flood Control District ("County"), and the City of Malibu pursuant to the 2012 Los Angeles County Municipal Separate Storm Sewer System ("MS4") Permit (NPDES No. CAS 004001) ("2012 MS4 Permit" or "Permit").

First, Petitioners challenge the Regional Board's failure to comply with the Administrative Procedure Act ("APA") by not providing a fair hearing reviewing the Executive Officer's approval of the EWMP. Allowing staff counsel to both defend staff's approval, while representing the Regional Board in reviewing that approval, undermined the "neutral arbiter" function of the Regional Board, and resulted in confusion as to the applicable standard of review, thus denying Petitioners a fair administrative hearing.

Second, Petitioners seek review of the Regional Board's September 7 effective ratification of the Executive Officer's April 19 approval of the North Santa Monica Bay EWMP. The North Santa Monica Bay EWMP is deficient because it fails to consider relevant stormwater and non-stormwater data, fails to apply the applicable standards to stormwater discharges, and fails to apply a prohibition on non-stormwater discharges. The North Santa Monica Bay EWMP requires particular attention, because it addresses discharges to the Laguna Point to Latigo Point Area of Special Biological Significance ("ASBS 24"). Yet the EWMP effectively ignores the requirements of the Ocean Plan and ASBS Exception for discharges to ASBS 24 for at least four reasons:

1) The EWMP fails to utilize relevant stormwater data for discharges to ASBS 24 generated by the permittees;

¹ Areas of Special Biological Significance ("ASBS") are zones with special habitats, species or biological communities— coastal ecosystem jewels. Consequently, the Water Quality Control Plan for Ocean Waters

communities— coastal ecosystem jewels. Consequently, the Water Quality Control Plan for Ocean Waters of California ("Ocean Plan") prohibits all discharge of waste to the ASBS—subject to a narrow exception via a State Board resolution—which authorizes discharges only under specific conditions (State Water Resources Control Board, 2012) ("ASBS Exception" or "Exception").

- 2) The EWMP fails to consider non-stormwater discharge data for ASBS 24 generated by the permittees;
- 3) The EWMP fails to apply ASBS Exception standards to stormwater discharges to ASBS 24; and
- 4) The EWMP fails to apply the ASBS Exception's prohibition against nonstormwater discharges.

For these reasons, the Executive Officer's May 19 approval of the EWMP and the Regional Board's September 7 vote to decline to review and/or overrule that approval was an abuse of discretion, inappropriate and improper, not based on substantial evidence, contrary to law, and therefore must be overturned.

II. REGULATORY BACKGROUND

A. LA County MS4 Permit and the North Santa Monica Bay EWMP

Pursuant to the 2012 MS4 Permit, the County and Malibu elected to comply with Permit requirements by developing and implementing an EWMP. In developing the EWMP, the Permit requires that the dischargers conduct a Reasonable Assurance Analysis ("RAA"), which is a modeling exercise to identify Best Management Practices ("BMPs") sufficient to achieve compliance with applicable standards. The Permit states:

The objective of the RAA shall be to demonstrate the ability of Watershed Management Programs and EWMPs to ensure that Permittees' MS4 discharges achieve applicable water quality based effluent limitations and do not cause or contribute to exceedances of receiving water limitations.

MS4 Permit at 65. (Exhibit A, Excerpts from MS4 Permit.)

The Permit sets minimum standards for the RAA:

Permittees shall conduct a Reasonable Assurance Analysis for each water body-pollutant combination addressed by the Watershed Management Program. A Reasonable Assurance Analysis (RAA) shall be quantitative and performed using a peer-reviewed model in the public domain. Models to be considered for the RAA, without exclusion, are the Watershed Management Modeling System (WMMS), Hydrologic Simulation Program-FORTRAN (HSPF), and the Structural BMP Prioritization and Analysis Tool (SBPAT). The RAA shall commence with assembly of all available, relevant subwatershed data collected within the

NSMB EWMP PETITION FOR REVIEW

last 10 years, including land use and pollutant loading data, establishment of quality assurance/quality control (QA/QC) criteria, QA/QC checks of the data, and identification of the data set meeting the criteria for use in the analysis.

Id. at 65 (emphasis added).

In June 2015, the County and Malibu submitted a draft EWMP for the North Santa Monica Bay watershed, which includes ASBS 24. The EWMP failed to use any stormwater discharge or receiving water sampling data, stating that "no MS4 discharge monitoring data were available at the time of this assessment." North Santa Monica Bay EWMP at 43 (Exhibit B, Excerpts from North Santa Monica Bay EWMP.) Similarly, the RAA for dry weather discharges considers no data, and instead proposes a screening of outfalls for dry weather discharges to be completed by December of 2017, and starting 180 days later, for the dischargers to "strive to eliminate, divert, or treat significant non-stormwater discharges that are unauthorized and determined to be causing or contributing to RWL/WQBEL exceedances." *Id.* at 69. Finally, for all ocean discharges, the RAA and EWMP consider and apply the Santa Monica Bay Beaches Bacteria TMDL standards *only*, which does not offer the heightened protections necessary for ASBS 24 as the ASBS standards. *Id.* at ES-7.

On August 31, 2015, Petitioners commented on the draft EWMP, pointing out the failure to incorporate ASBS protections and the lack of consideration of existing and available monitoring data. *See* EWMP Comment Letter of L.A. Waterkeeper, Natural Resources Defense Council, and Heal the Bay at 19-20 (Exhibit C, Comment letter from Environmental Groups on Draft EWMP, dated August 31, 2015.) On April 7, 2016, the County and Malibu submitted a final EWMP. To address compliance with the Ocean Plan, and its standards and prohibitions for discharges to ASBS 24, the final EWMP merely states that its findings are consistent with a 2014 draft Compliance Plan for discharges to ASBS 24—also generated by the County and Malibu—which concludes that no additional measures are necessary to protect ASBS 24. North Santa Monica Bay EWMP at 6 (Exhibit B.) The ASBS Compliance Plan (discussed below) is attached to the EWMP as Appendix D. On April 19, 2016, the Regional Board Executive Officer approved the EWMP, but without addressing any of the ASBS-related deficiencies. Regional Board North Santa Monica Bay EWMP Approval Letter (April 19, 2016) ("Regional Board Approval") (Exhibit D, Regional

-
2
3
4
5
6
7
8
9
10
11
12
13
14
15
16
17
18
19
20
21
22
23
24
25

27

28

Board Executive Officer's Approval Letter for North Santa Monica Bay EWMP, dated April 19, 2016.) Specifically responding to Petitioners' comment that the EWMP fails to consider ASBS data or ASBS discharge standards, Regional Board staff wrote:

Finally, based on review of the draft EWMP, the Los Angeles Water Board determined that applicable water quality standards were referenced and appropriate monitoring data were reviewed, including those data presented in the ASBS Compliance Plan, which as noted above, is incorporated by reference into the revised EWMP.

Response to Written Comments, North Santa Monica Bay Draft EWMP, at 29-30 (Regional Board, May 12, 2016) ("Response to Comments") (Exhibit E, Regional Board Staff Response to Environmental Groups Comments, dated May 12, 2016.)

B. ASBS Exception

1. Required Incorporation of Exception Terms into NPDES Permits

State Board Resolution No. 2012-0012 allows discharges of waste into the ASBS if:

- a. The discharges are covered under an appropriate authorization to discharge waste to the ASBS, such as an NPDES permit and/or waste discharge requirements;
- b. The authorization incorporates all of the Special Protections, contained in Attachment B to this resolution, which are applicable to the discharge; and
- c. Only storm water and nonpoint source waste discharges by the applicants listed in Attachment A to this resolution are covered by this resolution. All other waste discharges to ASBS are prohibited, unless they are covered by a separate, applicable Ocean Plan exception.

ASBS Exception at 3. (Exhibit F, ASBS Exception, SWRCB Resolution No.2012-0012.)

Thus, any NPDES permit, such as the 2012 MS4 Permit, can authorize discharges to the ASBS *but only* where the ASBS Exception requirements are *incorporated* into the NPDES permit terms and requirements.

2. ASBS Exception Standards and Prohibitions

a. Stormwater

The ASBS Exception prohibits discharges of stormwater to the ASBS, unless in compliance with the requirements of the Exception. Specifically, discharge of stormwater is allowed only when:

The discharges:

1	
2	
3	
4	
5	
6	
7	
8	
9	
10	
11	
12	
13	
14	
15	
16	
17	
18	
19	
20	
21	
22	
23	
24	
25	
26	
27	

- (i) Are essential for flood control or slope stability, including roof, landscape, road, and parking lot drainage;
- (ii) Are designed to prevent soil erosion;
- (iii) Occur only during wet weather;
- (iv) Are composed of only storm water runoff.

Discharges composed of storm water runoff shall not alter natural ocean water quality in an ASBS.

ASBS Exception at Att. B, A.1.E. (Exhibit F.)

Thus, even where discharges to the ASBS fit into these narrow categories, discharges that alter natural ocean water quality in the ASBS are prohibited. The Exception requires sampling to determine whether natural ocean water quality in the ASBS is being altered by the discharges:

If the initial results of post-storm receiving water quality testing indicate levels higher than the 85th percentile threshold of reference water quality data and the pre-storm receiving water levels, then the discharger must re-sample the receiving water pre- and post-storm. If after re-sampling the post-storm levels are still higher than the 85th percentile threshold of reference water quality data and the pre-storm receiving water levels, for any constituent, then natural ocean water quality is exceeded.

Id. at Att. B, B.3.E. (Exhibit F.)

b. Non-Stormwater Discharges

The Exception does not allow non-stormwater discharges, except for six limited categories of dry weather discharges:

- 1) Discharges associated with emergency fire fighting operations.
- 2) Foundation and footing drains.
- 3) Water from crawl space or basement pumps.
- 4) Hillside dewatering.
- 5) Naturally occurring groundwater seepage via a storm drain.
- Non-anthropogenic flows from naturally occurring stream via a culvert or storm drain, as long as there are no contributions of anthropogenic runoff.

ASBS Exception at Att. B, I.A.1.e. (Exhibit F.)

In all events, these authorized non-stormwater discharges cannot cause or contribute to violations of Ocean Plan objectives or contribute to alterations of natural ocean water quality. *Id.* Compliance with the non-stormwater prohibition was required immediately upon adoption of the ASBS Exception in 2012. *Id.* at Att. B, I.A.3.a. (Exhibit F.)

3. ASBS Compliance Plan and Pollution Prevention Plan²

The Exception provides six years to achieve compliance with the stormwater discharge prohibitions. ASBS Exception at Att. B, I.A.3.e. (Exhibit F.) To implement pollution controls on this compliance schedule, the dischargers had to develop and submit a draft Compliance Plan by September 2013. *Id.* at Att. B, A.3.b. The Compliance Plan must include a strategy to comply with all special conditions, including maintaining natural ocean water quality. *Id.* at Att. B, I.A.3.b; I.A.2, 2.d., and 2.g. (Exhibit F.) The Exception specifically requires that the Compliance Plan include:

BMPs to control storm water runoff discharges (at the end-of-pipe) during a design storm [that] shall be designed to achieve on average:

Table B Instantaneous Maximum Water Quality Objectives in Chapter II of the Ocean Plan; or

A 90% reduction in pollutant loading during storm events, for the applicant's total discharges.

Id. at Att. B, I.A.2.d.(1)-(2). (Exhibit F.)

Where receiving water monitoring indicates that storm water runoff is causing or contributing to alteration of natural ocean water quality, the County and Malibu are required to submit an additional report within 30 days of receiving the results. *Id.* at Att. B, I.A.2.h. (Exhibit F.) The report must:

- 1) identify the constituents in storm water altering natural water quality and the source of the constituents;
- 2) describe BMPs in place, proposed in SWMPs for future implementation, and any additional BMPs to prevent alteration of natural water quality; and
- 3) provide an implementation schedule.

Id. at Att. B, I.A.2.d. (Exhibit F.)

² In their ASBS submissions, the County and Malibu inappropriately divided their plans into Compliance Plans (point source) and Pollution Prevention Plans (non-point source) based on pipe size (18 inches). While all pipes are point sources for purposes of the ASBS Exception and the Clean Water Act, for purposes of this Petition, the Compliance Plan and Pollution Prevention Plan are referred to collectively "Compliance Plan."

meet the special conditions, and ultimately be included in the County and Malibu's EWMP submitted pursuant to the MS4 Permit. *Id.* at Att. B, I.A.3.b. (Exhibit F.) Further, a Compliance Plan must "describe the measures by which all non-authorized non-storm water runoff (e.g., dry weather flows) has been eliminated." *Id.* at I.A.2.b. (Exhibit F.) Dischargers were required to submit a final Compliance Plan by September 2015, and where NPDES permits issued by Regional Boards authorize discharges to the ASBS, the draft and final Compliance Plans are subject to approval by the Executive Officer of the Regional Board, and incorporation into those NPDES permits. *Id.* at I.2. (Exhibit F.)

The Compliance Plan must describe a time schedule to implement structural controls to

4. LA County and Malibu Draft Compliance Plan Monitoring

a. Stormwater Discharge Data

LA County and Malibu collected substantial stormwater discharge data in the ASBS to meet ASBS Exception requirements. After being granted a one-year extension based on the drought, the County and Malibu submitted a draft Compliance Plan in September 2014. Draft Compliance Plan, Cover Page (Exhibit G, ASBS 24 Draft Compliance Plan, dated Sept. 20, 2014.) A copy of the draft Compliance Plan is attached to the North Santa Monica Bay EWMP as Appendix D. The draft Compliance Plan includes some, but not all of the sampling required by the ASBS Exception. The draft Compliance Plan includes sampling to evaluate alteration of natural ocean water quality by discharges to ASBS 24 primarily at one location, S02. Samples at S02 were collected both at the discharge point of a 36-inch storm drain and in the receiving water at Escondido Beach. *Id.* at ES-4. A single discharge event in 2013 was sampled at S01, at a 60 inch storm drain at Zuma Beach. S02 was sampled during storm events on February 19 and March 8, 2013, and February 28, 2014. S01 was also sampled on February 28, 2014. *Id.* at 61-70.³ Using the analysis required by the ASBS Exception, the draft Compliance Plan reports that stormwater

³ This sampling scheme itself violates the Exception's monitoring requirement that three samples must be collected during "each storm season." *See* Exhibit F, ASBS Exception Att. B. at IV.B.2.b. February 2013 and February 2014 are different storm seasons. *See also* Exhibit I (SWRCB Comments on Draft ASBS 24 Compliance Plan, dated March 17, 2015.)

discharges from S01 and S02 contributed to alteration of natural ocean water quality for selenium, total PAH, and mercury. *Id.* at 67-69.

The County and Malibu also conducted end of pipe monitoring in 2013 and early 2014 at 21 outfalls to the ASBS, with smaller outfall samples analyzed for a limited range of constituents. *Id.* at 71-75. In these samples, the County and Malibu reported repeated exceedances of Ocean Plan Instantaneous Maximum limits, including ammonia, cadmium, chromium, copper, lead, nickel, zinc, and high concentrations of PAH, pyrethroids, and TSS. *Id.* Further, the County and Malibu collected and submitted to the State Board end of pipe monitoring data in ASBS 24 as part of their original ASBS Exception application. This data also documented elevated concentrations of copper, chromium, and PAH, and the State Board confirmed exceedances of Ocean Plan standards of these parameters, as well as acute and chronic toxicity, in discharges to ASBS 24. *See Program Final Environmental Impact Report, Exception to the California Ocean Plan for ASBS Discharge Prohibition for Storm Water and Non-Point Source Discharges, with Special Protections* (State Water Resources Control Board, Feb 21, 2012). (Exhibit H, Excerpts from ASBS Exception EIR, dated February 21, 2012.)

b. Non-Stormwater Discharge Data

Similarly, the County and Malibu collected substantial data on non-stormwater discharges to the ASBS. Pursuant to ASBS Exception requirements, the County and Malibu conducted inspections for dry weather discharges during January, February, March and April of 2012, and February, March, May and July of 2013. Draft ASBS 24 Compliance Plan at 50-51, Table 3-3 and 3-4. (Exhibit G.) The County and Malibu inspected 13⁴ outfalls, and observed dry weather discharges on 73⁵ occasions during these inspections, many of them repeat discharges. Some, but not all, of these discharges are characterized as "Hillside dewatering," or "Natural stream," but the plan provides no data to support these characterizations, nor does it categorize any of the

⁴ Regional Board staff argue that the County and Malibu inspected 31 rather than 13 outfalls. Ex. __at 12.

⁵ This total includes non-stormwater discharges from 10 outfalls that the Compliance Plan identifies as "ownership unknown." Exhibit G, Draft ASBS 24 Compliance Plan at 19.

NSMB EWMP PETITION FOR REVIEW

discharges as permitted or unpermitted. The draft Compliance Plan also distinguishes, without basis, between discharges that land on the beach in ASBS 24, and those that flow to the surf line. *Id.* at 49.

III. PROCEDURAL BACKGROUND

A. L.A. Waterkeeper and State Board Comments on the ASBS Compliance Plan

Both citizen stakeholders and the State Board raised concerns about the draft Compliance Plan. In January 2015, L.A. Waterkeeper commented to the State Board on the deficiencies of the draft Compliance Plan, and sent courtesy copies to the County and Malibu. (Exhibit C, Attachment B.) On March 17, 2015, State Board staff commented on the draft Compliance Plan. (Exhibit I, SWRCB Comments on Draft ASBS 24 Compliance Plan.) State Board staff noted alteration of natural ocean water quality by ASBS discharges, and required additional sampling and a description of structural BMPs to abate the pollution. *Id.* at 1-2. Staff further noted that the draft Compliance Plan's distinction between non-stormwater discharges reaching surf and those not reaching surf was irrelevant, and that the draft Compliance Plan did not document that non-stormwater discharges would be eliminated, or how measures to eliminate discharges would be maintained over time. Staff required correction to both these gaps. *Id.* at 2-3. Finally, State Board staff required, consistent with the extended ASBS Exception deadline, submission of a final Compliance Plan containing the corrections by September 20, 2015. *Id.* at 3.

To date no final Compliance Plan has been approved by either the Regional Board or State Board. See North Santa Monica Bay EWMP at Appendix D; see also http://www.waterboards.ca.gov/water_issues/programs/ocean/asbs_general_exception.shtml

B. Petitioners' Comments on the North Santa Monica Bay EWMP

Petitioners submitted written comments on the North Santa Monica Bay EWMP and several others on August 31, 2015. Petitioners presented testimony at Regional Board workshops on the draft EWMP on July 9, 2015 and November 5, 2015 and the revised EWMP on March 3, 2016. As relevant here, Petitioners commented, both in writing and orally, on the failure of the

EWMP to: 1) consider relevant stormwater and non-stormwater discharge data; 2) failure to apply the correct standards for discharges into ASBS; and 3) failure to apply the prohibition on non-stormwater discharges. (Exhibit C.)

C. Petitioners' Petition for Review of EWMP Approval

On May 19, 2016 Petitioners filed a petition with the Regional Board pursuant to Permit section VI.A.6 seeking review of the Executive Officer's April 19, 2016 approval of the North Santa Monica Bay EWMP. (Exhibit K, Petition by Los Angeles Waterkeeper and Natural Resources Defense Council, dated May 19, 2016.) At the same time, Petitioners filed a petition with the State Board, pursuant to California Water Code Section 13320 and 23 Cal. Code Regs. Section 2050, seeking review of the same Executive Officer action. *Id.* On July 19, 2016, the Regional Board issued a Notice that it would consider whether to review the merits of the Petition at a meeting scheduled for September 8, 2016. (Exhibit M, Regional Board Notice of September 8, 2016 Meeting Regarding May 19 Petition.)

D. Petitioners' Request to Appoint Separate Counsel

On July 26, 2016, L.A. Waterkeeper Staff Attorney Arthur Pugsley sent an e-mail to Regional Board's Staff Counsel Jennifer Fordyce asking several questions regarding the September 7 meeting, including whether the Regional Board intended to retain separate counsel to assure that legal advice to the Regional Board would reflect the difference—and possible actual or apparent conflict—between advice regarding the Regional Board's adjudicatory function in deciding whether to review the merits of the Petition and legal arguments made in support of the staff's approval of the EWMP. (Exhibit N, E-mail from Arthur Pugsley to Jennifer Fordyce, dated July 26, 2016.)

On July 29, 2016, Regional Board Staff Counsel Jennifer Fordyce in the Office of Chief Counsel responded to Mr. Pugsley's inquiries, and confirmed that the Regional Board had no

⁶ The Regional Board subsequently sent a revised notice changing the date to September 7 and the location from Los Angeles to Agoura Hills.

intention of providing multiple counsel at the September 7 meeting. (Exhibit O, E-mail Reply from Jennifer Fordyce to Arthur Pugsley, dated July 29, 2016.) Specifically, Ms. Fordyce wrote:

There will not be separate legal counsel for the Board and for staff. There is no requirement that the Board separate functions in order for it to review its Executive Officer's action. As noted above, the Regional Board is not required to hold an evidentiary hearing and the proceeding(s) on the petition are not subject to Chapter 4.5 of the Administrative Procedure Act. Further, Regional Board staff will not have an investigative, prosecutorial, or advocacy role. Regional Board staff will be not be advocating or recommending the Board take a particular action. Like the proceeding on the Regional Board's review of the petition on the WMPs, Regional Board staff's role will be limited to explaining the basis for the Executive Officer's action to approve the EWMP. And Regional Board counsel will advise the Board on its various options. It is entirely up to the Board whether it chooses to review the petition or not. Neither Regional Board staff nor counsel will be advocating one way or the other.

(Exhibit O.)

Thus, Ms. Fordyce asserted that she may properly represent both Regional Board staff and the Regional Board itself because:

- 1) The public forum before the Regional Board was a "meeting" rather than a hearing;
- 2) No evidentiary hearing was required to determine whether to review the EWMP, and thus the APA does not apply;
- Regional Board staff would take no position on the Petition, instead merely "explaining" the basis for the Executive Officer's approval of the EWMP;
- 4) Counsel will only "advise" the Regional Board on its options.
 Ms. Fordyce also advised Mr. Pugsley that if Petitioners wished to object to the lack of proposed separation of staff attorney functions, objections should be lodged by August 18, 2016 to ensure that the objections could be addressed in the staff response to the Petition, which would be released by August 29, 2016.

Petitioners submitted a Request to Appoint Separate Counsel on August 18, 2016. (Exhibit J, Petitioners' Request to Appoint Separate Counsel, dated August 18, 2016.) The Request explained why Petitioners' due process rights would be violated if no changes are made to the format of the September 7 Regional Board proceeding in which the same staff counsel would

represent staff and defend their decision and simultaneously represent the Regional Board and advise them on how to review that same decision. The Regional Board denied Petitioners' Request in a letter, dated September 6, 2016. (Exhibit Q, Regional Board Chair Letter to Petitioners Denying Request to Appoint Separate Counsel, dated September 6, 2016.)

D. Hearing on Approval of the North Santa Monica Bay EWMP.

On September 7, 2016 the Regional Board held a hearing to "consider whether to consider" Petitioners' challenge to staff's approval of the North Santa Monica Bay EWMP. Petitioners presented testimony at that proceeding objecting to the lack of separation between potentially conflicting staff attorney roles, and summarizing the substantive points in Petitioners' May 19 Petition. Regional Board staff provided substantive testimony and exhibits defending the adequacy of the North Santa Monica Bay EWMP, and responding to Petitioners' arguments.

Ultimately the Regional Board declined to provide separate counsel, and after considering the legal and factual arguments relating to the Petitioners' challenge, declined to "consider" that challenge.

IV. STANDARD OF REVIEW

Petitioners seek State Board review under California Water Code § 13320, which states, "Upon finding that the action of the regional board, or the failure of the regional board to act, was inappropriate or improper, the state board may direct that the appropriate action be taken by the regional board, refer the matter to any other state agency having jurisdiction, take the appropriate action itself, or take any combination of those actions." In reviewing the Executive Officer's action pursuant to either the Permit process or Water Code § 13320, the Board must exercise its independent judgment as to whether the action was reasonable and in order to uphold the action, the Board must find that the action was based on substantial evidence. *See* State Water Resources Control Board, *In the Matter of the Petition of Stinnes-Western Chemical Corporation*, September 18, 1986, at 11.

Agency actions, such as approval of the EWMP, must be supported by findings. See Environmental Protection Information Center v. California Dept. of Forestry & Fire Protection

(2008) 44 Cal. 4th 459, 520-521 ("EPIC") (citing Topanga Assn. for a Scenic Community v. County of Los Angeles, 11 Cal.3d at 518-522). The record supporting the decision "must set forth findings that bridge the analytical gap between the raw evidence and ultimate decision" to survive a challenge alleging an abuse of discretion. See Topanga, 11 Cal.3d at 514-516. Further, findings must provide "the analytic route [it] traveled from evidence to action" to satisfy this requirement, so as to allow the reviewing court to satisfy its duty to "compare the evidence and ultimate decision to 'the findings." Id. at 515. "While the findings need not be 'extensive or detailed,' 'mere conclusory findings without reference to the record are inadequate." AGUA, 210 Cal.App.4th at 1281 (citing EPIC, 44 Cal.4th at 516-517). Thus, in reviewing the Executive Officer's approval of the EWMP, the Regional Board, State Board, and Court may not speculate as to the administrative agency's basis for decision. Topanga, 11 Cal.3d at 514-516.

V. ARGUMENT

A. The Regional Board Denied Petitioners a Fair Hearing

1. A Fair Hearing is Required

Due process requires a fair hearing before a neutral or unbiased decision-maker. *Withrow v. Larkin*, 421 U.S. 35, 46 (1975).

Just as in a judicial proceeding, due process in an administrative hearing demands an appearance of fairness and the absence of even a probability of outside influence on the adjudication. *Nightlife Partners v. City of Beverly Hills*, 108 Cal.App.4th 81 (2nd Dist. 2003)("*Nightlife Partners*"). The "broad applicability of administrative hearings to the various rights and responsibilities of citizens and businesses, and the undeniable public interest in fair hearings in the administrative adjudication arena, [require an assurance] that such hearings are fair." *Id.* at 90. Due process rights in administrative proceedings are violated when an agency's prosecutorial and adjudicative functions are combined. *Howitt v. Superior Court*, 3 Cal.App.4th 1575, 1585 (1992). Indeed, California's APA states that "[t]he adjudicative function shall be separated from the investigative, prosecutorial, and advocacy functions within the agency." (Gov.

26

27

28

Code § 11425.10(a)(4)). This provision serves as binding authority on state agencies such as the Regional Board. (Gov. Code § 11000(a)).

2. The Regional Board Failed to Require Separation of Adjudicative Functions from Advocacy/Prosecutorial Functions

The dual role of counsel--both representing the Regional Board considering Petitioners' challenge, and representing staff in defending approval of the North Santa Monica Bay EWMP, created a conflict that prevented a fair hearing The Regional Board delegated to staff (specifically the Executive Officer) the responsibility for approving the EWMPs pursuant to, with the possibility that the staff-level approval could be appealed to the Regional Board. Counsel for the Regional Board advises the Executive Officer and staff during the staff review and consultations leading to the EWMP approvals. Such advice is entirely appropriate and expected, especially in consideration of the importance of the EWMPs to the Regional Board's approach to implementing the MS4 Permit, and the large public expenditures required to implement the EWMPs. However, the appeal of the North Santa Monica Bay EWMP, or in fact an appeal to the Regional Board of any staff action creates conflicts for counsel that must be addressed at the resulting hearing. Where counsel advises staff on the merits of an approval and in fact advocates for such an approval, that same counsel cannot also advise the Regional Board on whether at least a colorable issue exists with that same approval, which could warrant (or not warrant) the Regional Board to address the merits of a petition for review of that approval. This conflict, and thus the unfairness of the Regional Board's quasi-adjudicative proceeding, is clear. "The mental image comes to mind of a hearing in which [the agency's lawyer, while representing the agency,] raises an objection and then excuses himself from counsel table to consult with the [hearing officer] as to whether the objection should be sustained." Howitt v. Superior Court, 3 Cal.App.4th 1575, 1581 (1992). Such an analogous risk is present here, where staff counsel was given two tasks that potentially conflict.

3. Courts Have Applied the APA Requirements in a Variety of Settings to Protect Due Process Rights

To defend the clear conflict created by staff counsel in both defending staff's approval of the North Santa Monica Bay EWMP and representing the Regional Board considering that approval, staff asserts that the APA does not apply to "meetings." Yet merely renaming the proceeding does not eliminate due process requirements. The Regional Board must still have provided separate adjudicative and prosecutorial/advocacy functions at the September 7 proceedings, regardless of whether such separation is mandated by the Government Code. Case law applying the APA in situations not expressly called out in the statute is instructive.

Government Code Section 11425.10(a)(4) does not facially apply to local agencies, but California courts have extended the APA's separation of function requirements to local agencies, citing due process concerns. Case law regarding local agencies is thus highly instructive on how a court would likely interpret the responsibilities of the Regional Board even if the APA were persuasive, rather than binding, authority.

California courts have held that when counsel performs as an advocate in a given case, he or she is generally precluded from advising a decision-making body in the same case. Moreover, dual representation issues arising when the same lawyer acts as both advocate for staff and adviser to a decision maker on appeal do not disappear simply because different lawyers in the same office perform the two functions. *See Howitt v. Superior Court*, 3 Cal.App.4th 1575, 1586 (1992); *Nightlife Partners v. City of Beverly Hills*, 108 Cal.App.4th 81 (2nd Dist. 2003). Performance of both roles by the agency is appropriate only if there are assurances that the advisor to the decision maker is screened from any inappropriate contact with the advocate for the agency. *Howitt v. Superior Court*, 3 Cal.App.4th 1575, 1586 (1992). The agency has the burden of providing such assurances. Id.

The "meeting" held by the Regional Board similarly violated petitioners' due process rights because of the conflation of advocacy and adjudicative functions in the same attorney. The September 7 meeting was a proceeding in which significant legal rights were at stake. Regional Board staff acted as advocates for the decision made by the Executive Officer. (*See* Exhibit O

["Regional Board staff's role will be limited to explaining the basis for the Executive Officer's action to approve the EWMP"].)

"Explaining the basis" for the decision necessarily implies defending the merits of the approval, and this was indeed what occurred as staff provided rebuttal the Petitioners' arguments, in both the August 29, 2016 staff comments on the Petition, and during their presentation at the September 7 proceeding. The staff counsel who advised and advocated for staff's approval then proceeded to advise the Board on whether to review the merits of that approval. This dual role created an actual conflict, and the appearance of conflict, in the September 7th hearing.

4. A Los Angeles County Superior Court Previously Remanded a Regional Board Decision Based Solely on the Lack of Separation of Counsel Functions in a Factually Analogous Case

Failure to separate advocacy and adjudicatory functions by itself can result in the invalidation of an administrative agency action. Los Angeles County et. al. v. State Water Resources Control Board, Los Angeles County Superior Court Case BS 122704, involved a challenge by Los Angeles County to permit MS4 amendments related to bacteria TMDLs. The County made a host of substantive claims, in addition to an APA/due process claim based on failure to separate advocacy and adjudicatory functions of counsel at the Regional Board hearing where the Order amending the Permit was approved. The Court issued a writ based solely on the lack of separation between counsel functions, relying on Nightlife Partners. The Court reasoned that "[t]o allow an advocate for one party to also act as one party for the decision maker creates a substantial risk that the decision will be skewed." (Exhibit P, Reporter's Transcript of Proceedings, dated June 2, 2010, County of Los Angeles v. SWRCB et al, Los Angeles County Superior Court Case BS 122704, p.8 L.22.).) As a result, regardless of how even-handed staff counsel might try to be playing a dual role, "[i]t's the Board's bias because it's getting advice from the same person that is arguing the case for one of the sides that is before the Board. That's where the bias is." (Id. at p. 9, L26.) Here, counsel for staff advocated for the approval of the North Santa Monica Bay EWMP, and advised the Regional Board on the merits or Petitioners appeal of that approval.

2 3 4

5 6 7

9 10 11

8

121314

1516

17 18

19

20

21

2223

24

26

25

2728

5. Improper Notice, and Application of an Inappropriate Standard of Review, Further Denied Petitioners of Due Process

Regional Board staff's efforts to rationalize counsel's conflict of interest by retitling the hearing as a "meeting" resulted in additional due process failures. The Regional Board noticed the September 7 proceedings as a "meeting," not a hearing, and the noticed purpose was solely to decide whether to accept the Petition for full review on the merits at a later date. (Exhibit M.) The Regional Board staff used the meeting/hearing distinction (and a related distinction between Petitioners "appealing" the Executive Officer's approval versus requesting a "reconsideration" of a Regional Board action) as justification for refusing to separate the potentially conflicting roles of its staff attorney. (Exhibit O.) Specifically, the Board's written denial of Petitioners' Request to Appoint Separate Counsel indicated that the September 7 proceeding would not be an adjudicative proceeding "because the Board will not taking evidence or issuing a decision regarding the Petition." (Exhibit Q.) Whatever Regional Board labeled the September 7 proceeding – a meeting or a hearing – staff presented and the Board considered evidence and issued a decision regarding the merits of the petition. The staff's lengthy slide show presentation (which went well over the officially allotted time) presented evidence that purported to refute the merits of Petitioners' claims point by point. (Exhibit R, Regional Board Staff PowerPoint Presentation at September 7 Meeting.)

At the beginning of the staff presentations, several Board Members expressed confusion over the nature of the proceedings, including whether the merits of the Petition were an appropriate topic and what standard of review governed the proceedings. One Board Member's view was that an "obvious mistake" standard should be the applicable standard of review. There were mixed responses to this Board Member's articulation of an "obvious mistake" standard, including one Board Member's disagreement. Counsel for the staff/Board responded in a confusing manner, which seemed to approve an "obvious mistake" standard of review, while leaving open other standards. Ultimately, it was unclear what standard of review the Board applied, and specifically whether the Regional Board determined that staff's approval of the North Santa Monica Bay

EWMP was reasonable, and that substantial evidence supported the Executive Officer's decision, as required by Water Code § 13320.

Because the hearing to consider the merits of Petitioners' challenge was noticed as a non-evidentiary "meeting," and because it is unclear what standard of review, if any, was applied by the Regional Board, Petitioners were denied due process at the September 7, 2016 hearing.

- B. The Regional Board Abused its Discretion in Declining to Review/Approving the Executive Officer's Approval of the North Santa Monica Bay EWMP
 - 1. The RAA and EWMP Fail to Consider Relevant, Available ASBS Stormwater Data

The MS4 Permit requires the County and Malibu to assemble all available, relevant subwatershed data collected within the last 10 years. MS4 Permit at 65. (Exhibit A.) If those data meet QA/QC requirements, the County and Malibu must identify those data, and use them in the RAA. *Id*.

Since at least 2008, sampling data for metals, PAH, ammonia, and other pollutants have been submitted to the State Board for direct discharges to the ASBS. ASBS Exception EIR Excerpts at 214. (Exhibit H.) In 2007 through 2008, as part of the Exception application process, the County, Malibu, and State Board collected discharge and receiving water data in ASBS 24. This data included documented exceedances of Ocean Plan standards for chromium and copper. *Id.* at 200-208. In 2013 and 2014, the County and Malibu also sampled 21 MS4 outfalls to the ASBS. Draft ASBS 24 Compliance Plan at 73-75. (Exhibit G.) The County and Malibu reported to the State Board repeated exceedances of Ocean Plan Instantaneous Maximum limits, including ammonia, cadmium, chromium, copper, lead, nickel, zinc, and high concentrations of PAH, pyrethroids, and TSS. *Id.*

Yet despite readily available and highly relevant data in the County's, Malibu's and State Board's files, and the 2013 and 2014 stormwater data attached to the North Santa Monica Bay EWMP itself as an appendix, the EWMP states:

Stormwater and non-stormwater discharges have not yet been characterized within the NSMBCW EWMP Area. No MS4 discharge monitoring data were available at the time of this assessment, but discharge characterization will occur as part of the implementation of the CIMP. Since outfall monitoring data from the CIMP were not available at the time of EWMP development, information from regional MS4 land use studies (eg. Los Angeles County, 2000) and/or TMDL technical reports were used in Section 2.2 for the water body prioritization.

Excerpts from North Santa Monica Bay EWMP at 43. (Exhibit B.)

Thus, rather than collecting all of the available and relevant data – or even considering data that the County and Malibu themselves collected and attached to the EWMP – and including those data in the RAA as required by the MS4 Permit, the EWMP simply denies that any such data exist. Instead, the EWMP uses generalized land use data to conduct the RAA. *Id.* at 43. Itself a violation of Permit requirements, this self-acknowledged refusal to consider available and highly relevant data not only violates permit requirements but significantly undermines the ability of the RAA and EWMP to protect ASBS 24.

Petitioners pointed out the failure to consider relevant and available data in the RAA and EWMP to Regional Board staff in August 2015—yet the Regional Board Executive Officer approved the North Santa Monica Bay EWMP without addressing the issue. In the subsequently issued Response to Comments, Regional Board staff assert that appropriate data "were reviewed," and the data contained in the ASBS Compliance Plan were "incorporated by reference" into the North Santa Monica Bay EWMP. Regional Board Staff Response to Comments at 30. (Exhibit E.) In their presentation at the September 7 hearing, staff argued further that 1) the North Santa Monica Bay EWMP's statement that no stormwater data was considered "addresses outfall monitoring only," 2) the ASBS stormwater data not considered "was not sufficient to modify RAA model inputs," and 3) the pollutants in discharges documented by the ASBS stormwater data were not identical parameters as those altering "natural water quality" in the ASBS. (Exhibit R) Yet none of these arguments are relevant whether the straighforward requirement of the MS4 Permitthat *all* relevant data be considered—was complied with. The North Santa Monica Bay EWMP expressly states, and nothing staff had cited contradicts, the simple fact that the North Santa

26

27

28

1

2

3

4

Monica Bay EWMP did not consider, the RAA did not include, and the resulting program does not reflect, at least two years of stormwater sampling collected at 21 outfalls in the ASBS. Attachment of the Compliance Plan as an appendix to the EWMP, and "incorporation by reference," is not equivalent to consideration of relevant and available data—particularly when the EWMP itself states that no such consideration took place. Further, Regional Board staff can point to no evidence in the North Santa Monica Bay EWMP or anywhere else that all the discharge and receiving water data for ASBS 24 referenced in the ASBS Exception EIR were considered as part of the EWMP. Finally, the record includes no evidence or analysis to support the assertion that the ASBS stormwater data "was not sufficient" for inclusion in the RAA modeling. Regional Board staff's "mere conclusory findings without reference to the record," both contradict the EWMP itself and fail to provide "the analytic route traveled from evidence to action." (AGUA, 210 Cal.App.4th at 1281 (citing *EPIC*, 44 Cal.4th at 516-517).) The Executive Officer is bound by the unambiguous language of the EWMP when considering whether to approve the document, and cannot rely on post hoc rationalizations that the EWMP considered data that the EWMP itself clearly states that it did not. The self-serving statement in the Response to Comments that the EWMP included review of relevant data is blatantly contradicted by the record and thus entitled to no weight. (See, for example, Scott v. Harris (2007) 550 U.S. 372, 380 [reversible error to rely on "utterly discredited" assertions].) As such, the Executive Officer acted inappropriately and improperly in approving the North Santa Monica Bay EWMP as the decision was clearly not based on substantial evidence.

2. The RAA and EWMP Fail to Consider ASBS Non-Stormwater Data

As noted above, as part of the ASBS Draft Compliance Plan monitoring program, the County and Malibu conducted inspections for dry weather discharges during January, February, March and April of 2012, and February, March, May and July of 2013 at outfalls to ASBS 24. Draft ASBS 24 Compliance Plan at 50-51, Table 3-3 and 3-4. (Exhibit G.) The County inspected 13 outfalls, and observed dry weather discharges on 73 occasions during these inspections, many of them repeat discharges. The Draft Compliance Plan containing these dry weather inspection data was attached as an appendix to the North Santa Monica Bay EWMP.

Despite the considerable effort expended by the County and Malibu on its ASBS dry weather discharge inspections, the EWMP nowhere mentions or considers the data submitted by the County and Malibu in the Draft Compliance Plan. In fact, rather than using these data to inform the non-stormwater discharge program, the EWMP proposes to essentially repeat the process conducted pursuant to the ASBS Exception. Excerpts from North Santa Monica Bay EWMP at 65-69. (Exhibit B.) The EWMP proposes to complete its initial screening and source identification of non-stormwater discharges by December 28, 2017⁷, to begin monitoring of those outfalls within 90 days of completion of the screening, and to strive to take some action 180 days thereafter. Thus, the North Santa Monica Bay EWMP proposes to delay implementation of any BMPs to address non-stormwater discharges until September 2018 at the soonest—six years after the Exception and the 2012 LA County MS4 Permit were adopted, five years after the County and Malibu submitted data documenting non-stormwater discharges to the ASBS, and more than two years from now.

Responding to Petitioners' arguments at the September 7 hearing, staff again implied that because the Compliance Plan was attached to the North Santa Monica Bay EWMP, non-stormwater discharge data was considered, or in the alternative shoreline receiving water data was appropriately considered. (Exhibit R.) Yet staff cannot and do not point to anything in the North Santa Monica Bay EWMP demonstrating that the available and highly relevant non-stormwater data from the Compliance Plan was considered. And while Petitioners agree that shoreline sampling data is relevant and should also be considered, clearly inclusion of the results of a two year non-stormwater discharge monitoring program in the EWMP is required by the MS4 Permit

The failure of the North Santa Monica Bay EWMP to consider the available and relevant data generated by the County's and Malibu's own non-stormwater discharge survey violates the requirements of the MS4 Permit, creates unnecessary and harmful delays in program implementation, and wastes public resources by using data collection for delay rather than to

⁷ Staff has argued that completion of 50% of screening is to be completed by 2016 rather than 2015. Ex. R. at 14. While Petitioners do not read the EWMP as providing this shorter schedule, even under staff's interpretation, implementation of measures is delayed until September of 2017 at the soonest.

inform decision-making. For all these reasons approval of the North Santa Monica Bay EWMP was contrary to law.

3. The RAA and EWMP Fail to Utilize Applicable ASBS Stormwater Standards

The 2012 LA County MS4 Permit requires that EWMPs "[p]rovide for meeting water quality standards and other CWA obligations by utilizing provisions in the CWA and its implementing regulations, policies and guidance." Excerpts from MS4 Permit at 24, 49. (*See* Exhibit A, ["Pursuant to California Water Code Section 13263(a) the requirements of this Order implement the Ocean Plan."].) Further, the ASBS Exception allows discharges to the ASBS only where the special protections of the ASBS Exception are incorporated into the authorizing NPDES Permit. ASBS Exception at 3. (Exhibit F.)

For the portion of the North Santa Monica Bay EWMP applicable to ASBS 24, the Ocean Plan standards for stormwater discharges are those set out in the ASBS Exception. They are:

Prohibition of Alteration of Natural Water Quality-post-storm receiving water quality with levels higher than the 85th percentile threshold of reference water quality data and the pre-storm receiving water levels. *Id.* at Att. B, B.3.E; and

For Compliance Plan (incorporation into EWMP, successor to SWMP, mandatory) BMPs sufficient to meet Table B Instantaneous Maximum Water Quality Objectives in Chapter II of the Ocean Plan; *Id.* at I.A.2.d; or

For Compliance Plan (incorporation into EWMP, successor to SWMP, mandatory) BMPs sufficient to achieve a 90% reduction in pollutant loading during storm events, for the applicant's total discharges. *Id*.

Ocean samples collected by the County and Malibu for the Draft Compliance Plan confirm that the County and Malibu ASBS stormwater discharges alter natural ocean water quality for at least selenium, total PAH, and mercury. Exhibit G, Draft ASBS 24 Compliance Plan at 71-75. Further, outfall samples collected by the County and Malibu demonstrate exceedances of Ocean Plan Chapter II limits for ammonia, cadmium, chromium, copper, lead, nickel, zinc, and high concentrations of PAH, pyrethroids, TSS. *Id.* at 71-75; *see also* Excerpts from ASBS Exception

EIR at 212-228 (Exhibit H). Given these documented exceedences, the RAA and resulting EWMP must consider and apply ASBS Exception standards in order to address these discharges, and to comply with the requirements of the MS4 Permit.

Yet the EWMP nowhere references any of these ASBS standards. In fact, for discharges to the ASBS beaches, the RAA considers and applies the Santa Monica Bay Beaches Bacterial TMDL standards *only*. Excerpts from North Santa Monica Bay EWMP at ES-7. (Exhibit B.) Santa Monica Bay Beaches Bacterial TMDL standards limit indicator bacteria in the surf zone, apply to all Santa Monica Bay beaches, and are based on an exceedance day determination. While important for public health, the Santa Monica Bay Beaches Bacterial TMDL does not achieve the heightened protections required for ASBS – and fails to address the myriad additional pollutants (like metals) being discharged to the ASBS in excess of background levels. Without consideration of these standards in the RAA, the RAA and EWMP cannot ensure compliance with the Ocean Plan and Exception ASBS standards, nor can BMPs be developed that achieve required compliance. Because the EWMP fails to incorporate the proper standards from the ASBS Exception, there can be no reasonable assurance that the EWMP will meet those standards. And by failing to consider those standards, the EWMP violates the requirements of the MS4 Permit. Moreover, by failing to incorporate those standards into the analysis and resulting program, the EWMP also violates the requirements of the ASBS Exception.

Apparently in response to Petitioner's comments pointing to the lack of ASBS Exception protections, the final North Santa Monica Bay EWMP includes a reference to the Draft Compliance Plan, and attaches the Draft Compliance Plan as Appendix D. The EWMP defers to the analysis in the Draft Compliance Plan, which concluded that no structural BMPs were required. The EWMP's deferral to the Draft Compliance Plan fails to meet the requirements of the MS4 Permit and the ASBS Exception for at least three reasons: 1) the Draft Compliance Plan is a draft document, and to date, no Final Compliance Plan has approved by the State or Regional Board; 2) the Draft Compliance Plan failed to conduct all required sampling, to propose measures to prevent alteration of natural ocean water quality, or to prevent non-stormwater discharges—

failures noted by State Board staff; and 3) the MS4 Permit and the ASBS Exception require incorporation of ASBS Exception standards into any NPDES Permit terms independent of the Compliance Plan.

Because the North Santa Monica Bay EWMP fails to apply ASBS Exception protections, it violates the MS4 Permit and the ASBS Exception, and the Regional Board Executive Officer's approval of the EWMP was an abuse of discretion, inappropriate and improper, not based on substantial evidence, contrary to law, and thus should be overturned.

C. The RAA and EWMP Fail to Utilize Applicable ASBS Non-Stormwater Standards

The ASBS Exception imposes a prohibition on non-stormwater discharges to ASBS, with certain limited exceptions for firefighting and natural sources. ASBS Exception at Att. B, I.A.1.e. (Exhibit F.) No matter what the source, non-stormwater discharges cannot cause or contribute to violations of Ocean Plan objectives or contribute to alterations of natural ocean water quality. *Id.*

The EWMP proposes a "semi-quantitative conceptual model" to evaluate non-storm water discharges, using a four part test. Excerpts from North Santa Monica Bay EWMP at 63. (Exhibit B.) Any one of the four elements would establish compliance with the MS4 Permit's qualified dry weather discharge prohibition. *Id.* at 64-65. As an initial matter, the EWMP screening is inconsistent with the ASBS Exception's dry weather discharge prohibition, and would permit non-stormwater discharges beyond the six limited categories set out in the ASBS Exception. *Compare* ASBS Exception, Att. B. at I.A.e. (Exhibit F) and North Santa Monica Bay EWMP at 66-69 (Exhibit B).

Further, element three of the EWMP methodology states:

For the Santa Monica Bay Beaches Bacteria TMDL compliance monitoring locations, if the allowed summer-dry and winter-dry singles sample exceedance days have been achieved for four out of the past five years and the last two years, then the existing water quality conditions at this compliance monitoring location are acceptable, and reasonable assurance is demonstrated. *Id.* at 69.

As noted above, while the Santa Monica Bay Beaches Bacterial TMDL provides important beach

standards, it is not equivalent to ASBS protection. In addition, the evaluation in the EWMP fails to even require strict TMDL compliance because the EWMP methodology allows additional exceedances to be deemed acceptable. Finally, the EWMP ultimately commits the County and Malibu only to "strive to eliminate, divert, or treat significant non-stormwater discharges that are unauthorized and determined to be causing or contributing to RWL/WQBEL exceedances"—a standard falling far short of the Exception's prohibition on non-stormwater discharges. Excerpts from North Santa Monica Bay EWMP at 69. (Exhibit B.) Again, the Executive Officer's approval of the EWMP without application of the ASBS Exception prohibition on non-stormwater discharges was inappropriate and improper, and not based on substantial evidence. It must therefore be overturned.

VI. REQUEST FOR RELIEF

Petitioners seek an order by the State Board to vacate the vote taken at the Regional Board September 7 proceeding; an order for the Regional Board to invalidate the Regional Board Executive Officer's April 19, 2016 final approval of the North Santa Monica Bay EWMP; and an order remanding the matter to the Regional Board with instructions for staff to require compliance with Permit requirements.

Respectfully submitted,

Dated: October 7, 2016

23

24

25

26

27

28

Daniel Cooper

Lawyers for Clean Water, Inc.

Attorney for Plaintiff Los Angeles Waterkeeper

1 2	Dated: October 7, 2016	NATURAL RESOURCES DEFENSE COUNCIL, INC
3		0 + 10 + 1
4		Bookythayet
5		
6		Becky Hayat
7		
8		Attorneys for NATURAL RESOURCES DEFENSE COUNCIL, INC.
9		
10	Dated: October 7, 2016	LOS ANGELES WATERKEEPER
11		
12		arthur S. Dugsley
13		Moran S. Dughey
14		Arthur S. Pugsley
15		Attorney for LOS ANGELES WATERKEEPER
16		
17		
18		
19		
20		
21		
22		
23		
24		
25		
26		

1 2 3 4	ARTHUR PUGSLEY, Bar No. 252200 MELISSA KELLY, Bar No. 300817 LOS ANGELES WATERKEEPER 120 Broadway, Suite 105 Santa Monica, CA 90401 (310) 394-6162
5	DANIEL COOPER, Bar No. 153576 LAWYERS FOR CLEAN WATER, INC.
6	1004A O'Reilly Avenue San Francisco, CA 94129
7	(415) 440-6520
8	Attorneys for LOS ANGELES WATERKEEPER
9	DEGWALLANAE D. N. 202006
10	BECKY HAYAT, Bar No. 293986 NATURAL RESOURCES DEFENSE COUNCIL, INC. 1314 Second Street
11	Santa Monica, CA 90401 (310) 434-2300
12	Attorney for NATURAL
13	RESOURCES DEFENSE COUNCIL, INC.
14	
15	STATE OF CALIFORNIA
16	STATE WATER RESOURCES CONTROL BOARD
17	
18	Petition of Los Angeles Waterkeeper and NRDC) NOTICE OF ERRATA TO
19	for Review by the State Water Resources Control PETITION, MEMORANDUM OF POINTS AND AUTHORITIES AND
20	Board of the Regional Board's September 7 Vote to Take No Further Action Regarding Executive
21	Officer Approval of North Santa Monica Bay
22	Enhanced Watershed Management Program Pursuant to the Los Angeles County Municipal
23	Separate Storm Sewer System Permit, NPDES Permit No. CAS004001; Order No. R4-2012-
24	0175 as amended by State Water Board Order
25	WQ 2015-0075
26	

Please Take Note:

Petitioners hereby submit this Notice of Errata to correct several clerical errors, and to simplify references to exhibits, in the Petition, Memorandum of Points and Authorities, and Exhibits filed on October 7 seeking review of the Los Angeles Regional Board's September 7 vote against taking any further actions to consider overturning the Executive Officer's April 19 approval of the North Santa Monica Bay EWMP. No substantive changes have been made to any document.

The Errata are as follows:

- 1) Missing page numbers are added to the Petition;
- 2) A missing citation to a section of the MS4 Permit is added to p.4 of the Petition;
- 3) The Exhibits have been re-designated alphabetically with each exhibit having its own alphabetical designation to avoid potential confusion with references to previous exhibits from the May 19 Petition, and to avoid the need to refer to attachments to exhibits. (For example, the May 19 Petition and Exhibits had been collectively referred to as "Exhibit A" to the October 7 Petition); and
- 4) Inconsistencies in references to exhibits between the Petition and Memorandum of Points and Authorities in have been corrected.
- 5) Several typographical errors have been corrected in the Petition and in the Memorandum of Points and Authorities;

Corrected copies of the Petition and Memorandum of Points and Authorities are included. New cover pages to exhibits have been added to reflect the corrected alphabetical designations.

1 2		
3	Dated: October 14, 2016	
4		Daniel Cooper
5		Lawyers for Clean Water, Inc. Attorney for Los Angeles Waterkeeper
6		Theories to Bos Imgeles waterheeper
7		
8 9		
10	Dated: October 14, 2016	NATURAL RESOURCES DEFENSE COUNCIL, INC.
11	Dated. October 14, 2010	NATURAL RESOURCES DEFENSE COUNCIL, INC.
12		0 1 10 1
13		Book Hayet
14		
15		Becky Hayat
16		
17		Attorney for NATURAL RESOURCES DEFENSE COUNCIL, INC.
18		
19	Dated: October 14, 2016	LOS ANGELES WATERKEEPER
20		_
21		arthur S. Dugsley
22		Mithin S. Dugstey
23		Arthur S. Pugsley
24		Attorney for LOS ANGELES WATERKEEPER
25		
26		
27		

PROOF OF SERVICE

2	
3	I am employed in the County of Los Angeles, State of California. I am over the age of 18 and
4	not a party to the within action. My business address is: 120 Broadway Suite 105, Santa Monica
5	CA 90401
6	On October 14, 2016, I served the within documents on behalf of Petitioners Los Angeles
7	
8	Waterkeeper and Natural Resources Defense Council described as NOTICE OF ERRATA TO
9	PETITION, MEMORANDUM OF POINTS AND AUTHORITIES, AND DESIGNATION OF
10 11	EXHIBITS on the following interested parties in said action by submitting a true copy thereof via
12	electronic mail to the email addresses below:
13	
14	California Regional Water Quality Control Board,
15	Los Angeles Region c/o Sam Unger
16	Executive Officer
17	samuel.unger@waterboards.ca.gov
18	Howard Gest
19	Burhenn & Gest LLP 624 Grand Ave Suite 2200
20	Los Angeles, CA 90017 hgest@burhenngest.com
21	ngest@burneningest.com
22	State Water Resources Control Board,
23	Office of the Chief Counsel c/o Adrianna Crowl,
24	Staff Services Analyst
25	Adrianna.Crowl@waterboards.ca.gov waterqualitypetitions@waterboards.ca.gov
26	
27	Eric Conard Senior Associate County Counsel
9	

1	648 Kenneth Hahn Hall of Administration		
	Los Angeles, CA 90012-2713		
2	econard@counsel.lacounty.gov		
3			
4	Christi Hogin Jenkins & Hogin		
5	Manhattan Towers 1230 Rosecrans Suite 110		
6	Manhattan Beach, CA 90266		
7	<u>chogin@localgovlaw.com</u> <u>llanger@localgovlaw.com</u>		
8			
9	Reva Feldman City Manager		
10	City Manager City of Malibu		
11	23825 Stuart Ranch Road Malibu CA 90265		
12	RFeldman@malibucity.org		
13			
14	I declare under penalty of perjury under the laws of the State of California that the foregoing		
15	is true and correct.		
16			
17	Executed on October 14, 2016, at Santa Monica, California.		
18			
19			
20			
21	arthur S. Dugsley		
22	Mora S. Dag ag		
23			
24	Arthur S. Pugsley		
25			
26			
27			
28			

Exhibit A- Excerpts from MS4 Permit

Filed in Support of Petition of Natural Resources Defense Council and Los Angeles Waterkeeper for Review of Los Angeles Regional Water Quality Board's September 7 Vote to Take No Further Action to Review Executive Officer's Approval of the North Santa Monica Bay Enhanced Watershed Management Program Pursuant to the L.A. County MS4 Permit

CALIFORNIA REGIONAL WATER QUALITY CONTROL BOARD LOS ANGELES REGION

320 W. 4th Street, Suite 200, Los Angeles, California 90013
Phone (213) 576 - 6600 • Fax (213) 576 - 6640
http://www.waterboards.ca.gov/losangeles

ORDER NO. R4-2012-0175 as amended by State Water Board Order WQ 2015-0075 NPDES PERMIT NO. CAS004001

WASTE DISCHARGE REQUIREMENTS FOR MUNICIPAL SEPARATE STORM SEWER SYSTEM (MS4) DISCHARGES WITHIN THE COASTAL WATERSHEDS OF LOS ANGELES COUNTY, EXCEPT THOSE DISCHARGES ORIGINATING FROM THE CITY OF LONG BEACH MS4

The municipal discharges of storm water and non-storm water by the Los Angeles County Flood Control District, the County of Los Angeles, and 84 incorporated cities within the coastal watersheds of Los Angeles County with the exception of the City of Long Beach (hereinafter referred to separately as Permittees and jointly as the Dischargers) from the discharge points identified below are subject to waste discharge requirements as set forth in this Order.

I. FACILITY INFORMATION

Table 1. Discharger Information

Dischargers	The Los Angeles County Flood Control District, the County of Los Angeles, and 84 incorporated cities within the coastal watersheds of Los Angeles County with the exception of the City of Long Beach (See Table 4)
Name of Facility Municipal Separate Storm Sewer Systems (MS4s) within watersheds of Los Angeles County with the exception of the C Beach MS4	
Facility Address	Various (see Table 2)

The U.S. Environmental Protection Agency (USEPA) and the California Regional Water Quality Control Board, Los Angeles Region (Regional Water Board) have classified the Greater Los Angeles County MS4 as a large municipal separate storm sewer system (MS4) pursuant to 40 CFR section 122.26(b)(4) and a major facility pursuant to 40 CFR section 122.2.

Table 2. Facility Information

Permittee (WDID)	Contact Information		
	Mailing Address	30001 Ladyface Court	
Agoura Hills		Agoura Hills, CA 91301	
(4B190147001)	Facility Contact, Title,	Ken Berkman, City Engineer	
	and E-mail	kberkman@agoura-hills.ca.us	

water limitations. If such a demonstration is made, though the Permittee's discharge may commingle with that of other Permittees, the Permittee would not be held jointly responsible for the exceedance of the water quality-based effluent limitation or receiving water limitation. Individual co-permittees who demonstrate compliance with the water quality-based effluent limitations will not be held responsible for violations by non-compliant co-permittees.

Given the interconnected nature of the Permittees' MS4s, however, the Regional Water Board expects Permittees to work cooperatively to control the contribution of pollutants from one portion of the MS4 to another portion of the system through inter-agency agreements or other formal arrangements.

L. Ocean Plan. In 1972, the State Water Resources Control Board (State Water Board) adopted the Water Quality Control Plan for Ocean Waters of California, California Ocean Plan (hereinafter Ocean Plan). The State Water Board adopted the most recent amended Ocean Plan on September 15, 2009. The Office of Administration Law approved it on March 10, 2010. On October 8, 2010, USEPA approved the 2009 Ocean Plan. The Ocean Plan is applicable, in its entirety, to the ocean waters of the State. In order to protect beneficial uses, the Ocean Plan establishes water quality objectives and a program of implementation. Pursuant to California Water Code section 13263(a), the requirements of this Order implement the Ocean Plan. The Ocean Plan identifies beneficial uses of ocean waters of the State to be protected as summarized in the table below.

Table 7. Ocean Plan Beneficial Uses

Discharge Point	Receiving Water Name	Beneficial Uses
All Municipal Separate Storm Sewer Systems (MS4s) discharge points within Los Angeles County coastal watersheds with the exception of the City of Long Beach	Pacific Ocean	Industrial Water Supply (IND); Water Contact (REC-1) and Non-Contact Recreation (REC-2), including aesthetic enjoyment; Navigation (NAV); Commercial and Sport Fishing (COMM); Mariculture; Preservation and Enhancement of Designated Areas of Special Biological Significance (ASBS); Rare and Endangered Species (RARE); Marine Habitat (MAR); Fish Migration (MIGR); Fish Spawning (SPWN) and Shellfish Harvesting (SHELL)

M. Antidegradation Policy

40 CFR section 131.12 requires that state water quality standards include an antidegradation policy consistent with the federal antidegradation policy. The State Water Board established California's antidegradation policy in State Water Board Resolution No. 68-16 ("Statement of Policy with Respect to Maintaining the Quality of the Waters of the State"). Resolution No. 68-16 incorporates the federal antidegradation policy where the federal policy applies under federal law. Resolution No. 68-16 requires that existing water quality be maintained unless degradation is

- v. Provide appropriate opportunity for meaningful stakeholder input, including but not limited to, a permit-wide watershed management program technical advisory committee (TAC) that will advise and participate in the development of the Watershed Management Programs and enhanced Watershed Management Programs from month 6 through the date of program approval. The composition of the TAC may include at least one Permittee representative from each Watershed Management Area for which a Watershed Management Program will be developed, and must include a minimum of one public representative from a non-governmental organization with public membership, and staff from the Regional Water Board and USEPA Region IX.
- g. Permittees may elect to develop an enhanced Watershed Management Program (EWMP). An EWMP is one that comprehensively evaluates opportunities, within the participating Permittees' collective jurisdictional area in a Watershed Management Area, for collaboration among Permittees and other partners on multi-benefit regional projects that, wherever feasible, retain (i) all non-storm water runoff and (ii) all storm water runoff from the 85th percentile, 24-hour storm event for the drainage areas tributary to the projects, while also achieving other benefits including flood control and water supply, among others. In drainage areas within the EWMP area where retention of the 85th percentile, 24-hour storm event is not feasible, the EWMP shall include a Reasonable Assurance Analysis to demonstrate that applicable water quality based effluent limitations and receiving water limitations shall be achieved through implementation of other watershed control measures. An EWMP shall:
 - i. Be consistent with the provisions in Part VI.C.1.a.-f and VI.C.5-C.8;
 - ii. Incorporate applicable State agency input on priority setting and other key implementation issues;
 - iii. Provide for meeting water quality standards and other CWA obligations by utilizing provisions in the CWA and its implementing regulations, policies and guidance;
 - iv. Include multi-benefit regional projects to ensure that MS4 discharges achieve compliance with all final WQBELs set forth in Part VI.E. and do not cause or contribute to exceedances of receiving water limitations in Part V.A. by retaining through infiltration or capture and reuse the storm water volume from the 85th percentile, 24-hour storm for the drainage areas tributary to the multi-benefit regional projects.;
 - v. In drainage areas where retention of the storm water volume from the 85th percentile, 24-hour event is not technically feasible, include other watershed control measures to ensure that MS4 discharges achieve compliance with all interim and final WQBELs set forth in Part VI.E. with compliance deadlines occurring after approval of a EWMP and to ensure that MS4

- (e) The plan shall clearly identify the responsibilities of each participating Permittee for implementation of watershed control measures.
- Permittees shall conduct a Reasonable Assurance Analysis for each water body-pollutant combination addressed by the Watershed Management Program. A Reasonable Assurance Analysis (RAA) shall be quantitative and performed using a peer-reviewed model in the public domain. Models to be considered for the RAA, without exclusion. are the Watershed Management Modeling System (WMMS), Hydrologic Simulation Program-FORTRAN (HSPF), and the Structural BMP Prioritization and Analysis Tool (SBPAT). The RAA shall commence with assembly of all available, relevant subwatershed data collected within the last 10 years, including land use and pollutant loading data, establishment of quality assurance/quality control (QA/QC) criteria, QA/QC checks of the data, and identification of the data set meeting the criteria for use in the analysis. Data on performance of watershed control measures needed as model input shall be drawn only from peer-reviewed sources. These data shall be statistically analyzed to determine the best estimate of performance and the confidence limits on that estimate for the pollutants to be evaluated. The objective of the RAA shall be to demonstrate the ability of Watershed Management Programs and EWMPs to ensure that Permittees' MS4 discharges achieve applicable water quality based effluent limitations and do not cause or contribute to exceedances of receiving water limitations.
 - (a) Permittees shall demonstrate using the RAA that the activities and control measures identified in the Watershed Control Measures will achieve applicable water quality-based effluent limitations and/or receiving water limitations in Attachments L through R with compliance deadlines during the permit term.
 - (b) Where the TMDL Provisions in Part VI.E and Attachments L through R do not include interim or final water quality-based effluent limitations and/or receiving water limitations with compliance deadlines during the permit term, Permittees shall identify interim milestones and dates for their achievement to ensure adequate progress toward achieving interim and final water quality-based effluent limitations and/or receiving water limitations with deadlines beyond the permit term.
 - (c) For water body-pollutant combinations not addressed by TMDLs, Permittees shall demonstrate using the RAA that the activities and control measures identified in the Watershed Control Measures will achieve applicable receiving water limitations as soon as possible.

Exhibit B- Excerpts from North Santa Monica Bay EWMP

Filed in Support of Petition of Natural Resources Defense Council and Los Angeles Waterkeeper for Review of Los Angeles Regional Water Quality Board's September 7 Vote to Take No Further Action to Review Executive Officer's Approval of the North Santa Monica Bay Enhanced Watershed Management Program Pursuant to the L.A. County MS4 Permit

ENHANCED WATERSHED MANAGEMENT PROGRAM (EWMP)

FOR

NORTH SANTA MONICA BAY COASTAL WATERSHEDS







Submitted to:

Los Angeles Regional Water Quality Control Board

Submitted by:

North Santa Monica Bay Coastal Watersheds EWMP Group

March 2016







Table ES-1. Water Body Pollutant Prioritization for the NSMBCW EWMP Area

Category	Water Body	Pollutant	Basis	
	Malibu Creek and Lagoon	Nutrients	USEPA-established Nutrients TMDL and Benthic TMDL for the Malibu Creek Watershed	
	SMB Beaches	Dry Weather Bacteria	SMB Beaches Bacteria TMDLs for both dry and wet	
	SMB Beaches	Wet Weather Bacteria	weather	
1	Malibu Creek and Lagoon	Indicator Bacteria	Malibu Creek and Lagoon Indicator Bacteria TMDL	
	Malibu Creek	Trash	Malibu Creek Trash TMDL	
	SMB	Trash/Debris	TMDL for debris for Santa Monica Bay Offshore/Nearshore	
	SMB	DDTs	USEPA TMDL for DDT and PCBs for Santa Monica Bay Offshore/Nearshore	
	SMB	PCBs		
	Topanga Canyon Creek	Lead	Topanga Canyons Creek 303(d) listing for lead.	
2	Malibu Creek	Sulfates & Selenium	Malibu Creek 303(d) listing for sulfates and selenium	
	Malibu Lagoon	рН	Malibu Lagoon 303(d) listing for pH	
3	None		There are currently no known available data demonstrating exceedances of receiving water limits within the NSMBCW Area, aside from those WBPCs already defined as Category 1 and 2.	

The RAA was performed for bacteria in both the Santa Monica Bay Watershed and the Malibu Creek Watershed. In addition, the RAA was performed for nutrients (nitrates, total nitrogen, and total phosphorus) in the Malibu Creek Watershed and total lead in the Topanga Canyon Creek subwatershed.

The MS4 compliance targets for dichloro-diphenyl-trichloroethanes (DDTs) and polychlorinated biphenyls (PCBs) established in the Santa Monica Bay DDT & PCB TMDL were based on the assumption that the existing stormwater pollutant loads for DDT and PCBs were lower than what was needed to protect the Santa Monica Bay from these legacy pollutants (i.e., based on data used in the TMDL, no MS4 pollutant load reduction is expected to be required). Therefore, no reductions in DDT and PCB loading from the NSMBCW EWMP Group MS4s are required to meet the TMDL and therefore, no pollutant modeling is required.

NORTH SANTA MONICA BAY COASTAL WATERSHEDS ENHANCED WATERSHED MANAGEMENT PROGRAM







March 2016

highest concentrations of sulfate are in the upper portion of the watershed, and are reportedly due to the presence of the Monterey Geologic Formation, which is known to contain high levels of sulfur and selenium (LVMWD, 2011).

2.1.3 MS4 DISCHARGE QUALITY

Stormwater and non-stormwater discharges have not yet been characterized within the NSMBCW EWMP Area. No MS4 discharge monitoring data were available at the time of this assessment, but discharge characterization will occur as part of the implementation of the CIMP (NSMBCW EWMP Group, 2014d). Since outfall monitoring data from the CIMP were not available at the time of EWMP development, information from regional MS4 land use studies (e.g., Los Angeles County, 2000) and/or TMDL technical reports were used in Section 2.2 for the water body-pollutant prioritization.

2.2 WATER BODY-POLLUTANT PRIORITIZATION

Water body-pollutant combinations (WBPCs) were established and categorized based on Permit Section VI.C.5.b. **Figure 5** provides a brief conceptual overview of the process used to identify and categorize the WBPCs within the NSMBCW EWMP Area.







suspended sediments and attached pollutants with less space as compared to wet vaults and other settling devices. Several types of hydrodynamic separation devices are also designed to remove floating oils and grease using sorbent media. Like media filters, hydrodynamic separators can be used as stand-alone or pre-treatment measures to extend the life and effectiveness of downstream BMPs.

3.3 DEMONSTRATION OF BMP PERFORMANCE – INTRODUCTION TO THE REASONABLE ASSURANCE ANALYSIS

Because the EWMP is a planning document intended to lay out a framework of activities that will achieve Water Quality Objectives, it is necessary to demonstrate that selected BMPs are reasonably expected to meet defined goals. This evaluation of performance is described through a technically robust and rigorous Reasonable Assurance Analysis (RAA). Through this analysis, the NSMBCW EWMP Group identified and evaluated BMP implementation scenarios within the NSMBCW EWMP Area for each WBPC identified in Section 2. The RAA process shows that implementation of EWMP-defined activities within the NSMBCW EWMP Area are expected to result in discharges that achieve applicable Permit-specified WQBELs and that do not cause or contribute to exceedances of applicable RWLs. Since the modeling conducted as part of the RAA serves as the basis not only for BMP evaluation but also BMP identification, Section 4 is devoted to providing details on the RAA process. Results from the RAA are presented in Section 5 (Santa Monica Bay Watershed) and Section 6 (Malibu Creek Watershed).

4 RAA MODELING TOOLS AND APPROACH

In 2014, the Regional Board released a guidance document intended to establish baseline expectations and promote consistency and objectivity in the development of the RAAs throughout the Los Angeles Region. RAA details described herein, including model selection, data inputs, critical condition selection (90th percentile wet year), calibration performance criteria, and output types are consistent with the resulting Regional Board RAA Guidance.

4.1 RAA APPROACH - DRY WEATHER

Demonstrating reasonable assurance of compliance with applicable dry weather Permit limits (**Table 10**) requires a methodology that accounts for many factors which cannot be accurately modeled based on dry weather runoff processes alone (Thoe et al, 2015), despite the existence of somewhat extensive dry weather beach-specific monitoring datasets that are available. Therefore, to perform the RAA for dry weather for the NSMBCW EWMP Area, a semi-quantitative conceptual model (methodology) has been developed following the Permit compliance structure. This approach applies independent

NORTH SANTA MONICA BAY COASTAL WATERSHEDS ENHANCED WATERSHED MANAGEMENT PROGRAM







lines of evidence for demonstrating that MS4 discharges are not causing or contributing to receiving water exceedances. The following series of criteria form the dry weather RAA methodology. If one criterion is met for each Coordinated Shoreline Monitoring Plan (CSMP) compliance monitoring location (CML), then "reasonable assurance" is considered to be demonstrated. This methodology was presented to Regional Board staff on April 9, 2014, and verbal feedback received at the time was supportive.

- 1. If a dry weather diversion, infiltration, or disinfection system is located at the downstream end of the analysis region, reasonable assurance is considered to be demonstrated. To meet this criterion, any such system must have records to show that it is consistently operational, well maintained, and effectively removing bacteria in the treated effluent (in the case of disinfection facilities). Diversion or infiltration systems must demonstrate consistent operation and maintenance so that all freshwater surface discharges to the receiving water are effectively eliminated during year-round dry weather days.
- 2. If there are no MS4 outfalls (major or minor) owned by the NSMBCW Agencies within the analysis region, MS4 discharges are considered to not be contributing to pollutant concentrations in the receiving water. Therefore, reasonable assurance is demonstrated.
- 3. For the Santa Monica Bay Beaches Bacteria TMDL compliance monitoring locations, if the allowed summer-dry and winter-dry single sample exceedance days have been achieved for four out of the past five years and the last two years, then the existing water quality conditions at this compliance monitoring location are acceptable, and reasonable assurance is demonstrated.
- 4. If non-stormwater MS4 outfall discharges have been eliminated within the analysis region, reasonable assurance is demonstrated. For this criterion to be met, supporting records from the non-stormwater outfall screening program should be supplied.

Table 10 summarizes the dry weather TMDL limits for each applicable WBPC in the NSMBCW EWMP Area.







Table 10. Dry Weather Permit Limits (Final Compliance Limits)

Waterbody	TMDL	Pollutant	RWL/WQBEL
SMB	SMB Beaches Bacteria TMDL for Dry Weather	Coliform	Exceedance Days (per season, per year)
	Malibu Creek Watershed Nutrients TMDL	Coliform	
		Nitrate + Nitrite	8 lbs/day (summer daily maximum)
Malibu Creek		Total Phosphorus	0.8 lbs/day (summer daily maximum)
	Malibu Creek and Lagoon Benthic TMDL	Total Nitrogen	1.0 mg/L (summer) ^a
		Total Phosphorus	0.1 mg/L (summer) ^a

^a Values shown are TMDL WLAs, and are not yet formally incorporated into the Permit (e.g., as RWLs or WQBELs). These values are expressed in the TMDL as seasonal averages.

4.1.1 Non-Stormwater Discharge Screening

Since the NSMBCW EWMP Group's dry weather compliance approach is consistent with the Permit requirement to eliminate 100 percent of non-exempt dry weather MS4 discharges, the Group's non-stormwater screening process plays an important role in demonstrating reasonable assurance of compliance for dry weather.

The non-stormwater screening process, used to identify outfalls with significant non-stormwater discharge, consists of the steps outlined in Table 11 and shown in **Figure 6**. Further details on the NSMBCW EWMP Group's approach to meet this requirement are provided below and in Section 4 of the NSMBCW CIMP (NSMBCW EWMP Group, 2014d).







Table 11. Non-Stormwater Outfall Screening and Monitoring Program Summary

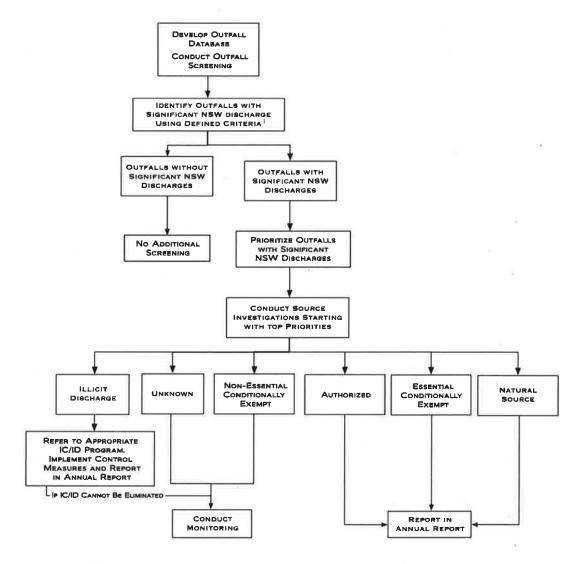
Element	Description
Develop MS4 outfall database	Develop a database of all major outfalls with descriptive information, linked to GIS.
Outfall screening	A screening process will be implemented to collect data for determining which outfalls exhibit significant NSW discharges.
Identification of outfalls with NSW discharge	Based on data collected during the Outfall Screening process, identify outfalls with NSW discharges.
Inventory of outfalls with significant NSW discharge	Develop an inventory of major MS4 outfalls with known significant NSW discharges and those requiring no further assessment.
Prioritize source investigation	Use the data collected during the screening process to prioritize significant outfalls for source investigations.
Identify sources of significant discharges	For outfalls exhibiting significant NSW discharges, perform source investigations per the prioritization schedule. If not exempt or unknown, determine abatement process.
Monitor discharges exceeding criteria	Monitor outfalls that have been determined to convey significant NSW discharges comprised of either unknown or non-essential conditionally exempt discharges, or continuing discharges attributed to illicit discharges must be monitored.







Figure 6. Non-Stormwater Outfall Screening Program



¹ Discharges are defined as "significant" based on a variety of factors, including, but not limited to: a) proximity of the outfall to receiving water bodies where TMDLs apply; b) presence of persistent flows at the outfall, meaning flow is observed on two or more of the three screenings at a rate "greater than a garden hose" (> 10 gpm); c) characteristics of the catchment area, including but not limited to, presence of permitted discharges in the area, land use characteristics, and previous IC/ID results.

4.1.2 Inventory of MS4 Outfalls with Significant Non-Stormwater Discharges

An inventory of MS4 outfalls will be developed identifying those outfalls with known significant non-stormwater discharges and those requiring no further assessment (Part







IX.D of the Permit MRP). If the MS4 outfall requires no further assessment, the inventory will include the rationale for the determination of no further action required. The inventory will be included in the outfall database. The inventory will be updated to incorporate the most recent characterization data for outfalls with significant non-stormwater discharges.

4.1.3 PRIORITIZED SOURCE IDENTIFICATION

Once the major outfalls exhibiting significant non-stormwater discharges have been identified through the screening process and incorporated in the inventory, the NSMBCW EWMP Group will prioritize the outfalls for further source investigations.

Once the prioritization is complete, a source identification schedule will be developed. The scheduling will focus on the outfalls with the highest priorities first. Based on the recent approval of the CIMP, the schedule will ensure that source investigations are completed on no fewer than 50 percent of the outfalls with significant non-stormwater discharges by December 28, 2016 and 100 percent by December 28, 2017.

- 4.1.4 SIGNIFICANT NON-STORMWATER DISCHARGE SOURCE IDENTIFICATION
 Based on the prioritized list of major outfalls with significant non-stormwater discharges, investigations will be conducted to identify the source(s) or potential source(s) of non-stormwater flows. The source investigation results will then be classified into one of four endpoints outlined as follows:
 - A. <u>Illicit connections or illicit discharges (IC/IDs)</u>: If the source is determined to be an illicit discharge, the Permittee must implement procedures to eliminate the discharge consistent with IC/ID requirements (Permit Part VI.D.10) and document actions.
 - B. <u>Authorized or conditionally exempt NSW discharges</u>: If the source is determined to be an NPDES permitted discharge, a discharge subject to Comprehensive Environmental Response, Compensation, and Liability Act (CERCLA), or a conditionally exempt essential discharge, the Group Member must document the source. For non-essential conditionally exempt discharges, the Group Member must conduct monitoring consistent with Part IX.G of the MRP to determine whether the discharge should remain conditionally exempt or be prohibited.
 - C. <u>Natural flows</u>: If the source is determined to be natural flows, the Permittee must document the source.
 - D. <u>Unknown sources</u>: If the source is unknown, the Permittee must conduct monitoring consistent with Part IX.G of the MRP.

NORTH SANTA MONICA BAY COASTAL WATERSHEDS ENHANCED WATERSHED MANAGEMENT PROGRAM







Based on the results of the source assessment, outfalls may be reclassified as requiring no further assessment and the inventory will be updated to reflect the information and justification for the reclassification.

Where investigations determine the non-stormwater source to be authorized, natural, or essential conditionally exempt flows, the EWMP Group will conclude the investigation, categorize the outfall as requiring no further assessment in the inventory, and move to the next highest priority outfall for investigation. Where investigations determine that the source of the discharge is non-essential conditionally exempt, an illicit discharge, or is unknown – further investigation may be conducted to eliminate the discharge or demonstrate that it is not causing or contributing to receiving water problems. In some cases, source investigations may ultimately lead to prioritized programmatic or structural BMPs. Where Permittees determine that they will address the non-stormwater discharge through modifications to programs or by structural BMP implementation, the EWMP Group will incorporate the approach into the implementation schedule developed for the EWMP Group and the outfall can be lowered in priority for investigation, such that the next highest priority outfall can be addressed.

4.1.5 Non-stormwater Discharge Monitoring

Outfalls with significant NSW discharges that remain unaddressed after source investigation will be monitored for water quality in accordance with the CIMP. Monitoring will begin within 90 days of the completion of the respective source investigation.

4.1.6 SIGNIFICANT NON-STORMWATER DISCHARGE ELIMINATION

Within 180 days of the completion of the source identification, the Group will strive to eliminate, divert, or treat significant non-stormwater discharges that are unauthorized and determined to be causing or contributing to RWL/WQBEL exceedances.

4.2 RAA APPROACH – WET WEATHER

The Permit specifies the TMDL RWLs and WQBELs applicable to each Permittee. The NSMBCW RAA was conducted to demonstrate reasonable assurance of compliance with these limits. In instances where critical conditions were not clearly defined (e.g., a critical condition of "wet weather") or the limit's expression could not be directly modeled based on pollutant loads in stormwater (e.g., exceedance days as the expression for bacteria RWLs), steps were taken to establish a link between the expressed Permit limit and relevant modelable data (i.e., rainfall, runoff, and pollutant concentrations in the runoff). **Table 12** summarizes these steps for each modeled WBPC with a Permit-established limit.

Exhibit C- Comment Letter from Environmental Groups on Draft EWMP dated August 31, 2015 (with attachments)

Filed in Support of Petition of Natural Resources Defense Council and Los Angeles Waterkeeper for Review of Los Angeles Regional Water Quality Board's September 7 Vote to Take No Further Action to Review Executive Officer's Approval of the North Santa Monica Bay Enhanced Watershed Management Program Pursuant to the L.A. County MS4 Permit







August 31, 2015

Via electronic mail

Mr. Sam Unger Executive Officer and Members of the Board California Regional Water Quality Control Board, Los Angeles Region 320 West 4th Street, Suite 200 Los Angeles, CA 90013

Email: losangeles@waterboards.ca.gov

Re: Comments on Draft Enhanced Watershed Management Programs Pursuant to the Los Angeles County Municipal Separate Storm Sewer System (MS4) Permit), NPDES Permit No. CAS004001, Order No. R4-2012-0175

Dear Mr. Unger:

On behalf of the Natural Resources Defense Council, Los Angeles Waterkeeper, and Heal the Bay (collectively, Environmental Groups), we are writing with regard to the draft Enhanced Watershed Management Programs (EWMPs) submitted by the Permittees pursuant to the Los Angeles County Municipal Separate Storm Sewer System (MS4) Permit, NPDES Permit No. CAS004001, Order No. R4-2012-0175 (2012 Permit or Permit). This comment letter addresses, in general, draft EWMPs for the following watershed groups: Upper Los Angeles River (ULAR), Upper San Gabriel River (USGR), North Santa Monica Bay Coastal Watersheds (NSMBCW), and Beach Cities.

¹ Permittees include Alhambra, Burbank, Calabasas, Glendale, Hidden Hills, La Canada Flintridge, Los Angeles, Montebello, Monterey Park, Pasadena, Rosemead, San Gabriel, San Marino, South Pasadena, Temple City, Los Angeles County, and the Los Angeles County Flood Control District.

² Permittees include Baldwin Park, Covina, Glendora, Industry, La Puente, Los Angeles County, and the Los Angeles County Flood Control District.

³ Permittees include Malibu, Los Angeles County, and the Los Angeles County Flood Control District.

⁴ Permittees include Hermosa Beach, Manhattan Beach, Redondo Beach, Torrance, and the Los Angeles County Flood Control District.

Mr. Sam Unger, Executive Officer RWQCB Los Angeles Region August 31, 2015 Page 2

We appreciate the opportunity to submit these comments to the Los Angeles Regional Water Quality Control Board (Regional Board). Given the large volume of material submitted by the Permittees, Environmental Groups were unable to review in detail all of the draft EWMPs. The lack of particular comments on a specific EWMP, however, should not be taken as indication of our agreement with the sufficiency or legality of those documents. In many cases, our specific examples are representative of deficiencies in all of the submitted draft EWMPs. As a result, we urge the Regional Board to review all 12 submitted management programs in light of our comments here.

I. Introduction

As an initial matter, Environmental Groups' comments on the draft EWMPs submitted by the Permittees should not be construed as approval or acceptance of the 2012 Permit terms. We continue to maintain that several provisions of the Permit are in violation of the federal Clean Water Act (CWA) and California Porter-Cologne Water Quality Control Act. Environmental Groups filed a petition for review of the 2012 Permit with the State Water Resources Control Board (State Board), which discusses, in detail, the ways in which the Permit violates both federal and state law. After making certain changes to the Permit and its accompanying Fact Sheet (none of which affected the provisions Environmental Groups contest as illegal), the State Board upheld the Permit on June 16, 2015. As a result, on July 24, 2015, Environmental Groups filed a petition for writ of mandate in a California Superior Court to challenge the State Board's decision to uphold the Permit with all of its illegal provisions. The Court has yet to make a determination on our petition.

Due to the deficiencies in the submitted draft EWMPs, many of which are detailed below, the programs do not ensure that discharges from the Permittees' MS4 systems will not "cause or contribute" to exceedances of Receiving Water Limitations (RWLs), including Total Maximum Daily Loads (TMDLs) in the 2012 Permit, and thus are in violation of Permit requirements. This letter is not intended to exhaust the reasons why the submitted draft EWMPs fail to meet Permit requirements and why the EWMPs will not ensure ultimate compliance with water quality standards.

II. Summary of Comments

Several of the draft EWMPs reflect significant effort on the part of the Permittees, mainly with respect to the level of specificity that is provided regarding the set of Best Management Practices (BMPs) proposed for reaching compliance. However, the submitted EWMPs, in numerous aspects, fail to meet the requirements of the 2012 Permit or are otherwise inadequate to control pollution and control the region's water quality. The Regional Board should not approve these programs until such deficiencies are corrected. Common issues with the submitted draft EWMPs include:

- 1. The proposed financial strategies are inadequate;
- 2. Proposed compliance schedules are in violation of state or federal law or are otherwise unreasonably long;

- 3. Permittees' use of the Exceedance Volume approach is flawed;
- 4. The implementation strategy relies too heavily on the adaptive management process, which itself relies on flawed and inadequate monitoring programs;
- 5. There is insufficient analysis to back up the claims about what can be achieved through green streets implementation and regional BMPs implemented on privately owned lands;
- 6. The EWMPs lack sufficient detail to achieve load reductions assumed from institutional BMPs;
- 7. In at least two instances, the RAA's model calibration regularly diverges from observed values at higher stream flows;
- 8. The analysis for LID BMPs is limited to the consideration of only two approaches: biofiltration and bioretention;
- 9. The assumptions regarding redevelopment are inadequate;
- 10. In at least two instances, there are several potential sources of error associated with the data underlying the model calibration;
- 11. The margins for error in reaching TLRs as a result of BMP implementation are extremely small;
- 12. In at least two instances, Permittees fail to consider the possible intermingling of privately owned stormwater infrastructure within the full MS4 system;
- 13. In at least one instance, no analysis of standards applicable to discharges to ASBS are included, and existing data for discharges to ASBS are not included in the modeling exercise or the EWMP;
- 14. There is insufficient data to demonstrate reasonable assurance of compliance with applicable dry weather Permit limits;
- 15. In at least two instances, there is very little to no discussion on how trash reduction requirements will be met; and
- 16. The claims about removal efficiencies by catch basin inserts are questionable.

III. Common Deficiencies Identified in Draft EWMPs

The 2012 Permit allows for Permittees to "develop Watershed Management Programs to implement the requirements of [the Permit] on a watershed scale through customized strategies, control measures, and BMPs." (2012 Permit, at VI.C.1.a.) Permittees that elect to participate in an EWMP must develop a plan that:

comprehensively evaluates opportunities, within the participating Permittees' collective jurisdictional area in a Watershed Management Area, for collaboration among Permittees and other partners on multi-benefit regional projects that, wherever feasible, retain (i) all non-storm water runoff and (ii) all storm water runoff from the 85th percentile, 24-hour storm event for the drainage areas tributary to the projects, while also achieving other benefits including flood control and water supply, among others.

(Id. at VI.C.1.g.) In areas of the Permittees' jurisdictions where retention of the 85th percentile, 24-hour storm event is not technically feasible, the EWMP "must include other watershed control measures to ensure that MS4 discharges achieve compliance with all interim and final WQBELs set forth in Part VI.E... and [] ensure that MS4 discharges do not cause or contribute to exceedances of receiving water limitations in Part V.A." (Id. at VI.C.1.g.v.) EWMPs are additionally required, among other provisions, to:

- identify water quality priorities through conducting a water quality characterization of the watershed, classifying water-body pollutant combinations (WBPCs), conducting a pollutant source assessment, and prioritizing pollution issues to be addressed (Id. at VI.C.5.a.);
- select watershed control measures, including identifying specific "strategies, control measures, and BMPs to implement their individual storm water management programs, and collectively on a watershed scale" (Id. at VI.C.5.b.);
- conduct a Reasonable Assurance Analysis (RAA) for each WBPC addressed by the EWMP, in drainage areas where retention of the 85th percentile, 24-hour storm event is not technically feasible (Id. at VI.C.5.b.iv(5), VI.C.1.g.v.);
- establish compliance schedules and interim milestones for achieving pollutant reduction goals (Id. at VI.C.5.c.);
- except where Permittees demonstrate technical infeasibility, "include multi-benefit regional projects to ensure that MS4 discharges achieve compliance with all final WQBELs set forth in Part VI.E. and do not cause or contribute to exceedances of receiving water limitations in Part V.A. by retaining through infiltration or capture and reuse the storm water volume from the 85th percentile, 24-hour storm for the drainage areas tributary to the multi-benefit regional projects" (Id. at VI.C.1.g.iv.); and
- ensure that a financial strategy is in place to fund the implementation of identified control measures and projects.

In numerous regards, and as detailed further below, the Permittees appear to be proceeding with plans that fail to meet the above-referenced or other legal requirements.

A. The Proposed Financial Strategies are Inadequate

The 2012 Permit requires that Permittees participating in an EWMP maximize the effectiveness of funding, and "[e]nsure that a financial strategy is in place" to implement the pollution control measures identified by the RAA and EWMP process. (2012 Permit, at VI.C.1.g.vi., VI.C.1.g.ix.) This Permit provision underpins the State Board's rationale for approving the EWMP process. In its Final Order upholding the 2012 Permit including its EWMP provisions, the State Board concluded that "the WMP/EWMP approach is a clearly defined, implementable, and enforceable alternative to the receiving water limitations provisions... and that the alternative provides Permittees an ambitious, yet achievable, path forward for steady and efficient progress toward achievement of those limitations while remaining in compliance with the terms of the permit." However, without an adequate financial strategy to properly execute the BMPs proposed by the EWMPs, compliance with RWLs and TMDL-specific limitations will not be ensured. Failure to demonstrate a real financial commitment for implementing the EWMP, therefore, goes against the State Board's clearly stated goal of the EWMP approach — that is, to achieve compliance with water quality standards.

In all of the four EWMPs that Environmental Groups reviewed, Permittees' cost estimates for implementing the EWMP are substantial and orders of magnitude higher than have previously been committed by the agencies to their MS4 programs. For example, for the ULAR EWMP Group, the capital costs to address Water Quality Priorities by 2037 is estimated at over \$6.0 billion, with total operations and maintenance costs exceeding \$210 million per year once fully implemented. For the USGR EWMP Group, the total cost for implementation of the EWMP through 2040, including operation and maintenance, is approximately \$2.14 billion. For the NSMBCW EWMP Group, the estimated total capital and operation and maintenance costs for proposed structural BMPs over 20 years are \$54.2 million. Lastly, for the Beach Cities EWMP Group, the total 20-year life-cycle costs to implement each structural BMP plus the associated annual operation and maintenance costs over 20 years are \$150 million. Currently, none of these four watershed groups have sufficient funds or dedicated funding streams to construct the projects proposed in their EWMPs; thus, all four EWMP Groups must pursue additional stormwater funding from multiple sources in order to ensure that the *additional* costs of compliance with the 2012 Permit as a result of EWMP implementation can be covered.

Unfortunately, none of the EWMPs that Environmental Groups reviewed provides a funding roadmap, let alone demonstrates a commitment to securing funds, to implement the proposed control measures as required for achieving Permit compliance. While the EWMPs identify, to varying degrees, the potential funding sources/projects needed to achieve compliance

⁵ State Water Resources Control Board, Order WQ 2015-0075 (June 16, 2015), at 51 (Final Order).

⁶ Id. at 14.

⁷ Upper Los Angeles River EWMP, at ES-9.

⁸ Upper San Gabriel River EWMP, at 111.

⁹ North Santa Monica Beach Coastal Watersheds EWMP, at 138.

¹⁰ Beach Cities EWMP, at 6-18.

with RWLs and TMDL-specific limitations, without an actual step-by-step *plan or strategy* to carry out the identified financial projects, however, the EWMPs are merely paper exercises. For example, the potential funding sources identified in the EWMPs generally included grants, bonds, State Revolving Funds, interagency partnerships, local funding opportunities, legislative or policy changes, and public private partnerships. A couple of the EWMPs also discuss, in general terms, barriers associated with some of the funding sources and ways those barriers might be overcome. However, all of the Financial Strategy sections reviewed end at the identification of these sources and barriers. To the extent any type of "strategy" is actually discussed, the draft EWMPs recognize the need for interagency collaboration and a coordinated, regional approach, but this need is merely described in a vague, cursory manner and again, with no specific details on how to accomplish the necessary interagency and regional collaboration.

Mere identification of potential funding sources, with no details whatsoever regarding the specific action steps that Permittees will need to take in order to carry out some of the funding strategies proposed, does *not* constitute a sound financial strategy sufficient to meet the Permit requirement. In order for Permittees to provide the level of assurance that the EWMPs will ultimately achieve compliance with water quality standards as required by the State Board, the Financial Strategy element of the programs must *actually* be "in place" before the Regional Board can approve the EWMPs. At a minimum, the Financial Strategy section must describe in detail the following elements:

- 1) Selection and prioritization of the multiple financial approaches identified;
- 2) Identification of current funding streams, for each of the EWMP Group Members, sufficient to implement existing stormwater projects;
- An articulation of the relative financial responsibility and contribution of each of the EWMP Group Members to EWMP implementation, and the Memorandum of Understandings or other legal documents memorializing this organization;
- An identification of the available grants, application timelines and requirements, and the lead EWMP Group Member(s) that will undertake and coordinate the grant-writing efforts;
- Model legislation or ordinance, and a timeline for seeking municipal stormwater fees, if any;
- A funding schedule, based on the interim and final compliance deadlines in the 2012 Permit, which sets forth the timeline for securing grants, loans, stormwater fees, or other funding mechanisms that will ensure funding is in place to timely implement the EWMP measures; and
- 7) A demonstration that the collective mix of funding sources identified in the Financial Strategy is sufficient to implement all of the proposed control measures in the EWMPs and consistent with the schedules established in the EWMPs.

The funding strategy aspect of the EWMP is one of, if not, *the most* important piece of the program because without an adequate financial strategy and commitment in place, it will be impossible for Permittees to successfully implement their EWMPs and thus the entire program development process would be a futile exercise and would only result in the delay of achieving ultimate compliance with water quality standards.

B. Proposed Compliance Schedules are in Violation of State or Federal Law or are Otherwise Unreasonably Long

i. Pollutants Subject to an Established TMDL

In several instances, Permittees incorrectly incorporate interim milestones and final compliance deadlines for certain WBPCs addressed by TMDLs. For WBPCs addressed by TMDLs, the 2012 Permit requires the Permittees to incorporate the compliance schedules found in Attachments L through R of the Permit into the EWMP, and where necessary, develop interim milestones and dates for their achievement. (2012 Permit, at VI.C.5.c.) A Permittee participating in an EWMP that does not thereafter comply with the compliance schedule must instead demonstrate compliance with its interim water quality-based effluent limitations (WQBELs) and/or RWLs of the Permit. (Id. at VI.E.2.d.i(4)(c).)

The ULAR EWMP sets interim and final compliance dates for the LAR Metals TMDL and Harbors Toxics TMDL based on their pre-established implementation schedules.¹¹ The pollutants addressed by these TMDLs, however, are regulated by the California Toxics Rule (CTR), which establishes water quality standards for priority toxic pollutants in California's inland surface waters and enclosed bays and estuaries.¹² The CTR also states that the compliance schedules for the regulated pollutants cannot extend for more than five years from the date of permit issuance; however, the provisions authorizing compliance schedules in the CTR expired on May 18, 2005.¹³ This means that permits issued after that date may not incorporate compliance schedules for pollutants regulated by the CTR. As a result, EWMPs pursuant to the 2012 Permit may not incorporate compliance schedules for CTR-regulated pollutants, therefore the interim and final compliance deadlines for LAR Metals TMDL and Harbor Toxics TMDLs established by the ULAR EWMP are illegal because they violate the CTR. Permittees of the ULAR EWMP Group must instead demonstrate immediate compliance with the pollutants addressed by these TMDLs.

For the USGR EMWP, the same situation exists. The USGR EWMP illegally incorporates interim and final compliance deadlines for SGR Metals and Impaired Tributaries Metals and Selenium TMDL and DC and Greater LA and LB Harbor Water Toxic Pollutants TMDL because the pollutants covered by these TMDLs are governed by the CTR. Because these TMDLs were established based on CTR criteria, the USGR EWMP (which is being developed pursuant to a permit issued *after* May 18, 2005) may not incorporate their implementation schedules, and instead, the Permittees must demonstrate immediate compliance with these CTR-regulated pollutants.

¹¹ Upper Los Angeles River EWMP, Table 3-1 at 3-2.

¹² See 40 C.F.R. § 131.38.

¹³ Id. at § 131.38(e)(6), (e)(8).

¹⁴ Upper San Gabriel River EWMP, Table 2-3 at 22.

In the Beach Cities EWMP, for the Dominguez Channel (DC) watershed, toxicity, copper, lead, and zinc are all addressed by a Regional Board-established TMDL and therefore their corresponding compliance schedules are incorporated into EWMP. However, copper, lead, and zinc are pollutants covered by the CTR, therefore their compliance schedules are illegal.

ii. Pollutants in the Same Class as Those Addressed in a TMDL

In several instances, Permittees establish incorrect milestones and final compliance dates for WBPCs not addressed by a TMDL, but where the relevant pollutant is in the same class as a TMDL pollutant and for which the water body is identified as impaired on the State Board's CWA section 303(d) List. For these types of pollutants, the Permit requires the EWMP to incorporate a schedule consistent with the TMDL schedule for a pollutant of the same class. (Id. at Part VI.C.a.i.)

The ULAR EWMP lists the following pollutants as Category 2 WBPCs: dioxin, total mercury, copper, total thallium, and daizinon. ¹⁶ The ULAR EWMP defines Category 2 pollutants as those "pollutants on the State Water Resources Control Board 2010 Clean Water Act Section 303(d) List of Impaired Water Bodies or those constituents that have sufficient exceedances to be listed." ¹⁷ Table 3-5 indicates that the interim and final schedule milestones for dioxin are based on the dry and wet weather schedule for the LAR Bacteria TMDL. However, the LAR Bacteria TMDL is an incorrect compliance schedule source to use for dioxin because dioxin is not in the same pollutant class as bacteria. According to the Permit, pollutants are considered to be in the same class "if they have similar fate and transport mechanisms, can be addressed via the same types of control measures, and within the same timeline…" (Id. at fn 21). Dioxins do not have similar fate and transport mechanisms as bacteria and cannot be addressed by all the same control measures as bacteria. Although retention BMPs would treat for both, the ULAR EWMP does not commit to specific BMP types. Design of flow-through BMPs would likely be very different if the target pollutant is bacteria versus bacteria and dioxins.

In the Beach Cities EWMP, indicator bacteria has been defined as a Category 2 WMPC for the DC watershed. The 2012 Permit defines Category 2 pollutants as those "[p]ollutants for which data indicate water quality impairment in the receiving water according to the State's Water Quality Control Policy for Developing California's Clean Water Act Section 303(d) List (State Listing Policy) and for which MS4 discharges may be causing or contributing to the impairment." (Id. at VI.C.5.a.ii(2).) The final compliance date for dry weather bacteria (year 2025) was selected to be consistent with the draft TMDL for indicator bacteria in the SGR Estuary and Tributaries, and the final compliance date for wet weather bacteria (year 2032) was selected to be consistent with the DC and Greater LA and Long Beach Harbor Toxic Pollutants TMDL. 18 However, selecting compliance schedules from TMDLs from other watersheds, or for

¹⁵ Beach Cities EWMP, Table 4-2 at 4-3.

¹⁶ Upper Los Angeles River EWMP, Table 3-5 at 3-10.

¹⁷ Id. at ES-2.

¹⁸ Beach Cities EWMP, Table 4-2 at 4-3-4-4.

Mr. Sam Unger, Executive Officer RWQCB Los Angeles Region August 31, 2015 Page 9

pollutants of different classes, is inconsistent with the requirements of the Permit. The DC watershed discharges to Los Angeles Harbor, impacting the inner channel, and the San Pedro and Long Beach area beaches. Thus, a more appropriate bacteria TMDL compliance schedule for consideration in the DC watershed is the implementation schedule for the Los Angeles Harbor Bacteria TMDL, the Long Beach City Beaches and Los Angeles River Estuary Bacteria TMDL, and/or the Santa Monica Bay Beaches Bacteria TMDL.

iii. Pollutants Not in the Same Class as Those Addressed in a TMDL

In at least one instance, Permittees establish an incorrect compliance schedule for WBPCs not addressed by a TMDL, and not in the same class as a TMDL pollutant but for which the water body is identified as impaired on the State Board's CWA section 303(d) List. For these types of pollutants, if retention of the 85th percentile, 24-hour storm event is not feasible, the EWMP must either have a final compliance deadline within the 5-year permit term or Permittees are expected to initiate development of a stakeholder-proposed TMDL and incorporate a compliance schedule consistent with the TMDL. (Id. at VI.C.2.a.ii(5).)

The USGR EWMP states that indicator organisms (bacteria) are the sole Group B WBPC. The USGR EWMP defines Group B pollutants as those "pollutants that are not in the same class as those addressed in a TMDL for the watershed, but for which the water body is identified as impaired on the 303(d) List as of December 28, 2012." The USGR EWMP then proposes a 25-year schedule for bacteria compliance in order to mimic the scheduling adopted in TMDLs developed for other areas of the Basin, namely the Los Angeles River Bacteria TMDL. However, according to Permit requirements, the USGR EWMP Group must either propose a final compliance date within the 5-year term of the Permit, or initiate a stakeholder-proposed TMDL and incorporate the implementation schedule for that TMDL. Because the Regional Board recently approved a bacteria TMDL covering the SGR Watershed, at a minimum, the USGR EWMP schedule for bacteria should be consistent with the Regional Board-adopted TMDL, which proposes a 20-year schedule for compliance, as opposed to the currently proposed schedule of 25 years from the Los Angeles River Bacteria TMDL.

iv. Exceedances of RWLs Not Addressed by a TMDL

Lastly, for exceedances of RWLs not addressed by a TMDL, the EWMP must include milestones based on measurable criteria or indicators and a schedule for achieving the milestones, and demonstrate that the RWLs will be achieved "as soon as possible." (Id. at VI.C. 5.c. iii.) The time between interim dates shall not exceed one year. Milestones shall relate to a specific water quality endpoint and dates shall relate to taking a specific action or meeting a milestone. (Id. at VI.C.2.a.iii(2)(c).)

¹⁹ Upper San Gabriel River EWMP, at 17.

²⁰ Id. at 20.

²¹ See TMDL for Indicator Bacteria in the San Gabriel River, Estuary and Tributaries, available at http://www.waterboards.ca.gov/losangeles/water_issues/programs/tmdl/tmdl_list.shtml.

For the ULAR EWMP, interim and final wet weather Category 3 WBPCs milestones are January 11, 2024 and January 11, 2028, respectively. The ULAR EWMP defines Category 3 pollutants are defined as those "pollutants with observed exceedances that are too infrequent to be listed, and parameters that are not considered typical pollutants." Permittees of the ULAR EWMP do not provide any explanation for why and how this schedule meets the "as soon as possible" standard; at the very least, some level of analysis should be provided to show how Permittees arrived at this schedule. Furthermore, Permittees fail to provide interim milestones, in violation of Permit requirements.

The USGR EWMP concludes that most of the WBPCs in Group C are of the same class as the SGR Metals TMDL WBPCs, therefore it is proposed that the Group C WBPCs be linked to compliance schedules established in the SGR Metals TMDL Implementation Plan.²⁴ The final compliance deadline for SGR Metals TMDL is 2032. The USGR EWMP defines Group C pollutants as those "pollutants for which there are exceedances of RWLs, but for which the water body is not identified as impaired on the 303(d) List as of December 28, 2012."²⁵ The Group C pollutants identified by the USGR EWMP are: sulfate, chloride, alpha-endosulfan, MBAS, and lindane.²⁶ However, fate and transport characteristics of these pollutants are different from that of metals, and potential control measures may be different, therefore these should not be categorized as being in the same class of pollutants as those addressed in the SGR Metals TMDL. Therefore, Permittees' reliance on the implementation schedule for the SGR Metals TMDL for Group C pollutants is misplaced.

C. Permittees' Use of the Exceedance Volume Approach is Flawed

For the ULAR and USGR EWMPs, Permittees use a concept called "Exceedance Volume". To establish targets based on BMP capacity rather than strictly BMP load reduction. The Exceedance Volume was chosen based on an analysis of the 90th percentile 24-hour storm volume over a 10-year analysis period. The Exceedance Volume is the portion of the storm volume associated with concentrations exceeding WQBELs. Environmental Groups acknowledge that there are benefits to the Exceedance Volume metric, in particular with bacteria where concentrations are known to vary widely; however, this approach is nevertheless problematic for several reasons detailed below.

First, in parts of the EWMPs, for example for the interim targets, load reductions are used as a measure of progress. It is assumed that these load reductions are based on the load produced from the Exceedance Volume, but this is problematic because as the EWMPs acknowledge,

²² Upper Los Angeles River EWMP, at 3-9.

²³ Id. at ES-2.

²⁴ Upper San Gabriel River EWMP, at 21.

²⁵ Id. at 17.

²⁶ Id., Table 2-4, at 25.

²⁷ Upper Los Angeles River EWMP, at 6-12; Upper San Gabriel River EWMP, at 70.

Mr. Sam Unger, Executive Officer RWQCB Los Angeles Region August 31, 2015 Page 11

concentrations of pollutants may vary significantly from one storm to another.²⁸ In other words, the 90th percentile storm volume may not represent the 90th percentile load.

This issue is of particular concern since the EWMPs define the compliance strategy in terms of volumes of stormwater and non-stormwater to be managed rather than by specific project lists, and thus allow for a tremendous amount of flexibility with regards to project location and project type. As the two EWMPs note, "the identified BMPs (and BMP preferences) will likely evolve over the course of adaptive management...." The EWMPs note that as projects change, the EWMP Groups will demonstrate equivalency between projects. While demonstrating this equivalency is critical to the success of the Exceedance Volume approach, the EWMPs fall short of providing precise details on how this will be accomplished. Of particular concern are situations where the actual BMP type is switched, for instance, from a retention-type BMP to a flow-through BMP. Establishing equivalency in this case necessitates some translation from volume managed to actual load reduced, but as noted above, it is not clear how this would be accomplished and whether the load associated with the Exceedance Volume is appropriate.

Further, and importantly, the Exceedance Volume approach fails to take into account differences in loading from different land uses – load reductions from BMPs tributary to primarily low density residential areas will not be equivalent to load reductions from BMPs tributary to primarily industrial land uses, for instance, regardless of whether their actual volumetric capacities are identical. If specific projects in specific locations were outlined in the EWMPs, this may not be an issue; however, as noted above, both EWMPs instead set targets of Exceedance Volume managed rather than specific project lists. Finally, because the EWMPs use the Exceedance Volume approach to set metrics for compliance rather than detailing specific projects, it is impossible to evaluate error in the proposed compliance strategy and thereby establish the degree of confidence in the proposed plans to achieve compliance with water quality standards.

D. The Implementation Strategy Relies Too Heavily on the Adaptive Management Process, Which Itself Relies on Flawed and Inadequate Monitoring Programs

Due to the fact that the ULAR and USGR EWMPs use the Exceedance Volume approach to establish a "recipe for compliance" rather than name specific projects that will be implemented, the robustness of the adaptive management process is critical to success of the approach. As noted in the previous section, a detailed methodology must be developed to establish equivalency between projects selected and volume targets, particularly in cases where flow-through, rather than retention BMPs are proposed. The adaptive management sections in both EWMPs, however, do not come close to providing the level of detail necessary to achieve

²⁸ Upper Los Angeles River EWMP, fn 25 at 6-12; Upper San Gabriel River EWMP, fn 12 at 70.

²⁹ Upper Los Angeles River EWMP, at 7-2; Upper San Gabriel River EWMP, at 90.

³⁰ Upper Los Angeles River EWMP, at -24; Upper San Gabriel River EWMP, at 84.

Mr. Sam Unger, Executive Officer RWQCB Los Angeles Region August 31, 2015 Page 12

these goals. These sections merely describe the need to show equivalency,³¹ while failing to actually describe how this would be accomplished.

Another issue that is significantly related to the adaptive management process and critical to its success is the strength and adequacy of the Coordinated Integrated Monitoring Programs (CIMPs). In addition to the EWMPs, Permittees also develop CIMPs to collect water quality data and measure the effectiveness of the EWMPs. The CIMPs, therefore, is the ultimate driver for Permittees' decisions regarding future adaptive management of their EWMPs. However, as Environmental Groups have pointed out previously, the draft CIMPs developed by the EWMP Groups suffered from a litany of flaws. The Unfortunately, Permittees' revised CIMPs failed to address most of the Environmental Groups' concerns. Despite the deficiencies that remain in the revised CIMPs, the Regional Board Executive Officer recently conditionally approved all of the revised monitoring programs; however, the conditions are themselves insufficient because they fail to address all of the CIMP inadequacies.

While Environmental Groups have not seen the final draft CIMPs that were submitted by the EWMP Groups pursuant to the conditional approval letters (and we reserve the right to comment on those final CIMPs once they are issued to the public), the current state of the revised CIMPs is alarming because without an adequate CIMP in place, Permittees cannot engage in a meaningful adaptive management process. The State Board has stated that the adaptive management provisions of the 2012 Permit is one of the main reasons the EWMP process can ensure the necessary rigor and accountability to effectively and timely achieve water quality standards.³⁵ However, the success of the adaptive management process depends on the effectiveness of the CIMPs, therefore, at a minimum, the CIMPs must meet the substantive requirements of the Permit in order to ensure that Permittees can appropriately adapt the EWMP in response to monitoring results and make modifications only when necessary.

E. There is Insufficient Analysis to Back up the Claims About What can be Achieved Through Green Streets Implementation and Regional BMPs Implemented on Privately Owned Lands

The ULAR and USGR EWMPs rely on a tremendous amount of green streets implementation for compliance. While Environmental Groups are in favor of distributed projects conceptually, practically speaking, it is unclear whether the degree of implementation proposed is achievable. We do, however, commend the EWMP Groups for discussing the need for streamlining the process of green infrastructure project implementation, but more analysis is

³¹ Upper Los Angeles River EWMP, at 8-6; Upper San Gabriel River EWMP, at 108.

³² See Environmental Groups' Comments on Enhanced Watershed Management Program Work Plans and Monitoring Plans Pursuant to Requirements under the Los Angeles County Municipal Separate Storm Sewer System Permit, NPDES Permit No. CAS004001, Order No. R4-2012-0175, including attached Exhibits A-K (September 16, 2014).

³³ See Appendix A to this letter: Environmental Groups' Table of CIMP Deficiencies.

³⁵ Final Order, at 38.

needed to demonstrate that the amount of proposed green street projects are actually feasible and achievable. In addition, the EWMPs also rely heavily on regional BMPs implemented on privately owned lands to achieve compliance, with this portion of the "recipe" accounting for around 30% of the total capacity. However, due to the uncertainty around the ability to acquire such lands as well as the associated costs of land acquisition, the practicality and achievability of this goal is questionable.

F. The EWMPs Lack Sufficient Detail to Achieve Load Reductions Assumed From Institutional BMPs

In all of the EWMPs reviewed by Environmental Groups, institutional BMPs are assumed to account for between 5% and 10% of the load reduction with no data to support these assumptions. These goals may be achievable but require a structure dedicated to their attainment. However, there is little evidence of the development of an institutional framework and programs to reach these levels, either in the EWMPs or, apparently, anywhere else in the jurisdiction's organizations. The mechanisms are straightforward technologically but much more complex institutionally. Applying them successfully relies on a host of actions broadly spread through the affected communities, the participation of various jurisdictional agencies and numerous agency personnel, and cooperation by many private citizens. Lacking a structure to implement them makes the assumptions questionable and requires evaluation of the consequences of not meeting the goals.

Further, the ULAR EWMP suggests that institutional controls will be sufficient to achieve compliance with Category 2 and 3 dry weather metals WBPCs, ³⁶ while the USGR EWMP states that these will be sufficient to control all dry weather metals. ³⁷ As stated above, there is little data and little structure built into the EWMPs to provide assurance that these load reductions will be achievable through these programs. In addition, it is not clear how it was determined that a 5% or 10% reduction would be what is required to achieve compliance with a number of the metals WBPCs since zinc, copper, and lead were the only metals that were modeled. The EWMPs state that this assumption is made in part due to the infrequency of dry weather metals exceedances, ³⁸ but it seems that the ability for minimum control measures to address these exceedances should be more dependent on the actual magnitude of the exceedances rather than their frequency.

G. In at Least Two Instances, the RAA's Model Calibration Regularly Diverges From Observed Values at Higher Stream Flows

For the ULAR and USGR EWMPs, although the model calibration met the parameters specified in the RAA Guidelines,³⁹ it seems to regularly diverge from observed values at higher

³⁶ Upper Los Angeles River EWMP, at 6-15.

³⁷ Upper San Gabriel River EWMP, at 77.

³⁸ Upper Los Angeles River EWMP, at 6-15; Upper San Gabriel River EWMP, at 77.

³⁹ Los Angeles Regional Water Quality Control Board, Guidelines for Conducting Reasonable Assurance Analysis in a Watershed Management Program, Including an Enhanced Watershed

Mr. Sam Unger, Executive Officer RWQCB Los Angeles Region August 31, 2015 Page 14

stream flows.⁴⁰ Both the ULAR and USGR EWMPs are designed around a relatively extreme condition (i.e., the 90th percentile storm), yet it is not clear whether an analysis was conducted to determine how the model would perform specifically at the stream flows expected from such a storm.

H. The Analysis for LID BMPs is Limited to the Consideration of Only Two Approaches: Biofiltration and Bioretention

In all of the draft EWMPs that Environmental Groups reviewed, the analyses assume low impact development (LID) BMPs would be a 50/50 split between biofiltration (underdrained) and bioretention (not underdrained). First, these two practices are not the only LID BMPs that might be chosen for the applications, yet others received zero consideration. Second, their capabilities differ considerably. Open-draining bioretention can infiltrate and evaporate a large fraction, even all, of the influent runoff, thus greatly or even fully diminishing pollutant loadings. The best evidence is that underdrained biofiltration, as normally constructed, is limited to withholding through evaporation roughly 30% of the runoff received. Load reductions also benefit from pollutant concentration decreases but generally do not approach those achieved with open-draining bioretention.

Furthermore, there was no examination in the EWMPs of the feasibility of reaching 50% bioretention capability, or, alternatively, of surpassing it and doing better with load reduction. While the best procedure would be to conduct that examination, as well as to consider other LID BMPs, a substitute in the absence of these steps is to conduct a sensitivity analysis to examine the implications of other arrangements (e.g., a 70/30 or 30/70 split) and see how the results change. The purpose in this case would be to add assurance that the LID BMPs proposed would actually reach the target load reductions (TLRs) if field conditions ultimately dictate a different scenario than represented by the primary model assumption.

I. The Assumptions Regarding Redevelopment are Inadequate

For the NSMBCW and Beach Cities EWMPs, achieving TLRs further relies on BMP installation during redevelopment: (1) from 2003 to the present – as prescribed by the 2001 MS4 Permit's Standard Urban Stormwater Management Program (SUSMP) provisions; and (2) from

Management Program (March 25, 2014), available at

http://www.swrcb.ca.gov/rwqcb4/water_issues/programs/stormwater/municipal/watershed_management/docs/RevisedRAAModelingCriteriaFinal-withAtts.pdf.

⁴⁰ See Upper Los Angeles River EWMP, Figures A-10, A-12, and A-16; see also Upper San Gabriel River EWMP, Figures C-1-6, C-1-13, C-1-17, and C-1-19.

⁴¹ Horner, R.R., Section 4-2, Protection and Restoration Strategies for Watersheds and Tributaries; Chapter 4: A Science-Based Review of Ecosystem Protection and Restoration Strategies for Puget Sound and Its Watersheds; Puget Sound Science Update., Puget Sound Partnership (2010)

the present forward – according to the 2012 Permit's LID requirements. ⁴² However, the Permittees did not conduct an examination of actual achievements of stormwater treatment BMPs in the past. For various reasons, regulatory requirements are usually not completely fulfilled. Furthermore, there was no particular attention given to an enhanced institutional framework and programs to advance application of the present Permit requirements. As with the assumptions regarding programmatic BMPs and residential incentives, lacking verification of historical performance and a solid structure to advance future implementation makes the assumptions uncertain and requires appraisal of the repercussions of that uncertainty.

Moreover, Permittees' reliance on the redevelopment rates used in the EWMPs lacks justification. For example, in the Beach Cities EWMP, BMPs added through redevelopment, in the past and projected in the future, were based on redevelopment rate data from the Cities of Hermosa Beach and Manhattan Beach and, otherwise, from the Los Angeles region. There is little explanation of how the specific city rates were obtained, and no explanation at all for the regional ones. On the presumption that they are statistical means over some period, they have some statistical variance, particularly because the period over which they were likely to be derived experienced substantial economic fluctuations inevitably affecting redevelopment. This variance is one more source lending uncertainty to predictions that should be quantified and incorporated in the overall potential error analysis. For the other three EWMPs that Environmental Groups reviewed, BMPs added through redevelopment, in the past and projected in the future, were based on redevelopment rate data from the Los Angeles region. Again, there is no explanation of how these rates were obtained, and as explained above, the statistic variance is problematic.

J. In at Least Two Instances, There are Several Potential Sources of Error Associated with the Data Underlying the Model Calibration

In the NSMBCW and Beach Cities EWMPs, there are several potential sources of error associated with the data underlying modeling, with no quantitative analysis of these sources and the associated level of certainty in the forecasts of load reductions and BMPs needed to accomplish them. Potential error sources include:

• For the NSMBCW EWMP, the model flow calibration was rated as "very good" according to the Regional Board's RAA Guidance, but still has associated potential error, as evident in the deviation of points from the diagonal line in Figure 10.⁴⁵ The same data was used in the model flow calibration in the Beach Cities EWMP, and the calibration was also rated as "very good" according to the Regional Board's RAA guidance, but similar to the calibration in NSMBCW's EWMP, has associated potential error, as

⁴² North Santa Monica Beach Coastal Watersheds EWMP, at ES-5 – ES-6; Beach Cities EWMP, at ES-10.

⁴³ Beach Cities EWMP, at 2-45 - 2-46, 3-28.

⁴⁴ North Santa Monica Beach Coastal Watersheds EWMP, at 90; Los Angeles River EWMP, Table 6-7, at 6-21; Upper San Gabriel River EWMP, at 49.

⁴⁵ North Santa Monica Beach Coastal Watersheds EWMP, at 69.

evident in the deviation of points from the diagonal line in Figure 2-9 for the Santa Monica Bay (SMB) watershed and Figure 3-4 for the DC watershed.⁴⁶ These dispersions should be quantified (in terms of confidence limits or some other statistical measure of the excursion of model predictions from measured data) and taken into account in an overall analysis of the level of certainty in the model predictions and compliance demonstration.

- For the NSMBCW EWMP, the model water quality calibration is not as "good" as the flow calibration. Environmental Groups do not agree with the EWMP's conclusion that Figure 11 portrays "very good" agreement. ⁴⁷ The distributions of modeled versus measured fecal coliform measurements actually deviate fairly substantially, especially in the higher portion of the data range. Again, this dispersion should be quantified and included in the overall certainty analysis.
- In Beach Cities' EWMP, there was no model water quality calibration for the SMB watershed because of lack of data for the relevant WBPC (fecal coliforms). The EWMP mentions possible calibration when CIMP data accumulate, but it should firmly commit to doing so. For the DC watershed, water quality calibrations were performed for fecal coliforms and total zinc, portrayed in Figures 3-5 and 3-6. The fecal coliform calibration is fairly good, but the zinc calibration is not. Especially for zinc, this dispersion should be quantified and included in the overall certainty analysis.
- Neither EWMP directly models expected compliance with the bacteria exceedance day limits in the TMDL. Instead, a relationship was developed between fecal coliform loadings⁴⁹ and exceedance days, so that the latter can be estimated from a model prediction of the former variable. Figure 12 and Figure 2-10 present the relationship, a statistical regression equation, for the NSMBWC and Beach Cities EWMPs, respectively.⁵⁰ The R² value presented on the graphs indicates that loading explains 83% of the variance in exceedance days. While this represents a good relationship, it is not perfect and has potential error associated with it. It is also a product of only seven data points, and a relatively small data set itself spreads the confidence interval associated

⁴⁶ Beach Cities EWMP, at 2-28, 3-20.

⁴⁷ North Santa Monica Beach Coastal Watersheds EWMP, at 61.

⁴⁸ Beach Cities EWMP, at 20, 23.

⁴⁹ The entire subject of computing a loading for bacteria is questionable, which itself is a potential source of error. The questionable nature arises from the need to take only grab samples, and not flow-weighted composite samples, for bacteria, because of potential contamination and sample holding time considerations. Loading, being the multiplication product of concentration and flow volume, is most legitimately calculated with concentration measurements performed on a flow-weighted composite sample. However, unlike the other potential error sources discussed in this section, the error introduced by this procedure is not quantifiable. The best that can be done, short of a radical revision of procedure, is a judicious qualitative consideration of how it may affect the ultimate compliance demonstration after the quantifiable potential error sources are taken into account. Of course, the EWMP does neither. ⁵⁰ North Santa Monica Beach Coastal Watersheds EWMP, at 73; Beach Cities EWMP, at 2-30.

- with a predictive relationship. As with the other potential error sources discussed, this one too should be quantified and brought into the overall certainty analysis.
- When it was necessary to convert *Escherichia coli* (*E. coli*) measurements to fecal coliforms (FC), a ratio of *E. coli*/FC = 0.85 was assumed. A U.S. Geological Survey study found substantial variation in the ratio and quantified confidence limits. This is an additional potential source of error that should be taken into account in forecasting load reductions and specifying BMPs sufficient to provide a low risk of not meeting target reductions.

K. The Margins for Error in Reaching TLRs as a Result of BMP Implementation are Extremely Small

As explained above, for the NSMBCW and Beach Cities EWMPs in particular, there are a number of assumptions and potential error sources embedded in the analyses that create uncertainty in the predictions of load reductions achievable with the BMPs thought to be in place and proposed for future implementation.

For NSMBCW, the Permittees did not make any attempt to quantify these uncertainties and their effects on the demonstration of compliance. Table 27 summarizes that demonstration. Its last two columns show cumulative fecal coliform load reductions (resulting from all BMPs) and TLRs. Comparison of the data in these two columns shows very small margins for error in reaching the TLRs forecast to result from their implementation. For non-zero TLRs, the difference between load reduction provided and TLRs for the various analysis regions averages only 1.98%. As discussed above and shown in the table, substantial contributions to load reductions are from assumed 5% accruing from programmatic BMPs, 10% participation in home downspout disconnection, and BMPs already installed during redevelopment. The fifth column of Table 27 shows the load reductions estimated to occur as a result of downspout disconnection and redevelopment BMPs. The overall average is 4.91%. Thus, the unexamined assumptions together are credited for about 10% loading reduction. From the perspective of averages, if they fall short by just 2%, the very small 1.98% compliance margin will vanish.

Similarly, for Beach Cities, the Permittees made no attempt to quantify the uncertainties created by the EWMP's assumptions and potential error sources and their effects on the wet weather RAA demonstration of compliance. Tables 2-16 and 3-12 summarize that demonstration for the SMB watershed and DC watershed, respectively.⁵⁴ Columns toward the right side of each table show cumulative pollutant load reductions (resulting from all BMPs) and TLRs. Only two of 18 SMB watershed analysis regions were modeled to have fecal coliform TLRs. Comparison

⁵¹ North Santa Monica Beach Coastal Watersheds EWMP, Table 13 at 59; fn 14 at 70; Beach Cities EWMP, Table I-1, fn e at I-2.

⁵² Francy, D.S., D.N. Myers, and K.D. Metzker. *Escherichia coli* and Fecal Coliform Bacteria as Indicators of Recreational Water Quality, Water-Resources Investigations Report 93-4083, U.S. Geological Survey (1993), available at http://pubs.usgs.gov/wri/1993/4083/report.pdf.

⁵³ North Santa Monica Beach Coastal Watersheds EWMP, Table 27 at 108.

⁵⁴ Beach Cities EWMP, at 2-66, 3-42.

Mr. Sam Unger, Executive Officer RWQCB Los Angeles Region August 31, 2015 Page 18

of the data for these two regions in Table 2-16 shows very small margins for error in reaching the TLRs forecast to result from BMP implementation – only 1% in one case and 4% in the other. As discussed above and shown in the table, substantial, and questionable, contributions to loading reductions are from assumptions: (1) 5% accruing from programmatic BMPs, (2) 10% participation in home downspout disconnection, (3) BMPs already installed during redevelopment, and (4) assumptions that Caltrans and industrial areas will achieve their permit requirements. In the case with only 1% margin between load reduction (46% of base load) and TLR (45% of base load), these highly uncertain sources of reduced pollutant loadings are assumed to account in total for 11% of the 46%. In the case with 4% margin between loading reduction (50% of base load) and TLR (46% of base load), these highly uncertain sources of reduced pollutant loadings are again assumed to account in total for 11% of the 50%.

The DC watershed has zinc, copper, and fecal coliform WBPCs.⁵⁶ Only the Redondo Beach and Manhattan Beach portions of the watershed were modeled for the wet weather RAA. The Torrance part was not appropriately modeled or subjected to an adequate RAA, because beyond some non-structural measures, Torrance has committed only to catch basin inserts in a fraction (less than one-third) of its drain inlets. Because estimated load reductions are associated only with individual inserts, the estimates cannot be applied to the entire analysis region.⁵⁷ Failure to perform an adequate RAA for a significant part of the watershed is a violation of Permit requirements, and undermines the validity of the RAA and the EWMP.

For the Redondo Beach and Manhattan Beach portions of the DC watershed, Table 3-12 indicates the final copper and fecal coliform TLRs to be met handily, but the final zinc and interim fecal coliform TLR achievements to be marginal (0-0.1% difference in estimated load reduction and the respective TLRs for interim fecal coliforms and 3% for zinc). The questionable assumptions regarding programmatic BMPs, home downspout disconnection, BMPs already installed during redevelopment, and the Caltrans and industrial permit compliance are credited for 20% of the 79% loading reduction forecast for zinc (against a TLR of 76%), with 6% from the latter exceptionably doubtful assumption. Thus, there is no real margin, the situation also existing for the interim fecal coliform requirements. The healthy margin for copper (23%) is heavily influenced by brake pad reduction, which is thus crucial to achieve. The margin for the final fecal coliform TLR is much greater (41%) and accounted for in large measure by new regional and distributed BMPs, the completion of which is thus also crucial.

⁵⁵ Id. at 2-66.

⁵⁶ The EWMP did not model or complete a RAA for DC watershed medium-priority WBPCs (cyanide, pH, selenium, mercury, and cadmium), on the grounds of no evidence supporting linkage between the MS4 and exceedances of numeric limits for these pollutants. As a general matter, all have been detected in urban stormwater, particularly from industrial land uses. Cadmium is the fourth most commonly detected regulated metal in urban stormwater, after zinc, copper, and lead.

⁵⁷ See discussion of the inadequacy of catch basin inserts below.

⁵⁸ Beach Cities EWMP, at 3-42.

The larger point underlying all of the discussion in this section is that, as pointed out above, there are more potential sources of error (beyond the assumptions Environmental Groups have pointed out thus far). In the face of all this uncertainty, it is highly unlikely that the generally extremely slim margins allowed will lead to compliance. The responsible and essential procedure is to quantify all of these potential sources and determine what BMPs are necessary to give some set level of assurance (e.g., 90%) of achieving compliance.

L. In at Least Two Instances, Permittees Fail to Consider the Possible Intermingling of Privately Owned Stormwater Infrastructure Within the Full MS4 System

The analyses in the NSMBCW and Beach Cities EWMPs were based entirely on publically owned drainage outfalls, without consideration of intermingling of privately owned stormwater infrastructure with the MS4 system. The MS4 system is defined by the federal regulations as "a conveyance or system of conveyances (including roads with drainage systems, municipal streets, catch basins, curbs, gutters, ditches, man-made channels, or storm drains)... [o]wned or operated by a state, city, town, borough, county, parish, district, association, or other public body (created to or pursuant to state law) including special districts under state law such as a sewer district, flood control district or drainage district..." Comingled "public" and "private" stormwater, therefore, is regulated by the Permit, and is the responsibility of the municipal Permittees. Thus, the NSMBCW and Beach Cities EWMPs illegally exclude the analysis of a significant source of pollutant loads to receiving waters, and thereby limit the analysis of reductions required on that basis. Without inclusion of all MS4 discharges, the EWMPs cannot ensure compliance with RWLs or TMDL-specific limitations, and therefore do not comply with the requirements of the 2012 Permit.

M. In at Least One Instance, No Analysis of Standards Applicable to Discharges to ASBS are Included, and Existing Data for Discharges to ASBS are Not Included in the Modeling Exercise or the EWMP

Beyond referencing the draft Compliance Plan and draft Pollution Prevention Plan (ASBS Plans), the NSMBCW EWMP ignores the standards applicable to the receiving waters, designated as Areas of Special Biological Significance (ASBS), as well as the data collected in the receiving waters pursuant to the State Board's ASBS program. The NSMBCW EWMP's approach to ASBS discharges is inadequate for at least two reasons:

- 1) The draft ASBS Plans are inadequate and do not meet the requirement of either the ASBS Exception⁶⁰ or the 2012 Permit;
- 2) The EWMP applies the wrong water quality standards, and ignores extensive available sampling data, rendering its analysis incomplete and inconsistent with Permit requirements.

⁵⁹ 40 C.F.R. §122.26(b)(8).

⁵⁰ State Water Board Resolution No. 2012-0012, as amended by 2012-0031 (ASBS Exception).

NRDC and Los Angeles Waterkeeper submitted comments on the draft ASBS Plans detailing their inadequacies in January 2015.⁶¹ In summary:

- The ASBS Plans fail to address non-stormwater discharges, which are strictly prohibited into the ASBS. Dry weather discharges were observed by Permittees 73 times in 2012 and 2013, even with reconnaissance on only eight dates; yet, the ASBS Plans propose nothing beyond existing outreach and education programs.
- The ASBS Plans improperly exempt pipes smaller than 18 inches diameter from meaningful pollution control. This arbitrary and illegal definition eliminates dozens of MS4 discharge pipes from control.
- Receiving water sampling conducted pursuant to ASBS requirements demonstrate alteration of natural water quality concerning selenium, total polyaromatic hydrocarbon, and mercury. Although end-of-pipe sampling demonstrates exceedances of Ocean Plan⁶² Instantaneous Maximum limits for ammonia and a number of metals, the ASBS Plans neither acknowledge these exceedances, nor propose to meet compliance, either by meeting Ocean Plan limits or reducing baseline pollutant discharges by at least 90%.

Rather than relying on these flawed plans, the NSMBCW EWMP must conduct its own RAA, based on all available data, and the applicable standards. Because the ASBS was the focus of regulatory attention at the State Board level for a number of years, considerable data is available. The State Board collected outfall and receiving water data in developing the ASBS Exception. Under the terms of the Exception, Los Angeles County and Malibu collected outfall and receiving water data beginning in 2013. However, the NSMBCW EWMP nowhere references this data – data collected by the municipalities conducting the EWMP analysis – and apparently failed to include the data in the modeling exercise. Further, the ASBS Exception requires that dischargers develop plans to achieve either: 1) Ocean Plan Instantaneous Maximum limits at all discharges points, or 2) 90% reduction in pollutant loads based on an articulated baseline calculation. Compliance is required within six years, or 2019. Again, the NSMBCW EWMP fails completely to consider these applicable standards, or the compliance deadline, as set out in the ASBS Exception.

Because the NSMBCW EWMP effectively eliminates consideration of ASBS data, or ASBS regulatory requirements, it fails to comply with state and federal law, and the requirements of the 2012 Permit.

⁶¹ See Appendix B to this letter: NRDC and LA Waterkeeper Comments on ASBS 24 Draft Los Angeles County Compliance Plan and Pollution Prevention Plan (January 13, 2015).

⁶² State Water Resources Control Board, Water Quality Control Plan: Ocean Waters of California (2012), available at http://www.swrcb.ca.gov/water_issues/programs/ocean/docs/cop2012.pdf.

⁶³ ASBS Exception, Attachment B, at I.A.2.d.

⁶⁴ Id. at Att.B, at I.A.3.e.

N. There is Insufficient Data to Demonstrate Reasonable Assurance of Compliance with Applicable Dry Weather Permit Limits

For NSMBCW, the EWMP assumes reasonable assurance is demonstrated for a compliance monitoring location (CML) if any one of four criteria is met, namely:

- Diversion or infiltration eliminates all dry weather discharge, or disinfection is provided and is effective (claimed for two CMLs);
- There are no jurisdictionally owned MS4 outfalls (claimed for eight CMLs);
- If all bacteria exceedance day requirements are met in four of the past five years and in the last two years (claimed for one CML); and/or
- If dry weather discharges have been eliminated (claimed for 18 CMLs).⁶⁵

Two of these claims are very questionable. Given the EWMP's failure to consider the interrelationship between private and public drainage, the second criterion and the claims asserted regarding it are problematic. Concerning the fourth criterion and the extensive claims associated with it, outfalls were screened on only eight dates in 2014 and 2015 for the EWMP effort. There is no detail on the observations, only the inclusion of a note to Table 29 stating that the associated column entry of "yes" indicates that no dry weather flows were present. However, the data collected in the ASBS assessment and summarized above shows extensive dry weather discharges occurring in the ASBS portion of the study area.

For the SMB watershed, the Beach Cities EWMP assumes reasonable assurance is demonstrated for a CML if any one of three criteria is met, namely:

- Diversion or infiltration eliminates all dry weather discharge, or disinfection is provided and is effective (claimed for eight CMLs);
- There are no jurisdictionally owned MS4 outfalls (claimed for two CMLs); and/or
- If dry weather discharges have been eliminated (not determined). 66

The claim relative to the second criterion is questionable due to the EWMP's lack of consideration of the interrelationship between private and public drainage. Additionally, no screening has been conducted to apply the third criterion. As a result, the dry weather RAA could not be completed for three of 12 CMLs. An incomplete RAA is a violation of Permit requirements.

The DC watershed did not receive even this level of attention. The analysis is brief, qualitative, and unconvincing. Its primary basis is "... education, enforcement, and behavioral modification ..."⁶⁷ in Torrance and, in each city, water conservation regulations. The only substantive provision is building two regional BMPs in Redondo Beach and Manhattan Beach,

⁶⁵ North Santa Monica Beach Coastal Watersheds EWMP, at 46-47.

⁶⁶ Beach Cities EWMP, at 2-19.

⁶⁷ Id. at 3-43.

installed primarily for wet weather control but also available for dry weather service. This single feature does not constitute a full RAA.

O. In at Least Two Instances, There is Very Little to No Discussion on How Trash Reduction Requirements will be Met

Both the NSMBCW and Beach Cities EWMPs are very weak on specifying how trash reduction requirements will be met. The plans say no more than there will be phased catch basin retrofits to meet the 20% per year reduction targets. Moreover, the plans give no information, or any sign of thinking about, such subjects as: (1) what trash source controls might be brought to bear on the problem, (2) the equipment that will be used in the retrofits, (3) the rate at which it must be installed to meet the targets, (4) where and when it can be most strategically placed, and (5) what options there are if targets are not met.

P. The Claims About Removal Efficiencies by Catch Basin Inserts are Questionable

Appendix B of the Beach Cities EWMP covers the RAA for the DC watershed within the city of Torrance. The central feature of Torrance's proposed contribution to meeting TLRs is the installation of inserts in less than one-third of the catch basins in the subwatershed. The appendix cites insert manufacturers' literature, an unreliable gauge of performance without independent verification, and a few studies to claim questionably high catch basin insert removal efficiencies for the pollutants of interest.

Appendix B presents what it terms a "literature review" in its own Appendix B. However, this latter appendix omits some studies cited in the text and contains only some manufacturers' "fact sheets" and one very long report of a study completely concerned with removal of oil and grease, not one of the WBPCs. The items are just pasted into the appendix with no assessment of their contents and no development and justification of conclusions used in the RAA. It is thus not a literature review at all. The review also omits studies not supporting its claims. A particular example is the Caltrans BMP Retrofit Pilot Program. ⁶⁹ This study found two different inserts to provide only 0-7% mass loading reduction efficiencies for copper, lead, and zinc. The inserts also needed substantial maintenance attention, including during storms; i.e., they did not operate passively and unattended. With this experience, Caltrans did not adopt inserts as an accepted BMP.

An additional weakness of the Torrance RAA coverage of drain inlet inserts is citing performance in terms of pollutant concentration reduction efficiency, instead of mass loading reduction efficiency as used by Caltrans. As has been widely discussed in the literature, percentage concentration reduction efficiency is a misleading concept. This measure can be manipulated by feeding high concentrations into the unit and measuring a respectable percentage reductions but still having relatively high concentrations in the effluent.

⁶⁸ North Santa Monica Beach Coastal Watersheds EWMP, at 131; Beach Cities EWMP, Table ES-12, at ES-25.

⁶⁹ California Department of Transportation, *BMP Retrofit Pilot Program Final Report* (January 2004), available at http://www.dot.ca.gov/hq/oppd/stormwtr/Studies/BMP-Retro-fit-Report.pdf.

Mr. Sam Unger, Executive Officer RWQCB Los Angeles Region August 31, 2015 Page 23

IV. Conclusion

Based on the deficiencies noted above, the draft EWMPs are not in compliance with the program development requirements pursuant to the 2012 Permit. The Regional Board should review all of the submitted EWMPs in light of our comments here, and should not approve any EWMPs that are in violation of Permit requirements. Environmental Groups appreciate this opportunity to comment on the draft EWMPs. Please feel free to contact us with any questions or concerns you may have.

Sincerely,

Becky Hayat Staff Attorney

Natural Resources Defense Council

Rita Kampalath

Science and Policy Director

Heal the Bay

Daniel Cooper

Los Angeles Waterkeeper

APPENDIX A

ENVIRONMENTAL GROUPS' TABLE OF CIMP DEFICIENCIES

Table of CIMP Deficiencies

without No correction made in revised CIMP without No correction made in revised CIMP	Environmental Groups' Comments from September 16, 2014	Analysis of Revised CIMPs	Conditional Approval Requirements
owing land use in monitoring location drainage areas, occurection made in revised CIMP and of storm drains and outfalls occured approval on an annual rather than biannual basis scontinuation of some monitoring sites or sone monitoring outfall per jurisdiction rather than biannual basis based on results of monitoring some monitoring outfall per jurisdiction rather than no correction made in revised CIMP some monitoring locations do not cover full an anagement area by coastal Watersheds No correction made in revised CIMP ananagement area as two outfall monitoring locations No correction made in revised CIMP ananagement area as two outfall monitoring locations No correction made in revised CIMP are two outfall is and correction made in revised CIMP are two outfall monitoring locations No correction made in revised CIMP are two outfall is and correction made in revised CIMP are two outfall monitoring locations No correction made in revised CIMP are two outfall is and correction made in revised CIMP are two outfall monitoring locations No correction made in revised CIMP are two outfall is and correction made in revised CIMP are two outfall monitoring locations are two outfall is and correction made in revised CIMP are the cor	Upper Los Angeles River		
owing land use in monitoring location drainage areas, no correction made in revised CIMP ocess for modifying CIMP in certain cases without and approval on an annual rather than biannual basis acontinuation of some monitoring sites or shared on results of monitoring outfall per jurisdiction rather than nonitoring outfall per jurisdiction rather than nonitoring locations do not cover full nonitoring locations do not cover full nonitoring locations as two outfall monitoring locations are receiving water site only sampled when outfall is no correction made in revised CIMP n	Forgoes sensitive species screening for toxicity and defers <i>C. dubia</i>	No correction made in revised CIMP	No requirements to address deficiency
ocess for modifying CIMP in certain cases without are deproval on an annual rather than biannual basis Gabriel River Scontinuation of some monitoring sites or sone monitoring outfall per jurisdiction rather than selection per HUC-12 Monica Bay Coastal Watersheds P makes review of adequacy of monitoring locations on to cover full nanagement area Strong makes review of adequacy of monitoring locations outfall is no correction made in revised CIMP and a correction made in revised CIMP nanagement area No correction made in revised CIMP no correction made in revised CI	No maps showing land use in monitoring location drainage areas, and no full map of storm drains and outfalls	No correction made in revised CIMP	No requirements to address deficiency
scontinuation of some monitoring sites or some monitoring of monitoring search on results of monitoring search on results of monitoring outfall per jurisdiction rather than soliction per HUC-12 **Monica Bay Coastal Watersheds** **Monica Bay Coastal Watersheds** **Proposition per HUC-12 **Monica Bay Coastal Watersheds** **Proposition per HUC-12 **Monica Bay Coastal Watersheds** **Proposition per HUC-12 **Proposition made in revised CIMP and a proposition made in revised CIMP	Proposes process for modifying CIMP in certain cases without Regional Board approval on an annual rather than biannual basis	No correction made in revised CIMP	No requirements to address deficiency
scontinuation of some monitoring sites or shared on results of monitoring outfall per jurisdiction rather than sdiction per HUC-12 The Monica Bay Coastal Watersheds The Monica Bay Coastal Watershed CIMP The Monica Bay Coastal Watershed CIMP The Monica Bay Coastal Watersheds The Monica Bay Coastal Watersheds The Monica Bay Coastal Watershed CIMP The Monica Bay Coastal CIMP The Monica Ba	Upper San Gabriel River		
se one monitoring outfall per jurisdiction rather than sdiction per HUC-12 ### Monica Bay Coastal Watersheds ### Monitoring locations do not cover full nanagement area ### No correction made in revised CIMP ### Receiving water site only sampled when outfall is no correction made in revised CIMP #### No correction made in revised CIMP #### No correction made in revised CIMP #### No correction made in revised CIMP ##### No correction made in revised CIMP ###################################	Proposes discontinuation of some monitoring sites or constituents based on results of monitoring	No correction made in revised CIMP	No requirements to address deficiency
p makes review of adequacy of monitoring locations p makes review of adequacy of monitoring locations ater monitoring locations do not cover full management area st two outfall monitoring locations receiving water site only sampled when outfall is No correction made in revised CIMP	Only includes one monitoring outfall per jurisdiction rather than one per jurisdiction per HUC-12	No correction made in revised CIMP	No requirements to address deficiency
p makes review of adequacy of monitoring locations ater monitoring locations do not cover full nanagement area st two outfall monitoring locations receiving water site only sampled when outfall is No correction made in revised CIMP	North Santa Monica Bay Coastal Watersheds		
ater monitoring locations do not cover full nanagement area se two outfall monitoring locations receiving water site only sampled when outfall is No correction made in revised CIMP No correction made in revised CIMP No correction made in revised CIMP No correction made in revised CIMP	Scale of map makes review of adequacy of monitoring locations impossible	No correction made in revised CIMP	No requirements to address deficiency
receiving water site only sampled when outfall is No correction made in revised CIMP No correction made in revised CIMP	Receiving water monitoring locations do not cover full watershed management area	No correction made in revised CIMP	No requirements to address deficiency
receiving water site only sampled when outfall is No correction made in revised CIMP s	Only includes two outfall monitoring locations	No correction made in revised CIMP	No requirements to address deficiency
	receiving water site only sampl	No correction made in revised CIMP	No requirements to address deficiency
	Beach Cities		
No correction made in revised CIMP	Rotating, biannual sampling schedule is inappropriate	No correction made in revised CIMP	No requirements to address deficiency
Definition of significant non-stormwater discharge should not be No correction made in revised CIMP deficiency	stormwater dis	No correction made in revised CIMP	No requirements to address deficiency

APPENDIX B

NRDC AND LA WATERKEEPER COMMENTS ON ASBS 24 DRAFT LOS ANGELES COUNTY COMPLIANCE PLAN AND POLLUTION PREVENTION PLAN (JANUARY 13, 2015)



Dr. Maria de la Paz Carpio-Obeso Chief, Standards Unit California State Water Resources Control Board Division of Water Quality Watersheds, Oceans, and Wetlands Unit P.O. Box 100 Sacramento, CA, 95812-0100 MarielaPaz.Carpio-Obeso@waterboards.ca.gov

Re: Los Angeles Waterkeeper and

Natural Resources Defense Council Comments;

ASBS 24 Draft Los Angeles County Compliance Plan,

Pollution Prevention Plan

Dear Dr. Carpio-Obeso,

In September of 2014, consistent with a one-year extension granted by State Board staff, Los Angeles County ("County") and the Los Angeles County Flood Control District ("Flood District") submitted a draft Compliance Plan ("CP") and a draft Pollution Prevention Plan ("PPP") pursuant to the requirements of the ASBS Exception, Resolution Number 2012-0012 as amended by 2012-0031 ("Exception").

Los Angeles Waterkeeper ("Waterkeeper") and Natural Resources Defense Council ("NRDC") have had an opportunity to review the draft plans. Unfortunately, the plans fail to comply with the requirements of the Exception in numerous basic ways that prevent them from providing a means of eliminating the discharge of Waste to the ASBS. In summary, while the plans identify 1) non-stormwater discharges to the ASBS; 2) alterations of natural water quality caused by storm water discharges; and 3) storm water discharges above Ocean Plan objectives, the plans fail to propose measures to address them.

Given these failures, the plans do not comply with the requirements of the Exception and cannot serve as a basis for the County and the Flood District's implementation of the Exception's other substantive provisions. Waterkeeper and NRDC request that the State Board reject the draft plans, with direction to the County and Flood District to correct the plans' deficiencies. Given that a Final CP is due in September of 2015 at the latest, Waterkeeper and NRDC request that State Board Staff act on this request promptly.

Waterkeeper and NRDC's detailed comments follow.

I. The CP and PPP Fail to Address Non-Stormwater Discharges

The Exception allows the discharge of Waste to the ASBS only when in compliance with the terms and conditions of the Exception. Exception Att. B at I.A.1.a-d. Further, the Exception does not cover non-stormwater discharges, except for six limited categories of dry weather discharges:

- (a) Discharges associated with emergency fire fighting operations.
- (b) Foundation and footing drains.
- (c) Water from crawl space or basement pumps.
- (d) Hillside dewatering.
- (e) Naturally occurring groundwater seepage via a storm drain.
- (f) Non-anthropogenic flows from naturally occurring stream via a culvert or storm drain, as long as there are no contributions of anthropogenic runoff.

Exception Att. B at I.A.1.e. And in all events these authorized non-stormwater discharges cannot cause or contribute to violations of Ocean Plan objectives or contribute to alterations of natural water quality. Id.

Pursuant to the Exception requirements, a Compliance Plan must "describe the measures by which all non-authorized non-storm water runoff (e.g., dry weather flows) has been eliminated." Id. at I.A.2.b. The County and the Flood District's CP reports dry weather outfall inspections during January, February, March and April of 2012, and February, March, May and July of 2013. CP at 50-51, Table 3-3 and 3-4. The County observed dry weather discharges on occasions on these inspections, many of them repeat observations. Some of these discharges are characterized as "Hillside dewatering," or "Natural stream," but the plan provides no data to support these characterizations, nor does it categorize any of the discharges as permitted or unpermitted. The CP also distinguishes, without basis, between discharges that land on the beach in the ASBS, and those that flow to the surf line. CP at 49. The CP proposes no measures beyond existing outreach programs to address these continuing violations of the Exception and Ocean Plan standards—particularly the numerous dry weather flows that the plan reports as not reaching the "surf."

The PPP reports no dry weather inspections, and as with the CP, proposes no additional measures to address non-storm water discharges.

Given the unabated dry weather discharges from the County and Flood District's outfalls to the ASBS, continuing the existing failed outreach and education programs will not achieve compliance with the Exception, the LA County MS4 Permit, and the Clean Water Act. The County must propose in the CP and PPP, and immediately implement, appropriate structural BMPs, such as infiltration swales, trenches, or basins, to stop dry weather discharges.

¹ This total includes non-stormwater discharges from 10 outfalls that the CP identifies as "ownership unknown." CP at 19.

II. The CP and PPP Fail to Address the County and Flood District's Contribution to Alteration of Natural Water Quality

The Exception prohibits discharges that alter natural water quality in an ASBS. Exception Att. B. at I.A.1.b; I.A.1.e.3. The Exception provides 6 years to achieve compliance with these prohibitions. Exception Att. B. at I.A.3.e. However, the draft CP must include a strategy to comply with all special conditions, including maintaining natural water quality. Exception Att. B. at I.A.3.b; *id.* at I.A.2, 2.d., and 2.g. The draft CP must describe a time schedule to implement structural controls to meet the special conditions, and ultimately be included in the County and Flood Districts' SWMP submitted pursuant to the County MS4 Permit. Id. at I.A.3.b.

Further, where receiving water monitoring indicates that storm water runoff is causing or contributing to alteration of natural water quality, the County and Flood District are required to submit an additional report within 30 days of receiving the results. Exception Att. B. at I.A.2.h. The report must:

- 1) identify the constituents in storm water altering natural water quality and the source of the constituents;
- 2) describe BMPs in place, proposed in SWMPs for future implementation, and any additional BMPs to prevent alteration of natural water quality; and
- 3) provide an implementation schedule. Id.

Based on safety limitations and lack of discharge to receiving waters, the CP and PPP report receiving water sampling primarily at one location, S02, at a 36 inch storm drain at Escondido Beach. A single sample was collected at S01, a 60 inch storm drain at Zuma Beach. S02 was sampled during storm events on 19 February and 8 March 2013, and 28 February 2014. S01 was also sampled on 28 February 2014. CP at 61-70.²

Using the analysis required by the Exception, the CP reports that stormwater discharges from S01 and S02 contributed to alteration of natural water quality for selenium, total PAH, and mercury. CP at 67-69.

Despite this admission by the County and the Flood District that discharges from their outfalls are causing or contributing to alteration of natural water quality, neither the CP nor the PPP propose any strategy to address this violation, let alone a time schedule to implement structural controls identified by that strategy, in violation of the Exception. Exception Att. B at I.A.1.b, I.A.2, I.A.3.b and e. The CP and PPP fail to address in any way this core requirement of the Exception. The County and Flood District seem to conflate two independent requirements of the Exception. One is not to alter natural water quality. *See id.* Another is to implement BMPs to

² This sampling scheme itself violates the Exception's monitoring requirement that three samples must be collected during "each storm season." *See* Exception Att. B. at IV.B.2.b. February 2013 and February 2014 are different storm seasons.

achieve Ocean Plan limits or a 90% pollutant load reduction. See id. at I.A.2.d. The County and Flood District instead assume that if natural water quality is exceeded, then only the constituents that exceed natural water quality must achieve Ocean Plan limits. See CP at 71, 76-77. That is a misreading of the Exception.

Further, information currently available to Waterkeeper and NRDC indicates that the County and Flood District have failed to submit to the State Board the report required by Exception section I.A.2.h, due within 30 days of receiving results indicating the alteration of natural water quality. At the latest the County and Flood District received the S01 and S02 sampling results 30 days after the February 2014 sampling event, or March of 2014. All documents relating to ASBS Exception compliance for the County and Flood District in the possession of the State Board were produced to Waterkeeper in September 2014 and no such report was included. Therefore the County and Flood District have not complied with this additional reporting requirement.

III. The CP and PPP Fail to Propose BMPs to Achieve Either Ocean Plan Limits or 90% Pollutant Reduction

The Exception requires that the CP include:

BMPs to control storm water runoff discharges (at the end-of-pipe) during a design storm [that] shall be designed to achieve on average the following target levels:

- 1) Table B Instantaneous Maximum Water Quality Objectives in Chapter II of the Ocean Plan; or
- 2) A 90% reduction in pollutant loading during storm events, for the applicant's total discharges.

Exception Att. B at I.A.2.d. The County and the Flood District conducted end of pipe monitoring in 2013 and early 2014 at between 17 and 21 outfalls to the ASBS, with smaller outfall samples analyzed for a limited range of constituents. CP at 71-75. In these samples the County and the Flood District report repeated exceedances of Ocean Plan Instantaneous Maximum limits, including ammonia, cadmium, chromium, copper, lead, nickel, zinc, and high concentrations of PAH, pyrethroids, and TSS. Id. The County had previously reported elevated concentrations of copper, chromium, and PAH in its exception application, and the State Board documented exceedances of Ocean Plan standards of these parameters, as well as acute and chronic toxicity, in County discharges to the ASBS. See Program Final Environmental Impact Report, Exception to the California Ocean Plan for ASBS Discharge Prohibition for Storm Water and Non-Point Source Discharges, with Special Protections (SWRCB, 21 Feb 2012) at 212-228.

Despite reporting sampling results documenting ongoing and alarming levels of toxic and conventional pollutants discharging to the ASBS, the CP and PPP propose no strategy either to

reduce baseline pollutant loads by 90%, or to meet Ocean Plan limits. Instead, the CP argues that because discharges from S01 and S02, the only two of the County's 57 outfalls to ASBS 24 analyzed, were determined to contribute to alteration of natural water quality for selenium, total PAH, and mercury, only those pollutants need to be addressed by comparing them to Ocean Plan limits. CP at 77. This cramped and erroneous interpretation is contrary to the plain language of the Exception, which makes no link between the design standard for BMPs in the CP, and the parameters identified in the natural water quality analysis.

Because the CP and PPP fail to include a BMP strategy designed to comply with the requirements of Section I.A.2.d of the Exception, they are inadequate and must be revised.

IV. The CP and PPP Attempt to Exempt Pipes Less than 18 Inches from NPDES Permit Requirements

Under the heading *Pollution Prevention Plan Objective and Scope*, the PPP states:

This Plan focuses on source discharges not regulated under the National Pollutant Discharge Elimination System (NPDES) permit (SWRCB, 2012a). The Parties have prepared a Compliance Plan, under a separate cover, to evaluate sources regulated under the NPDES permit that include outfalls that have associated storm networks that drain significant areas and entirely or partially maintained by an agency. These NPDES permit regulated sources coincide with conveyances that are equal to or greater than 18 inches in size that discharge directly to the ASBS shoreline.

PPP at 1. The CP contains a similar statement. CP at 1 ("point sources identified in this document coincide with conveyances that are equal to or greater than 18 inches in size").

Based on this novel definition of point source discharge and an MS4 system under the Clean Water Act, the PPP includes storm water pipes or other man made conveyances (point sources) (see, e.g., PPP at 35)—a plan limited under the terms of the Exception to Nonpoint Source Discharges. Exception at Att. B at I.B.2.

Neither the LA County MS4 Permit (NPDES Permit No. CAS004001), nor the Clean Water Act definition of Point Source Discharges include an exemption for storm water pipes of 18 inches or less, or that drain "insignificant areas." See MS4 Permit, Attachment A (Definitions); 40 CFR 122.2; 40 CFR 122.26(b)(8)-(9). In fact 18 inch storm water pipes discharging to the Pacific Ocean are without question man made conveyances discharging to waters of the United States, and MS4 pipes covered by the LA County MS4 Permit. Similarly, gutters and drains are man-made conveyances of storm water. Further, any point source discharges not covered by the MS4 Permit are not eligible for coverage under the Exception. See Exception Att. B at I.A.1.a(1).

Because the PPP improperly includes point source discharges in a planning document limited to non-point source discharges, and the CP improperly excludes certain point source discharges, both the CP and the PPP are inconsistent with the requirements of the Exception.

V. Conclusion

The County and Flood District's draft Exception compliance documents are inconsistent with the requirements of the Exception, and as a result fail to achieve compliance with the immediate requirement for elimination of non-storm water discharges, and will fail to prevent alteration of natural water quality within the timeline set out in the Exception compliance schedule. Therefore Waterkeeper and NRDC request that State Board staff reject the plans, and direct the County and Flood District to redraft the plans to include:

- An immediate plan to implement a comprehensive inspection program to identify all County and Flood District non-storm water discharges to ASBS 24;
- 2) An immediate plan to implement structural BMPs to eliminate non-storm water discharges to ASBS 24, including an implementation schedule not to exceed 12 months;
- A plan to implement structural BMPs, including an implementation schedule, to achieve natural ocean water quality by 2018;
- 4) Submission of reports in accordance with Exception Att. B at I.A.2.h;
- A plan to implement structural BMPs, including an implementation schedule, to achieve either compliance with Ocean Plan Objectives, or 90% reduction from baseline, on or before 2018, from *all* outfalls to the ASBS and for *all* parameters;
- Proper inclusion of all point source discharges that are part of the County/Flood District MS4 in the CP, with only non-point source discharges in the PPP;
- 7) All revisions to be submitted within 120 days, to ensure approval of a compliance Final CP and PPP by September 2015.

Thank you again for your anticipated attention to this matter. Please call Liz Crosson, Executive Director of Los Angeles Waterkeeper at (310) 394-6162 x100 with questions about any of the above.

Regards,

Liz Crosson

Los Angeles Waterkeeper

Exhibit D- Regional Board Executive Officer's EWMP Approval Letter dated April 19, 2016

Filed in Support of Petition of Natural Resources Defense Council and Los Angeles Waterkeeper for Review of Los Angeles Regional Water Quality Board's September 7 Vote to Take No Further Action to Review Executive Officer's Approval of the North Santa Monica Bay Enhanced Watershed Management Program Pursuant to the L.A. County MS4 Permit





Los Angeles Regional Water Quality Control Board

April 19, 2016

Permittees of the North Santa Monica Bay Watershed Management Group¹ (See Distribution List)

APPROVAL OF THE NORTH SANTA MONICA BAY WATERSHED MANAGEMENT GROUP'S ENHANCED WATERSHED MANAGEMENT PROGRAM (EWMP), PURSUANT TO PART VI.C OF THE LOS ANGELES COUNTY MUNICIPAL SEPARATE STORM SEWER SYSTEM (MS4) PERMIT (NPDES PERMIT NO. CAS004001; ORDER NO. R4-2012-0175 AS AMENDED BY STATE WATER BOARD ORDER WQ 2015-0075)

Dear Permittees of the North Santa Monica Bay Watershed Management Group:

On November 8, 2012, the California Regional Water Quality Control Board, Los Angeles Region (Los Angeles Water Board or Board) adopted Order No. R4-2012-0175, Waste Discharge Requirements for Municipal Separate Storm Sewer System (MS4) Discharges within the Coastal Watersheds of Los Angeles County, except those Discharges Originating from the City of Long Beach (hereafter, LA County MS4 Permit). Part VI.C of the LA County MS4 Permit allows Permittees the option to develop either a Watershed Management Program (WMP) or an Enhanced Watershed Management Program (EWMP) to implement permit requirements on a watershed scale through customized strategies, control measures, and best management practices (BMPs). Development of a WMP or EWMP is voluntary and allows a Permittee to address the highest watershed priorities, including complying with the requirements of Part V.A (Receiving Water Limitations), Part VI.E and Attachments L through R (Total Maximum Daily Load Provisions), and by customizing the control measures in Parts III.A (Prohibitions - Non-Storm Water Discharges) and VI.D (Minimum Control Measures), except the Planning and Land Development Program. Pursuant to Part VI.C.4.c.iv of the LA County MS4 Permit, the North Santa Monica Bay Watershed Management Group (Group) submitted a draft EWMP on June 29, 2015 to the Los Angeles Water Board for review.

Public Review and Comment

On July 1, 2015, the Los Angeles Water Board provided public notice and a 61-day period to allow for public review and written comment on the draft EWMPs. A separate notice of availability regarding the draft EWMPs was directed to State Senators and Assembly Members

Permittees of the North Santa Monica Bay Watershed Management Group include the City of Malibu, County of Los Angeles, and Los Angeles County Flood Control District.

within the Coastal Watersheds of Los Angeles County. The Board received four written comment letters in total. The comment letter submitted by the Construction Industry Coalition on Water Quality (CICWQ) had comments on the twelve EWMPs generally. The comment letter submitted jointly by the Natural Resources Defense Council (NRDC), Heal the Bay, and Los Angeles Waterkeeper (Environmental Groups) contained specific comments on four of the twelve EWMPs²; comments specific to the North Santa Monica Bay EWMP were raised. The two remaining letters, from the Los Angeles County Sanitation Districts and Ms. Joyce Dillard, contained specific comments on various EWMPs; however, no comments specific to the North Santa Monica Bay EWMP were raised.

On July 9, 2015, the Board held a public workshop at its regularly scheduled Board meeting on the draft EWMPs. On November 5, 2015, again during its regularly scheduled Board meeting, the Board held a second public workshop on the draft EWMPs. The Board held a third public workshop on March 3, 2016 for Permittees and interested persons to comment on and discuss the revised EWMPs with the Executive Officer, Board members, and staff. During our initial review of the draft EWMP and our review of the revised EWMP, the Los Angeles Water Board considered written comments and comments made at these workshops that were applicable to the Group's EWMP.

Los Angeles Water Board Review

Concurrent with the public review, the Los Angeles Water Board reviewed the draft EWMP. As part of the review process, the Los Angeles Water Board staff corresponded with the consultants for this EWMP Group on August 6, 2015, in order to obtain some modeling files. On October 21, 2015, the Los Angeles Water Board sent a letter to the Group detailing the Board's comments on the draft EWMP and identifying the revisions that needed to be addressed prior to the Board's approval of the EWMP. Where appropriate, the public's comments were incorporated into the Board's review letter on the draft EWMP to ensure that the public's comments were addressed appropriately in the revised EWMP.

The Group submitted a revised EWMP on January 19, 2016 for Los Angeles Water Board review and approval. After the Group's submittal of the revised EWMP, Board staff had several telephone and email exchanges with the Group's representatives and consultants to discuss the Board's remaining comments and necessary modifications to the January 19, 2016 revised EWMP. On April 1, 2016, the Group submitted a second revised EWMP for Los Angeles Water Board review and approval. There were a small number of minor changes requested by Regional Boards staff to the April 1, 2016 version of the EWMP. The final version was submitted on April 7, 2016.

² These four EWMPs were the North Santa Monica Bay EWMP, Upper San Gabriel River EWMP, Upper Los Angeles River EWMP, and Beach Cities EWMP.

Approval of EWMP

The Los Angeles Water Board hereby approves the Group's revised EWMP as submitted on April 7, 2016.

Determination of Compliance with EWMP

Pursuant to Part VI.C.6 of the LA County MS4 Permit, the Permittees of the North Santa Monica Bay Watershed Group shall begin implementation of the approved EWMP immediately. To continue to be afforded the opportunity to implement permit provisions within the framework of the EWMP, Permittees must fully and timely implement all actions per associated schedules set forth in the approved EWMP regardless of any contingencies indicated in the approved EWMP (e.g., funding) unless a modification to the approved EWMP, including any extension of deadlines where allowed, is approved by the Los Angeles Water Board pursuant to Part VI.C.6.a or Part VI.C.8.a.ii-iii of the LA County MS4 Permit. The Los Angeles Water Board will determine the Permittees' compliance with the EWMP on the basis of the compliance actions and milestones included in the EWMP including, but not limited to, the following:

- Table 5. Final RWLs and WQBELs for NSMBCW TMDLs
- Table 6. Single Sample Allowable Exceedance Days for NSMBCW Bacteria Monitoring Stations
- Figure 2. Compliance Monitoring Locations
- Table 7. General Timeline for FCS Installation
- Table 10. Dry Weather Permit Limits (Final Compliance Limits)
- Table 11. Non-Stormwater Outfall Screening and Monitoring Program Summary
- Section 5 Santa Monica Bay Watershed Demonstration of Compliance
 - Wet Weather Target Load Reductions
 - o Best Management Practices
- Table 22. Allowable Discharge Days for each Modeled Analysis Region
- Table 23. Target Load Reductions for the Santa Monica Bay Watershed
- Table 24. TMDL Effective Dates and Final Compliance Dates
- Table 25. Common MCM Modifications/Enhancements for City and County
- Table 28. Proposed Distributed BMPs in the NSMBCW EWMP Area
- Figure 24. BMP Locations in Santa Monica Bay Watershed
- Section 6 Santa Monica Bay Watershed Demonstration of Compliance
 - Wet Weather Target Load Reductions
 - o Best Management Practices
- Table 33. TMDL Effective Dates and Final Compliance Dates
- Section 7: EWMP Compliance Schedule
- Table 35. TMDL Compliance Dates and Load Reduction Requirements for WBPCs Within the NSMBCW EWMP Area
- Table 37. Proposed Implementation Schedule for NSMBCW EWMP BMPs

Pursuant to Parts VI.C.3 and VI.E.2.d.i.(4)(a) of the LA County MS4 Permit, the Permittees' full and timely compliance with all actions and dates for their achievement in their approved EWMP shall constitute compliance with permit provisions pertaining to applicable water quality-based effluent limitations (WQBELs)/wasteload allocations (WLAs) in Part VI.E and Attachment M of the LA County MS4 Permit. Further, per Part VI.C.2.b of the LA County MS4 Permit, The Permittees' full compliance with all requirements and dates for their achievement in its approved EWMP constitutes compliance with the receiving water limitations provisions of Part V.A of the LA County MS4 Permit for the specific waterbody-pollutant combinations addressed by the approved EWMP.

If the Permittees fail to meet any requirement or date for its achievement in the approved EWMP, which will be demonstrated through the Group's Annual Reports and program audits (when conducted), the Permittees shall be subject to the baseline requirements of the LA County MS4 Permit, including but not limited to demonstrating compliance with applicable receiving water limitations and TMDL-based WQBELs/WLAs through outfall and receiving water monitoring. See Parts VI.C.2.c and VI.E.2.d.i.(4).(c) of the LA County MS4 Permit.

Annual Reporting

The Permittees shall report, as a group, on achievement of actions and milestones within the reporting year, as well as progress towards future milestones related to multi-year projects, through their Annual Report per Attachment E, Part XVIII of the LA County MS4 Permit. For multi-year efforts, the Permittees shall include the status of the project, which includes the status with regard to standard project implementation steps. These steps include, but are not limited to, adopted or potential future changes to municipal ordinances to implement the project, site selection, environmental review and permitting, project design, acquisition of grant or loan funding and/or municipal approval of project funding, contractor selection, construction schedule, start-up, and effectiveness evaluation (once operational), where applicable. For all stormwater retention projects, including LID BMPs implemented in compliance with new/redevelopment provisions, green streets provisions, and regional BMPs, the Permittees shall report annually on the volume of stormwater retained in each subwatershed area.

The Permittees shall also include in their Annual Report the source(s) of funds used during the reporting year, and those funds proposed for the coming year, to meet necessary expenditures related to implementation of the actions identified in their EWMP per Part VI.A.3 of the LA County MS4 Permit. Further, as part of the annual certification concerning a Permittee's legal authority required by Part VI.A.2.b of the LA County MS4 Permit, each Permittee shall also certify in the Annual Report that they have the necessary legal authority to implement the actions and milestones in the approved EWMP as required by Part VI.C.5.b.iv.(6). If a Permittee does not have legal authority to implement an action or milestone at the time the Group submits their Annual Report, the Permittee(s) shall propose a schedule to establish and maintain such legal authority.

Adaptive Management

The Permittees, as a group, shall conduct a comprehensive evaluation of their EWMP no later than two years after the date of this approval (i.e., by April 19, 2018), and subsequently, every two years thereafter pursuant to the adaptive management process set forth in Part VI.C.8 of the LA County MS4 Permit. As part of this process, the Permittees must evaluate progress toward achieving:

- Applicable WQBELs/WLAs in Attachment M of the LA County MS4 Permit according to the milestones set forth in their EWMP;
- Water quality objectives applicable to receiving waters within ASBS 24, as set forth in the California Ocean Plan;
- Improved water quality in MS4 discharges and receiving waters;
- Diversion of non-storm water discharges that would otherwise discharge to receiving waters within ASBS 24 to a sanitary sewer, where capacity and infrastructure exists;
- Stormwater retention milestones; and
- Multi-year efforts that were not completed in the current year and will continue into the subsequent year(s), among other requirements.

As part of the adaptive management process, the Permittees shall also re-evaluate their Category 2 and Category 3 water quality priorities based on data collected through their Coordinated Integrated Monitoring Program (CIMP) as well as any additional data collected from receiving waters within ASBS 24, and discharges from MS4 outfalls to ASBS 24, as required by the California Ocean Plan. When re-evaluating water quality priorities within ASBS 24, Permittees shall also consider attainment of applicable water quality objectives in the California Ocean Plan as well as any undesirable alteration in natural water quality. Where new water quality priorities are identified, the Permittees shall conduct a RAA for the pollutants and identify and incorporate into their EWMP appropriate watershed control measures to address them.

The Permittees' evaluation of the above shall be based on both progress implementing actions in the EWMP and an evaluation of outfall-based monitoring data and receiving water monitoring data. Per Attachment E, Part XVIII.6 of the LA County MS4 Permit, the Permittees shall implement adaptive management strategies, including but not limited to:

- Refinement and recalibration of the Reasonable Assurance Analysis (RAA) based on data specific to the Group's EWMP area that are collected through the Group's CIMP and other data, as appropriate;
- Identifying the most effective control measures, why they are the most effective, and how other control measures can be optimized based on this understanding;
- Identify the least effective control measures, why they are ineffective, and how the control measures can be modified or replaced to be more effective;
- Identify significant changes to control measures during the prior year(s) and the rationale for the changes; and

 Describe all significant changes to control measures anticipated to be made in the next year(s) and the rationale for each change.

As part of the adaptive management process, any modifications to the EWMP, including any requests for extension of deadlines not associated with TMDL provisions, must be submitted to the Los Angeles Water Board for review and approval. The Permittees must implement any modifications to the EWMP upon approval by the Los Angeles Water Board or its Executive Officer, or within 60 days of submittal of modifications if the Los Angeles Water Board or its Executive Officer expresses no objections. Note that while the first adaptive management process is scheduled for April 19, 2018, the Group's Report of Waste Discharge (ROWD) is due no later than July 1, 2017. The Group should conduct a preliminary evaluation of its EWMP in the spring of 2017 and present the results of the evaluation and any proposed modifications to the EWMP in the Group's ROWD.

The Los Angeles Water Board appreciates the participation and cooperation of the Permittees in the North Santa Monica Bay Watershed Management Group in the implementation of the LA County MS4 Permit. If you have any questions, please contact Mrs. Deborah Brandes of the Storm Water Permitting Unit at Deborah Brandes@waterboards.ca.gov or by phone at (213) 576-6688. Alternatively, you may also contact Mr. Ivar Ridgeway, Chief of the Storm Water Permitting Unit, at Ivar-Ridgeway@waterboards.ca.gov or by phone at (213) 620-2150.

Sincerely,

Samuel Unger, P.E.

Samuel Urgan

Executive Officer

Enclosures: North Santa Monica Bay Watershed Management Group Distribution List

North Santa Monica Bay Coastal Watershed EWMP Group

Name

Brandon Steets

Christopher Wessel

Armando D'Angelo **LA County** Giles Coon LA County Gail Farber **LA County LA County** Angela George Gary Hildebrand **LACFCD** Jim Thorsen Malibu **Rob DuBoux** Malibu Jennifer Brown Malibu

Email Address City

Geosyntec Consultant

Geosyntec Consultant

adangelo@dpw.lacounty.gov gcoon@dpw.lacounty.gov gfarber@dpw.lacounty.gov ageorge@dpw.lacounty.gov ghildeb@dpw.lacounty.gov JThorsen@malibucity.org rduboux@malibucity.org JBrown@malibucity.org BSteets@Geosyntec.com CWessel@Geosyntec.com

Exhibit E- Regional Board Staff Response to Environmental Groups' Comments dated May 12, 2016

Filed in Support of Petition of Natural Resources Defense Council and Los Angeles Waterkeeper for Review of Los Angeles Regional Water Quality Board's September 7 Vote to Take No Further Action to Review Executive Officer's Approval of the North Santa Monica Bay Enhanced Watershed Management Program Pursuant to the L.A. County MS4 Permit

Los Angeles Water Board Response to Specific Written Comments by NRDC, LA Waterkeeper, and Heal the Bay, dated August 31, 2015, on the North Santa Monica Bay Coastal Watersheds (NSMBCW) Draft EWMP

Comment	NRDC, LA Waterkeeper, and Heal the Bay	
No.	Comment	Los Angeles Water Board Response
H.A	A. The Proposed Financial Strategies are	These comments on the proposed financial strategy were
	Inadequate	considered and reflected as appropriate in the Los Angeles
		Water Board's October 21, 2015 review letter on the draft
	in an EWMP maximize the effectiveness of funding,	EWMP (hereafter, Review Letter). Specifically, the Board
	and "[e]nsure that a financial strategy is in place" to	commented that the NSMBCW Group needed to provide more
	implement the pollution control measures identified by	detail on estimated costs of non-structural BMPs and sources
	the RAA and EWMP process. (2012 Permit, at	and amounts of past funding and existing funding for
	VI.C.1.g.vi., VI.C.1.g.ix.) This Permit provision	stormwater projects. The Board also commented that the draft
	underpins the State Board's rationale for approving the	EWMP needed to be revised to make clear the responsibilities
	EWMP process. In its Final Order upholding the 2012	of each participating Permittee. The Group's revised EWMP
	Permit including its EWMP provisions, the State Board	was responsive to the Board's comments.
	concluded that "the WMP/EWMP approach is a clearly	
	defined, implementable, and enforceable alternative to	The permit requirement is to "ensure that a financial strategy
	the receiving water limitations provisions and that	is in place." The permit does not require that each element of
	the alternative provides Permittees an ambitious, yet	the financial strategy is fully developed before the Board can
	achievable, path forward for steady and efficient	approve an EWMP. The Board finds that the level of detail
	progress toward achievement of those limitations while	provided in Section 9 of the revised EWMP is appropriate to
	remaining in compliance with the terms of the permit."	the permit requirement for a financial strategy. Section 9
	However, without an adequate financial strategy to	includes:
	properly execute the BMPs proposed by the EWMPs,	 Estimates of BMP costs;
	compliance with RWLs and TMDL-specific limitations	 Current budgets for Permittees' implementation of
	will not be ensured. Failure to demonstrate a real	permit requirements, particularly those pertaining to
	_	the minimum control measures (MCMs),
	therefore, goes against the State Board's clearly stated	 Enumeration of past stormwater projects and the
	goal of the EVVMP approach – that is, to achieve	sources of funds used for those projects;
	compliance with water quality standards.	Current funds being pursued for key proposed projects
	In all of the four EMMBs that Emission and the	in the EWMP, including the Group's largest proposed
	reviewed Permittees' cost estimates for implementing	regional project - the Topanga Canyon Regional Green
	יכיוכיים, ו כווווונכם כסו כפוווומנם וח ווווספווופוווווו	Street project; and

Comment	NRDC, LA Waterkeeper, and Heal the Bay	Los Angeles Water Board Response
	the ENAMP are authoropatical and arders of meaning of	The state of the s
	Lie Evvinir ale substantial and orders of magnitude	 An evaluation of potential funding sources for other
	nigner than have previously been committed by the	EWMP projects, including the potential of the funding
	agencies to their MS4 programs. For example, for the	source, general process for pursuing the funding
	ULAR EWMP Group, the capital costs to address	source, conditions for obtaining funding from the
	Water Quality Priorities by 2037 is estimated at over	source, and challenges associated with the funding
	\$6.0 billion, with total operations and maintenance	source.
	costs exceeding \$210 million per year once fully	
	implemented. For the USGR EWMP Group, the total	The commenters state that, at a minimum, the Financial
	cost for implementation of the EWMP through 2040,	Strategy section must describe in detail certain elements.
	including operation and maintenance, is approximately	While the permit provision does not require this degree of
	\$2.14 billion. For the NSMBCW EWMP Group, the	specificity, as noted above, the Board finds that the Group has
	estimated total capital and operation and maintenance	described the elements identified by the commenters in the
	costs for proposed structural BMPs over 20 years are	revised EWMP, as indicated below.
	\$54.2 million. Lastly, for the Beach Cities EWMP	1) Selection and prioritization of the multiple financial
	Group, the total 20-year life-cycle costs to implement	approaches identified;
	each structural BMP plus the associated annual	a. The Group has selected and prioritized pursuit
	operation and maintenance costs over 20 years are	of Proposition 1 and Proposition 84 grant
	\$150 million. Currently, none of these four watershed	funding for its proposed regional project and for
	groups have sufficient funds or dedicated funding	one of its earliest distributed projects.
	streams to construct the projects proposed in their	Identification of current funding streams, for each of
	EWMPs, thus, all four EWMP Groups must pursue	the EWMP Group Members, sufficient to implement
	additional stormwater funding from multiple sources in	existing stormwater projects;
	order to ensure that the additional costs of compliance	 a. The Group identified its current funding
	with the 2012 Permit as a result of EWMP	streams, in terms of each Permittee's annual
	implementation can be covered.	budget for the last four fiscal years, through
	Unfortingtely none of the EV/VMDs that Environmental	
		and contribution of each of the EVMMP Group Members
	alone demonstrates a commitment to securing funds	to EWMP implementation and the Memorandism of
	to implement the proposed control measures as	Understandings or other legal documents
	required for achieving Permit compliance. While the	memorializing this organization;
	EWMPs identify, to varying degrees, the potential	a. The Group articulated each Permittee's relative
	funding sources/projects needed to achieve	financial responsibility in the EWMP. For
	compliance with RWLs and TMDL-specific limitations,	structural BMPs, see Sections 5.2.4.3.1 and

Comment	NRDC, LA Waterkeeper, and Heal the Bay	l os Angeles Water Board Besonso
No.	Comment	Service Hatel Double Nesponse
	without an actual step-by-step plan or strategy to carry	5.2.4.4, as well as Table 28 in conjunction with
	out the identified financial projects, however, the	Table 39.
		4) An identification of the available grants, application
	potential funding sources identified in the EWMPs	timelines and requirements, and the lead EWMP
	generally included grants, bonds, State Revolving	Group Member(s) that will undertake and coordinate
	Funds, interagency partnerships, local funding	the grant-writing efforts;
	opportunities, legislative or policy changes, and public	a. The Group identified potential funding sources
	private partnerships. A couple of the EWMPs also	in Table 41, and indicated which Permittee(s)
	discuss, in general terms, barriers associated with	were undertaking efforts to secure funding for
	some of the funding sources and ways those barriers	key projects (see Section 9.4.2).
	might be overcome. However, all of the Financial	5) Model legislation or ordinance, and a timeline for
	Strategy sections reviewed end at the identification of	seeking municipal stormwater fees, if any;
	these sources and barriers. To the extent any type of	a. The County of Los Angeles and City of Malibu
	strategy" is actually discussed, the draft EWMPs	already have developed green streets policies
	recognize the need for interagency collaboration and a	to help support implementation of distributed
	coordinated, regional approach, but this need is merely	projects throughout the EWMP Area
	described in a vague, cursory manner and again, with	Additionally, recently the County of Los
	no specific details on how to accomplish the necessary	Angeles Board of Supervisors adopted a
	interagency and regional collaboration.	motion calling for development of a Water
		Resiliency Plan to increase stormwater capture
	Mere identification of potential funding sources, with no	and improve water quality. A task in the
	details whatsoever regarding the specific action steps	development of this plan is to evaluate and
	that Permittees will need to take in order to carry out	recommend the most appropriate funding
	some of the funding strategies proposed, does not	
	constitute a sound financial strategy sufficient to meet	6) A funding schedule, based on the interim and final
	the Permit requirement. In order for Permittees to	compliance deadlines in the 2012 Permit, which sets
	provide the level of assurance that the EWMPs will	forth the timeline for securing grants, loans,
	ultimately achieve compliance with water quality	stormwater fees, or other funding mechanisms that will
	standards as required by the State Board, the	ensure funding is in place to timely implement the
	Financial Strategy element of the programs must	EWMP measures; and
	actually be "in place" before the Regional Board can	 a. The funding schedule is implicitly laid out
**	approve the EWMPs. At a minimum, the Financial	based on the compliance deadlines and the
	Strategy section must describe in detail the following	project implementation schedules in Table 37.
	elements:	7) A demonstration that the collective mix of funding

Comment	NRDC, LA Waterkeeper, and Heal the Bay	l oc Angelec Water Roard Recoonse
No.	Comment	to vigeres mater board response
		sources identified in the Financial Strategy is sufficient
	 Selection and prioritization of the multiple 	to implement all of the proposed control measures in
		the EWMPs and consistent with the schedules
	Identification of current funding streams, for	established in the EWMPs.
	each of the EWMP Group Members, sufficient	a. The Group has identified a wide mix of
		potential funding sources that could be used to
	 An articulation of the relative financial 	implement the proposed control measures.
	responsibility and contribution of each of the	Establishment of some of these funding
	EWMP Group Members to EWMP	sources is a work-in-progress, while funding
	implementation, and the Memorandum of	from other sources is readily available. The
	Understandings or other legal documents	Group is pursuing both immediately available
	memorializing this organization;	funding and longer term funding sources.
	 An identification of the available grants, 	
	application timelines and requirements, and the	Regarding the commenters' concerns that there is a "failure to
	lead EWMP Group Member(s) that will	demonstrate a real financial commitment," the Los Angeles
	undertake and coordinate the grant-writing	Water Board has made clear that once schedules are set in
	_	the EWMP, financial constraints cannot be used to justify a
	5) Model legislation or ordinance, and a timeline	missed deadline. While Permittees will likely continue to refine
	for seeking municipal stormwater fees, if any;	their financial strategy and work to establish certain elements,
	6) A funding schedule, based on the interim and	as is appropriate, the interim and final implementation
	final compliance deadlines in the 2012 Permit,	milestones in the EWMP provide sufficient accountability
	which sets forth the timeline for securing	relative to the Los Angeles Water Board's and State Water
	grants, loans, stormwater fees, or other funding	Board's goal that implementation of the EWMPs will effectively
	mechanisms that will ensure funding is in place	address MS4 discharges to achieve compliance with TMDL
	to timely implement the EWIMP measures; and	requirements and receiving water limitations. Any extensions
	7) A demonstration that the collective mix of	to the schedules in the EWMPs must be justified and
	funding sources identified in the Financial	approved by the Los Angeles Water Board.
	Strategy is sufficient to implement all of the	
	proposed control measures in the EWMPs and	In addition, the Permittees in the NSMBCW Group have
	consistent with the schedules established in the	provided evidence of their commitment to pursue funding by
	EWMPs.	presenting past stormwater projects that they have
	3	successfully implemented and enumerating the various
	The funding strategy aspect of the EWMP is one of, if	sources of funds they have secured to implement these
	not, the most important piece of the program because	projects.

Comment No.	NRDC, LA Waterkeeper, and Heal the Bay Comment	Los Angeles Water Board Response
	without an adequate financial strategy and commitment in place, it will be impossible for Permittees to successfully implement their EWMPs and thus the entire program development process	Further, it must be noted that the Los Angeles Water Board recognizes the sizable investment that Permittees will need to comply with the EWMPs and has committed to supporting as
	would be a futile exercise and would only result in the delay of achieving ultimate compliance with water	it is able, Permittees' efforts to secure funding. Since submittal of the draft EWMPs, and in response to concerns raised
	quality standards.	regarding the cost of EWMP implementation, the Board has held and invited Permittees and other stakeholders to attend two additional workshops on the proposed EMMPs on
		November 5, 2015 and March 3, 2016. The costs of EVMP implementation were a central topic of both workshops. In
		particular, the November 2015 workshop included a staff presentation on cost considerations and a focused "funding
		strategies panel" that included presentations from the authors of the Stomwater Funding Options report prepared for the
		California Contract Cities Association and the League of
		California Cities (Los Angeles County Division); the City of Los Angeles: Heal the Ray: and the State Water Roard Office of
		Chief Counsel. Public comments were also heard during this
		workshop. The Los Angeles Water Board also coordinated
		With USEPA Region IX to nost an "East Coast/West Coast Knowledge Exchange" on local stormwater financing
		strategies in February 2015, which was attended by many
		Permittees participating in an EWMP.
 	B. Proposed Compliance Schedules are in Violation of State or Federal I am or are Otherwise	This comment was not raised for, nor is it applicable to, the
	Unreasonably Long	California Toxics Rule (CTR) criteria in the TMDL provisions of
	i. Pollutants Subject to an Established TMDL	the permit that are applicable to the NSMBCW Group.
	In several instances, Permittees incorrectly incorporate	However, even if there were, it must be noted that compliance
	interim milestones and final compliance deadlines for	schedules for TMDLs implementing CTR criteria do not violate
	certain WBPCs addressed by TMDLs. For WBPCs	state or federal law. The commenters have previously raised
	addressed by TMDLs, the 2012 Permit requires the	this assertion regarding the legality of compliance schedules
	Permittees to incorporate the compliance schedules	for CTR-based pollutants to both the Los Angeles Water
	found in Attachments L through R of the Permit into	Board and the State Water Board. The Los Angeles Water

Los Angeles Water Board Response	Board responded to this comment during the Los Ang
NRDC, LA Waterkeeper, and Heal the Bay Comment	the EWMP, and where necessary, develop interim
Comment No.	

the EWMP, and where necessary, develop interim milestones and dates for their achievement. (2012 Permit, at VI.C.5.c.) A Permittee participating in an EWMP that does not thereafter comply with the compliance schedule must instead demonstrate compliance with its interim water quality-based effluent limitations (WQBELs) and/or RWLs of the Permit. (Id. at VI.E.2.d.i(4)(c).)

CTR. As a result, EWMPs pursuant to the 2012 Permit demonstrate immediate compliance with the pollutants schedules. The pollutants addressed by these TMDLs, TMDL based on their pre-established implementation regulated pollutants cannot extend for more than five compliance schedules for pollutants regulated by the years from the date of permit issuance; however, the nowever, are regulated by the California Toxics Rule (CTR), which establishes water quality standards for may not incorporate compliance schedules for CTRdates for the LAR Metals TMDL and Harbors Toxics The ULAR EWMP sets interim and final compliance priority toxic pollutants in California's inland surface Permittees of the ULAR EWMP Group must instead provisions authorizing compliance schedules in the waters and enclosed bays and estuaries. The CTR regulated pollutants, therefore the interim and final permits issued after that date may not incorporate also states that the compliance schedules for the compliance deadlines for LAR Metals TMDL and EWMP are illegal because they violate the CTR. CTR expired on May 18, 2005. This means that Harbor Toxics TMDLs established by the ULAR addressed by these TMDLs.

Board responded to this comment during the Los Angeles Water Board's proceedings to adopt the permit and in response to the petition filed by the Environmental Groups with the State Water Board. In Order WQ 2015-0075, the State Water Board upheld the Los Angeles Water Board's inclusion of compliance schedules in the permit and stated the following with regards to CTR pollutants – "We also note that the State Water Board's Policy for the Implementation of Toxics Standards for Inland Surface Waters, Enclosed Bays, and Estuaries of California (2005) (State Implementation Policy) and the CTR itself (40 C.F.R. § 131.38(e)) restrict the scope of compliance schedules for effluent limitations addressing the discharge of toxic pollutants; however the policy does not apply to storm water discharges. (State Implementation Policy, p.3, fn.1.)."

The compliance schedules in the NSMBCW EWMP are consistent with the TMDL implementation schedules set forth in the Los Angeles Water Board's Basin Plan and the compliance schedules set forth in Attachment M for the applicable TMDLs in the Los Angeles County MS4 Permit. The EWMP also contains interim requirements consistent with the permit requirements, where appropriate.

Response to Written Comments NSMBCW Draft EWMP

Los Angeles Water Board Response			This comment was not raised for, nor is it applicable to, the NSMBCW EWMP.
NRDC, LA Waterkeeper, and Heal the Bay Comment	For the USGR EMWP, the same situation exists. The USGR EWMP illegally incorporates interim and final compliance deadlines for SGR Metals and Impaired Tributaries Metals and Selenium TMDL and DC and Greater LA and LB Harbor Water Toxic Pollutants TMDL because the pollutants covered by these TMDLs are governed by the CTR. Because these TMDLs were established based on CTR criteria, the USGR EWMP (which is being developed pursuant to a permit issued after May 18, 2005) may not incorporate their implementation schedules, and instead, the Permittees must demonstrate immediate compliance with these CTR-regulated pollutants.	In the Beach Cities EWMP, for the Dominguez Channel (DC) watershed, toxicity, copper, lead, and zinc are all addressed by a Regional Boardestablished TMDL and therefore their corresponding compliance schedules are incorporated into EWMP. However, copper, lead, and zinc are pollutants covered by the CTR, therefore their compliance schedules are illegal.	B. Proposed Compliance Schedules are in Violation of State or Federal Law or are Otherwise Unreasonably Long ii. Pollutants in the Same Class as Those Addressed in a TMDL In several instances, Permittees establish incorrect milestones and final compliance dates for WBPCs not addressed by a TMDL, but where the relevant pollutant is in the same class as a TMDL pollutant and for which the water body is identified as impaired on the State Board's CWA section 303(d) List. For these types of pollutants, the Permit requires the EWMP to
Comment No.		e	≡ :

rd Response							22			
Los Angeles Water Board Response			d (8)							
NRDC, LA Waterkeeper, and Heal the Bay Comment	incorporate a schedule consistent with the TMDL schedule for a pollutant of the same class. (Id. at Part VI.C.a.i.)	The ULAR EWMP lists the following pollutants as Category 2 WBPCs: dioxin, total mercury, copper, total thallium, and daizinon [sic]. The ULAR EWMP defines Category 2 pollutants as those "pollutants on the State	Water Resources Control Board 2010 Clean Water Act Section 303(d) List of Impaired Water Bodies or those constituents that have sufficient exceedances to be	schedule milestones for dioxin are based on the dry and wet weather schedule for the LAR Bacteria TMDL. However, the LAR Bacteria TMDL is an incorrect	compliance schedule source to use for dioxin because dioxin is not in the same pollutant class as bacteria. According to the Permit, pollutants are considered to	be in the same class "if they have similar fate and transport mechanisms, can be addressed via the same types of control measures, and within the same	timeline" (Id. at fn 21). Dioxins do not have similar fate and transport mechanisms as bacteria and cannot be addressed by all the same control measures as	bacteria. Although retention BMPs would treat for both, the ULAR EVVMP does not commit to specific BMP types. Design of flow-through BMPs would likely be	very different if the target pollutant is bacteria versus bacteria and dioxins.	In the Beach Cities EWMP, indicator bacteria has been defined as a Category 2 WMPC for the DC watershed. The 2012 Permit defines Category 2 pollutants as those "[p]ollutants for which data indicate water quality
Comment No.					*					

Response to Written Comments NSMBCW Draft EWMP

Los Angeles Water Board Response		This comment was not raised for, nor is it applicable to, the NSMBCW EWMP.
NRDC, LA Waterkeeper, and Heal the Bay Comment	impairment in the receiving water according to the State's Water Quality Control Policy for Developing California's Clean Water Act Section 303(d) List (State Listing Policy) and for which MS4 discharges may be causing or contributing to the impairment." (Id. at VI.C.5.a.ii(2).) The final compliance date for dry weather bacteria (year 2025) was selected to be consistent with the draft TMDL for indicator bacteria in the SGR Estuary and Tributaries, and the final compliance date for wet weather bacteria (year 2032) was selected to be consistent with the DC and Greater LA and Long Beach Harbor Toxic Pollutants TMDL. However, selecting compliance schedules from TMDLs from other watersheds, or for pollutants of different classes, is inconsistent with the requirements of the Permit. The DC watershed discharges to Los Angeles Harbor, impacting the inner channel, and the San Pedro and Long Beach area beaches. Thus, a more appropriate bacteria TMDL compliance schedule for consideration in the DC watershed is the implementation schedule for the Los Angeles Harbor Bacteria TMDL, the Long Beach City Beaches and Los Angeles River Estuary Bacteria TMDL.	B. Proposed Compliance Schedules are in Violation of State or Federal Law or are Otherwise Unreasonably Long iii. Pollutants Not in the Same Class as Those Addressed in a TMDL In at least one instance, Permittees establish an incorrect compliance schedule for WBPCs not addressed by a TMDL, and not in the same class as a TMDL pollutant but for which the water body is identified as impaired on the State Board's CWA
Comment No.		 B B

Comment No.	NRDC, LA Waterkeeper, and Heal the Bay Comment	Los Angeles Water Board Response
	section 303(d) List. For these types of pollutants, if retention of the 85th percentile, 24-hour storm event is not feasible, the EWMP must either have a final compliance deadline within the 5-year permit term or Permittees are expected to initiate development of a stakeholder-proposed TMDL and incorporate a compliance schedule consistent with the TMDL. (Id. at VI.C.2.a.ii(5).)	
	The USGR EWMP states that indicator organisms (bacteria) are the sole Group B WBPC. The USGR EWMP defines Group B pollutants as those "pollutants that are not in the same class as those addressed in a TMDL for the watershed, but for	
	which the water body is identified as impaired on the 303(d) List as of December 28, 2012." The USGR EWMP then proposes a 25-year schedule for bacteria compliance in order to mimic the scheduling adopted	
	in TMDLs developed for other areas of the Basin, namely the Los Angeles River Bacteria TMDL. However, according to Permit requirements, the USGR EVMMP Group must either propose a final compliance	
	date within the 5-year term of the Permit, or initiate a stakeholder-proposed TMDL and incorporate the implementation schedule for that TMDL. Because the Regional Board recently approved a bacteria TMDL.	
	which proposes a 20-year schedule for compliance, as opposed to the currently proposed schedule of 25 years from the Los Angeles River Bacteria TMDL.	
III.B.iv	B. Proposed Compliance Schedules are in Violation of State or Federal Law or are Otherwise	This comment was not raised for, nor is it applicable to, the NSMBCW EWMP.

Los Angeles Water Board Response			9)
NRDC, LA Waterkeeper, and Heal the Bay Comment	Unreasonably Long iv. Exceedances of RWLs Not Addressed by a TMDL Lastly, for exceedances of RWLs not addressed by a TMDL, the EWMMP must include milestones based on measurable criteria or indicators and a schedule for achieving the milestones, and demonstrate that the RWLs will be achieved "as soon as possible." (Id. at VI.C. 5.c. iii.) The time between interim dates shall not exceed one year. Milestones shall relate to a specific water quality endpoint and dates shall relate to taking a specific action or meeting a milestone. (Id. at VI.C.2.a.iii(2)(c).)	For the ULAR EWMP, interim and final wet weather Category 3 WBPCs milestones are January 11, 2024 and January 11, 2028, respectively. The ULAR EWMP defines Category 3 pollutants are defined as those "pollutants with observed exceedances that are not considered typical pollutants." Permittees of the ULAR EWMP do not provide any explanation for why and how this schedule meets the "as soon as possible" standard; at the very least, some level of analysis should be provided to show how Permittees arrived at this schedule. Furthermore, Permittees fail to provide interim milestones, in violation of Permit requirements.	The USGR EWMP concludes that most of the WBPCs in Group C are of the same class as the SGR Metals TMDL WBPCs, therefore it is proposed that the Group C WBPCs be linked to compliance schedules established in the SGR Metals TMDL Implementation Plan. The final compliance deadline for SGR Metals
Comment No.	×		

Response to Written Comments NSMBCW Draft EWMP

Comment	NRDC, LA Waterkeeper, and Heal the Bay	l os Angeles Water Board Response
Š.	Comment	Eco Angeles Mater Double Response
	TMDL is 2032. The USGR EWMP defines Group C	
	pollutants as those "pollutants for which there are	
	exceedances of RWLs, but for which the water body is	
	not identified as impaired on the 303(d) List as of	
	December 28, 2012." The Group C	
	pollutants identified by the USGR EWMP are: sulfate,	
	chloride, alpha-endosulfan, MBAS, and lindane.	
	However, fate and transport characteristics of these	
	potential control measures may be different, therefore	
	these should not be categorized as being in the same	
	class of pollutants as those addressed in the SGR	
	Metals TMDL. Therefore, Permittees' reliance on the	
	implementation schedule for the SGR Metals TMDL for	
	Group C pollutants is misplaced.	
). ⊒	C. Permittees' Use of the Exceedance Volume	This comment was not raised for, nor is it applicable to, the
	Approach is Flawed	NSMBCW EWMP. The NSMBCW EWMP does not use an
	For the ULAR and USGR EWMPs, Permittees use a	"Exceedance Volume" approach.
	concept called "Exceedance Volume" to establish	
	targets based on BMP capacity rather than strictly	
	BMP load reduction. The Exceedance Volume was	*
	chosen based on an analysis of the 90th percentile 24-	
	Exceedance Volume is the portion of the storm volume	
	associated with concentrations exceeding WQBELs.	
	Environmental Groups acknowledge that there are	
	benefits to the Exceedance Volume metric, in	
	particular with bacteria where concentrations are	
	known to vary widely; however, this approach is	
	nevertheless problematic for several reasons detailed	
	below.	
	First, in parts of the EWMPs, for example for the	
	interim targets, load reductions are used as a measure	

Los Angeles Water Board Response			
NRDC, LA Waterkeeper, and Heal the Bay Comment	of progress. It is assumed that these load reductions are based on the load produced from the Exceedance Volume, but this is problematic because as the EVVIMPs acknowledge, concentrations of pollutants may vary significantly from one storm to another. In other words, the 90th percentile storm volume may not represent the 90th percentile load.	This issue is of particular concern since the EWMPs define the compliance strategy in terms of volumes of stormwater and non-stormwater to be managed rather than by specific project lists, and thus allow for a tremendous amount of flexibility with regards to project location and project type. As the two EWMPs note, "the identified BMPs (and BMP preferences) will likely evolve over the course of adaptive management" The EWMPs note that as projects change, the EWMP Groups will demonstrate equivalency between projects. While demonstrating this equivalency is critical to the success of the Exceedance Volume approach, the EWMPs fall short of providing precise details on how this will be accomplished. Of particular concern are situations where the actual BMP type is switched, for instance, from a retention-type BMP to a flow-through BMP. Establishing equivalency in this case necessitates some translation from volume managed to actual load reduced, but as noted above, it is not clear how this would be accomplished and whether the load associated with the Exceedance Volume is appropriate.	Further, and importantly, the Exceedance Volume approach fails to take into account differences in loading from different land uses – load reductions from
Comment No.		# # # # # # # # # # # # # # # # # # #	

Comment No.	NRDC, LA Waterkeeper, and Heal the Bay Comment	Los Angeles Water Board Response
	BMPs tributary to primarily low density residential areas will not be equivalent to load reductions from BMPs tributary to primarily industrial land uses, for instance, regardless of whether their actual volumetric capacities are identical. If specific projects in specific locations were outlined in the EWMPs, this may not be an issue; however, as noted above, both EWMPs instead set targets of Exceedance Volume managed rather than specific project lists. Finally, because the EWMPs use the Exceedance Volume approach to set metrics for compliance rather than detailing specific projects, it is impossible to evaluate error in the proposed compliance strategy and thereby establish the degree of confidence in the proposed plans to achieve compliance with water quality standards.	
III.D	D. The Implementation Strategy Relies Too Heavily on the Adaptive Management Process, Which Itself Relies on Flawed and Inadequate Monitoring Programs Due to the fact that the ULAR and USGR EWMPs use the Exceedance Volume approach to establish a "recipe for compliance" rather than name specific projects that will be implemented, the robustness of the adaptive management process is critical to success of the approach. As noted in the previous section, a detailed methodology must be developed to establish equivalency between projects selected and volume targets, particularly in cases where flow-through, rather than retention BMPs are proposed. The adaptive management sections in both EWMPs, however, do not come close to providing the level of detail necessary to achieve these goals. These sections merely describe the need to show equivalency, while failing to actually describe how this	This comment was not raised for, nor is it applicable to, the NSMBCW EWMP Group does not use the "Exceedance Volume" approach, so the concerns expressed related to this approach are not applicable to this EWMP. Nevertheless, Part VI.C.8 of the Los Angeles County MS4 Permit specifies provisions for the Adaptive Management process. Adaptive management is an accepted process that is used in many fields, including watershed and stormwater management. The Los Angeles Water Board has also provided additional direction to EWMP groups on the adaptive management process and the Board's expectations for the scope of this periodic program review and updating process. The Board found that the level of reliance on adaptive management in the Group's EWMP is appropriate given the time span for program implementation.

Comment No.	NRDC, LA Waterkeeper, and Heal the Bay Comment	Los Angeles Water Board Response
	would be accomplished.	Angeles Water Board's review of the EWMPs. The Environmental Groups' comments on the draft CIMPs (letter
	Another issue that is significantly related to the adaptive management process and critical to its	dated 9/16/2014), some of which are also raised in this comment letter (in Appendix A) were considered during the
	success is the strength and adequacy of the	Board's review of the CIMPs and prior to the approval of each
	Coordinated Integrated Monitoring Programs (CIMPs). In addition to the EWMPs, Permittees also develop	CIMP. The Los Angeles Water Board disagrees with the commenters that the NSMBCW Group's monitoring programs
	CIMPs to collect water quality data and measure the	are flawed and inadequate. The approved NSMBCW CIMP
	the ultimate driver for Permittees' decisions regarding	adequately addresses requirements of Attachment E of the Los Angeles County MS4 Permit. Therefore, the NSMBCW
	future adaptive management of their EWMPs. However, as Environmental Crouns have pointed out	Group's reliance on the CIMP as part of their adaptive
	previously, the draft CIMPs developed by the EWMP	management approach is appropriate and consistent with permit requirements.
	Groups suffered from a litany of flaws. Unfortunately,	
	The Indices Tevised Clivins Tailed to address most of the Environmental Groups' concerns. Despite the	
	deficiencies that remain in the revised CIMPs, the	
	because they fail to address all of the CIMP	
	inadequacies.	
	While Environmental Groups have not seen the final	3
	draft CIMPs that were submitted by the EWMP Groups	22
	pursuant to the conditional approval letters (and we	
	reserve the right to comment on those final CIMPs	Sa.
	the revised CIMPs is alarming because without an	
	adequate CIMP in place, Permittees cannot engage in	
	a meaningful adaptive management process. The	
	State Board has stated that the adaptive management provisions of the 2012 Permit is one of the main	
	reasons the EWMP process can ensure the necessary	

Response to Written Comments NSMBCW Draft EWMP

Comment No.	NRDC, LA Waterkeeper, and Heal the Bay Comment	Los Angeles Water Board Response
	rigor and accountability to effectively and timely achieve water quality standards. However, the success of the adaptive management process depends on the effectiveness of the CIMPs, therefore, at a minimum, the CIMPs must meet the substantive requirements of the Permit in order to ensure that Permittees can appropriately adapt the EVVMP in response to monitoring results and make modifications only when necessary.	
⊒ ≡	E. There is Insufficient Analysis to Back up the Claims About What can be Achieved Through Green Streets Implementation and Regional BMPs Implemented on Privately Owned Lands The ULAR and USGR EWMMPs rely on a tremendous amount of green streets implementation for compliance. While Environmental Groups are in favor of distributed projects conceptually, practically speaking, it is unclear whether the degree of implementation proposed is achievable. We do, however, commend the EWMMP Groups for discussing the need for streamlining the process of green infrastructure project implementation, but more analysis is needed to demonstrate that the amount of proposed green street projects are actually feasible and achievable. In addition, the EWMMPs also rely heavily on regional BMPs implemented on privately owned lands to achieve compliance, with this portion of the "recipe" accounting for around 30% of the total capacity. However, due to the uncertainty around the ability to acquire such lands as well as the associated costs of land acquisition, the practicality and achievability of this goal is questionable.	This comment was not raised for the NSMBCW EWMP.
II.F	F. The EWMPs Lack Sufficient Detail to Achieve Load Reductions Assumed From Institutional	As part of the Technical Advisory Committee (TAC) RAA subcommittee meetings, a 5% pollutant load reduction as a

Comment No.	NRDC, LA Waterkeeper, and Heal the Bay Comment	Los Angeles Water Board Response
	In all of the EWMPs reviewed by Environmental Groups, institutional BMPs are assumed to account for between 5% and 10% of the load reduction with no	result of implementing the additional requirements included in the provisions for Permittees' stormwater management programs/minimum control measures (MCMs) in the Los Angeles County MS4 Permit was determined to be
ii.	data to support these assumptions. These goals may be achievable but require a structure dedicated to their attainment. However, there is little evidence of the development of an institutional framework and programs to reach these levels, either in the EWMPs	reasonable. Section 5.2.3.1 of the NSMBCW revised EWMP addresses this: "A combined credit of 5 percent load reduction was applied for all pollutants to represent the cumulative benefit
	or, apparently, anywhere else in the jurisdiction's organizations. The mechanisms are straightforward technologically but much more complex institutionally. Applying them successfully relies on a host of actions	from all programmatic BMPs in addition to MCM enhancements the NSMBCW EWMP Group will implement." Stormwater management programs and MCMs have been
	broadly spread through the affected communities, the participation of various jurisdictional agencies and numerous agency personnel, and cooperation by many private citizens. Lacking a structure to implement them makes the assumptions questionable and requires evaluation of the consequences of not meeting the goals.	implemented by Permittees in prior permit iterations. Hence, based on the reporting in Annual Reports, a reasonable assumption can be made that Permittees already have a structure to implement institutional control measures, including Enhanced MCMs. Requiring the NSMBCW Group to provide the baseline implementation structure beyond what is currently detailed in the EWMP is not required by the Permit.
	Further, the ULAR EWMP suggests that institutional controls will be sufficient to achieve compliance with Category 2 and 3 dry weather metals WBPCs, while the USGR EWMP states that these will be sufficient to control all dry weather metals. As stated above, there is little data and little structure built into the EWMPs to provide assurance that these load reductions will be achievable through these programs. In addition, it is not clear how it was determined that a 5% or 10% reduction would be what is required to achieve compliance with a number of the metals WBPCs since	
	zinc, copper, and lead were the only metals that were modeled. The EWMPs state that this assumption is	

Comment No.	NRDC, LA Waterkeeper, and Heal the Bay Comment	Los Angeles Water Board Response
	made in part due to the infrequency of dry weather metals exceedances, but it seems that the ability for minimum control measures to address these exceedances should be more dependent on the actual magnitude of the exceedances rather than their frequency.	
9 ≡	G. In at Least Two Instances, the RAA's Model Calibration Regularly Diverges From Observed Values at Higher Stream Flows For the ULAR and USGR EWMPs, although the model calibration met the parameters specified in the RAA Guidelines, it seems to regularly diverge from observed values at higher stream flows. Both the ULAR and USGR EWMPs are designed around a relatively extreme condition (i.e., the 90th percentile storm), yet it is not clear whether an analysis was conducted to determine how the model would perform specifically at the stream flows expected from such a storm.	This comment was not raised for, nor is it applicable to, the NSMBCW EWMP.
Ξ . ≡	H. The Analysis for LID BMPs is Limited to the Consideration of Only Two Approaches: Biofiltration and Bioretention In all of the draft EVVMPs that Environmental Groups reviewed, the analyses assume low impact development (LID) BMPs would be a 50/50 split between biofiltration (underdrained) and bioretention (not underdrained). First, these two practices are not the only LID BMPs that might be chosen for the applications, yet others received zero consideration. Second, their capabilities differ considerably. Opendraining bioretention can infiltrate and evaporate a large fraction, even all, of the influent runoff, thus greatly or even fully diminishing pollutant loadings. The best evidence is that underdrained biofiltration, as	Comment considered. Given that the permit requires that Permittees utilize, in order of priority, bioretention and then biofiltration BMPs in the Planning and Land Development provisions, it is reasonable that the EWMP group similarly focuses its watershed analysis on these two broad categories of LID BMP approaches in its EWMP. In addition, biofiltration and bioretention BMPs are among the most effective for a wide range of pollutants based on data in the WERF/ASCE database. Further, choosing distributed LID BMPs to achieve the water quality requirements of the permit is at the discretion of Permittees. Apart from the RAA and other permit requirements, additional analysis of other LID BMP approaches is not required by the permit.

Comment	NRDC, LA Waterkeeper, and Heal the Bay	
No.	Comment	Los Angeles Water Doard Response
	evaporation roughly 30% of the runoff received. Load	
	reductions also benefit from pollutant concentration decreases but generally do not approach those	
	achieved with open-draining bioretention.	
	Furthermore, there was no examination in the EWMPs	
	ot the reasibility of reaching 50% bioretention capability or alternatively of surpassing it and doing	
	better with load reduction. While the best procedure	
	consider other LID BMPs, a substitute in the absence	
	of these steps is to conduct a sensitivity analysis to	
	-	
(4)	a /U/30 or 30/ /U split) and see now the results	
	change. The purpose in this case would be to add	*
	reach the tarret load reductions (TI Ds) if field	
	conditions ultimately dictate a different scenario than	
	represented by the primary model assumption.	
≣	1. The Assumptions Regarding Redevelopment are	The RAA implicitly incorporates post-construction BMP
	Inadequate	implementation related to new development and significant
	For the NSMBCW and Beach Cities EWMPs,	redevelopment under the 2001 Los Angeles County MS4
	achieving TLRs further relies on BMP installation	Permit's SUSMP provisions. The RAA included validation of
		the modeling methodology; specifically, the Group verified the
	as prescribed by the 2001 MS4 Permit's Standard	linkage between modeled pollutant loads and observed
	Urban Stormwater Management Program (SUSMP)	exceedance days using shoreline monitoring data at I opanga
	provisions, and (2) morn the present forward –	Canyon between 2005 and 2013. The period reflects the
	However, the Permittees did not conduct an	period dailing which the 2001 MO4 Ferring SOOMF provisions were in effect. The analysis showed a reasonable
	examination of actual achievements of stormwater	correlation between modeled loads and observed exceedance
	treatment BMPs in the past. For various reasons,	days. Additional analysis is not required by the permit.
	regulatory requirements are usually not completely	
	Iuillied. Futitieffilore, there was no particular attention	In its Review Letter, the Los Angeles Water Board commented

Comment No.	NRDC, LA Waterkeeper, and Heal the Bay Comment	Los Angeles Water Board Response
	given to an enhanced institutional framework and programs to advance application of the present Permit requirements. As with the assumptions regarding	that the EWMP Group "[f]urther substantiate or reference redevelopment rates on pages 89-90 of the EWMP. Redevelopment rates should be tracked and evaluated via the
	programmatic BMPs and residential incentives, lacking verification of historical performance and a solid structure to advance future implementation makes the	adaptive management process, to confirm or adjust initial assumptions." As implementation progresses, the Group will be conjuded to confine the group of the grou
a	assumptions uncertain and requires appraisal of the repercussions of that uncertainty.	be required to evaluate its assumptions regarding redevelopment rates and modify its EWMP, if necessary.
	Moreover, Permittees' reliance on the redevelopment	The revised EWMP was responsive to this comment and commits to updating the values based on collected data, as
	the future, were based on redevelopment rate data from the Cities of Hermosa Beach and Manhattan	
	Beach and, otherwise, from the Los Angeles region. There is little explanation of how the specific city rates	
	were obtained, and no explanation at all for the regional ones. On the presumption that they are	
	statistical means over some period, they have some statistical variance, particularly because the period	
	over which they were likely to be derived experienced substantial economic fluctuations inevitably affecting	
	redevelopment. This variance is one more source lending uncertainty to predictions that should be	
	quantified and incorporated in the overall potential	
	error analysis. For the other three Evvin's that Environmental Groups reviewed, BMPs added through	
	redevelopment, in the past and projected in the future, were based on redevelopment rate data from the Los	
	Angeles region. Again, there is no explanation of how	
	these rates were obtained, and as explained above, the statistic variance is problematic.	
T.≡	J. In at Least Two Instances, There are Several	Comment considered. Note that Figure 10 is presented as

Comment	NRDC. LA Waterkeeper, and Heal the Bay	
No.	Comment	Los Angeles Water Board Response
	Potential Sources of Error Associated with the	Figure 11 in the revised NSMBCW EWMP. An additional
	Data Underlying the Model Calibration	figure (Figure 12) was included in response to the Los
	In the NSMBCW and Beach Cities EWMPs, there are	Angeles Water Board's comments on the draft EWMP, which
	several potential sources of error associated with the	focuses on the frequency curve for the annual runoff volume.
	data underlying modeling, with no quantitative analysis	Board staff compared the model results against the observed
	of these sources and the associated level of certainty	results at the 90% level. Board staff found that the model
	in the forecasts of load reductions and BMPs needed	results were higher, indicating that the model is a conservative
	to accomplish them. Potential error sources include:	one. In addition, visual examination of the graph alone cannot
		determine the quality of the calibration between predicted and
	 For the NSMBCW EWMP, the model flow 	actual runoff volume. The model performance with respect to
	calibration was rated as "very good" according	hydrology based on the calibration is considered "very good"
	to the Regional Board's RAA Guidance, but still	with an average relative prediction error of -0.24%.
	has associated potential error, as evident in the	
	deviation of points from the diagonal line in	Regarding Figure 11 in the draft EWMP (which is Figure 13 in
	Figure 10. These dispersions should be	the revised EWMP), the data on fecal coliform that were used
	quantified (in terms of confidence limits or	are limited (4 data points) and based on data collected from
	some other statistical measure of the excursion	2001-2004. The Group commits to reevaluating EMCs as
	of model predictions from measured data) and	more data become available. In addition to the model
	taken into account in an overall analysis of the	calibration in Section 4.5.2 of the revised EWMP, the Group
	level of certainty in the model predictions and	also validated its model using recent shoreline bacteria
	compliance demonstration.	monitoring results from Leo Carrillo Beach and Topanga
	 For the NSMBCW EWMP, the model water 	Beach. These validation steps illustrated a reasonable
	quality calibration is not as "good" as the flow	correlation between the modeled results and observed water
	calibration. Environmental Groups do not agree	quality.
	with the EWMP's conclusion that Figure 11	
	portrays "very good" agreement. The	Regarding Figure 12 in the draft EWMP (which is Figure 14 in
	distributions of modeled versus measured fecal	the revised EWMP), each of the 7 data points represents an
	coliform measurements actually deviate fairly	annual number of exceedance days; in other words, these 7
	substantially, especially in the higher portion of	data points represent water quality conditions over 7 years. A
5	the data range. Again, this dispersion should	R ² (correlation coefficient) of 0.83 is considered good. ² As
	be quantified and included in the overall	noted above, the Group commits to reevaluating model inputs
	certainty analysis.	as more monitoring data are available.

 $^{^2\}mathrm{Any}\ \mathrm{R}^2$ above 0.75 is considered good.

Comment	NRDC, LA Waterkeeper, and Heal the Bay	Los Angeles Water Board Response
	 Neither EWMP directly models expected compliance with the bacteria exceedance day limits in the TMDL. Instead, a relationship was developed between fecal coliform loadings and exceedance days, so that the latter can be estimated from a model prediction of the former variable. Figure 12 and Figure 2-10 present the relationship, a statistical regression equation, for the NSMBWC and Beach Cities EWMPs, respectively. The R2 value presented on the graphs indicates that loading explains 83% of the variance in exceedance days. While this represents a good relationship, it is not perfect and has potential error associated with a predictive relationship. As with the other potential error sources discussed, this one too should be quantified and brought into the overall certainty analysis. When it was necessary to convert Escherichia coli (E. coli) measurements to fecal coliforms (FC), a ratio of E. coli/FC = 0.85 was assumed. A U.S. Geological Survey study found substantial variation in the ratio and quantified confidence limits. This is an additional potential source of error that should be taken into account in forecasting load reductions and 	The USGS study found a strong correlation between E. coli and fecal coliform concentrations, but also notes that the ratio between E. coli and fecal coliform concentrations is often sitespecific. The USGS study examined water quality data from sites in Ohio. The ratio of 0.85 was developed based on local water quality data from the Los Angeles Region, and has been accepted by the Los Angeles Water Board as a site-specific ratio for the Los Angeles Region.
≡ ¥:	K. The Margins for Error in Reaching TLRs as a Result of BMP Implementation are Extremely Small As explained above, for the NSMBCW and Beach	Comment considered. Based on its review of the draft EWMP, the Los Angeles Water Board concluded that the analysis demonstrated reasonable assurance that the TLR would be

Comment	NRDC, LA Waterkeeper, and Heal the Bay	
No.	Comment	Los Angeles Water Board Kesponse
	Cities EWMPs in particular, there are a number of assumptions and potential error sources embedded in the analyses that create uncertainty in the predictions achieved with the BMDs that the	achieved. The margins of error in the draft EWMP are in addition to the existing margins of safety included in the TMDLs.
	be in place and proposed for future implementation.	The Los Angeles County MS4 Permit does not require the
		Group to provide error margins for LLKs. Note that as per Part VI.C.8.a.i.(5) of the Permit, adaptive management requires the
	attempt to quantity these uncertainties and their effects on the demonstration of compliance. Table 27	Group to evaluate BMP effectiveness. Furthermore, see the response to Comment No. III.F for response on assumptions
	summarizes that demonstration. Its last two columns show cumulative fecal coliform load reductions	for institutional BMPs.
	(resulting from all BMPs) and TLRs. Comparison of the	-
	data in these two columns shows very small margins for error in reaching the TLRs forecast to result from	
	their implementation. For non-zero TLRs, the	
	difference between load reduction provided and TLRs	N.
	As discussed above and shown in the table.	
	substantial contributions to load reductions are from	
	assumed 5% accruing from programmatic BMPs, 10%	
	participation in home downspout disconnection, and	
	biving already installed during redevelopment. The fifth column of Table 27 shows the load reductions	
	estimated to occur as a result of downspout	
	disconnection and redevelopment BMPs. The overall	
	average is 4.91%. Thus, the unexamined assumptions	
	From the perspective of averages, if they fall short by	
	just 2%, the very small 1.98% compliance margin will vanish.	
	attempt to quantify the uncertainties created by the	
	EVVIVIE & assumptions and potential error sources and	

Comment No.	NRDC, LA Waterkeeper, and Heal the Bay	Los Angeles Water Board Response
	their effects on the wet weather RAA demonstration of	
	compliance. Tables 2-16 and 3-12 summarize that	
	demonstration for the SMB watershed and DC	
	watershed, respectively. Columns toward the right side	
	of each table show cumulative pollutant load	
	reductions (resulting from all BMPs) and LLRs. Only two of 18 SMB watershed analysis regions were	
	the data for these two regions in Table 2-16 shows	
	forecast to result from BMP implementation – only 1%	
	in one case and 4% in the other. As discussed above	
	and shown in the table, substantial, and questionable,	
	contributions to loading reductions are from	
	assumptions: (1) 5% accruing from programmatic	
	BMPs, (2) 10% participation in home downspout	
	disconnection, (3) BMPs already installed during	
	redevelopment, and (4) assumptions that Caltrans and	
	industrial areas will achieve their permit requirements.	
	in the case with only 1% margin between load	
	reduction (46% of base load) and TLR (45% of base	
	load), these highly uncertain sources of reduced	
	pollutant loadings are assumed to account in total for	
	11% of the 46%. In the case with 4% margin between	
	loading reduction (50% of base load) and TLR (46% of	
	base load), these highly uncertain sources of reduced	
	pollutant loadings are again assumed to account in	
	total for 11% of the 50%.	
	The DC watershed has zing gonner and fedal coliform	
	WBPCs Only the Redondo Beach and Manhattan	*:
	Beach portions of the watershed were modeled for the	
	wet weather RAA. The Torrance part was not	
	appropriately modeled or subjected to an adequate	

Los Angeles Water Board Response			
NRDC, LA Waterkeeper, and Heal the Bay Comment	RAA, because beyond some non-structural measures, Torrance has committed only to catch basin inserts in a fraction (less than one-third) of its drain inlets. Because estimated load reductions are associated only with individual inserts, the estimates cannot be applied to the entire analysis region. Failure to perform an adequate RAA for a significant part of the watershed is a violation of Permit requirements, and undermines the validity of the RAA and the EWMP.	For the Redondo Beach and Manhattan Beach portions of the DC watershed, Table 3-12 indicates the final copper and fecal coliform TLRs to be met handily, but the final zinc and interim fecal coliform TLR achievements to be marginal (0-0.1% difference in estimated load reduction and the respective TLRs for interim fecal coliforms and 3% for zinc). The questionable assumptions regarding programmatic BMPs, home downspout disconnection, BMPs already installed during redevelopment, and the Caltrans and industrial permit compliance are credited for 20% of the 79% loading reduction forecast for zinc (against a TLR of 76%), with 6% from the latter exceptionably doubtful assumption. Thus, there is no real margin, the situation also existing for the interim fecal coliform requirements. The healthy margin for copper (23%) is heavily influenced by brake pad reduction, which is thus crucial to achieve. The margin for the final fecal coliform TLR is much greater (41%) and accounted for in large measure by new regional and distributed BMPs, the completion of which is thus also crucial.	I ne larger point underlying all of the discussion in this section is that, as pointed out above, there are more
Comment No.		;	

Comment No.	NRDC, LA Waterkeeper, and Heal the Bay Comment	Los Angeles Water Board Response
W	potential sources of error (beyond the assumptions Environmental Groups have pointed out thus far). In the face of all this uncertainty, it is highly unlikely that the generally extremely slim margins allowed will lead to compliance. The responsible and essential procedure is to quantify all of these potential sources and determine what BMPs are necessary to give some set level of assurance (e.g., 90%) of achieving compliance.	
-: =	L. In at Least Two Instances, Permittees Fail to Consider the Possible Intermingling of Privately Owned Stormwater Infrastructure Within the Full MS4 System The analyses in the NSMBCW and Beach Cities EWMPs were based entirely on publically owned drainage outfalls, without consideration of intermingling of privately owned stormwater infrastructure with the MS4 system. The MS4 system is defined by the federal regulations as "a conveyance or system of conveyances (including roads with drainage systems, man-made channels, or storm drains) [o]wned or operated by a state, city, town, borough, county, parish, district, association, or other public body (created to or pursuant to state law) including special districts under state law such as a sewer district, flood control district or drainage district" Comingled "public" and "private" stormwater, therefore, is regulated by the Permit, and is the responsibility of the municipal Permittees. Thus, the NSMBCW and Beach Cities EWMPs illegally exclude the analysis of a significant source of pollutant loads to receiving waters, and thereby limit the analysis of reductions	Comment considered. Federal regulations at 40 CFR section 122.26(b)(8) define a MS4 as the following: Municipal separate storm sewer means a conveyance or system of conveyances (including roads with drainage systems, municipal streets, catch basins, curbs, gutters, ditches, man-made channels, or storm drains): • Owned or operated by a State, city, town, borough, county, parish, district, association, or other public body (created by or pursuant to State law) having jurisdiction over disposal of sewage, including special districts under State law such as a sewer district, flood control district or drainage district, or similar entity, or an Indian tribe or an authorized Indian tribal organization, or a designated and approved management agency under section 208 of the CWA that discharges to waters of the United States; • Designed or used for collecting or conveying storm water; • Which is not a combined sewer; and • Which is not part of a Publicly Owned Treatment
	required on that basis. Without inclusion of all MS4	

Comment No.	NRDC, LA Waterkeeper, and Heal the Bay Comment	Los Angeles Water Board Response
	discharges, the EWMPs cannot ensure compliance with RWLs or TMDL-specific limitations, and therefore do not comply with the requirements of the 2012 Permit.	By its own terms, this definition does not include privately owned stormwater infrastructure. As such, privately owned stormwater infrastructure is not regulated by the Los Angeles County MS4 Permit. However, to the extent that there are discharges from privately owned infrastructure to the Permittees' MS4s, those discharged are regulated by the Los Angeles County MS4 Permit and the Permittees have provided documentation that they possess the legal authority to control such discharges through their MS4s, consistent with Part VI.A.2 of the permit.
		Further, the Los Angeles Water Board commented in its Review Letter that the Group "Address any intermingling of discharges from privately owned stormwater infrastructure into the MS4 in the appropriate elements of the revised EWMP." The revised NSMBCW EWMP included clarification responsive to this comment, stating that, "[t]he RAA was conducted based on land uses and was inclusive of private property/drains within the EWMP Area. As a result, the EWMP inherently addresses runoff from private property that enters the NSMBCW MS4."
W :	M. In at Least One Instance, No Analysis of Standards Applicable to Discharges to ASBS are Included, and Existing Data for Discharges to ASBS are Not Included in the Modeling Exercise or the EWMP Beyond referencing the draft Compliance Plan and draft Pollution Prevention Plan (ASBS Plans), the NSMBCW EWMP ignores the standards applicable to the receiving waters, designated as Areas of Special Biological Significance (ASBS), as well as the data collected in the receiving waters pursuant to the State Board's ASBS program. The NSMBCW EWMP's approach to ASBS discharges is inadequate for at	This comment was considered and reflected in the Los Angeles Water Board's Review Letter, as appropriate. As an initial matter, the ASBS Pollution Prevention Plan is for non-point source discharges; therefore, it is not applicable to MS4 discharges. As a result, its adequacy is outside the scope of the Los Angeles Water Board's solicitation of public comments related to the draft EWMPs. The ASBS 24 Compliance Plan submitted by the County of Los Angeles and the City of Malibu is specifically geared toward addressing MS4 discharges from the area within the EWMP that drains to ASBS 24. In its Review Letter, the Los

Comment	NRDC, LA Waterkeeper, and Heal the Bay	Loc Angeles Water Beard Recover
No.	Comment	
	least two reasons:	Angeles Water Board made several comments to the
	 The draft ASBS Plans are inadequate and do 	NSMBCW EWMP Group regarding its consideration of the
	not meet the requirement of either the ASBS	ASBS within the NSMBCW boundaries. The revised EWMP
	Exception or the 2012 Permit;	was responsive to these comments. Specifically, the Los
	The EWMP applies the wrong water quality	Angeles Water Board made the following comments.
	standards, and ignores extensive available	Following each comment are the actions taken/Group's
	sampling data, rendering its analysis	responses to these comments (indicated in italics).
	incomplete and inconsistent with Permit	
	requirements.	1. As part of the EWMP, provide specificity on the number of
		MICH OUTIAINS AND THEIR OWNERSHIP WITHIN THE ACES 24
	NKDC and Los Angeles Waterkeeper submitted comments on the draft ASBS Plans detailing their	area. Ensure consistency with "Area of Special Biological Significance 24. Compliance Plan for the County of Los
	inadequacies in January 2015. In summary:	Angeles and City of Malibu, September 20, 2015" (ASBS
		24 Compliance Plan).
	 The ASBS Plans fail to address non- 	
	stormwater discharges, which are strictly	The number of outfalls has been added to the EWMP, and
	prohibited into the ASBS. Dry weather	consistency with the ASBS Compliance Plan has been
	discharges were observed by Permittees 73	verified.
	times in 2012 and 2013, even with	
	reconnaissance on only eight dates; yet, the	2. Integrate the ASBS 24 Compliance Plan into the EWMP.
	ASBS Plans propose nothing beyond existing	 a. Particular attention should be paid to integrating the
	outreach and education programs.	actions in sections 3 and sections 6 into the
	 The ASBS Plans improperly exempt pipes 	appropriate elements of the EWMP.
	smaller than 18 inches diameter from	 b. Ensure the actions in the EWMP are in alignment
	meaningful pollution control. This arbitrary and	with the schedule (section 8) in the ASBS
	illegal definition eliminates dozens of MS4	Compliance Plan.
	discharge pipes from control.	
	 Receiving water sampling conducted pursuant 	The ASBS 24 Compliance Plan has been integrated by way of
	to ASBS requirements demonstrate alteration	reference, and BMPs/MCMs between the EWMP and
	of natural water quality concerning selenium,	Compliance Plan have been verified to be consistent.
	total polyaromatic hydrocarbon, and mercury.	
	Although end-of-pipe sampling demonstrates	3. Discuss in the EWMP any unique watershed control
	exceedances of Ocean Plan Instantaneous	measures to address MS4 discharges of non-stormwater and stormwater that are being taken within the ASBS 24
	ואים אווויטווו וווווויט וטן מווווווטוווים מוט מ ווטוווטפן טו	

Comment	NRDC, LA Waterkeeper, and Heal the Bay	Los Angeles Wafer Board Recoonse
NO.	Comment	
	metals, the ASBS Plans neither acknowledge	that are not being taken in areas outside of the ASBS but
	these exceedances, nor propose to meet	still within the NSMB EWMP area.
	compliance, either by meeting Ocean Plan	
	limits or reducing baseline pollutant discharges	There are no unique watershed control measures that are
	by at least 90%.	specific to the ASBS. Rather, the NSMBCW EWMP Group
		has proactively chosen to implement these BMPs throughout
	Rather than relying on these flawed plans, the	the entire EWMP Area, as applicable.
	NSMBCW EWMP must conduct its own RAA, based	
	on all available data, and the applicable standards.	As noted above, the revised EWMP incorporates by reference
	Because the ASBS was the focus of regulatory	the ASBS Compliance Plan. Regarding the ASBS Compliance
	attention at the State Board level for a number of	Plan itself, the County of Los Angeles and the City of Malibu
	years, considerable data is available. The State Board	initially submitted a draft ASBS Compliance Plan in
	collected outfall and receiving water data in developing	September 2014. The State Water Resources Control Board
	the ASBS Exception. Under the terms of the	provided comments on the draft ASBS Compliance Plan on
	Exception, Los Angeles County and Malibu collected	March 17, 2015. The County and City submitted a revised
	outfall and receiving water data beginning in 2013.	ASBS Compliance Plan in September 2015 and the State
	However, the NSMBCW EWMP nowhere references	Water Board is in the process of reviewing the revised plan.
	this data – data collected by the municipalities	Comments on the adequacy of the revised ASBS Compliance
	conducting the EWMP analysis – and apparently failed	Plan submitted pursuant to the requirements of the Special
	to include the data in the modeling exercise. Further,	Protections provisions of the California Ocean Plan are
	the ASBS Exception requires that dischargers develop	therefore outside the scope of the EWMP review process.
	plans to achieve either: 1) Ocean Plan Instantaneous	
	Maximum limits at all discharges points, or 2) 90%	However, if there are any inconsistencies between the ASBS
	reduction in pollutant loads based on an articulated	Compliance Plan and the EWMP after the State Water
	baseline calculation. Compliance is required within six	Board's review, the Los Angeles Water Board will require the
	years, or 2019. Again, the NSMBCW EWMP fails	NSMBCW Group to update its EWMP through the adaptive
	completely to consider these applicable standards, or	management process to ensure consistency between the two
	the compliance deadline, as set out in the ASBS	documents. Such updates may include, but are not limited to,
	Exception.	incorporation of additional category 3 pollutants based on an
		evaluation of monitoring data from the ASBS relative to
	Because the NSMBCW EWMP effectively eliminates	applicable water quality objectives.
	consideration of ASBS data, or ASBS regulatory	
	requirements, it fails to comply with state and federal	Finally, based on review of the draft EWMP, the Los Angeles
	law, and the requirements of the 2012 Permit.	Water Board determined that applicable water quality

Comment No.	NRDC, LA Waterkeeper, and Heal the Bay Comment	Los Angeles Water Board Response
		standards were referenced and appropriate monitoring data were reviewed, including those data presented in the ASBS Compliance Plan, which as noted above, is incorporated by reference into the revised EWMP.
		Regarding the compliance deadline of 2019 for implementation of the ASBS requirements of the California Ocean Plan, the analysis and conclusions in the ASBS 24 Compliance Plan submitted by the County of Los Angeles and City of Malibu indicate that no additional structural controls (BMPs) are required based on the guidance presented within
		the Special Protections provisions. As noted above, the revised ASBS Compliance Plan is still under review by the State Water Board.
Z.	N. There is Insufficient Data to Demonstrate Reasonable Assurance of Compliance with Applicable Dry Weather Permit Limits	Comment considered. The Los Angeles Water Board reviewed the Group's RAA for dry weather related to the SMB Beaches Bacteria TMDL requirements and found it to be
	For NSMBCW, the EWMP assumes reasonable assurance is demonstrated for a compliance	appropriate; note, however, that the RAA was not required since the final dry weather bacteria TMDL deadlines have
	monitoring location (CML) if any one of four criteria is met, namely:	passed.
	Diversion or infiltration eliminates all dry weather discharge, or disinfection is provided and is effective (claimed for two CMI s):	See also response to Comment No. III.L regarding possible intermingling of privately owned stormwater infrastructure within the MS4.
	There are no jurisdictionally owned MS4 outfalls (claimed for eight CMLs):	The Los Angeles Water Board has required continued re-
	If all bacteria exceedance day requirements are met in four of the past five years and in the last	evaluation of the dry weather RAA as new data are collected. In its Review Letter, the Los Angeles Water Board
	two years (claimed for one CML); and/or	commented: "Include in the EWMP a plan to reevaluate the
	 If dry weather discharges have been eliminated (claimed for 18 CMLs). 	dry weather KAA (analysis presented in Table 29, page 111) with updated data biennially per the adaptive management
	Two of these claims are very questionable. Given the	process where there are any MS4 outfalls (major and minor)." The revised EWMP was responsive to this comment.

Comment No.	NRDC, LA Waterkeeper, and Heal the Bay	Los Angeles Water Board Response
	EWMP's failure to consider the interrelationship between private and public drainage, the second criterion and the claims asserted regarding it are problematic. Concerning the fourth criterion and the extensive claims associated with it, outfalls were screened on only eight dates in 2014 and 2015 for the EWMP effort. There is no detail on the observations, only the inclusion of a note to Table 29 stating that the associated column entry of "yes" indicates that no dry weather flows were present. However, the data collected in the ASBS assessment and summarized above shows extensive dry weather discharges occurring in the ASBS portion of the study area.	
O:	O. In at Least Two Instances, There is Very Little to No Discussion on How Trash Reduction Requirements will be Met Both the NSMBCW and Beach Cities EWMPs are very weak on specifying how trash reduction requirements will be met. The plans say no more than there will be phased catch basin retrofits to meet the 20% per year reduction targets. Moreover, the plans give no information, or any sign of thinking about, such subjects as: (1) what trash source controls might be brought to bear on the problem, (2) the equipment that will be used in the retrofits, (3) the rate at which it must be installed to meet the targets, (4) where and when it can be most strategically placed, and (5) what options there are if targets are not met.	Comment was considered and reflected in the Los Angeles Water Board's Review Letter, as appropriate. The Board made several comments pertaining to the discussion of trash controls in the draft EWMP. The NSMBCW Group made revisions to Sections 2.1.2 and 7.2.2 in the revised EWMP, which were responsive to the Board's comments.
₫.	P. The Claims About Removal Efficiencies by Catch Basin Inserts are Questionable Appendix B of the Beach Cities EWMP covers the RAA for the DC watershed within the city of Torrance. The central feature of Torrance's proposed	This comment was not raised for, nor applicable to, the NSMBCW EWMP. Catch basin inserts in the NSMBCW EWMP are for trash control, per the Santa Monica Bay Debris TMDL. Aside from trash control, the EWMP Group did not assume any other pollutant removal associated with these

		V	
Los Angeles Water Board Response			
	devices.		
NRDC, LA Waterkeeper, and Heal the Bay Comment	contribution to meeting TLRs is the installation of inserts in less than one-third of the catch basins in the subwatershed. The appendix cites insert manufacturers' literature, an unreliable gauge of performance without independent verification, and a few studies to claim questionably high catch basin insert removal efficiencies for the pollutants of interest.	Appendix B presents what it terms a "literature review" in its own Appendix B. However, this latter appendix omits some studies cited in the text and contains only some manufacturers' "fact sheets" and one very long report of a study completely concerned with removal of oil and grease, not one of the WBPCs. The items are just pasted into the appendix with no assessment of their contents and no development and justification of conclusions used in the RAA. It is thus not a literature review at all. The review also omits studies not supporting its claims. A particular example is the Caltrans BMP Retrofit Pilot Program. This study found two different inserts to provide only 0-7% mass loading reduction efficiencies for copper, lead, and zinc. The inserts also needed substantial maintenance attention, including during storms; i.e., they did not operate passively and unattended. With this experience, Caltrans did not adopt inserts as an accepted BMP.	An additional weakness of the Torrance RAA coverage of drain inlet inserts is citing performance in terms of pollutant concentration reduction efficiency, instead of mass loading reduction efficiency as used by Caltrans. As has been widely discussed in the literature, percentage concentration reduction efficiency is a misleading concept. This measure can be manipulated
Comment No.	ic i		

Response to Written Comments NSMBCW Draft EWMP

Exhibit F- ASBS Exception (SWRCB Resolution No. 2012-0012)

Filed in Support of Petition of Natural Resources Defense Council and Los Angeles Waterkeeper for Review of Los Angeles Regional Water Quality Board's September 7 Vote to Take No Further Action to Review Executive Officer's Approval of the North Santa Monica Bay Enhanced Watershed Management Program Pursuant to the L.A. County MS4 Permit

STATE WATER RESOURCES CONTROL BOARD RESOLUTION NO. 2012-0012

APPROVING EXCEPTIONS TO THE CALIFORNIA OCEAN PLAN FOR SELECTED DISCHARGES INTO AREAS OF SPECIAL BIOLOGICAL SIGNIFICANCE, INCLUDING SPECIAL PROTECTIONS FOR BENEFICIAL USES,
AND CERTIFYING A PROGRAM ENVIRONMENTAL IMPACT REPORT

WHEREAS:

- 1. The State Water Resources Control Board (State Water Board) adopted the California Ocean Plan (Ocean Plan) on July 6, 1972 and revised the Ocean Plan in 1978, 1983, 1988, 1990, 1997, 2000, 2005, and 2009.
- 2. The Ocean Plan prohibits the discharge of waste to designated Areas of Special Biological Significance (ASBS).
- 3. ASBS are designated by the State Water Board as ocean areas requiring protection of species or biological communities to the extent that alteration of natural water quality is undesirable.
- 4. Under the Marine Managed Areas Improvement Act, all ASBS are designated as a subset of state water quality protection areas and require special protection as determined by the State Water Board pursuant to the Ocean Plan and the Water Quality Control Plan for Control of Temperature in the Coastal and Interstate Waters and Enclosed Bays and Estuaries of California (Thermal Plan).
- 5. In state water quality protection areas, waste discharges must be prohibited or limited by special conditions, in accordance with the Porter-Cologne Water Quality Control Act, California Water Code §13000 et seq., and implementing regulations, including the Ocean Plan and Thermal Plan.
- 6. The Ocean Plan authorizes the State Water Board to grant an exception to Ocean Plan provisions where the board determines that the exception will not compromise protection of ocean waters for beneficial uses and the public interest will be served.
- 7. On October 18, 2004, the State Water Board notified a number of parties that they must cease the discharge of storm water and nonpoint source waste into ASBS or request an exception to the Ocean Plan.
- 8. The State Water Board has now received 27 applications for an exception to the Ocean Plan prohibition against waste discharges into an ASBS. The applicants, who are listed in Attachment A to this resolution, discharge storm water and nonpoint source waste into ASBS.
- 9. The State Water Board finds that granting the requested exceptions will not compromise protection of ocean waters for beneficial uses, provided that the applicants comply with the prohibitions and special conditions that comprise the Special Protections contained in this resolution. The prohibitions and special conditions in the Special Protections, contained in Attachment B to this resolution, are intended to ensure that storm water

and nonpoint source discharges are controlled to protect the beneficial uses of the affected ASBS, including marine aquatic life and habitat, and to maintain natural water quality within ASBS. The Special Protections are also intended to maintain the natural hydrologic cycle and coastal ecology by allowing the flow of clean precipitation runoff into the ocean, while preserving coastal slope stability and preventing anthropogenic erosion.

- 10. The State Water Board finds that granting the requested exceptions is in the public interest because the various discharges are essential for flood control, slope stability, erosion prevention, and maintenance of the natural hydrologic cycle between terrestrial and marine ecosystems, public health and safety, public recreation and coastal access, commercial and recreational fishing, navigation, and essential military operations (national security).
- 11. The State Water Board staff conducted scoping meetings on August 1, 8, and 15, 2006. The comment period for CEQA scoping closed August 15, 2006. The State Water Board heard a status report on ASBS at the April 1, 2008 meeting.
- 12. The State Water Board staff prepared and circulated a Program Environmental Impact Report for the proposed exceptions, in accordance with the California Environmental Quality Act (CEQA) and implementing regulations.
- 13. The State Water Board held a public hearing on May 18, 2011, to receive comments on the proposed exceptions and the Program Environmental Impact Report. The written comment period ended on May 20, 2011. The State Water Board staff has considered the comments and prepared written response. The State Water Board finds, based on the whole record, including the applications, Draft Program Environmental Impact Report, comments, and responses, that there is no substantial evidence that approval of the exceptions will have a significant effect on the environment because of the terms and conditions incorporated into the project. The Program Environmental Impact Report reflects the State Water Board's independent judgment and analysis.
- 14. Granting the exceptions is consistent with federal and state antidegradation policies, in 40 C.F.R. §131.12 and <u>State Water Board Resolution No. 68-16</u>, respectively. The terms, special conditions, and prohibitions that comprise these Special Protections will not authorize a lowering of water quality, but rather will improve water quality conditions in the affected ASBS.
- 15. This resolution only grants an exception from the Ocean Plan prohibition against waste discharges into ASBS to the applicants listed in Attachment A. It does not authorize waste discharges to state waters. In order to legally discharge waste into an ASBS, the applicants must have both coverage under this resolution and an appropriate authorization to discharge. Authorization to discharge for point source waste discharges to navigable waters consists of coverage under the National Pollutant Discharge Elimination System (NPDES) permit program. Nonpoint source discharges of waste must be regulated under waste discharge requirements, a conditional waiver, or a conditional prohibition.

- 16. The exceptions will be reviewed during the next triennial review of the Ocean Plan. If the State Water Board finds cause to revoke or re-open the exceptions, the board may do so during the triennial review or at any other time. During the next triennial review period staff will also evaluate those aspects of the exception that are successfully protecting beneficial uses, to make recommendations on a potential Ocean Plan amendment to address storm runoff into ASBS.
- 17. The State Water Board's record of proceedings in this matter is located at 1001 I Street, Sacramento, California, 95814 and the custodian is the Division of Water Quality.

THEREFORE BE IT RESOLVED THAT:

The State Water Board:

- 1. The State Water Board certifies that the <u>Final EIR</u> has been completed in compliance with CEQA. The State Water Board has reviewed and considered the information contained in these documents, which reflect the State Water Board's independent judgment and analysis.
- 2. Approves the exceptions to the Ocean Plan prohibition against waste discharges to ASBS for discharges of storm water and nonpoint source waste by the applicants listed in Attachment A to this resolution provided that:
 - a. The discharges are covered under an appropriate authorization to discharge waste to the ASBS, such as an NPDES permit and/or waste discharge requirements;
 - b. The authorization incorporates all of the Special Protections, contained in Attachment B to this resolution, which are applicable to the discharge; and
 - c. Only storm water and nonpoint source waste discharges by the applicants listed in Attachment A to this resolution are covered by this resolution. All other waste discharges to ASBS are prohibited, unless they are covered by a separate, applicable Ocean Plan exception.
- 3. Authorizes the Executive Director or designee to file the Notice of Determination with the Governor's Office of Planning and Research.
- 4. Authorizes the Executive Director or designee to transmit the exceptions to the United States Environmental Agency (U.S. EPA) for concurrence.
- 5. Directs staff to consider development of, and make recommendations for, an Ocean Plan amendment to address storm runoff into ASBS, during the next triennial review period.
- 6. Directs staff to propose for Board consideration up to \$1 million from the Proposition 50 Coastal Nonpoint Source (CNPS) program for additional ASBS Regional Monitoring, starting in the fall of 2012.

7. Directs staff, pending budget authority, to propose for Board consideration the use of CNPS funds (approximately \$10 million) in conjunction with the remaining Proposition 84 ASBS funds (\$3.6 million) for additional ASBS BMP projects.

CERTIFICATION

The undersigned Clerk to the Board does hereby certify that the foregoing is a full, true, and correct copy of a resolution duly and regularly adopted at a meeting of the State Water Resources Control Board held on March 20, 2012.

AYE:

Chairman Charles R. Hoppin

Vice Chair Frances Spivy-Weber Board Member Tam M. Doduc

NAY:

None

ABSENT:

None

ABSTAIN:

None

Jeanine Townsend
Clerk to the Board

Attachment A – Applicants

Applicant	ASBS	
Carmel by the Sea, City of	Carmel Bay	
Connolly-Pacific Company	Southeast Santa Catalina Island	
Department of Parks and Recreation	Redwoods National Park, Trinidad Head, King Range, Jughandle Cove, Gerstle Cove, James V. Fitzgerald, Año Nuevo, Carmel Bay, Point Lobos, Julia Pfeiffer Burns, Laguna Point to Latigo Point, Irvine Coast	
Department of Transportation (CalTrans)	Redwoods National Park, Saunders Reef, James V. Fitzgerald, Año Nuevo, Carmel Bay, Point Lobos, Julia Pfeiffer Burns, Salmon Creek Coast, Laguna Point to Latigo Point, Irvine Coast	
Humboldt County	King Range	
Humboldt Bay Harbor District	King Range	
Irvine Company	Irvine Coast	
Laguna Beach, City of	Heisler Park	
Los Angeles County	Laguna Point to Latigo Point	
Los Angeles County Flood Control District	Laguna Point to Latigo Point	
Malibu, City of	Laguna Point to Latigo Point	
Marin County	Duxbury Reef	
Monterey, City of	Pacific Grove	
Monterey, County of	Carmel Bay	
Newport Beach, City of, and on behalf of the Pelican Point Homeowners	Robert E. Badham And Irvine Coast	
Pacific Grove, City of	Pacific Grove	
Pebble Beach Company, and on behalf of the Pebble Beach Stillwater Yacht Club	Carmel Bay	
San Diego, City of	La Jolla	
San Mateo County	James V. Fitzgerald	
Santa Catalina Island Company, and on behalf of the	Northwest Santa Catalina Island	
Santa Catalina Island Conservancy	And Western Santa Catalina Island	
Sea Ranch Association	Del Mar Landing	
Trinidad, City of	Trinidad Head	
Trinidad Rancheria	Trinidad Head	
U.S. Dept. of Interior, Point Reyes National Seashore	Point Reyes Headlands, Duxbury Reef	
U.S. Dept. of Interior, Redwoods National and State Park	Redwoods National Park	
U.S. Dept. of Defense, Air Force	James V. Fitzgerald	
U.S. Dept. of Defense, Navy	San Nicolas Island & Begg Rock	
U.S. Dept. of Defense, Navy	San Clemente Island	

Attachment B - Special Protections for Areas of Special Biological Significance, Governing Point Source Discharges of Storm Water and Nonpoint Source Waste Discharges

I. PROVISIONS FOR POINT SOURCE DISCHARGES OF STORM WATER AND NONPOINT SOURCE WASTE DISCHARGES

The following terms, prohibitions, and special conditions (hereafter collectively referred to as special conditions) are established as limitations on point source storm water and nonpoint source discharges. These special conditions provide Special Protections for marine aquatic life and natural water quality in Areas of Special Biological Significance (ASBS), as required for State Water Quality Protection Areas pursuant to California Public Resources Code Sections 36700(f) and 36710(f). These Special Protections are adopted by the State Water Board as part of the California Ocean Plan (Ocean Plan) General Exception.

The special conditions are organized by category of discharge. The State Water Resources Control Board (State Water Board) and Regional Water Quality Control Boards (Regional Water Boards) will determine categories and the means of regulation for those categories [e.g., Point Source Storm Water National Pollutant Discharge Elimination System (NPDES) or Nonpoint Source].

A. PERMITTED POINT SOURCE DISCHARGES OF STORM WATER

- 1. General Provisions for Permitted Point Source Discharges of Storm Water
 - Existing storm water discharges into an ASBS are allowed only under the following conditions:
 - (1) The discharges are authorized by an NPDES permit issued by the State Water Board or Regional Water Board;
 - (2) The discharges comply with all of the applicable terms, prohibitions, and special conditions contained in these Special Protections; and
 - (3) The discharges:
 - (i) Are essential for flood control or slope stability, including roof, landscape, road, and parking lot drainage;
 - (ii) Are designed to prevent soil erosion;
 - (iii) Occur only during wet weather:
 - (iv) Are composed of only storm water runoff.
 - b. Discharges composed of storm water runoff shall not alter natural ocean water quality in an ASBS.

- c. The discharge of trash is prohibited.
- d. Only discharges from existing storm water outfalls are allowed. Any proposed or new storm water runoff discharge shall be routed to existing storm water discharge outfalls and shall not result in any new contribution of waste to an ASBS (i.e., no additional pollutant loading). "Existing storm water outfalls" are those that were constructed or under construction prior to January 1, 2005. "New contribution of waste" is defined as any addition of waste beyond what would have occurred as of January 1, 2005. A change to an existing storm water outfall, in terms of re-location or alteration, in order to comply with these special conditions, is allowed and does not constitute a new discharge.
- e. Non-storm water discharges are prohibited except as provided below:
 - (1) The term "non-storm water discharges" means any waste discharges from a municipal separate storm sewer system (MS4) or other NPDES permitted storm drain system to an ASBS that are not composed entirely of storm water.
 - (2) (i) The following non-storm water discharges are allowed, provided that the discharges are essential for emergency response purposes, structural stability, slope stability or occur naturally:
 - (a) Discharges associated with emergency fire fighting operations.
 - (b) Foundation and footing drains.
 - (c) Water from crawl space or basement pumps.
 - (d) Hillside dewatering:
 - (e) Naturally occurring groundwater seepage via a storm drain.
 - (f) Non-anthropogenic flows from a naturally occurring stream via a culvert or storm drain, as long as there are no contributions of anthropogenic runoff.
 - (ii) An NPDES permitting authority may authorize non-storm water discharges to an MS4 with a direct discharge to an ASBS only to the extent the NPDES permitting authority finds that the discharge does not alter natural ocean water quality in the ASBS.
 - (3) Authorized non-storm water discharges shall not cause or contribute to a violation of the water quality objectives in Chapter II of the Ocean Plan nor alter natural ocean water quality in an ASBS.
- 2. Compliance Plans for Inclusion in Storm Water Management Plans (SWMP) and Storm Water Pollution Prevention Plans (SWPPP).

The discharger shall specifically address the prohibition of non-storm water runoff and the requirement to maintain natural water quality for storm water discharges to an ASBS in an ASBS Compliance Plan to be included in its SWMP or a SWPPP, as appropriate to permit type. If a statewide permit includes a SWMP, then the discharger shall prepare a stand-alone

compliance plan for ASBS discharges. The ASBS Compliance Plan is subject to approval by the Executive Director of the State Water Board (statewide permits) or Executive Officer of the Regional Water Board (for permits issued by Regional Water Boards).

- a. The Compliance Plan shall include a map of surface drainage of storm water runoff, showing areas of sheet runoff, prioritize discharges, and describe any structural Best Management Practices (BMPs) already employed and/or BMPs to be employed in the future. Priority discharges are those that pose the greatest water quality threat and which are identified to require installation of structural BMPs. The map shall also show the storm water conveyances in relation to other features such as service areas, sewage conveyances and treatment facilities, landslides, areas prone to erosion, and waste and hazardous material storage areas, if applicable. The SWMP or SWPPP shall also include a procedure for updating the map and plan when changes are made to the storm water conveyance facilities.
- b. The ASBS Compliance Plan shall describe the measures by which all non-authorized non-storm water runoff (e.g., dry weather flows) has been eliminated, how these measures will be maintained over time, and how these measures are monitored and documented.
- c. For Municipal Separate Storm Sewer System (MS4s), the ASBS Compliance Plan shall require minimum inspection frequencies as follows:
 - (1) The minimum inspection frequency for construction sites shall be weekly during rainy season:
 - (2) The minimum inspection frequency for industrial facilities shall be monthly during the rainy season;
 - (3) The minimum inspection frequency for commercial facilities (e.g., restaurants) shall be twice during the rainy season; and
 - (4) Storm water outfall drains equal to or greater than 18 inches (457 mm) in diameter or width shall be inspected once prior to the beginning of the rainy season and once during the rainy season and maintained to remove trash and other anthropogenic debris.
- d. The ASBS Compliance Plan shall address storm water discharges (wet weather flows) and, in particular, describe how pollutant reductions in storm water runoff, that are necessary to comply with these special conditions, will be achieved through BMPs. Structural BMPs need not be installed if the discharger can document to the satisfaction of the State Water Board Executive Director (statewide permits) or Regional Water Board Executive Officer (Regional Water Board permits) that such installation would pose a threat to health or safety. BMPs to control storm water runoff discharges (at the end-of-pipe) during a design storm shall be designed to achieve on average the following target levels:
 - (1) Table B Instantaneous Maximum Water Quality Objectives in Chapter II of the Ocean Plan; or

(2) A 90% reduction in pollutant loading during storm events, for the applicant's total discharges.

The baseline for these determinations is the effective date of the Exception, except for those structural BMPs installed between January 1, 2005 and adoption of these Special Protections, and the reductions must be achieved and documented within four (4) years of the effective date.

- e. The ASBS Compliance Plan shall address erosion control and the prevention of anthropogenic sedimentation in ASBS. The natural habitat conditions in the ASBS shall not be altered as a result of anthropogenic sedimentation.
- f. The ASBS Compliance Plan shall describe the non-structural BMPs currently employed and planned in the future (including those for construction activities), and include an implementation schedule. The ASBS Compliance Plan shall include non-structural BMPs that address public education and outreach. Education and outreach efforts must adequately inform-the public that direct discharges of pollutants from private property not entering an MS4 are prohibited. The ASBS Compliance Plan shall also describe the structural BMPs, including any low impact development (LID) measures, currently employed and planned for higher threat discharges and include an implementation schedule. To control storm water runoff discharges (at the end-of-pipe) during a design storm, permittees must first consider, and use where feasible, LID practices to infiltrate, use, or evapotranspirate storm water runoff on-site, if LID practices would be the most effective at reducing pollutants from entering the ASBS.
- g. The BMPs and implementation schedule shall be designed to ensure that natural water quality conditions in the receiving water are achieved and maintained by either reducing flows from impervious surfaces or reducing pollutant loading, or some combination thereof.
- h. If the results of the receiving water monitoring described in IV.B. of these special conditions indicate that the storm water runoff is causing or contributing to an alteration of natural ocean water quality in the ASBS, the discharger shall submit a report to the State Water Board and Regional Water Board within 30 days of receiving the results.
 - (1) The report shall identify the constituents in storm water runoff that alter natural ocean water quality and the sources of these constituents.
 - (2) The report shall describe BMPs that are currently being implemented, BMPs that are identified in the SWMP or SWPPP for future implementation, and any additional BMPs that may be added to the SWMP or SWPPP to address the alteration of natural water quality. The report shall include a new or modified implementation schedule for the BMPs.
 - (3) Within 30 days of the approval of the report by the State Water Board Executive Director (statewide permits) or Regional Water Board Executive Officer (Regional Water Board permits), the discharger shall revise its ASBS Compliance Plan to incorporate any new or modified BMPs that have been or will be implemented, the implementation schedule, and any additional monitoring required.

- (4) As long as the discharger has complied with the procedures described above and is implementing the revised SWMP or SWPPP, the discharger does not have to repeat the same procedure for continuing or recurring exceedances of natural ocean water quality conditions due to the same constituent.
- (5) The requirements of this section are in addition to the terms, prohibitions, and conditions contained in these Special Protections.

3. Compliance Schedule

- a. On the effective date of the Exception, all non-authorized non-storm water discharges (e.g., dry weather flow) are effectively prohibited.
- b. Within eighteen (18) months from the effective date of the Exception, the discharger shall submit a draft written ASBS Compliance Plan to the State Water Board Executive Director (statewide permits) or Regional Water Board Executive Officer (Regional Water Board permits) that describes its strategy to comply with these special conditions, including the requirement to maintain natural water quality in the affected ASBS. The ASBS Compliance Plan shall include a description of appropriate non-structural controls and a time schedule to implement structural controls (implementation schedule) to comply with these special conditions for inclusion in the discharger's SWMP or SWPPP, as appropriate to permit type. The final ASBS Compliance Plan, including a description and final schedule for structural controls based on the results of runoff and receiving water monitoring, must be submitted within thirty (30) months from the effective date of the Exception.
- c. Within 18 months of the effective date of the Exception, any non-structural controls that are necessary to comply with these special conditions shall be implemented.
- d. Within six (6) years of the effective date of the Exception, any structural controls identified in the ASBS Compliance Plan that are necessary to comply with these special conditions shall be operational.
- e. Within six (6) years of the effective date of the Exception, all dischargers must comply with the requirement that their discharges into the affected ASBS maintain natural ocean water quality. If the initial results of post-storm receiving water quality testing indicate levels higher than the 85th percentile threshold of reference water quality data and the pre-storm receiving water levels, then the discharger must re-sample the receiving water, pre- and post-storm. If after re-sampling the post-storm levels are still higher than the 85th percentile threshold of reference water quality data, and the pre-storm receiving water levels, for any constituent, then natural ocean water quality is exceeded. See attached Flowchart.
- f. The Executive Director of the State Water Board (statewide permits) or Executive Officer of the Regional Water Board (Regional Water Board permits) may only authorize additional time to comply with the special conditions d. and e., above if good cause exists to do so: Good cause means a physical impossibility or lack of funding.

If a discharger claims physical impossibility, it shall notify the Board in writing within thirty (30) days of the date that the discharger first knew of the event or circumstance that caused or would cause it to fail to meet the deadline in d. or e. The notice shall describe

the reason for the noncompliance or anticipated noncompliance and specifically refer to this Section of this Exception. It shall describe the anticipated length of time the delay in compliance may persist, the cause or causes of the delay as well as measures to minimize the impact of the delay on water quality, the measures taken or to be taken by the discharger to prevent or minimize the delay, the schedule by which the measures will be implemented, and the anticipated date of compliance. The discharger shall adopt all reasonable measures to avoid and minimize such delays and their impact on water quality.

The discharger may request an extension of time for compliance based on lack of funding. The request for an extension shall require:

- for municipalities, a demonstration of significant hardship to discharger ratepayers, by showing the relationship of storm water fees to annual household income for residents within the discharger's jurisdictional area, and the discharger has made timely and complete applications for all available bond and grant funding, and either no bond or grant funding is available, or bond and/or grant funding is inadequate; or
- 2. for other governmental agencies, a demonstration and documentation of a good faith effort to acquire funding through that agency's budgetary process, and a demonstration that funding was unavailable or inadequate.

B. NONPOINT SOURCE DISCHARGES

- 1. General Provisions for Nonpoint Sources
 - a. Existing nonpoint source waste discharges are allowed into an ASBS only under the following conditions:
 - (1) The discharges are authorized under waste discharge requirements, a conditional waiver of waste discharge requirements, or a conditional prohibition issued by the State Water Board or a Regional Water Board.
 - (2) The discharges are in compliance with the applicable terms, prohibitions, and special conditions contained in these Special Protections.
 - (3) The discharges:
 - (i) Are essential for flood control or slope stability, including roof, landscape, road, and parking lot drainage;
 - (ii) Are designed to prevent soil erosion;
 - (iii) Occur only during wet weather;
 - (iv) Are composed of only storm water runoff.
 - Discharges composed of storm water runoff shall not alter natural ocean water quality in an ASBS.

- c. The discharge of trash is prohibited.
- d. Only existing nonpoint source waste discharges are allowed. "Existing nonpoint source waste discharges" are discharges that were ongoing prior to January 1, 2005. "New nonpoint source discharges" are defined as those that commenced on or after January 1, 2005. A change to an existing nonpoint source discharge, in terms of relocation or alteration, in order to comply with these special conditions, is allowed and does not constitute a new discharge.
- e. Non-storm water discharges from nonpoint sources (those not subject to an NPDES Permit) are prohibited except as provided below:
 - (1) The term "non-storm water discharges" means any waste discharges that are not composed entirely of storm water.
 - (2) The following non-storm water discharges are allowed, provided that the discharges are essential for emergency response purposes, structural stability, slope stability, or occur naturally:
 - (i) Discharges associated with emergency fire fighting operations.
 - (ii) Foundation and footing drains.
 - (iii) Water from crawl space or basement pumps.
 - (iv) Hillside dewatering.
 - (v) Naturally occurring groundwater seepage via a storm drain.
 - (vi) Non-anthropogenic flows from a naturally occurring stream via a culvert or storm drain, as long as there are no contributions of anthropogenic runoff.
 - (3) Authorized non-storm water discharges shall not cause or contribute to a violation of the water quality objectives in Chapter II of the Ocean Plan nor alter natural ocean water quality in an ASBS.
- f. At the San Clemente Island ASBS, discharges incidental to military training and research, development, test, and evaluation operations are allowed. Discharges incidental to underwater demolition and other in-water explosions are not allowed in the two military closure areas in the vicinity of Wilson Cove and Castle Rock. Discharges must not result in a violation of the water quality objectives, including the protection of the marine aquatic life beneficial use, anywhere in the ASBS.
- g. At the San Nicolas Island and Begg Rock ASBS, discharges incidental to military research, development, testing, and evaluation of, and training with, guided missile and other weapons systems, fleet training exercises, small-scale amphibious warfare training, and special warfare training are allowed. Discharges incidental to underwater demolition and other in-water explosions are not allowed. Discharges must not result in a violation of the water quality objectives, including the protection of the marine aquatic life beneficial use, anywhere in the ASBS.

h. All other nonpoint source discharges not specifically authorized above are prohibited.

2. Planning and Reporting

- a. The nonpoint source discharger shall develop an ASBS Pollution Prevention Plan, including an implementation schedule, to address storm water runoff and any other nonpoint source discharges from its facilities. The ASBS Pollution Prevention Plan must be equivalent in contents to an ASBS Compliance Plan as described in I (A)(2) in this document. The ASBS Pollution Prevention Plan is subject to approval by the Executive Director of the State Water Board (statewide waivers or waste discharge requirements) or Executive Officer of the Regional Water Board (Regional Water Board waivers or waste discharge requirements).
- b. The ASBS Pollution Prevention Plan shall address storm water discharges (wet weather flows) and, in particular, describe how pollutant reductions in storm water runoff that are necessary to comply with these special conditions, will be achieved through Management Measures and associated Management Practices (Management Measures/Practices). Structural BMPs need not be installed if the discharger can document to the satisfaction of the State Water Board Executive Director or Regional Water Board Executive Officer that such installation would pose a threat to health or safety. Management Measures to control storm water runoff during a design storm shall achieve on average the following target levels:
 - (1) Table B Instantaneous Maximum Water Quality Objectives in Chapter II of the Ocean Plan; or
 - (2) A 90% reduction in pollutant loading during storm events, for the applicant's total discharges.

The baseline for these determinations is the effective date of the Exception, except for those structural BMPs installed between January 1, 2005 and adoption of these Special Protections, and the reductions must be achieved and documented within four (4) years of the effective date.

- c. If the results of the receiving water monitoring described in IV.B. of these special conditions indicate that the storm water runoff or other nonpoint source pollution is causing or contributing to an alteration of natural ocean water quality in the ASBS, the discharger shall submit a report to the State Water Board and the Regional Water Board within 30 days of receiving the results.
 - (1) The report shall identify the constituents that alter natural water quality and the sources of these constituents.
 - (2) The report shall describe Management Measures/Practices that are currently being implemented, Management Measures/Practices that are identified in the ASBS Pollution Prevention Plan for future implementation, and any additional Management Measures/Practices that may be added to the Pollution Prevention Plan to address the alteration of natural water quality. The report shall include a new or modified implementation schedule for the Management Measures/Practices.

- (3) Within 30 days of the approval of the report by the State Water Board Executive Director (statewide waivers or waste discharge requirements) or Executive Officer of the Regional Water Board (Regional Water Board waivers or waste discharge requirements), the discharger shall revise its ASBS Pollution Prevention Plan to incorporate any new or modified Management Measures/Practices that have been or will be implemented, the implementation schedule, and any additional monitoring required.
- (4) As long as the discharger has complied with the procedures described above and is implementing the revised ASBS Pollution Prevention Plan, the discharger does not have to repeat the same procedure for continuing or recurring exceedances of natural water quality conditions due to the same constituent.
- (5) The requirements of this section are in addition to the terms, prohibitions, and conditions contained in these Special Protections.

3. Compliance Schedule

- a. On the effective date of the Exception, all non-authorized non-storm water discharges (e.g., dry weather flow) are effectively prohibited.
- b. Within eighteen (18) months from the effective date of the Exception, the dischargers shall submit a draft written ASBS Pollution Prevention Plan to the State Water Board Executive Director (statewide waivers or waste discharge requirements) or Executive Officer of the Regional Water Board (Regional Water Board waivers or waste discharge requirements) that describes its strategy to comply with these special conditions, including the requirement to maintain natural ocean water quality in the affected ASBS. The Pollution Prevention Plan shall include a description of appropriate non-structural controls and a time schedule to implement structural controls to comply with these special conditions for inclusion in the discharger's Pollution Prevention Plan. The final ASBS Pollution Prevention Plan, including a description and final schedule for structural controls based on the results of runoff and receiving water monitoring, must be submitted within thirty (30) months from the effective date of the Exception.
- c. Within 18 months of the effective date of the Exception, any non-structural controls that are necessary to comply with these Special Protections shall be implemented.
- d. Within six (6) years of the effective date of the Exception, any structural controls identified in the ASBS Pollution Prevention Plan that are necessary to comply with these special conditions shall be operational.
- e. Within six (6) years of the effective date of the Exception, all dischargers must comply with the requirement that their discharges into the affected ASBS maintain natural ocean water quality. If the initial results of post-storm receiving water quality testing indicate levels higher than the 85th percentile threshold of reference water quality data and the pre-storm receiving water levels, then the discharger must re-sample the receiving water pre- and post-storm. If after re-sampling the post-storm levels are still higher than the 85th percentile threshold of reference water quality data and the pre-storm receiving water levels, for any constituent, then natural ocean water quality is exceeded. See attached Flowchart.

f. The Executive Director of the State Water Board (statewide waivers or waste discharge requirements) or Executive Officer of the Regional Water Board (Regional Water Board waivers or waste discharge requirements) may only authorize additional time to comply with the special conditions d. and e., above if good cause exists to do so. Good cause means a physical impossibility or lack of funding.

If a discharger claims physical impossibility, it shall notify the Board in writing within thirty (30) days of the date that the discharger first knew of the event or circumstance that caused or would cause it to fail to meet the deadline in d. or e. The notice shall describe the reason for the noncompliance or anticipated noncompliance and specifically refer to this Section of this Exception. It shall describe the anticipated length of time the delay in compliance may persist, the cause or causes of the delay as well as measures to minimize the impact of the delay on water quality, the measures taken or to be taken by the discharger to prevent or minimize the delay, the schedule by which the measures will be implemented, and the anticipated date of compliance. The discharger shall adopt all reasonable measures to avoid and minimize such delays and their impact on water quality.

The discharger may request an extension of time for compliance based on lack of funding. The request for an extension shall require:

- 1. a demonstration that the discharger has made timely and complete applications for all available bond and grant funding, and either no bond or grant funding is available, or bond and/or grant funding is inadequate; or
- 2. for governmental agencies, a demonstration and documentation of a good faith effort to acquire funding through that agency's budgetary process, and a demonstration that funding was unavailable or inadequate.

II. ADDITIONAL REQUIREMENTS FOR PARKS AND RECREATION FACILITIES

In addition to the provisions in Section I (A) or I (B), respectively, a discharger with parks and recreation facilities shall comply with the following:

- A. The discharger shall include a section in an ASBS Compliance Plan (for NPDES dischargers) or an ASBS Pollution Prevention Plan (for nonpoint source dischargers) to address storm water runoff from parks and recreation facilities.
 - The plan shall identify all pollutant sources, including sediment sources, which may result in waste entering storm water runoff. Pollutant sources include, but are not limited to, roadside rest areas and vistas, picnic areas, campgrounds, trash receptacles, maintenance facilities, park personnel housing, portable toilets, leach fields, fuel tanks, roads, piers, and boat launch facilities.
 - 2. The plan shall describe BMPs or Management Measures/Practices that will be implemented to control soil erosion (both temporary and permanent erosion controls) and reduce or eliminate pollutants in storm water runoff in order to achieve and maintain natural water quality conditions in the affected ASBS. The plan shall include BMPs or

Management Measures/Practices to ensure that trails and culverts are maintained to prevent erosion and minimize waste discharges to ASBS.

- 3. The plan shall include BMPs or Management Measures/Practices to prevent the discharge of pesticides or other chemicals, including agricultural chemicals, in storm water runoff to the affected ASBS.
- 4. The plan shall include BMPs or Management Measures/Practices that address public education and outreach. The goal of these BMPs or Management Measures/Practices is to ensure that the public is adequately informed that waste discharges to the affected ASBS are prohibited or limited by special conditions in these Special Protections. The BMPs or Management Measures/Practices shall include signage at camping, picnicking, beach and roadside parking areas, and visitor centers, or other appropriate measures, which notify the public of any applicable requirements of these Special Protections and identify the ASBS boundaries.
- 5. The plan shall include BMPs or Management Measures/Practices that address the prohibition against the discharge of trash to ASBS. The BMPs or Management Measures/Practices shall include measures to ensure that adequate trash receptacles are available for public use at visitor facilities, including parking areas, and that the receptacles are adequately maintained to prevent trash discharges into the ASBS. Appropriate measures include covering trash receptacles to prevent trash from being wind blown and periodically emptying the receptacles to prevent overflows.
- 6. The plan shall include BMPs or Management Measures/Practices to address runoff from parking areas and other developed features to ensure that the runoff does not alter natural water quality in the affected ASBS. BMPs or Management Measures/Practices shall include measures to reduce pollutant loading in runoff to the ASBS through installation of natural area buffers (LID), treatment, or other appropriate measures.
- B. Maintenance and repair of park and recreation facilities must not result in waste discharges to the ASBS. The practice of road oiling must be minimized or eliminated, and must not result in waste discharges to the ASBS.

III. ADDITIONAL REQUIREMENTS – WATERFRONT AND MARINE OPERATIONS

In addition to the provisions in Section I (A) or I (B), respectively, a discharger with waterfront and marine operations shall comply with the following:

- A. For discharges related to waterfront and marine operations, the discharger shall develop a Waterfront and Marine Operations Management Plan (Waterfront Plan). This plan shall contain appropriate Management Measures/Practices to address nonpoint source pollutant discharges to the affected ASBS.
 - The Waterfront Plan shall contain appropriate Management Measures/Practices for any waste discharges associated with the operation and maintenance of vessels, moorings, piers, launch ramps, and cleaning stations in order to ensure that beneficial uses are protected and natural water quality is maintained in the affected ASBS.

- For discharges from marinas and recreational boating activities, the Waterfront Plan shall include appropriate Management Measures, described in The Plan for California's Nonpoint Source Pollution Control Program, for marinas and recreational boating, or equivalent practices, to ensure that nonpoint source pollutant discharges do not alter natural water quality in the affected ASBS.
- 3. The Waterfront Plan shall include Management Practices to address public education and outreach to ensure that the public is adequately informed that waste discharges to the affected ASBS are prohibited or limited by special conditions in these Special Protections. The management practices shall include appropriate signage, or similar measures, to inform the public of the ASBS restrictions and to identify the ASBS boundaries.
- 4. The Waterfront Plan shall include Management Practices to address the prohibition against trash discharges to ASBS. The Management Practices shall include the provision of adequate trash receptacles for marine recreation areas, including parking areas, launch ramps, and docks. The plan shall also include appropriate Management Practices to ensure that the receptacles are adequately maintained and secured in order to prevent trash discharges into the ASBS. Appropriate Management Practices include covering the trash receptacles to prevent trash from being windblown, staking or securing the trash receptacles so they don't tip over, and periodically emptying the receptacles to prevent overflow.
- 5. The discharger shall submit its Waterfront Plan to the by the State Water Board Executive Director (statewide waivers or waste discharge requirements) or Executive Officer of the Regional Water Board (Regional Water Board waivers or waste discharge requirements) within six months of the effective date of these special conditions. The Waterfront Plan is subject to approval by the State Water Board Executive Director or the Regional Water Board Executive Officer, as appropriate. The plan must be fully implemented within 18 months of the effective date of the Exception.
- B. The discharge of chlorine, soaps, petroleum, other chemical contaminants, trash, fish offal, or human sewage to ASBS is prohibited. Sinks and fish cleaning stations are point source discharges of wastes and are prohibited from discharging into ASBS. Anthropogenic accumulations of discarded fouling organisms on the sea floor must be minimized.
- C. Limited-term activities, such as the repair, renovation, or maintenance of waterfront facilities, including, but not limited to, piers, docks, moorings, and breakwaters, are authorized only in accordance with Chapter III.E.2 of the Ocean Plan.
- D. If the discharger anticipates that the discharger will fail to fully implement the approved Waterfront Plan within the 18 month deadline, the discharger shall submit a technical report as soon as practicable to the State Water Board Executive Director or the Regional Water Board Executive Officer, as appropriate. The technical report shall contain reasons for failing to meet the deadline and propose a revised schedule to fully implement the plan.
- E. The State Water Board or the Regional Water Board may, for good cause, authorize additional time to comply with the Waterfront Plan. Good cause means a physical impossibility or lack of funding.

If a discharger claims physical impossibility, it shall notify the Board in writing within thirty (30) days of the date that the discharger first knew of the event or circumstance that caused or would cause it to fail to meet the deadline in Section III.A.5. The notice shall describe the reason for the noncompliance or anticipated noncompliance and specifically refer to this Section of this Exception. It shall describe the anticipated length of time the delay in compliance may persist, the cause or causes of the delay as well as measures to minimize the impact of the delay on water quality, the measures taken or to be taken by the discharger to prevent or minimize the delay, the schedule by which the measures will be implemented, and the anticipated date of compliance. The discharger shall adopt all reasonable measures to avoid and minimize such delays and their impact on water quality. The discharger may request an extension of time for compliance based on lack of funding. The request for an extension shall require:

- 1. a demonstration of significant hardship by showing that the discharger has made timely and complete applications for all available bond and grant funding, and either no bond or grant funding is available, or bond and/or grant funding is inadequate.
- 2. for governmental agencies, a demonstration and documentation of a good faith effort to acquire funding through that agency's budgetary process, and a demonstration that funding was unavailable or inadequate.

IV. MONITORING REQUIREMENTS

Monitoring is mandatory for all dischargers to assure compliance with the Ocean Plan. Monitoring requirements include both: (A) core discharge monitoring, and (B) ocean receiving water monitoring. The State and Regional Water Boards must approve sampling site locations and any adjustments to the monitoring programs. All ocean receiving water and reference area monitoring must be comparable with the Water Boards' Surface Water Ambient Monitoring Program (SWAMP).

Safety concerns: Sample locations and sampling periods must be determined considering safety issues. Sampling may be postponed upon notification to the State and Regional Water Boards if hazardous conditions prevail.

Analytical Chemistry Methods: All constituents must be analyzed using the lowest minimum detection limits comparable to the Ocean Plan water quality objectives. For metal analysis, all samples, including storm water effluent, reference samples, and ocean receiving water samples, must be analyzed by the approved analytical method with the lowest minimum detection limits (currently Inductively Coupled Plasma/Mass Spectrometry) described in the Ocean Plan.

A. CORE DISCHARGE MONITORING PROGRAM

1. General sampling requirements for timing and storm size:

Runoff must be collected during a storm event that is greater than 0.1 inch and generates runoff, and at least 72 hours from the previously measurable storm event. Runoff samples shall be collected during the same storm and at approximately the same time when post-

storm receiving water is sampled, and analyzed for the same constituents as receiving water and reference site samples (see section IV B) as described below.

2. Runoff flow measurements

- a. For municipal/industrial storm water outfalls in existence as of December 31, 2007, 18 inches (457mm) or greater in diameter/width (including multiple outfall pipes in combination having a width of 18 inches, runoff flows must be measured or calculated, using a method acceptable to and approved by the State and Regional Water Boards.
- b. This will be reported annually for each precipitation season to the State and Regional Water Boards

3. Runoff samples – storm events

- a. For outfalls equal to or greater than 18 inches (0.46m) in diameter or width:
 - samples of storm water runoff shall be collected during the same storm as receiving water samples and analyzed for oil and grease, total suspended solids, and, within the range of the southern sea otter indicator bacteria or some other measure of fecal contamination; and
 - (2) samples of storm water runoff shall be collected and analyzed for critical life stage chronic toxicity (one invertebrate or algal species) at least once during each storm season when receiving water is sampled in the ASBS.
 - (3) If an applicant has no outfall greater than 36 inches, then storm water runoff from the applicant's largest outfall shall be further collected during the same storm as receiving water samples and analyzed for Ocean Plan Table B metals for protection of marine life, Ocean Plan polynuclear aromatic hydrocarbons (PAHs), current use pesticides (pyrethroids and OP pesticides), and nutrients (ammonia, nitrate and phosphates).
- b. For outfalls equal to or greater than 36 inches (0.91m) in diameter or width:
 - samples of storm water runoff shall be collected during the same storm as receiving water samples and analyzed for oil and grease, total suspended solids, and, within the range of the southern sea otter indicator bacteria or some other measure of fecal contamination; and
 - (2) samples of storm water runoff shall be further collected during the same storm as receiving water samples and analyzed for Ocean Plan Table B metals for protection of marine life, Ocean Plan polynuclear aromatic hydrocarbons (PAHs), current use pesticides (pyrethroids and OP pesticides), and nutrients (ammonia, nitrate and phosphates); and
 - (3) samples of storm water runoff shall be collected and analyzed for critical life stage chronic toxicity (one invertebrate or algal species) at least once during each storm season when receiving water is sampled in the ASBS.

- b. For an applicant not participating in a regional monitoring program [see below in Section IV (B)] in addition to (a.) and (b.) above, a minimum of the two largest outfalls or 20 percent of the larger outfalls, whichever is greater, shall be sampled (flow weighted composite samples) at least three times annually during wet weather (storm event) and analyzed for all Ocean Plan Table A constituents, Table B constituents for marine aquatic life protection (except for toxicity, only chronic toxicity for three species shall be required), DDT, PCBs, Ocean Plan PAHs, OP pesticides, pyrethroids, nitrates, phosphates, and Ocean Plan indicator bacteria. For parties discharging to ASBS in more than one Regional Water Board region, at a minimum, one (the largest) such discharge shall be sampled annually in each Region.
- 4. The Executive Director of the State Water Board (statewide permits) or Executive Officer of the Regional Water Board (Regional Water Board permits) may reduce or suspend core monitoring once the storm runoff is fully characterized. This determination may be made at any point after the discharge is fully characterized, but is best made after the monitoring results from the first permit cycle are assessed.

B. Ocean Receiving Water and Reference Area Monitoring Program

In addition to performing the Core Discharge Monitoring Program in Section II.A above, all applicants having authorized discharges must perform ocean receiving water monitoring. In order to fulfill the requirements for monitoring the physical, chemical, and biological characteristics of the ocean receiving waters within their ASBS, dischargers may choose either (1) an individual monitoring program, or (2) participation in a regional integrated monitoring program.

- 1. Individual Monitoring Program: The requirements listed below are for those dischargers who elect to perform an individual monitoring program to fulfill the requirements for monitoring the physical, chemical, and biological characteristics of the ocean receiving waters within the affected ASBS. In addition to Core Discharge Monitoring, the following additional monitoring requirements shall be met:
 - a. Three times annually, during wet weather (storm events), the receiving water at the point of discharge from the outfalls described in section (IV)(A)(3)(c) above shall be sampled and analyzed for Ocean Plan Table A constituents, Table B constituents for marine aquatic life, DDT, PCBs, Ocean Plan PAHs, OP pesticides, pyrethroids, nitrates, phosphates, salinity, chronic toxicity (three species), and Ocean Plan indicator bacteria.
 - The sample location for the ocean receiving water shall be in the surf zone at the point of discharges; this must be at the same location where storm water runoff is sampled. Receiving water shall be sampled prior to (pre-storm) and during (or immediately after) the same storm (post storm). Post storm sampling shall be during the same storm and at approximately the same time as when the runoff is sampled. Reference water quality shall also be sampled three times annually and analyzed for the same constituents prestorm and post-storm, during the same storm seasons when receiving water is sampled. Reference stations will be determined by the State Water Board's Division of Water Quality and the applicable Regional Water Board(s).
 - b. Sediment sampling shall occur at least three times during every five (5) year period. The subtidal sediment (sand or finer, if present) at the discharge shall be sampled and analyzed for Ocean Plan Table B constituents for marine aquatic life, DDT, PCBs, PAHs,

- pyrethroids, and OP pesticides. For sediment toxicity testing, only an acute toxicity test using the amphipod *Eohaustorius estuarius* must be performed.
- c. A quantitative survey of intertidal benthic marine life shall be performed at the discharge and at a reference site. The survey shall be performed at least once every five (5) year period. The survey design is subject to approval by the Regional Water Board and the State Water Board's Division of Water Quality. The results of the survey shall be completed and submitted to the State Water Board and Regional Water Board at least six months prior to the end of the permit cycle.
- d. Once during each five (5) year period, a bioaccumulation study shall be conducted to determine the concentrations of metals and synthetic organic pollutants at representative discharge sites and at representative reference sites. The study design is subject to approval by the Regional Water Board and the State Water Board's Division of Water Quality. The bioaccumulation study may include California mussels (*Mytilus californianus*) and/or sand crabs (*Emerita analoga* or *Blepharipoda occidentalis*). Based on the study results, the Regional Water Board and the State Water Board's Division of Water Quality, may adjust the study design in subsequent permits, or add or modify additional test organisms (such as shore crabs or fish), or modify the study design appropriate for the area and best available sensitive measures of contaminant exposure.
- e. Marine Debris: Representative quantitative observations for trash by type and source shall be performed along the coast of the ASBS within the influence of the discharger's outfalls. The design, including locations and frequency, of the marine debris observations is subject to approval by the Regional Water Board and State Water Board's Division of Water Quality.
- f. The monitoring requirements of the Individual Monitoring Program in this section are minimum requirements. After a minimum of one (1) year of continuous water quality monitoring of the discharges and ocean receiving waters, the Executive Director of the State Water Board (statewide permits) or Executive Officer of the Regional Water Board (Regional Water Board permits) may require additional monitoring, or adjust, reduce or suspend receiving water and reference station monitoring. This determination may be made at any point after the discharge and receiving water is fully characterized, but is best made after the monitoring results from the first permit cycle are assessed.
- 2. Regional Integrated Monitoring Program: Dischargers may elect to participate in a regional integrated monitoring program, in lieu of an individual monitoring program, to fulfill the requirements for monitoring the physical, chemical, and biological characteristics of the ocean receiving waters within their ASBS. This regional approach shall characterize natural water quality, pre- and post-storm, in ocean reference areas near the mouths of identified open space watersheds and the effects of the discharges on natural water quality (physical, chemical, and toxicity) in the ASBS receiving waters, and should include benthic marine aquatic life and bioaccumulation components. The design of the ASBS stratum of a regional integrated monitoring program may deviate from the otherwise prescribed individual monitoring approach (in Section IV.B.1) if approved by the State Water Board's Division of Water Quality and the Regional Water Boards.
 - a. Ocean reference areas shall be located at the drainages of flowing watersheds with minimal development (in no instance more than 10% development), and shall not be located in CWA Section 303(d) listed waterbodies or have tributaries that are 303(d)

listed. Reference areas shall be free of wastewater discharges and anthropogenic non-storm water runoff. A minimum of low threat storm runoff discharges (e.g. stream highway overpasses and campgrounds) may be allowed on a case-by-case basis. Reference areas shall be located in the same region as the ASBS receiving water monitoring occurs. The reference areas for each Region are subject to approval by the participants in the regional monitoring program and the State Water Board's Division of Water Quality and the applicable Regional Water Board(s). A minimum of three ocean reference water samples must be collected from each station, each from a separate storm during the same storm season that receiving water is sampled. A minimum of one reference location shall be sampled for each ASBS receiving water site sampled per responsible party. For parties discharging to ASBS in more than one Regional Water Board region, at a minimum, one reference station and one receiving water station shall be sampled in each region.

- b. ASBS ocean receiving water must be sampled in the surf zone at the location where the runoff makes contact with ocean water (i.e. at "point zero"). Ocean receiving water stations must be representative of worst-case discharge conditions (i.e. co-located at a large drain greater than 36 inches, or if drains greater than 36 inches are not present in the ASBS then the largest drain greater than18 inches.) Ocean receiving water stations are subject to approval by the participants in the regional monitoring program and the State Water Board's Division of Water Quality and the applicable Regional Water Board(s). A minimum of three ocean receiving water samples must be collected during each storm season from each station, each from a separate storm. A minimum of one receiving water location shall be sampled in each ASBS per responsible party in that ASBS. For parties discharging to ASBS in more than one Regional Water Board region, at a minimum, one reference station and one receiving water station shall be sampled in each region.
- c. Reference and receiving water sampling shall commence during the first full storm season following the adoption of these special conditions, and post-storm samples shall be collected during the same storm event when storm water runoff is sampled. Sampling shall occur in a minimum of two storm seasons. For those ASBS dischargers that have already participated in the Southern California Bight 2008 ASBS regional monitoring effort, sampling may be limited to only one storm season.
- d. Receiving water and reference samples shall be analyzed for the same constituents as storm water runoff samples. At a minimum, constituents to be sampled and analyzed in reference and discharge receiving waters must include oil and grease, total suspended solids, Ocean Plan Table B metals for protection of marine life, Ocean Plan PAHs, pyrethroids, OP pesticides, ammonia, nitrate, phosphates, and critical life stage chronic toxicity for three species. In addition, within the range of the southern sea otter, indicator bacteria or some other measure of fecal contamination shall be analyzed.
- 3. Waterfront and Marine Operations: In addition to the above requirements for ocean receiving water monitoring, additional monitoring must be performed for marinas and boat launch and pier facilities:
 - a. For all marina or mooring field operators, in mooring fields with 10 or more occupied moorings, the ocean receiving water must be sampled for Ocean Plan indicator bacteria, residual chlorine, copper, zinc, grease and oil, methylene blue active substances (MBAS), and ammonia nitrogen.

- (1) For mooring field operators opting for an individual monitoring program (Section IV.B.1 above), this sampling must occur weekly (on the weekend) from May through October.
- (2) For mooring field operators opting to participate in a regional integrated monitoring program (Section IV.B.2 above), this sampling must occur monthly from May through October on a high use weekend in each month. The Water Boards may allow a reduction in the frequency of sampling, through the regional monitoring program, after the first year of monitoring.
- b. For all mooring field operators, the subtidal sediment (sand or finer, if present) within mooring fields and below piers shall be sampled and analyzed for Ocean Plan Table B metals (for marine aquatic life beneficial use), acute toxicity, PAHs, and tributyltin. For sediment toxicity testing, only an acute toxicity test using the amphipod *Eohaustorius estuarius* must be performed. This sampling shall occur at least three times during a five (5) year period. For mooring field operators opting to participate in a regional integrated monitoring program, the Water Boards may allow a reduction in the frequency of sampling after the first sampling effort's results are assessed.

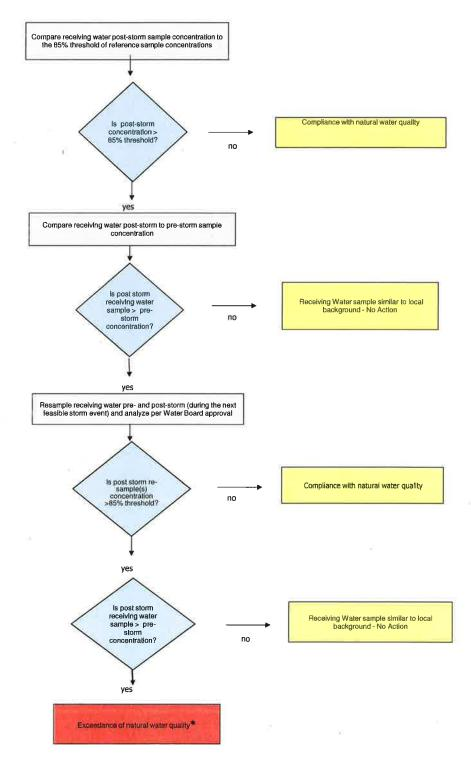
Glossary

- At the point of discharge(s) Means in the surf zone immediately where runoff from an outfall meets the ocean water (a.k.a., at point zero).
- Areas of Special Biological Significance (ASBS) Those areas designated by the State Water Board as ocean areas requiring protection of species or biological communities to the extent that alteration of natural water quality is undesirable. All Areas of Special Biological Significance are also classified as a subset of State Water Quality Protection Areas.
- Design storm For purposes of these Special Protections, a design storm is defined as the volume of runoff produced from one inch of precipitation per day or, if this definition is inconsistent with the discharger's applicable storm water permit, then the design storm shall be the definition included in the discharger's applicable storm water permit.
- Development Relevant to reference monitoring sites, means urban, industrial, agricultural, grazing, mining, and timber harvesting land uses.
- Higher threat discharges Permitted storm drains discharging equal to or greater than 18 inches, industrial storm drains, agricultural runoff discharged through an MS4, discharges associated with waterfront and marina operations (e.g., piers, launch ramps, mooring fields, and associated vessel support activities, except for passive discharges defined below), and direct discharges associated with commercial or industrial activities to ASBS.
- Low Impact Development (LID) A sustainable practice that benefits water supply and contributes to water quality protection. Unlike traditional storm water management, which entails collecting and conveying storm water runoff through storm drains, pipes, or other conveyances to a centralized storm water facility, LID focuses on using site design and storm water management to maintain the site's pre-development runoff rates and volumes. The goal of LID is to mimic a site's predevelopment hydrology by using design techniques that infiltrate, filter, store, evaporate, and detain runoff close to the source of rainfall.
- Marine Operations Marinas or mooring fields that contain slips or mooring locations for 10 or more vessels.
- Management Measure (MM) Economically achievable measures for the control of the addition of pollutants from various classes of nonpoint sources of pollution, which reflect the greatest degree of pollutant reduction achievable through the application of the best available nonpoint pollution control practices, technologies, processes, siting criteria, operating methods, or other alternatives. For example, in the "marinas and recreational boating" landuse category specified in the Plan for California's Nonpoint Source Pollution Control Program (NPS Program Plan) (SWRCB, 1999), "boat cleaning and maintenance" is considered a MM or the source of a specific class or type of NPS pollution.
- Management Practice (MP) The practices (e.g., structural, non-structural, operational, or other alternatives) that can be used either individually or in combination to address a specific MM class or classes of NPS pollution. For example, for the "boat cleaning and maintenance" MM, specific MPs can include, but are not limited to, methods for the selection of environmentally sensitive hull paints or methods for cleaning/removal of hull copper antifouling paints.

- Municipal Separate Storm Sewer System (MS4) A municipally-owned storm sewer system regulated under the Phase I or Phase II storm water program implemented in compliance with Clean Water Act section 402(p). Note that an MS4 program's boundaries are not necessarily congruent with the permittee's political boundaries.
- Natural Ocean Water Quality The water quality (based on selected physical, chemical and biological characteristics) that is required to sustain marine ecosystems, and which is without apparent human influence, i.e., an absence of significant amounts of: (a) man-made constituents (e.g., DDT); (b) other chemical (e.g., trace metals), physical (temperature/thermal pollution, sediment burial), and biological (e.g., bacteria) constituents at concentrations that have been elevated due to man's activities above those resulting from the naturally occurring processes that affect the area in question; and (c) non-indigenous biota (e.g., invasive algal bloom species) that have been introduced either deliberately or accidentally by man. Discharges "shall not alter natural ocean water quality" as determined by a comparison to the range of constituent concentrations in reference areas agreed upon via the regional monitoring program(s). If monitoring information indicates that natural ocean water quality is not maintained, but there is sufficient evidence that a discharge is not contributing to the alteration of natural water quality, then the Regional Water Board may make that determination. In this case, sufficient information must include runoff sample data that has equal or lower concentrations for the range of constituents at the applicable reference area(s).
- Nonpoint source Nonpoint pollution sources generally are sources that do not meet the definition of a point source. Nonpoint source pollution typically results from land runoff, precipitation, atmospheric deposition, agricultural drainage, marine/boating operations or hydrologic modification. Nonpoint sources, for purposes of these Special Protections, include discharges that are not required to be regulated under an NPDES permit.
- Non-storm water discharge Any runoff that is not the result of a precipitation event. This is often referred to as "dry weather flow."
- Non-structural control A Best Management Practice that involves operational, maintenance, regulatory (e.g., ordinances) or educational activities designed to reduce or eliminate pollutants in runoff, and that are not structural controls (i.e. there are no physical structures involved).
- Physical impossibility Means any act of God, war, fire, earthquake, windstorm, flood or natural catastrophe; unexpected and unintended accidents not caused by discharger or its employees' negligence; civil disturbance, vandalism, sabotage or terrorism; restrain by court order or public authority or agency; or action or non-action by, or inability to obtain the necessary authorizations or approvals from any governmental agency other than the permittee.
- Representative sites and monitoring procedures Are to be proposed by the discharger, with appropriate rationale, and subject to approval by Water Board staff.
- Sheet-flow Runoff that flows across land surfaces at a shallow depth relative to the cross-sectional width of the flow. These types of flow may or may not enter a storm drain system before discharge to receiving waters.

- Storm Season Also referred to as rainy season, means the months of the year from the onset of rainfall during autumn until the cessation of rainfall in the spring.
- Structural control A Best Management Practice that involves the installation of engineering solutions to the physical treatment or infiltration of runoff.
- Surf Zone The surf zone is defined as the submerged area between the breaking waves and the shoreline at any one time.
- Surface Water Ambient Monitoring Program (SWAMP) comparable Means that the monitoring program must 1) meet or exceed 2008 SWAMP Quality Assurance Program Management Plan (QAPP) Measurement Quality Objectives, or 2) have a Quality Assurance Project Plan that has been approved by SWAMP; in addition data must be formatted to match the database requirements of the SWAMP Information Management System. Adherence to the measurement quality objectives in the Southern California Bight 2008 ASBS Regional Monitoring Program QAPP and data base management comprises being SWAMP comparable.
- Waterfront Operations Piers, launch ramps, and cleaning stations in the water or on the adjacent shoreline.

Attachment 1 Special Protections Sections I(A)(3)(e) and I(B)(3)(e) Flowchart to Determine Compliance with Natural Water Quality



^{*} When an exceedance of natural water quality occurs, the discharger must comply with section I.A.2.h (for permitted storm water) or section I.B.2.c (for nonpoint sources). Note, when sampling data is available, end-of-pipe effluent concentrations will be considered by the Water Boards in making this determination.

Exhibit G- ASBS 24 Draft Compliance Plan dated Sept. 20, 2014

Filed in Support of Petition of Natural Resources Defense Council and Los Angeles Waterkeeper for Review of Los Angeles Regional Water Quality Board's September 7 Vote to Take No Further Action to Review Executive Officer's Approval of the North Santa Monica Bay Enhanced Watershed Management Program Pursuant to the L.A. County MS4 Permit

Area of Special Biological Significance 24 Draft Compliance Plan For The County of Los Angeles and City of Malibu

Submitted to:


State Water Resources Control Board Division of Water Quality P.O. Box 100 Sacramento, California 95812-0100

Submitted by:





County of Los Angeles Chief Executive Office Kenneth Hahn Hall of Administration 500 W. Temple Street Los Angeles, California 90012









Wet weather monitoring was performed by LACDPW at two receiving water locations: 1) S01, located off Zuma Beach directly out from ASBS-016, a 60-inch storm drain; and 2) S02, located off Escondido Beach directly out from ASBS-028, a 36-inch storm drain. The City performed monitoring at receiving water Site 24-BB-03R. For safety reasons this site was only sampled once. Therefore, the assessment of compliance with natural water quality was primarily performed for receiving water station S02, which had samples collected during three wet weather events. Receiving water station S02 is associated with ASBS-028, which is a 36-inch outfall that drains a mixture of developed and vacant land. Receiving water station S02 is considered to be representative of the typical to worst case scenario of the potential impact that storm water runoff may have on the water quality within the ASBS. The receiving water quality assessment is presented in Section 4.0, and a summary of the assessment is presented below.

In samples collected in the receiving water (Site S02), selenium, mercury, and total polynuclear aromatic hydrocarbons (PAHs) concentrations were above the 85th percentile reference threshold and had post-storm concentrations that exceeded those of the pre-storm samples collected during two consecutive monitored storm events. Based on the guidance found in Attachment 1 of the General Exception, this indicates an exceedance of natural water quality in the ASBS for these constituents.

Receiving water samples collected (Site S02) during one event, but not in subsequent events, that had concentrations above both the 85th percentile threshold and pre-storm concentrations include pyrethroids, nitrate as N, copper, lead, and zinc. These constituents do not meet the guidance criteria and are not considered an exceedance of the natural water quality in the ASBS.

During the three monitored events flow from ASBS-016 only reach the receiving water once at Site S01 and thus, receiving water chemistry data was only obtained once at S01 as part of the General Exception monitoring. Mercury, silver, zinc, and total PAHs concentrations in the receiving water were greater than both the 85th percentile threshold and pre-storm concentrations for Site S01. Receiving water concentrations above both the 85th percentile thresholds and prestorm concentrations occurring during only one event is not considered to be an exceedance of natural water quality.

Pre-storm and post-storm samples were collected and analyzed at Site 24-BB-03R for only one event. The selenium concentration in the receiving water was greater than both the 85th percentile threshold and pre-storm concentrations (see Table 4-3). The concentration of selenium being above the 85th percentile threshold and pre-storm concentrations in one event is not considered an exceedance of natural water quality at Site 24-BB-03R. However, the selenium result at Site 24-BB-03R is consistent with the results at Site S02 where selenium is considered to be an exceedance of natural water quality based on first and second event results.

Pollution Loading Reduction Assessment

The General Exception states that the ASBS Compliance Plan shall describe how the necessary pollutant reductions in storm water runoff will be achieved through prioritization of outfalls and implementation of BMPs to achieve end-of-pipe pollutant concentrations targets during a design storm to below either the Table 1 Instantaneous Maximum Water Quality Objectives (WQOs) in Chapter II of the Ocean Plan or a 90% reduction in pollutant loading during storm events for the applicant's total discharge. Constituents that are currently in exceedance of the natural water







3.2.4 Dry Weather Monitoring

3.2.4.1 City of Malibu ASBS Focused Outreach Program

As part of the City of Malibu ASBS Focused Outreach Program the ASBS 24 was regularly patrolled by the CPS who looked for dry-weather runoff and other pollution threats in the coastal and inland areas. The CPS was funded by a Proposition 84 grant that continued through July 2014. Even though the grant-funded outreach project that included the CPS is complete, the City recently added a new position which will assume the outreach and inspections duties previously performed by the CPS. When individual properties are identified as being out of compliance with the Special Provisions and City policies, such as through over-irrigation, they are mailed educational materials and a cease-and-desist letter (see Section 3.2.3.1). Each of these property owners were personally engaged to correct the issue by providing education on the potential impact to the ASBS and tailoring solutions (e.g., water conservation techniques, available rebate programs) to the property. There were eighty-three illicit discharge cases over the study period covered by the grant (November 2011 – March 2014) with a 96% success rate abating the runoff with "cease and desist discharge" letters followed by additional outreach, assistance, and sometimes site visits. Site visits were conducted at twenty-five properties to understand and mitigate runoff. Of the eighty-three cases over the project period, only three remain open. Two of the illicit discharge cases (2%) required assistance from code enforcement to gain compliance. Seventeen of the eighty-three properties were beachfront properties (20%), and only one illicit discharge from a low priority nonpoint source over the two and a half year project period actually reached the receiving water (1%). The patrol program coupled with outreach efforts to correct the observed issues is successful, but labor intensive.

3.2.4.2 County Dry Weather Outfall Inspections

County staff has been regularly performing inspections of outfalls along the ASBS to document the presence or absence of flow and where needed, take action to eliminate prohibited discharges. A summary of these outfall inspections for 2012 and 2013 is provided on Table 3-3 and Table 3-4, respectively. Of the inspected outfalls, only ASBS-002 had flows reaching the surf. Flow from this outfall was noted reaching the surf once out of the 13 times visited in 2012 and once out of the three times visited in 2013. In both cases these flows reaching the surf were observed in the first month that inspections occurred (January and February for 2012 and 2013, respectively). The suspected source of the flow was over-irrigation in 2012; outreach to residents has been performed as detailed Section 3.2.1. It is anticipated that this outreach effort has addressed the potential source of the non-storm water flows. In 2013 the suspected source of the flow was from a nearby construction site, and City staff visited that construction site to ensure that appropriated BMPs were in place to prevent future discharges. Inspections performed March and May of 2013 at ASBS-002 indicated that flow was not present. Several other outfalls were observed with flows or ponded water; however, due to the distance between the outfall and the surf zone, these minor flows did not reach the receiving water. Inspections will continue to ensure that discharges of non-storm, non-authorized runoff do not occur.





Table 3-3. 2012 Outfall Dry Weather Inspections Summary

LEATT VALLE							Nol																	Now							
	Source / Notes	Undetermined	Over irrigation)	Over irrigation		Undetermined low flow	Hillside dewatering				Hillside dewatering												Undetermined low flow				Hillside dewatering		Hillside dewatering	Sudsy water
, 2012	No. Flow to Surf																														
April, 2	No. of Flow	-	-		-			2				-												-				-		-	
1	No. of stisits	m	ო	က	7	2	7	2		7		7												7				-		-	-
2012	Mo. Flow to Surf																														
March, 2012	No. of Wolf	2	2		4			4				4																4		4	
Σ	to .oM stisiV	4	4	4	4	4	4	4		4		4												ო				ည		2	2
2012	No. Flow to Surf		-																												
February, 2012	No. of Flow	2	က		4		-	4				2												-				က		3	-
Febr	No. of Visits	4	9	9	2	2	2	5		2		2												2				က		3	ო
January, 2012	Mo. Flow to Surf																														
uary,	lo.ol Flow	-																										-			
Jan	No. of stisits	-		-	-	-																						-			
	Beach	Broad Beach	Broad Beach	Broad Beach	Zuma Beach	Zuma Beach	Zuma Beach	Zuma Beach	Zuma Beach	Zuma Beach	Zuma Beach	Zuma Beach	Zuma Beach	Zuma Beach	Zuma Beach	Zuma Beach	Zuma Beach	Zuma Beach	Zuma Beach	Zuma Beach	Zuma Beach	Westward Beach	Westward Beach	Westward Beach	Westward Beach	Escondido Beach	Escondido Beach	Escondido Beach	Escondido Beach	Escondido Beach	Escondido Beach
1	Outfall	ASBS-001	ASBS-002	ASBS-003	ASBS-004	ASBS-005	ASBS-006	ASBS-007	ASBS-008	ASBS-009	ASBS-010	ASBS-011	ASBS-012	ASBS-013	ASBS-014	ASBS-015	ASBS-016	ASBS-017	ASBS-018	ASBS-019	ASBS-020	ASBS-021	ASBS-022	ASBS-023	ASBS-024	ASBS-025	ASBS-026	ASBS-027	ASBS-028	ASBS-029	ASBS-030





Table 3-4. 2013 Outfall Dry Weather Inspections Summary

reprus	uary, 2013	ر د ا	March, 2013	11, 2015		May, 4010	2	,	July, 2015	?	
		0									
To .ol	Flow	No. Flow to Surf	No. of Visits No. of	Flow No. Flow	to Surf No. of stisits	No. of wolf	No. Flow to Surf	No. of Visits	No. of Flow	No. Flow to Surf	Source / Notes
	\vdash		-		-						
-	H	-	-		7-						Construction site. Corrected.
			-		-						
-	_		-	-	-	-		-			Over irrigation
	_		-		-			-			
			-		-			-			
_			-	_	-	-		-			Hillside dewatering
			1		-			-			
			1		-			-			
			-		-			-			
_			_	1	_	-		-	-		Natural stream north of PCH
			-		-			-			
			1		-			-			
			_		-			-			
			_		1			-			
			1		-			-			
			1		-			-			20
			_		-			-			
			-		-			-			
			1		1			-			
			-		-			-			
			-		-			-	-		Trickle of water drops observed
			-		-			-			
-	_		-		-			-			
			-								
			_								
	- 20		-								
			-						1		
_			-	1							Hillside dewatering
	_		-	_							
			,								



3.3 Inspection Program Assessment

Section I.A.2.c of the General Exception states that for MS4s, the ASBS Compliance Plan requires the following minimum inspection frequencies:

- 1. Weekly during the rainy season for construction sites.
- 2. Monthly during rainy season for industrial facilities.
- 3. Twice during the rainy season for commercial facilities.

In addition, the General Exception states that storm water drain outfalls equal to or greater than 18 inches in diameter or width will be inspected once prior to the beginning of the rainy season and once during the rainy season, and maintained to remove trash and other anthropogenic debris (SWRCB, 2012b).

Section 3.3.1 outlines the Parties' existing inspection programs and Section 3.3.2 outlines the recommended inspection program enhancements that would meet the requirements of the General Exception.

3.3.1 Existing Inspection Programs

The following sections outline the Parties' inspection programs that are currently in place. Discussions of specific LACDPW, District, and City inspections, where available, are limited to those areas draining to ASBS 24.

3.3.1.1 Commercial and Industrial Inspection Programs

Existing inspection programs for commercial and industrial facilities (e.g., restaurants, retail gasoline outlets (RGOs), automotive service facilities, United States Environmental Protection Agency (EPA) Phase I facilities, landfills) were conducted in accordance with the requirements of the 2001 NPDES permit (Order No. 01-182) (LARWQCB, 2001). The Permit included requirements for tracking, inspecting, and ensuring compliance for those facilities that are critical sources of storm water pollutants. The 2012 NPDES permit (Order No. R4-2012-0175) inspection frequencies are unchanged from the 2001 Permit requirements, although the minimum interval between inspections is reduced from 12 months to 6 months. The 2012 Permit also includes the requirement that commercial and industrial facility operators be notified of BMP requirements applicable to their site at least once during the 5-year permit cycle.

Commercial facility inspections are required by the NPDES Permit at a minimum of twice during the 5-year permit cycle. In 2008, the City began inspecting food-service related commercial businesses annually, exceeding the permit requirements. For industrial facilities, one industrial facility inspection is required within the first 2 years of the 2012 Permit and a second inspection is only required if an industrial facility has not filed a No Exposure Certification with the SWRCB. The City inspects RGOs and auto service facilities at least every other year, exceeding the permit requirement. The 2012 Permit requires follow-up inspections to be completed within 4 weeks of an infraction, and a minimum of two follow-up inspections and two enforcement letters must be issued to demonstrate a permittee's good faith effort to encourage a business to comply with the NPDES requirements.







Overall, the General Exception requires more frequent inspections than the NPDES permits. Commercial facility inspections are required at a minimum of twice per year during the rainy season. Industrial facility inspections are required a minimum of monthly, also during the rainy season. A summary of the seasonal minimum inspection frequencies required by the two NPDES permits and the General Exception for commercial and industrial facilities are presented on Table 3-5.

Table 3-5. Minimum Inspection Frequencies for Commercial and Industrial Facilities

Inspection Program	Inspection Frequency Required in ASBS 24	Historic Inspection Frequency, NPDES Permit Order R4-2012-0175	Historic Inspection Frequency, NPDES Permit Order No. 01-182
Commercial	Twice/year (rainy season)	Twice/5-year permit cycle, with at least 6 months between inspections	Twice/5-year Permit cycle,
Industrial ¹	Monthly (rainy season)	Twice/5-year permit cycle, with at least 6 months between inspections ²	with at least one year between inspections ³

Industrial inspections frequencies will be implemented, if applicable to the ASBS 24 watershed.

³ No second inspection required at Phase I Tier II facilities determined to have no risk of exposure of industrial activities to storm water.

3.3.1.2 County Industrial and Commercial Inspection Program

The land use under the LACDPW's jurisdiction within the area draining to ASBS 24 is primarily undeveloped open space. There are no industrial facilities or commercial facilities within the area draining to ASBS 24 that must comply with the inspection frequencies outlined in the General Exception.

3.3.1.3 District Industrial and Commercial Inspection Program

Aside from its own properties and facilities, the District has no planning, zoning, development, permitting, or other land use authority over industrial or commercial facilities within its service area. As such, the District has no qualifying industrial or commercial facilities within the area draining to ASBS 24 that must comply with the inspection frequencies outlined in the General Exception.

3.3.1.4 City Industrial/Commercial Facilities Inspection Program

The goals of the City's commercial and industrial (should an industrial facility begin operating; there are currently no industrial facilities in the City) inspection program include compliance verification, enforcement as needed, and education regarding storm water and runoff issues, recycling, and City environmental quality ordinances.

The City's commercial and industrial inspection program is overseen by Environmental Programs staff. During an inspection, educational materials that may be provided include surface cleaning techniques, waste management, waste minimization, and recycling options; storm water pollution prevention tips; and potential BMPs tailored to the inspected business. Businesses may

² First inspection is required within 2 years of permit effective date. Second inspection (with at least 6 months between) is required before permit expiration if a No Exposure Certification has not been filed. Second inspections will also be performed at a minimum of 25% of facilities with No Exposure Certifications.







call City staff with any storm water- or inspection-related questions. City Environmental Programs staff also coordinates interdepartmentally with other City staff including the code enforcement officer ,Public Works and the Building Safety inspectors, who have been trained to watch for storm water BMP infractions and are authorized to issue correction notices in the field. Code Enforcement and the Environmental Programs staff work together to issue cease-and-desist letters if violations have not been corrected. Repeat offenses are subject to increased enforcement procedures and may be subject to Malibu's administrative citation ordinance, exposing the violator to civil penalties as well as traditional enforcement remedies.

The City conducts annual inspections of food-service commercial facilities and at least every other year on automotive related service facilities, going above and beyond the historic requirements of the NPDES Permit. There is not an extensive base of commercial businesses operating within the City. As reported in the 2011-2012 Annual Report (City, 2012), the City inspected 60 restaurants/food service-related businesses, three grocers, six RGOs, and three automotive services during the reporting year. Only a subset of these commercial businesses is located within the ASBS 24 watershed. Based on a review of available data, the area draining to ASBS 24 contains approximately 15 businesses that sell or serve food, three inns/motels/hotels, a couple of other stores, and one service station.

In conjunction with the annual commercial inspection program, the City implements the Clean Bay Restaurant Certification program of the Bay Foundation in partnership with several other agencies in the south Santa Monica Bay area specifically for food-service related businesses. Through the program, restaurants and other food management businesses are inspected and certified for proper handling of waste, managing wash water, and implementing environmental policies that protect the storm drain system and ultimately the ocean receiving waters. The program certifies businesses as either 100% compliant with all program criteria or as noncompliant and therefore not certified under the Clean Bay Restaurant program. The program's primary success stems from brand recognition. It is a benefit to the partner agencies to work together in a larger regional and more recognized certification program so they may share resources such as promotional items and marketing materials, the advantage of Bay Foundation staff helping to promote the program at special events, and a standardized protocol; in essence, taking advantage of strength in numbers. As popularity and name recognition increases, there is a greater incentive to be certified in the program and more businesses will want to participate and take the extra steps to ensure they maintain certification. If a participant is found to not meet criteria or have a violation during the year that they are certified, they are subject to a strict rescinding policy and may have the certification revoked until the next period. The City's 2011-2012 Annual Report indicated that 93% of relevant businesses under the City's jurisdiction were currently certified under the program (City, 2012).

The City has complied with requirements to conduct inspections of industrial facilities when applicable. Industrial land use is very limited within the City's jurisdiction; in the 2011-2012 Annual Report, only one facility had active coverage under the State Industrial Activities Storm

During the 2012-2013 annual reporting year, the Hughes Market grocery closed for business. The business will be replaced with a new organic grocer.

² All four RGOs that formerly housed automotive bays no longer offer these services. Two of the automotive service facilities are primarily RGOs.



Water General Permit and was in the process of terminating coverage. This business is under new ownership and is now a hardware store. Additionally, this industrial facility was in the Malibu Creek Watershed, not in a watershed draining to ASBS 24.

The City is exploring protocols to more readily identify any new commercial and industrial facilities located within the area draining to ASBS 24 and ensure that inspections are implemented in accordance with the General Exception requirements. All current commercial facilities have been identified. There are no industrial facilities.

3.3.1.5 Construction Site Inspection Programs

In accordance with the Los Angeles County Municipal NPDES Permit, permittees are required to develop, implement, and enforce a construction program that prevents illicit construction-related discharges of pollutants into the MS4 and receiving waters; implements and maintains structural and nonstructural BMPs to reduce pollutants in storm water runoff from construction sites; reduces construction site discharges of pollutants to the MS4 to the maximum extent practicable; and prevents construction site discharges to the MS4 from causing or contributing to a violation of water quality standards.

Existing construction site inspection programs were implemented in accordance with the requirements of the 2001 NPDES permit. The Permit requires permittees to inspect all construction sites (1 acre and greater) a minimum of once during the wet season and requires implementation of BMPs such as inspection of graded areas during rain events to control erosion from slopes and channels. For all construction sites where a Storm Water Pollution Prevention Plan (SWPPP) is not adequately implemented, permittees are required to conduct a follow-up inspection within 2 weeks of the initial inspection. In addition, proof of a Waste Discharger Identification (WDID) number for filing a Notice of Intent (NOI) for coverage under the General Construction Storm Water Permit and certification that a SWPPP has been prepared is required prior to issuance of a grading permit. Permittees are also required to use a database or other effective system to track grading permits for construction sites totaling 5 acres or greater. In the case of violations, two follow-up inspections within 3 months and two enforcement letters must be issued to demonstrate a permittee's good faith effort to encourage a business to comply with the NPDES requirements.

The 2012 NPDES Permit outlines the new, more stringent requirements for construction site frequency that became effective on December 28, 2012. According to the 2012 NPDES Permit, construction sites with a minimum of 1 acre of soil disturbance must be inspected by permittees a minimum of three times (e.g., prior to land disturbance, during active construction, and at the conclusion of the project) and at least monthly during the rainy season. Additionally, sites that discharge to a water body listed on the Section 303(d) List as impaired for sediment or turbidity, or determined to be a "significant threat to water quality," will be inspected by permittees at least once every 2 weeks during the rainy season. All sites will be inspected prior to a forecasted storm event. 4 The 2012 NPDES Permit

³ A forecast storm event is defined by the NPDES permit as two or more consecutive days with a greater than 50% chance of rainfall that has been predicted by the National Oceanic and Atmospheric Administration (NOAA). This definition is in agreement with the definition of a storm event in the Construction General Permit.







requires construction sites consisting of less than 1 acre of soil disturbance to be managed through the permittees' erosion and sediment control ordinances and building permit requirements. These smaller construction sites shall be inspected on an as-needed basis. The inspection requirements of the 2012 NPDES Permit are in addition to the visual inspection programs implemented by the construction contractor's Qualified SWPPP Practitioner in accordance with the requirements of the Construction General Permit. Under the 2012 NPDES Permit, permittees are required to use an electronic system to inventory permits for all construction sites.

The General Exception requires more frequent inspections than the 2012 NPDES Permit in areas draining to ASBS 24. Construction sites, defined as sites with 1 acre or more of disturbance (SWRCB, 2010), must be inspected weekly during the rainy season. A summary of the seasonal minimum inspection frequencies required by the two NPDES permits and the General Exception are presented on Table 3-6.

Table 3-6. Minimum Inspection Frequencies for Construction Sites (1 Acre or Greater)

Inspection Program	Inspection Frequency Required in ASBS 24	Historic Inspection Frequency, NPDES Permit Order R4-2012-0175	Historic Inspection Frequency, NPDES Permit Order No. 01-182
Construction	Weekly (rainy season)	Three times (before, during, and following construction) and: Monthly (rainy season) or Once every two weeks (rainy season)*	Once/year, following rain event

^{*}For construction sites tributary to a water body on the Section 303(d) List due to sediment or turbidity.

3.3.1.6 County Construction Site Inspection Program

The LACDPW Architectural Engineering, Construction, and Building and Safety Divisions, along with applicable County departments, are responsible for County construction inspections. The LACDPW's construction program requires all construction projects to develop and implement erosion and sediment control BMP plans prior to the start of construction (i.e., Wet Weather Erosion Control Plan [WWECP] for sites less than one acre of disturbed land, Local Storm Water Pollution Prevention Plan [LSWPPP] and a WWECP for sites greater than 1 acre of disturbed land). The LSWPPP must include year-round BMPs to control pollutants that originate from the construction site due to construction activities.

⁴ A recorded storm event is defined in the NPDES permit as a ½-inch rain event. This definition is in agreement with the definition of a storm event in the Construction General Permit.

⁵ In accordance with the Construction General Permit, non-storm water visual inspections are required weekly for Risk Level 1, 2, and 3 projects. These inspections are recorded quarterly and performed daily for LUP Type 1, 2, and 3 projects. Inspections are also required before forecasted storm events and within 48 hours of a recorded storm event.







In addition to filing an LSWPPP, for projects greater than 1 acre, the applicant must file a NOI per the State General Construction Storm Water Permit and obtain a WDID number from the State Water Resources Control Board (SWRCB, 2010). Prior to grading plan approvals, the LACDPW requires the applicant to submit copies of the NOI, WDID, and SWPPP. Projects are notified of any required changes to the SWPPP and BMPs prior to the start of the rainy season. Inspections occur thereafter, and also after each significant rainfall event. Post-construction structural BMPs are inspected annually as part of the permit renewal process. In the event that enforcement actions are taken, they occur in the order listed: warnings, stop-work notices, office meetings, notices of violation, referrals to the Regional Board, and fines or non-payment of general contractor's invoices until the violation is corrected.

The LACDPW has begun implementing new protocols to identify and track active construction sites located within the area draining to outfalls that discharge to the ASBS 24 in order to ensure that inspections are implemented in accordance with the General Exception schedule requirements, where applicable.

3.3.1.7 District Construction Site Inspection Program

Aside from its own properties and facilities, the District has no planning, zoning, development, permitting, or other land use authority over new developments or redevelopment projects, or development construction sites within its service area. Under the 2012 NPDES Permit, the District is subject to the minimum control measures of a Public Agency Activities Program, which differ from the minimum control measures imposed on other permittees. Only the Public Construction Activities Management Program, a component of the Public Agency Activities Program, could potentially be applicable to District facilities within the area draining to ASBS 24. When active construction sites under the jurisdiction of District are located within the area draining to ASBS 24, internal construction site inspections would be implemented in accordance with the existing inspection criteria defined by the LACDPW, as discussed in Section 3.3.1.6.

3.3.1.8 City Construction Site Inspection Program

Grading within the City is limited to single-lot development. The area of disturbance is restricted due to development constraints implemented by the City of Malibu Local Coastal Plan and the Municipal Code. The Development Construction Inspection Program is implemented by the Environmental Sustainability Department and the Public Works Department. Applicants are notified if an NOI for coverage under the State General Construction Storm Water Permit is required, and plans are not approved until proof of a WDID has been submitted.

The City's construction inspection program for all sediment-disturbing projects begins with a pre-grading meeting with the general contractor, deputy building official, and building safety inspector (occasionally the LACDPW inspector). At the pre-grading meeting, the SWPPP is reviewed and appropriate BMPs, including sediment and erosion controls, are discussed, and the implementation schedule is developed by construction phase. During the meeting, it is stressed to all contractors that the job site will be shut down until the required measures are in place if the contractor fails to comply. The SWPPP is discussed with the general contractor at commencement of building construction activities, with a reminder of the repercussions (i.e., tiered enforcement actions, up to and including site closure) of failing to comply. Project sites







are visited regularly during the grading phase. During the construction phase, the building inspector routinely conducts on-site inspections. The implementation and maintenance of the appropriate BMPs are checked at each inspection.

Violations are addressed immediately. All issues receive an Initial Notice of Violation/Warning and corrective actions are required with strict compliance deadlines (24 hours during rainy weather and up to 72 hours during non-critical times). Sites are then re-inspected to verify compliance and a stop-work order may be issued until compliance is verified (City, 2012).

In accordance the General Construction Permit construction projects of 1 acre or greater are inspected at least twice during the rainy season The City currently inspects all construction sites monthly, and higher risk construction sites before/during rain events as of the 2013-2014 winter. The City has begun implementing new protocols to identify and track active single-lot construction sites located within the area draining to outfalls that discharge to the ASBS 24 to ensure that construction site inspections are implemented weekly during the rainy season, in accordance with the General Exception requirements (summarized on Table 3-6).

3.3.1.9 Storm Drain Outfall Inspection and Cleaning Programs

Existing storm drain inspection programs were implemented in accordance with the requirements of the 2001 NPDES Permit . Each permittee was required to implement a Public Agency Activities Program to minimize storm water pollution impacts and to identify opportunities to reduce these impacts from areas of existing development. One of the activities covered under the Public Agency Activities Program is storm drain operation and maintenance, which includes visual monitoring of open-channels and other drainage structures for trash and debris at least annually; removal of trash and debris from open channels at least once annually prior to the wet season; elimination of the discharge of contaminants during MS4 maintenance; and proper disposal of debris and trash removed during storm drain maintenance. The storm drain inspection frequency was not modified in the 2012 NPDES Permit .

In addition to the annual inspection required by the NPDES Permits, the General Exception requires an additional inspection during the rainy season. A summary of the minimum inspection frequencies required by the two NPDES Permits and the General Exception is presented on Table 3-7.

Inspection Program	Inspection Frequency Required in ASBS 24	Historic Inspection Frequency, NPDES Permit Order R4-2012-0175	Historic Inspection Frequency, NPDES Permit Order No. 01-182
MS4 outfalls	Once prior to rainy season; once during rainy season	Once/year, before the rainy season	Once/year, before the rainy season

Table 3-7. Minimum Inspection Frequencies for Storm Drain Outfalls

3.3.1.10 County MS4 Outfall Inspection Program

Systems within the area draining to ASBS 24 that are at least 18 inches in diameter are generally located in the parking lots along County beaches. Beach sand frequently piles up in the outlet of these systems. These outfalls are cleared by DBH prior to the rainy season and catch basin systems are cleaned out in late summer or early fall, prior to the rainy season and again during







the rainy season, as part of the LACDPW's Road Maintenance Division annual drainage inspection program.

The LACDPW has begun implementing new protocols to identify applicable outfalls that discharge to ASBS 24 to ensure that inspections are implemented in accordance with the General Exception schedule requirements (i.e., in addition to prior to the rainy season, second inspection to be performed during the rainy season).

3.3.1.11 City MS4 Outfall Inspection and Cleaning Program

The City's Storm Drain/Culvert Facilities Maintenance program is in place for annual and post-storm inspection and cleaning of storm drain facilities. All storm drain inlets are cleaned annually, and priority storm drains are cleaned at a minimum of twice annually. This program ensures that litter, debris, and pollutants are removed to prevent them from getting into the local waterways and impacting beneficial uses. In collaboration with LACDPW, the City will be conducting similar protocols to identify outfalls that discharge to ASBS 24. In general, citywide outlets are inspected when accessible. No applicable ASBS outlets are owned by the City. A contract service provider conducts the culvert cleaning and maintenance work on behalf of the City.

3.3.2 Inspection Program Enhancements to Comply with ASBS Special Protection Requirements

As the Parties modify their inspection programs to comply with the requirements of the current 2012 NPDES Permit, the Parties will need to include enhanced protocols for inspection programs implemented for sites within the area draining to outfalls that discharge to the ASBS 24. The inspection program requirements of the 2012 NPDES Permit and the General Exception are presented in Section 3.3.1 and the details of the required program enhancements are discussed in the following sections.

3.3.2.1 County Inspection Program Enhancements

The recommended enhancements to the LACDPW's existing inspection program are presented on Table 3-8 and include:

- During the rainy season, increase the inspection frequency to once per week for construction sites (at least 1 acre) under the LACDPW's jurisdiction that are located within the applicable area draining to ASBS 24.
- Conduct inspection and cleaning of storm drain outfalls measuring at least 18 inches in diameter or width catch basins that are located within the area draining to ASBS 24 once prior to the rainy season and once during the rainy season, at a minimum.

Table 3-8. County Inspection Program Enhancements

Program	Enhancement	Frequency
Commercial	Not applicable	-
Industrial	Not applicable	-
Construction (at least 1 acre)	Increase inspection frequency	Once/week (rainy season)
Storm Drain Outfalls	Coordinate inspections with	Once/dry season (prior to rainy season)







_		
	ASBS criteria	and once/rainy season/year
	7 CODO CINCONA	and oncertainly codecing can

3.3.2.2 District Inspection Program Enhancements

The recommendations for the DPW's inspection program are presented on Table 3-9 and include the following:

- When the District's active construction sites (at least 1 acre) are located within the applicable area draining to ASBS 24, District will implement inspections once per week during the rainy season in accordance with Special Protections and during the dry season in accordance with the requirements of the 2012 NPDES Permit.
- Conduct inspection and cleaning of storm drain outfalls measuring at least 18 inches in diameter or width catch basins which are located within the area draining to ASBS 24 once prior to the rainy season and once during the rainy season, at a minimum.

Program	Enhancement	Frequency
Commercial	Not applicable	π
Industrial	Not applicable	To the state of th
Construction (at least 1 acre)	Increase inspection frequency	Once/week (rainy season)
Storm Drain Outfalls	Coordinate inspections with ASBS criteria	Once/dry season (prior to rainy season) and once/rainy season/year

Table 3-9. District Inspection Program Enhancements

3.3.2.3 City Inspection Program Enhancements

The recommended enhancements to the City's existing inspection program are presented on Table 3-10 and include the following:

- During the wet season, increase the inspection frequency for construction sites (at least 1 acre) within the City's jurisdiction that are located within the applicable area draining to ASBS 24 to once per week.
- The outfalls associated with City maintained inlets are located on private properties and considered private. The City does not own or maintain outfalls that discharge to ASBS 24. As such, no enhancements are currently proposed for the City to inspect and clean outfalls.

	and a for only inspection in	9,
Program	Enhancement	Frequency
Commercial	Increase inspection frequency	Twice/year (rainy season)
Industrial	Currently not applicable based on existing land uses	а.
Construction (at least 1 acre)	Increase inspection frequency	Once/week (rainy season)

Table 3-10. City Inspection Program Enhancements



4.0 RECEIVING WATER ASSESSMENT

A determination of whether there is currently an exceedance of the natural water quality of the ASBS is the first step in the process of assessing the potential pollutant load reductions targets required to enhance the water quality of the ASBS. Wet weather receiving water quality monitoring data results were evaluated in comparison to data for reference monitoring sites, in accordance with the flowchart provided as Attachment 1 to the General Exception, to determine if an exceedance of the natural water quality currently exists.

4.1 Determination of Compliance with Natural Water Quality

In 2008, a study was conducted as part of Bight 2008 to assess water quality in southern California ASBS (Schiff et al., 2011). The study was designed to evaluate the range of natural water quality near reference drainage locations and to compare water quality near ASBS discharges to these natural water quality conditions. Additional reference monitoring was performed under the Regional Monitoring Program. During the development of this draft Compliance Plan, compliance with natural water quality was determined by comparing receiving water data from wet weather monitoring recently conducted for ASBS 24 to the 85th percentile threshold of reference sample concentrations measured during Bight 2008 and Bight 2013.

Concentrations of pollutants in post-storm receiving water were compared to those in pre-storm receiving water and to the 85th percentile threshold of reference sample concentrations. When post-storm receiving water concentrations are greater than the 85th percentile threshold and are greater than pre-storm concentrations for two or more storm events, results from the next storm are analyzed. If post-storm receiving water concentrations are again greater than the 85th percentile threshold and pre-storm concentrations, the constituent(s) are classified as exceedances of natural water quality. Concentrations of TSS, ammonia, nitrate, total orthophosphate, and total metals were compared to the 85th percentile thresholds.

Wet weather monitoring was performed by LACDPW at two receiving water locations: 1) S01, located off Zuma Beach directly out from ASBS-016, a 60-inch storm drain; and 2) S02, located off Escondido Beach, directly out from ASBS-028, a 36-inch storm drain. Monitoring was conducted during storm events occurring on February 19 and March 8, 2013, and February 28, 2014. Wet weather flows from ASBS-016 only reached the ocean receiving water at S01 during the February 28, 2014, monitored event. The City performed monitoring at receiving water Site 24-BB-03R. For safety reasons, this site was only sampled during the February 28, 2014, event. Therefore, the assessment of compliance with natural water quality was primarily performed for receiving water station S02, which had samples collected during three wet weather events. Receiving water station S02 is associated with ASBS-028, which is a 36-inch outfall that drains a mixture of developed and vacant land. There are additional identified point source clustered west and east of this site with three (ASBS-025, ASBS-026, and ASBS-027) located to the west (within 0.25 miles) and two (ASBS-029 and ASBS-030) located to the east (within 0.1 miles). Therefore, receiving water station S02 is considered to be representative of the typical to worst case scenario of the potential impact that storm water runoff may have on the water quality within the ASBS. Figure 4-1 shows the locations of the receiving water stations monitored in support of the preparation of this Plan.







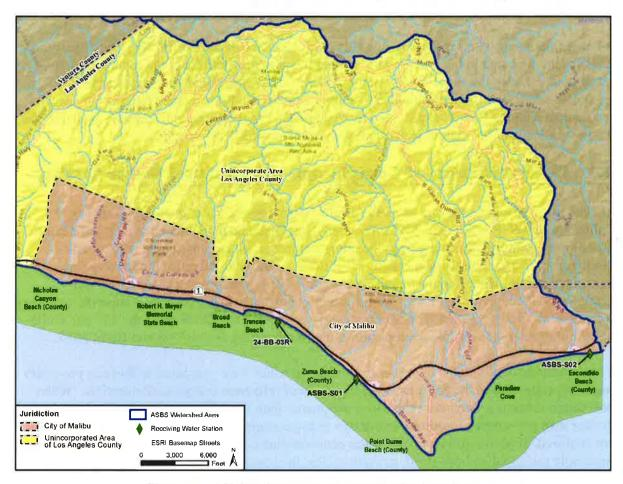


Figure 4-1. ASBS 24 Receiving Water Monitoring Locations

4.1.1 February 19, 2013, Storm Event Receiving Water Monitoring

The February 2013 storm event resulted in approximately 0.12 inches of rainfall based on rain gauge data obtained from County Fire Station 70 located at 3970 Carbon Canyon Road in Malibu, CA. Receiving water results were compared to the available list of constituents of reference site 85th percentile values. Post-storm concentrations of nitrate as nitrogen (N), selenium, total PAHs, and total pyrethroids were greater than the 85th percentile threshold (see Table 4-1). However, the nitrate as N post-storm concentration was less than the pre-storm concentration; therefore, the nitrate as N concentration is considered to be similar to background concentrations and is not classified as an exceedance. Since the selenium, total PAHs, and total pyrethroids concentrations were greater than the 85th percentile threshold and were greater than pre-storm concentrations, results from the proceeding storm event were analyzed to determine whether the natural water quality has been exceeded.

For constituents that are summed to get total values for comparison to 85th percentile total values (e.g., all OP pesticides, total PAHs, total pyrethroids), half of the method detection limits (MDL) were used for non-detect values. In the case of total pyrethroids for example, the reference sampling resulted in all non-detect values, and therefore the summation of the MDLs for the 10







selected pyrethroids is $6.75 \,\mu g/L$. Following this process to determine total pyrethroids for the ASBS 24 receiving water stations results in an exceedance of 85^{th} percentile threshold value anytime a pyrethroid included in the assessment has a measurable result (i.e., 85^{th} percentile threshold in reality is zero). In actuality, the individual pyrethroid values may be less than half the MDL values (undetermined currently based on laboratory limitations) resulting in the possibility that the total pyrethroid value is less than the 85^{th} percentile threshold. The same is true for both all OP pesticides and total PAHs assessments.







Table 4-1. February 2013 Receiving Water Results

					S02-
and the last transcript h	nda wali	85th Percentile of	S01-PRE	S02-PRE	POST
Parameter	Units	Reference Data		2/18/2013	2/19/2013
General Chemistry					
Ammonia as N	mg/L	0.015	0.09	0.04J	<0.02
Nitrate as N	mg/L	0.374	0.51	0.38	0.25
Oil & Grease	mg/L	0.5	14.1	<1	<1
Total Orthophosphate as P	mg/L	0.114	0.02	0.02	0.03
Total Suspended Solids	mg/L	55.4	5.2	7.9	40.5
Total Metals					
Arsenic (As)	μg/L	8	1.718	1.471	1.393
Cadmium (Cd)	μg/L	0.16	0.0229	0.0601	0.058
Chromium (Cr)	µg/L	2.6	0.3192	0.5437	0.6366
Copper (Cu)	µg/L	1.9	0.149	0.321	0.454
Lead (Pb)	μg/L	0.72	0.0513	0.102	0.1867
Mercury (Hg)	μg/L	0.0006	<0.0012	<0.0012	<0.0012
Nickel (Ni)	μg/L	2.2	0.2724	0.509	0.7661
Selenium (Se)	μg/L	0.017	0.007J	0.015	0.031
Silver (Ag)	μg/L	0.08	0.03	0.01J	<0.01
Zinc (Zn)	μg/L	19	1.0376	1.2033	12.2809
Organophosphorus Pesticid	es				
*All OP Pesticides	ng/L	6	6	6	6
Polynuclear Aromatic Hydro	carbons				
*Total PAHs	ng/L	12.5	12.5	12.5	41.1
Pyrethroids					-11
Bifenthrin	ng/L		<0.5	<0.5	<0.5
Deltamethrin/Tralomethrin	ng/L		<0.5	<0.5	<0.5
Esfenvalerate	ng/L		1.1J	<0.5	0.8J
All Other Pyrethroids	ng/L		ND	ND	ND
*Total Pyrethroids	ng/L	6.75	8.6	6.75	7.3

< - result less than the MDL.

ND - results less than the MDLs (multiple MDL values)

J - Analyte was detected at a concentration below the reporting limit and above the method detection limit. Reported value is estimated.

Red outline – Post-storm receiving water concentration is greater than 85th percentile of Reference Data AND greater than pre-storm concentration.

^{*}Totals calculated using result values when if detected and half the MDL when results were <MDL.







4.1.2 March 8, 2013, Storm Event Receiving Water Monitoring

The March 2013 storm event resulted in approximately 0.74 inches of rainfall based on rain gauge data obtained from County Fire Station 70. The selenium and total PAHs concentrations in the receiving water were again greater than both the 85th percentile threshold and pre-storm concentrations (see Table 4-2). As a result, the concentrations of both constituents are considered to be exceedances of natural water quality and may be contributing to alterations in natural ocean water quality within ASBS 24. In addition, concentrations of nitrate as N, copper, lead, mercury, zinc, and total PAHs were greater than both the 85th percentile threshold and pre-storm concentrations. Results from the subsequent monitored wet weather event (February 2014) were used to evaluate whether the listed constituents in storm water runoff were considered to be contributing to an exceedance of natural water quality.

The receiving water Site S02 results for the first monitored event (February 2013 event) included a concentration total pyrethroid that was greater than both the 85th percentile threshold and prestorm concentrations (see Table 4-1). The February 2014 receiving water Site S02 concentration for total pyrethroid was not greater than both the 85th percentile threshold and pre-storm concentrations (see Table 4-2).







Table 4-2. March 2013 Receiving Water Results

The state of the late of the		85th Percentile of	204 DDE	200 005	S02-
		Reference Data	S01-PRE		POST
Parameter General Chemistry	Units		3/6/2013	3/6/2013	3/8/2013
	1	0.015	0.041	0.001	.0.00
Ammonia as N	mg/L	0.015	0.04J	0.03J	<0.02
Nitrate as N	mg/L	0.374	0.48	0.49	0.54
Oil & Grease	mg/L	0.5	<1	<1	<1
Total Orthophosphate as P	mg/L	0.114	0.03	0.03	0.06
Total Suspended Solids	mg/L	55.4	3.8	14.9	33.3
Total Metals					
Arsenic (As)	μg/L	1.72	1.558	1.563	1.577
Cadmium (Cd)	μg/L	0.16	0.0281	0.0587	0.1396
Chromium (Cr)	µg/L	2.6	0.2422	0.6549	2.5224
Copper (Cu)	µg/L	1.9	0.157	0.378	2.924
Lead (Pb)	μg/L	0.72	0.0288	0.1558	1.0434
Mercury (Hg)	μg/L	0.0006	<0.0012	<0.0012	0.0046J
Nickel (Ni)	μg/L	2.2	0.2849	0.625	1.8595
Selenium (Se)	μg/L	0.017	0.008J	0.017	0.052
Silver (Ag)	μg/L	0.08	<0.01	0.01J	<0.01
Zinc (Zn)	μg/L	19	2.6986	37.8762	54.1039
Organophosphorus Pestici	des				
*All OP Pesticides	ng/L	6	6	6	6
Polynuclear Aromatic Hydro	ocarbons				
*Total PAHs	ng/L	12.5	12.5	12.5	25.5
Pyrethroids					
Bifenthrin	ng/L		<0.5	<0.5	8.4
Deltamethrin/Tralomethrin	ng/L		10.6	26.6	<0.5
Esfenvalerate	ng/L		<0.5	<0.5	<0.5
All Other Pyrethroids	ng/L		ND	ND	ND
*Total Pyrethroids	ng/L	6.75	19.85	35.85	17.65

< - result less than the MDL.

ND - results less than the MDLs (multiple MDL values)

J - Analyte was detected at a concentration below the reporting limit and above the method detection limit. Reported value is estimated.

Red outline - Post-storm receiving water concentration is greater than 85th percentile of Reference Data AND greater than pre-storm concentration.

Orange fill – Analyte concentration has exceeded 85th percentile of Reference Data during 1st and 2nd monitoring event.

^{*}Totals calculated using result values if above the MDL and half the MDL when results were less than the MDL.







4.1.3 February 28, 2014, Storm Event Receiving Water Monitoring

The February 2014 storm event resulted in a total event rainfall of approximately 2.26 inches of rainfall based on rain gauge data obtained from County Fire Station 70. Pre- and post-storm samples were collected at Sites S01, S02, and 24-BB-03R.

The concentrations of total orthophosphate as P, TSS, mercury, selenium, silver, total PAHs, and total pyrethroids in receiving water at Site S02 were greater than both the 85th percentile threshold and pre-storm concentrations (see Table 4-3). Based on the results from the first and second monitored events in accordance with the General Exception, selenium and total PAHs are considered to be exceedances of natural water quality. The selenium and total PAHs results at Site S02 from the February 2014 event are consistent with those previous data. The mercury result being higher than both the 85th percentile threshold and pre-storm concentration for the second consecutive monitored event is considered to be exceedance of the natural water quality and may be contributing to alterations in natural ocean water quality within ASBS 24. Of the three storms monitored, the February 2014 events results for Site S02 are the only one where orthophosphate as P, TSS, or silver were above both the 85th percentile threshold and pre-storm concentrations. Therefore, the receiving water Site S02 measured concentrations of total orthophosphate as P, TSS, and silver being above both the 85th percentile threshold and pre-storm concentrations during one event are not considered to be exceedances of natural water quality.

The receiving water Site S02 results for the second monitored event (March 2013 event) included concentrations of nitrate as N, copper, lead and zinc that were greater than both the 85th percentile threshold and pre-storm concentrations (see Table 4-2). The February 2014 receiving water Site S02 concentrations for nitrate as N, copper, lead, and zinc were not greater than both the 85th percentile threshold and pre-storm concentrations (see Table 4-3), and therefore these constituents are not considered to be exceedances of the natural water quality.

Mercury, silver, zinc, and total PAHs concentrations in receiving water were greater than both the 85th percentile threshold and pre-storm concentrations for Site S01 (see Table 4-3). This monitored event was the only one of three in which flow from ASBS-016 reached the receiving water at Site S01, and thus, was the only time receiving water chemistry data were obtained at S01 as part of the General Exception monitoring. Based on first and second event results for Site S02, total PAHs is considered to be an exceedances of natural water quality. Based on second and third event results for Site S02, mercury is considered to be an exceedance of natural water quality. The receiving water Site S01 measured concentrations of silver and zinc being above both the 85th percentile threshold and pre-storm concentrations during one event is not considered to be an exceedance of natural water quality.

Pre-storm and post-storm samples were collected and analyzed at Site 24-BB-03R. For safety reasons, this site was not sampled previous to this event. The selenium concentration in the receiving water was greater than both the 85th percentile threshold and pre-storm concentrations for Site 24-BB-03R (see Table 4-3). The concentration of selenium being above the 85th percentile threshold and pre-storm concentrations is not considered an exceedance of natural water quality at Site 24-BB-03R. The selenium result at Site 24-BB-03R above the 85th percentile threshold and pre-storm concentrations are consist with the results for Site S02 where







selenium is considered to be an exceedance of natural water quality based on the first and second event results.

Table 4-3. February 2014 Receiving Water Results

				S01-		S02-	24 BB 02D	24-BB-03R-
		85th Percentile of	S01-PRE	POST	S02-PRE	POST	PRE	POST
Parameter	Units	Reference Data		2/28/2014	2/25/2014	2/28/2014	2/25/2014	2/28/2014
General Chemistry								
Ammonia as N	mg/L	0.015	<0.02	<0.02	<0.02	<0.02	ND	ND
Nitrate as N	mg/L	0.374	0.03J	0.02J	0.02J	<0.01	0.04	ND
Oil & Grease	mg/L	0.5	<1	<1	<1	<1	ND	ND
Total Orthophosphate as P	mg/L	0.114	0.02	0.02	0.02	0,18	0.02	0.02
Total Suspended Solids	mg/L	55.4	19.5	25.2	87.7	150	10.8	7.1
Total Metals		`					3 7	
Arsenic (As)	µg/L	1.72	1.472	1,283	6.604	4.122	1.388	1.322
Cadmium (Cd)	μg/L	0.16	0.0249	0.0228	0.5099	0.2623	0.0152	0.022
Chromium (Cr)	µg/L	2,6	1.1131	0.3893	26.0119	4.9578	1.4705	0.6962
Copper (Cu)	μg/L	1.9	0.676	0.221	6.001	2.289	0.167	0,646
Lead (Pb)	μg/L	0.72	0.2367	0.0584	7.265	1.5477	ND	0.2159
Mercury (Hg)	μg/L	0.0006	<0.0012J	0.014	<0.0012	0.0261	ND	ND
Nickel (Ni)	μg/L	2,2	0.8679	0.3565	21.5664	4,2441	0.2951	0.4901
Selenium (Se)	μg/L	0,017	0.016	0.011J	0.083	0.155	0.012	0.026
Silver (Ag)	µg/L	0.08	0.09	0.18	0.03	0.14	0.14	0.12
Zinc (Zn)	μg/L	19	5.3515	21.0509	41.7076	12.0229	2.9144	17.3532
Organophosphorus Pesticio	les							
*All OP Pesticides	ng/L	6	6	6	6	6	6	6
Polynuclear Aromatic Hydr	ocarbons							
*Total PAHs	ng/L	12.5	17.4	18.5	29.6	84.1	19.2	18.8
Pyrethroids								
Bifenthrin	ng/L		<0.5	<0.5	<0.5	2.5	<0.5	<0.5
Deltamethrin/Tralomethrin	ng/L		<0.5	<0.5	<0.5	<0.5	<0.5	<0.5
Esfenvalerate	ng/L	3	<0.5	<0.5	<0.5	<0.5	<0.5	<0.5
All Other Pyrethroids	ng/L		ND	ND	ND	ND	ND	ND
*Total Pyrethroids	ng/L	6.75	6.75	6.75	6.75	9	6.75	6.75

< - result less than the MDL.

ND - results less than the MDLs (multiple MDL values)

4.1.4 Receiving Water Monitoring Conclusions

In post-storm samples collected in the receiving water (Site S02), selenium and total PAHs concentrations were above the 85th percentile reference threshold and had post-storm concentrations that exceeded those of the pre-storm samples collected during three consecutive monitored storm events (February and March 2013 and February 2014)Mercury results at Site S02 were above 85th percentile reference threshold and pre-storm concentrations for two consecutive events (March 2013 and February 2014). Based on the guidance found in

J - Analyte was detected at a concentration below the reporting limit and above the method detection limit. Reported value is estimated.

Red outline – Post-storm receiving water concentration is greater than 85th percentile of Reference Data AND greater than pre-storm concentration.

Orange fill – Analyte concentration has exceeded 85th percentile of Reference Data during 1st and 2nd monitoring event.

^{*}Totals calculated using result values if above the MDL and half the MDL when results were less than the MDL.





Attachment 1 of the General Exception, this indicates an exceedance of natural water of the ASBS for these constituents.

Receiving water samples (Site S02) collected during the second monitored event had concentrations of nitrate as N, copper, lead, and zinc above the 85th percentile reference thresholds and were above the pre-storm concentrations. Based on Attachment 1 of the General Exception, if these constituents are above the 85th percentile reference thresholds in post-storm receiving water samples collected during the next monitoring event, then there would be an exceedance in the natural water quality of the ASBS for these additional constituents. February 2014 receiving water (Site S02) concentrations for nitrate as N, copper, lead, and nickel were not greater than both the 85th percentile threshold and pre-storm concentrations, and these constituents are not considered an exceedance of natural water quality.

Of the three storms monitored, the only event in which flow from ASBS-016 reached the receiving water at Site S01 was during the February 28, 2014, storm (third monitored event), and thus, was the only time receiving water chemistry data were obtained at S01 as part of the General Exception monitoring. Mercury, silver, zinc and total PAHs concentrations in receiving water were greater than both the 85th percentile threshold and pre-storm concentrations for Site S01. Based on the Site S02 results from the first and second events total PAHs is considered to be exceedance of natural water quality. Based on the Site S02 results from the second and third events mercury is considered to be exceedance of natural water quality. The receiving water Site S01 measured concentrations of silver and zinc being above both the 85th percentile thresholds and pre-storm concentrations during one event is not considered to be exceedances of natural water quality.

Pre-storm and post-storm samples were collected and analyzed at Site 24-BB-03R. For safety reasons, this site was not sampled previous to this event. The selenium concentration in receiving water was greater than both the 85th percentile threshold and pre-storm concentration for Site 24-BB-03R (see Table 4-3). The concentration of selenium being above the 85th percentile threshold and pre-storm concentrations is not considered an exceedance of natural water quality at Site 24-BB-03R. The selenium results at Site 24-BB-03R above the 85th percentile threshold and pre-storm concentrations are consistent with the results for Site S02 where selenium is considered to be an exceedance of natural water quality based on the first and second event results

Bight 2008 Data for ASBS 24

A review of Bight 2008 ASBS 24 data was conducted, and a summary of the review is provided for reference and for comparison to the determination made in this Compliance Plan. Bight 2008 constituent concentrations values were obtained from a series of graphs provided as an appendix to the Bight 2008 report and are approximate (tabular data not currently available). The Bight 2008 effort included collecting and analyzing both reference and discharge receiving water samples. The Bight 2008 report showed the comparison between the reference 85th percentile threshold values and discharge samples (Schiff et al., 2011).







4.2.1 Metals

For total chromium, the Bight 2008 85th percentile threshold of reference conditions was 1.6 μ g/L (revised by Bight 2013 data to 2.6 μ g/L). Of the five ASBS 24 post-storm samples assessed for total chromium during Bight 2008, four had concentrations below the threshold (ranging from approximately 0.5 to 1.0 μ g/L) and one was above the threshold (approximately 3.4 μ g/L)(Schiff et al., 2011).

For total copper, the Bight 2008 85th percentile threshold was 2.2 μ g/L (revised by Bight 2013 data to 1.9 μ g/L). Of the three ASBS 24 post-storm samples assessed for total copper during Bight 2008, two had concentrations below the threshold (approximately 0.4 and 0.5 μ g/L) and one was slightly above the threshold (approximately 2.3 μ g/L)(Schiff et al., 2011).

For total nickel, the Bight 2008 85^{th} percentile threshold was 1.5 μ g/L (revised by Bight 2013 data to 2.2 μ g/L). For the three ASBS 24 post-storm samples assessed during Bight 2008, two had concentrations below the threshold (approximately 0.5 and 0.7 μ g/L) and one was above the threshold (approximately 4.2 μ g/L)(Schiff et al., 2011).

For total zinc, the Bight 2008 85th percentile threshold was 8.6 μ g/L (revised by Bight 2013 data to 19 μ g/L). Of the five ASBS 24 post-storm samples assessed for total zinc during Bight 2008, three had concentrations below the threshold (ranging from 0 to approximately 2.1 μ g/L) and two were above the threshold (approximately 10.5 and 11.0 μ g/L)(Schiff et al., 2011).

Samples collected as part of the Bight 2008 efforts were not analyzed for mercury or selenium, and thus no Bight 85th percentile thresholds were established for these constituents.

4.2.2 Total Suspended Solids

For TSS, the Bight 2008 85th percentile threshold was 16.5 mg/L(revised by Bight 2013 data to 55.4 μ g/). Of the five ASBS 24 post-storm samples assessed for TSS during the Bight 2008, two had concentrations below the threshold (approximately 8.0 and 10.0 μ g/L) and three were above the threshold (ranging from approximately 50 to 130 μ g/L)(Schiff et al., 2011).

4.2.3 Total PAHs

For total PAHs, the Bight 2008 85th percentile threshold was 19.6 ng/L (revised by Bight 2013 data to 12.5 ng/L). Of the four ASBS 24 post-storm samples assessed for total PAHs during the Bight 2008, all four samples had concentrations below the threshold (approximately 0, 5, 8, and 11 ng/L)(Schiff et al., 2011).

4.2.4 Organophosphorus Pesticides and Pyrethroids

Samples collected as part of the Bight 2008 efforts were not analyzed for organophosphorus pesticides or pyrethroids, and thus no Bight 85th percentile thresholds were established for these constituents.



5.0 OUTFALL ASSESSMENT OF POLLUTANT LOAD REDUCTION TARGETS

An assessment of the potential pollutant load reductions targets was performed to determine the magnitude of controls required to be implemented in order to enhance the water quality of the ASBS. The first step in the assessment process was to evaluate wet weather receiving water quality monitoring data in comparison to data for reference monitoring sites, in accordance with the flowchart provided as Attachment 1 to the General Exception, to determine if an exceedance of the natural water quality currently exists (see Section 4.0). This evaluation determined that an exceedance of natural water exists for three constituents at receiving water Site S02 and discussed in more detail in Section 4.0. Water quality results from outfall monitoring were evaluated for the applicable constituent to identify discharge locations that have a potential to be contributing to the exceedance of natural water quality. More specifically, the assessment evaluated where BMPs may be required to achieve outfall design storm discharge concentrations, on average, by either: 1) end-of-pipe concentrations below the Table B Instantaneous Maximum Water Quality Objectives (WQOs) in Chapter II of the Ocean Plan, or 2) achieving a 90% reduction in pollutant loading during storm events for the responsible applicant's total discharge. The Ocean Plan was updated subsequent to the General Exception adoption. The updated Ocean Plan now refers to Table B as Table 1 (formerly Table B), and this Plan utilized the updated table title.

5.1 Outfall Wet Weather Monitoring Results

The General Exception states that the ASBS Compliance Plan shall describe how the necessary pollutant reductions in storm water runoff will be achieved through prioritization of outfalls and implementation of BMPs to reduce end-of-pipe pollutant concentrations during a design storm to below either the Table 1 Instantaneous Maximum WQOs in Chapter II of the Ocean Plan or a 90% reduction in pollutant loading during storm events for the applicant's total discharge. For the constituents that are currently in exceedance of the natural water quality of the ASBS (mercury, selenium, and total PAHs), this draft ASBS Compliance Plan evaluates outfall discharges in comparison to the Table 1 Instantaneous Maximum WQOs as the pollutant load targets in order to be in compliance with the General Exception.

Chemistry results obtained from outfalls to ASBS 24 during the February 2013, March 2013, and February 2014 storm events are presented on Table 5-1 through Table 5-3, respectively. Site ASBS-008 was not added to the monitoring list until after the February 19, 2013, storm event, so no data were collected during the first monitoring event. Site ASBS-008 was inadvertently not monitored during the third storm event. Sites ASBS-013, ASBS-016, and ASBS-031 did not flow during the February 19, 2013, storm event, and Sites ASBS-013 and ASBS-031 did not flow during the March 8, 2013, storm event. Site ASBS-031 did not flow during the February 2014 storm event. Outfalls that were less than 36 inches in diameter were evaluated for oil and grease and TSS only, while outfalls that were 36 inches or greater in diameter were evaluated for ammonia, nitrate, oil and grease, TSS, total orthophosphate, total metals, PAHs, organophosphorus pesticides, and pyrethroids. Table 5-1 through Table 5-3







Table 5-3 include both PAHs (based on 13 constituents listed in the Ocean Plan) and total PAHs (based on the 25 constituents analyzed by the laboratory based on guidance from the Bight 2013 Committee). These tables also list the more commonly detected individual pyrethroids as well as the total pyrethroids.



Table 5-1. February 2013 Outfall Chemistry Results

Parameter Units Instant Max Ammonia as N mg/L Mg/L Mg/L Mg/L Mg/L Mg/L Mg/L Mg/L M	CA Ocean Plan Instantaneous Maximum 6	100	200	003	004	900 008	1	070				THE PERSON IN				360		_	_		
mg/L mg/L mg/L mg/L mg/L									3 016	949	021	220	023	024	025	790	027	028 0	029	030	031
a 8		9/2013 2	/19/2013 2	2/19/2013 2/	2/19/2013 2/19/2	2013 2/19/2	013 2/19/2	013 2/19/2	013 2/19/20	нз 2/19/201	3 2/19/2013	2/19/2013	2/19/2013	2/19/2013	2/19/2013	2/19/2013	2/19/2013 2/1	9/2013 2/19	/2013 2/19	W2013 2/1	9/2013
O so																					
C sc alledon				1.47	-	12	_				0.78	1.	0.68					0.64	_		
O sc aterbasio				10,15	9	_		1			4.48	8.24	12,45					7.02			-
		1.3	1.4	1.6	*	1.6	**	2	_	۲		1.9	23	90	3.7	7	3.1	L	41	30.9	No
				0.53	3	e samplen		П	nadillas and	D	0.22	0.35	0.63				H		-	Г	sampled
otal Suspended Solids mg/L	4	270.7	53.8	584	284 18	5.5	1.8	Γ		75.5	22.5	38.7	63.2	453	90.5	870	218	16.3	133 6	61.3	
otal Metals																			l		
Arsenic (As) µg/L	80			2.129	1	1 664					1.15	0.949	2.231				_	1,876			
7/6/1	10			0.3074	0	482					0.0953	0.1168	0.201					269			
	20			10,1209	7.5	002					1.393	3.1286	3.2046				_	8548		Γ	
Copper (Cu) µg/L	30			63.557	30	469					11,434	84.928	266,162				-	3.136			
	20			13,9921	5.6	D34 Not		Not	Not		1.317	4.3272	4,8762				2	9200			Not
	0.4			0.1611	0.0	505 sampled	pa,	sampled	oled sampled	pa pa	<0.0012	<0.0012	<0.0012				V	0.0012		, s	sampled
Nickel (Ni)	50			11,5741	10.	1739					2,7542	3.1307	7.007				43	2478		Γ	
	150			0.794	0	102					0.138	0.151	0.355					1,435			
Silver (Ag) µg/L	7			<0.01	7	01					<0.01	<0.01	c0.01					10.01			
T/O/L	200			141.3834	128	8537		Г			60.3801	135.3146	269 0515				36	38.9739		Γ	
Organophosphorus Pesticides																					
All OP Pesticides ng/L				Q	_	ND NS.		N.S.	N.S.		Q	Q	2868.9					QN			SN
Polynuclear Aromatic Hydrocarbons																					
Fluoranthene				59.2		L			L		26.9	6:02	101.2				_	41			
PAHs ³ ng/L				102	8	208.4 Not		No	Not		42	103.7	255.6					1		Γ	Į.
otal PAHS* ng/l.				161.2	34	1.4 Sampled		Sampled	_	8	689	174.6	380.2					6.1) 	Sampled
Pyrethroids			2			e e		8													
Bifenthrin ng/L				700.8	Ÿ	1.5					<0.5	320.9	1184.5				60	<0.5	_		
Deltamethrin/Tralomethrin ng/L				<0.5	v	<0.5		1	2		<0.5	<0.5	<0.5				28	<0.5			rol 4
Esfenvalerate ng/L				152.4	V			NO.	ď		<0.5	<0.5	<0.5				18	c0.5		ĺ	JON !
All Other Pyrethroids ng/L				29.3	_	naidilles Of	nan	Salli	-	3	Q	QN	344.4					NO.	_	<u>ه</u>	paldules
*Total Pyethroids ng/L	NO.			882.5	_	٩					2	320.9	1528.9					QN	-		

- results less than the method detection limit (MDL).
 ND - results less than the MDLS, fmultiple results)
 Green fill Le concentration is greater than California Ocean Plan Imax criteria
 Note 1 - Site associated with Receiving Water Station S01
 Note 2 - Site associated with Receiving Water Station S02
 Note 3 - PAHs based on constituents listed in Ocean Plan
 Note 4 - Total PAHs based on constituents listed in Bight 2013 Work Plan



Table 5-2. March 2013 Outfall Chemistry Results

Parameter Para		111	The state of the s																					
Parameter Para		E	CA Ocean Plan	100	200	003	0004	500	800	011	013	0161	910	021	022	023	024	025	970	027	0282	029	030	031
No. Color Color	Рагатетег		Instantaneous Maximum	3/8/2013	3/8/2013	_			_			V8/2013 3	_				_		3/7/2013	3/7/2013	_	3/7/2013	3/7/2013	3/7/2013
Name March March	General Chemistry																							
Mail	Ammonia as N	I mg/L	9			2.1		4.75				8 4		0.57	1.32	99.0					7.8			
Participation Participatio	Nitrale as N	ma/L				3.78		3.51			-	10.2		3.24	4 84	5.15					5.29			
Participation Participatio	Oil & Grease	1√gш		221.1	٧	1.1	83.4	1	1	Τ	No.	1>	7	۲	V	13	1.2	1.5	4.8	17	8.7	V	1.2	No
Signification Mg	Total Orthophosphale as P	mo/l				0.5		0.34		Γ	- sampled	0.79		0.51	0.16	0.51					0.75			Sampled
1. 1. 1. 1. 1. 1. 1. 1.	Total Suspended Solids	mg/L		531	52.7	315.7	17.5	37.1	115.4	<0.5	L	782	58.1	2	10.7	33	63.6	843	999	17.9	616	797	32.4	
\$\beta\$ \$\beta\$ <t< td=""><td>Total Metals</td><td>Co-common to</td><td></td><td></td><td></td><td></td><td></td><td></td><td></td><td></td><td></td><td></td><td></td><td></td><td></td><td></td><td></td><td></td><td></td><td></td><td></td><td></td><td></td><td></td></t<>	Total Metals	Co-common to																						
CCJ LPAT 10 0 6881 0 00048 1,125.7 0 5886 0 0001 0,0767 0 1,0522 0 1,0522 0 0001 0,0767 0 1,0524 0 1,0524 0 1,0524 0 1,0524 0 1,0524 0 1,0524 0 0 1,0524 0 0 1,0524 0	Arsenic (As)	no/L	80			2.505		1.43				3.738		\vdash	⊢	2.158					7.287			
(Cf) UpU 20 257875 25783 Apple 10 mm 20 41556 12702 1	Sadmium (Cd)	Ua/L	10			0,6881		0.0848				1.2527		1	-	0.0767					10.9524			
10 10 10 10 10 10 10 10	Chromium (Cr.)	J/on	20			23 8781		2.5783			<u> </u>	39 2081		1	⊢	1.8344					32 3596			
401 10 1402 39416 1 0582 3 6519 No. 10 1402 3 39416 1 0582 3 6519 No. 462286 1 0040	Copper (Cu)	na/L	30			41,556		27,149				33.872		т	35.044	116.98					198,495			
gg) Lg/L 04 0 Lg/28 0 Lg/28 Sample 0 Cg/28 0 Cg/38 0 Cg/39 0 Cg/39 <td>ead (Pb)</td> <td>J/on</td> <td>20</td> <td></td> <td></td> <td>19.8277</td> <td></td> <td>1.7097</td> <td></td> <td></td> <td></td> <td>10 1402</td> <td></td> <td>-</td> <td>-</td> <td>3.6519</td> <td></td> <td></td> <td></td> <td></td> <td>46 2982</td> <td></td> <td></td> <td>No</td>	ead (Pb)	J/on	20			19.8277		1.7097				10 1402		-	-	3.6519					46 2982			No
Sej 4,5223 4,5223 4,5223 4,5223 4,7227 10,479 2,0729 3,4917 7 7,0151 7 7,0151 7 7,0151 7 7,0151 7 7,0151 7 7,0151 7 7,0151 7 7,0151 7 7,0151 7 7,0151 7 7,0151 7 7,0151 7 7,0151 7 7,0151 7	Aercury (Hg)	J/Sri	0.4			0.0238		0.0158				0.0236		⊢	-	<0.0012					0.0596			Sampled
Se) 4.9.1. 150 0.0383 0.116 0.076 0.076.1 0.517 0.016 0.076.1 0.057.1 0.016 0.026	lickel (NI)	1/0/	50			22,3039		4.5323			1	17.8272		Н	Н	3.4917					77 0818			
ug/L staticles 7 0.06 0.06 0.06 0.06 0.04 0.06 0.06 0.04 0.06 0.06 0.04 0.06 0.06 0.04 0.06 0.04 0.06 0.06 0.04 0.06 0.06 0.04 0.06 0.06 0.04 0.06 0.04 0.06 0.06 0.04 0.06 0.06 0.04 0.06 0.06 0.04 0.06 0.06 0.06 0.04 0.06 0.06 0.06 0.04 0.06	elenium (Se)	HO/L	150			0.363		0,115				0.176		H	H	0.151					1 004			
opplicites pg/L 200 142.7101 104.6536 NS	ilver (Ag)	1,0/1	7			<0.01		90.0				<0.01		H	90.0	0.04					0.08			
Poblicacides ND ND ND ND A126.6 ND ND A126.6 ND ND ND ND A126.6 ND ND A126.6 ND ND A126.6 ND ND A126.6	Inc (Zn)		200			142.7101		104.6536			1	25 2092	-	-	1	157 6642					800 687			
Clear Aconatic Hydrocarbors ng/L ND ND ND A128.6 ND A128.6 Clear Aconatic Hydrocarbors Order Aconatic Hydrocarbors Not ND ND A128.6 ND A128.6 ND A128.6 ND A178.7	Inganophosphorus Pesticides	150												1	1									
Idea Montal Hydrocarbons three 199.3 29.4 Not 70 51.8 9.8 83.8 47.6 7.6 AHS ⁴ ng/L 665.2 53 101.4 340.2 231.3 473.9 1754.2 776.2 AHS ⁴ ng/L 1036.2 101.4 340.2 205.2 31.3 473.9 1754.2 Includes ng/L 214 40.5 40.5 74.6 74.5 20.3 AHS ⁴ ng/L 20.5 74.6 74.5 74.5 20.5 74.6 74.5 AHS 30.1 ND ND ND ND 20.5 ND AHS ng/L 20.5 20.5 20.5 20.5 20.5 ND And ND ND ND ND ND ND ND Applications ng/L 214 38.1 ND 20.5 ND ND ND Applications ng/L <th< td=""><td>All OP Pesticides</td><td>ng/L</td><td></td><td></td><td></td><td>Q</td><td></td><td>QN</td><td></td><td></td><td>SS</td><td>QV.</td><td></td><td>QV</td><td>H</td><td>4128.6</td><td></td><td></td><td></td><td>-</td><td>GN</td><td></td><td></td><td>2</td></th<>	All OP Pesticides	ng/L				Q		QN			SS	QV.		QV	H	4128.6				-	GN			2
there pg/L 198.3 29.4 Not Repetition 70 51.8 9.8 63.3 476 476 473.9 473.9 476 477 <td>Polynuclear Aromatic Hydroca</td> <td>arbons</td> <td></td>	Polynuclear Aromatic Hydroca	arbons																						
No.L. A.H.** No.L. C66.2 63.3 No.L. A.M.* 13.3 13.6	Fluoranthene	ng/L				199.3			-			20		51.8	9.6	83.8					476			
rig/L mg/L 473.9 473.9 473.9 7154.2 7154.2 thrint ng/L 20.5 40.5	PAHS ³	ng/L				665.2		53		Γ	L	231.3		131.8	18.5	251.4				Ī	1145.6			No.
thrift ng/L 214 <0.5 Access <0.5 74.6 167.5 203.6 thrift ng/L <0.5 <0.5 <0.5 <0.5 <0.5 <0.5 <0.5 ng/L ND 37.8 ND ND ND ND <0.5 <0.5 <0.5 <0.5 <0.5 ng/L ND 37.8 ND ND ND ND <0.5 <0.5 <0.5 <0.5 <0.5 <0.5 <0.5 <0.5 <0.5 <0.5 <0.5 <0.5 <0.5 <0.5 <0.5 <0.5 <0.5 <0.5 <0.5 <0.5 <0.5 <0.5 <0.5 <0.5 <0.5 <0.5 <0.5 <0.5 <0.5 <0.5 <0.5 <0.5 <0.5 <0.5 <0.5 <0.5 <0.5 <0.5 <0.5 <0.5 <0.5 <0.5 <0.5 <0.5 <0.5 <0.5 <0.5 <0.5 <0.5 <0.5 <0.5 <0.5 <0.5 <th< td=""><td>Fotal PAHS⁴</td><td>J/6u</td><td></td><td></td><td></td><td>1036.2</td><td></td><td>101.4</td><td></td><td>Ī</td><td>_</td><td>340.2</td><td></td><td>205.2</td><td>31.3</td><td>473.9</td><td></td><td></td><td></td><td></td><td>1754.2</td><td></td><td>Γ</td><td>Sampled</td></th<>	Fotal PAHS⁴	J/6u				1036.2		101.4		Ī	_	340.2		205.2	31.3	473.9					1754.2		Γ	Sampled
Market M	Pyrethroids																							
Mortal M	Bifenthrin	ng/L				214		<0.5				<0.5		<0.5	74.6	167.5					203.9			
Mg/L Col Col	Deltamethrin/Tralomethrin	ng/L				<0.5		50.3			1	<0.5		<0.5	<0.5	<0.5					<0.5			
100'L ND 37.8 Salipled ND ND 268.6 ND ND 74.6 436.1 203.9	Esfenyalerate	ng/L				<0.5		<0.5			NOI	<0.5		<0.5	<0.5	<0.5					<0.5			2 2
ng/L ND ND 74,8 438.1	All Other Pyrethroids	ng/L				QN					L paduiped	QN		Q	QN	268.6					9			Sampled
	Total Pyethroids	ng/L				214		88.1				QN		QN	74.8	438.1					203.9			

results less than the method detection limit (MDL).
 ND - results less than the MDLS (multiple results)
 Green fill concentration is greater than California Cocean Plan Imax criteria
 Note 1 - Site associated with Receiving Water Station S01
 Note 2 - Site associated with Receiving Water Station S02
 Note 3 - PAHs based on constituents listed in Ocean Plan
 Note 4 - Total PAHs based on constituents listed in Bight 2013 Work Plan



Table 5-3 February 2014 Outfall Chen

	CA Ocean Plan	100	005	500	400	900	800	110	013 0	0161 01	018 021	1 022	023	024	025	970	720	0282	020	030	031	24-BB-02Z 24-BB-03Z	4-BB-03Z
Parameter	Units Instantaneous Maximum	us 2/28/2014	4 2/28/2014	2/28/2014	2/28/2014 2/28/2014 2/28/2014 2/28/2014		28/2014 2/2	212 412014	18/2014 2/28	¥2014 2/28/.	2014 2/28/2	1014 2/28/20	228/2014 2/28/20	4 2/28/2014	2/28/2014	2/28/2014	2/28/2014	2/28/2014	2/28/2014	2/28/2014	2/28/2014	2/28/2014	728/2014
General Chemistry																							
Ammonia as N	mg/L 6			4.95		0.37	-	-	_	168	0.43	1.51	H					0.23	Ī			ľ	0.47
Vitrate as N	mg/L			0.63		0.54	1		_	0.72	980	L	3 24.54					0.27				Ī	0.2
Oli & Grease	mg/L	44	1>	2.5	44	10	L	Ų	ī	<1	12	H	H	12	ū	25	6.	17	17	13	No.	Q	9
otal Orthophosphate as P	mg/L			1.08			L paidilled		-	986	0.8	3 0.84	160					0.27			Sampled		0.34
Total Suspended Solids	mg/L	79.2	296	9609	593	497		70.4	9 611	803 55	55.3 148	67 19	4.8	27.5	182	103.2	78.8	403	1.9	426		82.8	383
												l											
Arsenic (As)	100rf 80			9.083		1.792	-		2	2748	3.523	3733	3 4.731					0.656					2 598
Cadmium (Cd)	Joy 10			3 8221		0.5467			45	4084	0.54	H	H					0.1864					0.5776
Chromium (Cr)	19/1 20			75.3533		20.632			25	23 607	5 9767	67 2 1554	17879					1.2621		Γ	-		22,7594
Copper (Cu)	7			109.663		27.954			×	906	280	1	56 84 921	20				26.219			-		28.435
				71,7821			Not		80	1312	5.7255		Н	6				17.5522			ŏ		16 3304
Mercury (Hg)				<0.0012			Sampled		0>	<0.0012	<0.0012	H		- 5				<0.0012			Sampled		c0.0012
Nickel (Ni)	hg/L 50			91 1114		25.8248			38	1.049	9.1185	85 4.7738						2 9016					11 9473
Selenium (Se)	d II			0.331		0.221			0	226	0.319	L						0.334			-		660 0
Silver (Ag)	7,511			0.17		80.0	l			10	00	12 0.21	900					0.011			-		0.02
The second secon	pg/L 200			454 8282	2	98 3671	L		153	151 1528	93 2702	65	F	4				87 6536					177,7861
Organophosphorus Pesticides									Total Land														
• All OP Pesticides	ng/L			Q		ON	NS			92	S	9	9					9			SN		2
Polynuclear Aromatic Hydrocarbons	ons																						
Fluoranthane	ng/L			753.3		243	1014		-	26	105	8 142	5126					204.7					210.7
	ng/L			7159.2			Not			778	5703	H	H					8122			ž .		1633.1
Total PAHS*	ng/L			9115.8		13418	oalliblen oalliblen		71.	1087.2	773.6	130.2	3195.6					1178.8			Sampleo		2187.2
Pyrethroids					9			1		20				30							98		
Bifenthrin	ng/l.			694.4		43.4		_		5.4	80.3	3 189	1887					1673.6	Ī				316
Deitamethrin/Tralomethrin	ng/L			<0.5		<0.5	1		*	0.6	<0.5	5 40.5	<0.5					<0.5			1		<0.5
	ng/l.			15.6		<0.5	LINOI Someled		*	0.5	1.50	H	H					<0.5			JON J		<0.5
olds	ng/L			3979.8			naldus		*	132.4	7.6	H	H					22			Sampled		44.6
*Total Pyethroids	UB/IT		100	4689.8		45			-	37.8	89.4		H					1675.8	, pa				76.2
												ı	ı										

Feet and the set than the method detection limit (MDL),

No. results less than the method detection limit (MDL),

No. results less than the MDL is (mulpite results).

Rech fill-concentration is greater than Californa Ocean Plan imax criteria

Note 1 - Site associated with Receiving Water Station 501

Note 2 - Site associated with Receiving Water Station 502

Note 3 - PAHs based on constituents listed in Ocean Plan

Note 4 - Total PAHs based on constituents listed in Grean Plan

Note 4 - Total PAHs based on constituents listed in Bight 2013 Work Plan.







The Ocean Plan Table 1 Instantaneous Maximum WQOs for mercury and selenium are 0.4 µg/L and 150 µg/L, respectively. Table 1 does not list Instantaneous Maximum WQOs for PAHs. This Plan focused on mercury and selenium in this assessment of pollutant load reduction targets. During the three monitored events the sampling results were all below these Ocean Plan Table 1 Instantaneous Maximum values. During the first storm monitored in 2013 (February 8, 2013), the highest measured values mercury and selenium were 0.16 µg/L and 0.79 µg/L, respectively, at ASBS-003. Outfall ASBS-028 had measured mercury and selenium concentrations of 0.06 μg/L and 1.0 μg/L, respectively, during the second monitored storm, which occurred in March 2013. During the third monitored storm, which occurred in February 2014, the measured selenium concentration at Outfall ASBS-023 was the highest value measured at 5.1 μg/L. All outfall samples collected and analyzed for mercury had results of non-detect during the third event. The summary of the highest measured values in comparison with the Ocean Plan Table 1 Instantaneous Maximum values as well as other Ocean Plan Table 1 limiting concentrations is provided on Table 5-4.

Ocean Plan Table 1 Values **Maximum Measured Value** (Receiving Water Mixing Zone) (in Outfall Prior to Mixing Zone)

Table 5-4. Ocean Plan Comparison to Summary of Maximum Outfall Results

February 6-Month March 2013, **February** Daily Instantaneous Median **Parameter** Maximum Maximum 2013, Event 1 **Event 2** 2014, Event 3 Mercury 0.04 0.16 0.4 0.16 0.06 < 0.0012 Selenium 15 60 150 0.79 1.0 5.1

The summary table of maximum outfall results values for mercury and selenium indicate that the pollutant loading storm water discharges from outfalls for these constituents is far below the Ocean Plan Table 1 Instantaneous Maximum values. The highest mercury value measured is equal to the Ocean Plan Table 1 Daily Maximum values. The highest selenium value measured is below the Ocean Plan Table 1 Instantaneous Maximum with over an order of magnitude difference between the two. The highest selenium value measured is also below the most limiting concentration of the Ocean Plan Table 1, which the 6-Month Median value. The measured values of mercury and selenium, besides those presented in the summary table above, were significantly less than the maximum measured.

Common major sources of mercury include scrap metal piles, deteriorating metal and paint, and airborne emissions from burning coal, oil or municipal waste (UWE, 1997). Selenium is a naturally occurring element that persists in soils and aquatic sediments and may be leached from sediments as a result of modifications in the natural hydrologic regime (LARWQCB, 2002).

5.2 **Outfall Assessment Conclusions**


Following the guidance found in the Special Protections an assessment of outfalls was performed to determine where structural controls may be required to achieve the specified pollutant loading limitations on point source discharges into ASBS 24. Preceding the outfall assessment was the receiving water assessment that indicated, also based on the guidance found in the Special Protections, that there are exceedances of natural water in the receiving water during wet weather events for mercury, selenium, and total PAHs where samples were available for this assessment. The outfall assessment included comparing the monitoring data for mercury and selenium to

Exhibit H- Excerpts from ASBS Exception EIR dated Feb. 21, 2012

Filed in Support of Petition of Natural Resources Defense Council and Los Angeles Waterkeeper for Review of Los Angeles Regional Water Quality Board's September 7 Vote to Take No Further Action to Review Executive Officer's Approval of the North Santa Monica Bay Enhanced Watershed Management Program Pursuant to the L.A. County MS4 Permit

Program Final Environmental Impact Report SCH# 2011012042

Exception to the California Ocean Plan for Areas of Special Biological Significance Waste Discharge Prohibition for Storm Water and Nonpoint Source Discharges, with Special Protections





ASBS	Applicant	Pesticide/Herbicide Use
	= 1.4¥′	Rodeo and Roundup applied prior to street
		resurfacing
30	Laguna Beach City	Fertilizers: Turf Supreme, Gro Power Plus,
		Grow More
		Pesticides/Herbicides: Roundup Pro, Fusilade
		II, Metaldyhyde 7.5,

5.8.1 - Exception Application Water Chemistry Data

Applicants applying for an exception to the Ocean Plan supplied sampling data from various waterbody types. This data, along with pertinent data from other sources (e.g., data from other storm water discharges already operating under an exception or samples collected by State Water Board staff) were assessed. Data for Ammonia (NH3), Arsenic (As), Cadmium (Cd), Chromium (Cr), Copper (Cu), Lead (Pb), Mercury (Hg), Nickel (Ni), Selenium (Se), Silver (Ag), Zinc (Zn), and Polynuclear Aromatic Hydrocarbons (PAH) are provided in Appendix 2 for discharges, receiving water, ocean waters away from discharges (i.e., background) and coastal streams draining in to ASBS. These data may be compared to the objectives for metals and ammonia in the California Ocean Plan Table B, shown in Table 5.8.2 (below). The Ocean Plan Table B 30 day average objective for PAHs is 0.0088 μ g/L. In addition, a separate PAH, fluoranthene, has an individual 30 day average objective of 15 μ g/L. However, the PAH objectives are provided in the Ocean Plan for human health (bioaccumulation/seafood consumption) and not for marine aquatic life protection.

Table 5.8.2. California Ocean Plan Table B Objectives

Constituent	Inst. Max.	Daily Max.	6 Mo. Median
Arsenic	80 µg/L	32 ug/L	8 ug/L
Cadmium	10 μg/L	4 ug/L	1 ug/L
Chromium	20 µg/L	8 ug/L	2 ug/L
Copper	30 µg/L	12 ug/L	3 ug/L
Lead	20 µg/L	8 ug/L	2 ug/L
Mercury	0.4 µg/L	0.16 ug/L	0.04 ug/L
Nickel	50 µg/L	20 ug/L	5 ug/L
Selenium	150 µg/L	60 ug/L	15 ug/L
Silver	7 μg/L	2.8 ug/L	0.7 ug/L
Zinc	200 µg/L	80 ug/L	20 ug/L
NH_3N	6,000 µg/L	2400 ug/L	600 ug/L

Ammonia nitrogen concentrations in receiving water and discharges ranged from 0.01 to 190 mg/L (10 to 190,000 μ g/L), with a median of 0.2 mg/L (200 μ g/L). The highest concentration was from storm runoff from a roof at the Monterey Bay Aquarium (which is not addressed as a party in this exception but has applied for an individual exception.)

This high concentration may be due to gull and other bird droppings. The next highest concentration was 81.9 mg/L (81,900 μ g/L) at the Pillar Point Air Force Base, which is a facility to be covered under this exception.

Table 5.8.3 provides the number of samples for copper, lead, nickel, zinc, and PAH for each sample category. It is important to note that while most of the data represented grab samples, a few data points represent composite sampling.

Table 5.8.3. Number of Samples Collected by Category and Constituent

Constituent	Waterbody Category	Number (n)
Copper	Stream	16
	Ocean Background Water	9
	Discharges	154
	Ocean Receiving Water	58
Lead	Stream	15
ži.	Ocean Background Water	9
	Discharges	144
	Ocean Receiving Water	61
Nickel	Stream	15
	Ocean Background Water	9
	Discharges	128
	Ocean Receiving Water	58
Zinc	Stream	15
	Ocean Background Water	9
	Discharges	143
	Ocean Receiving Water	58
PAH	Stream	12
	Ocean Background Water	10
	Discharges	43
	Ocean Receiving Water	23

The data was assessed using SYSTAT software. Non-detects in the data set were converted to the numeric values of the detection limits in order to perform the statistical analysis. Generally, most of the baseline data was not normally distributed and exhibited high variability for most constituents and categories.

The following figure displays the data distributions for copper, lead, nickel, and zinc.

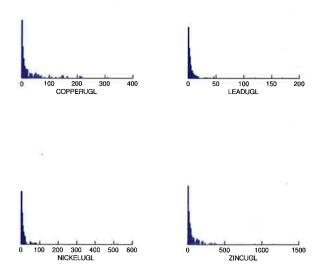


Figure 5.8.1. Data Distributions for Copper, Lead, Nickel, and Zinc-

Based on the skewed nature of the data, a log transformation was performed and "box and whiskers" graphs are provided below to present the data.

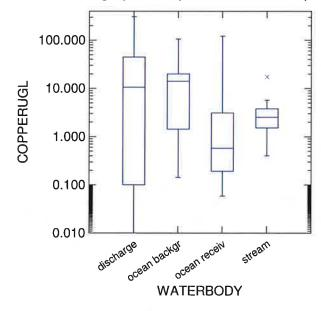


Figure 5.8.2. Copper

The median copper concentration for discharges was 10.6 μ g/L and the maximum concentration was 309 μ g/L. Seventy-five percent (75%) of the discharge results for copper were below 44.7 μ g/L.

Ocean receiving water had a median value of 0.57 μ g/L and the maximum concentration was 122 μ g/L. Seventy-five percent (75%) of the copper results in the samples were below 3.1 μ g/L and 90% are below 26.81 μ g/L. The Ocean Plan sixmonth median is 3.0 μ g/L for copper, and the instantaneous maximum is 30 μ g/L.

Although based on only nine samples, copper data for ocean waters away from the discharge ("background") was elevated and variable. The median copper concentration in background waters was 14.0 μ g/L. This indicates the possibility that ASBS waters may have elevated copper concentrations from sources other than direct discharges such as developed watersheds, even those outside of the ASBS boundaries. Streams draining to ASBS had a median copper concentration of 2.5 μ g/L, which is lower than the median copper level in discharges.

Copper is a common constituent in urban runoff and is leached from anti-fouling coatings on vessel hulls. Copper at high levels (above the Ocean Plan standards) is toxic to critical life stages of marine life including the brown alga *Macrocystis pyrifera*, and echinoderms. According to a review by Saiz (1996) the mean no effects concentration (NOEC) for giant kelp gametophyte growth is 16.7 μ g/L, and for sea urchin fertilization it is 9.1 μ g/L (see Table 5.8.4.).

Table 5.8.4. Data derived from a Comparison of Critical Life Stage Bioassays Performed by Several Different Laboratories

Mean NOEC	
μg/L	st. dev.
	5)
16.7	3.4
36.2	14.7
11.6	3.4
9.1	4.0
	μ g/L 16.7 36.2 11.6

In abalone, copper accumulates in the gill, digestive gland, and foot muscle. The gill is the primary site of copper accumulation and toxicity, while the foot and adductor muscles are secondarily impacted. Mucus accumulation or cytological damage at the gill from the accumulation of copper inhibits sufficient oxygen delivery to the muscles. Since their survival is dependent on adherence to rock surfaces, a reduction of muscle

function could be fatal. In addition, abalone exposed to copper may develop asphyxial hypoxia (Viant, Walton, TenBrook, Tjeerdema 2001). Giant kelp, abalone, and echinoderms are present in ASBS.

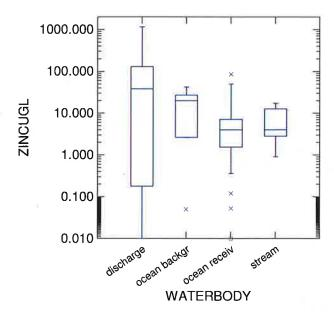


Figure 5.8.3. Zinc

Zinc is another common constituent in urban runoff and is also discharged from vessel hulls (zinc sacrificial anodes). Zinc concentrations were higher in discharges than in the other categories. The median zinc concentration for discharges was 38.0 μ g/L and the maximum concentration was 1,150 μ g/L. Seventy-five percent (75%) of the discharge results for zinc in the discharges category were below 129.75 μ g/L.

Ocean receiving water had a median concentration value of 4.009 μ g/L and the maximum concentration was 84.2 μ g/L. Seventy-five percent (75%) of the zinc results in the samples were below 7.1 μ g/L and 90% were below 30.62 μ g/L. The Ocean Plan six-month median is 20 μ g/L and the instantaneous maximum is 200 μ g/L.

Although based on only nine samples, zinc data for background waters were somewhat elevated. The median zinc concentration in background waters was 20.0 μ g/L and the maximum concentration was 42 μ g/L. This again indicates the possibility that ASBS waters may have elevated zinc concentrations from sources other than direct discharges. Streams draining into ASBS had a median zinc concentration of 4.046 μ g/L, which is lower than the median zinc level in discharges.

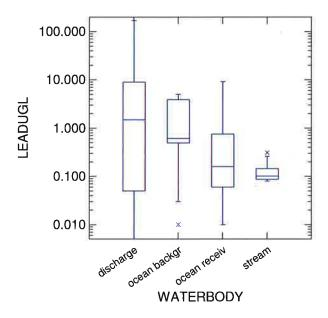


Figure 5.8.4. Lead

Lead concentrations were again higher in discharges category. The median lead concentration for discharges was 1.495 μ g/L and the maximum concentration was 169 μ g/L. Seventy-five percent (75%) of the discharge results for lead in discharges were below 8.95 μ g/L.

Ocean receiving water had a median concentration value of 0.16 μ g/L and the maximum concentration was 9.14 μ g/L. Seventy-five percent (75%) of the lead results in samples were below 0.751 μ g/L and 90% were below 5.0 μ g/L. The Ocean Plan sixmonth median is 2 μ g/L and the instantaneous maximum is 20 μ g/L.

Although based on only nine samples, lead data for background waters were slightly elevated. The median lead concentration in background waters was $0.607 \,\mu\text{g/L}$ and the maximum concentration was $5.0 \,\mu\text{g/L}$. This again indicates the possibility that ASBS waters may have elevated lead concentrations from sources other than direct discharges, such as developed watersheds, even those outside of the ASBS boundaries. Streams draining into ASBS had a median lead concentration of $0.101 \,\mu\text{g/L}$, which is lower than the median lead level in discharges.

One source of lead toxicity found in the environment is anthropogenic activity, including old plumbing found in houses built before 1986. However, even new homes that claim to have "lead-free" plumbing may still contain up to eight percent lead (EPA, 2006). Lead may also be found naturally in the environment. Lead binds to sediment particles

in aquatic environments and does not accumulate in fish, but does in some shellfish and mussels (EPA, 2006).

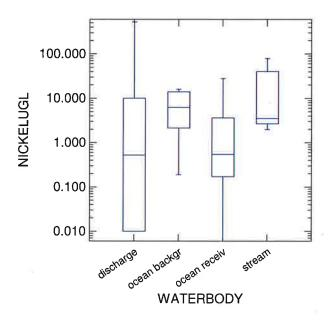


Figure 5.8.5. Nickel

Nickel concentrations were again higher in the discharges category. The median nickel concentration for discharges was 0.52 μ g/L, but the maximum concentration was 520 μ g/L. Still, 75% of the discharge results for nickel in discharges were below 9.94 μ g/L.

Ocean receiving water had a median concentration value of 0.547 μ g/L and the maximum concentration was 27.9 μ g/L. Seventy-five percent (75%) of the nickel results in samples were below 3.6 μ g/L and 90% were below 14.26 μ g/L. The Ocean Plan sixmonth median is 5 μ g/L and the instantaneous maximum is 50 μ g/L.

Although based on only nine samples, nickel data for background waters were slightly elevated. The median nickel concentration in background waters was 6.2 μ g/L and the maximum concentration was 15.9 μ g/L. This again indicates the possibility that ASBS waters may have elevated nickel concentrations from sources other than direct discharges, such as developed watersheds, even those outside of the ASBS boundaries.

Streams draining into ASBS had a median nickel concentration of 3.5 μ g/L, which is higher than the median nickel level in discharges. Therefore, some component of the nickel in the discharges may be from natural geologic sources.

Nickel has adverse effects on aquatic life such as bacteria, protozoans, mollusks, crustaceans, echinoderms, fishes, amphibians, etc. (Eisler, 1998). Nickel is sometimes found in anthropogenic discharges from mining, industrial, and urban areas. Natural sources of nickel primarily stem from certain minerals (e.g., chalcopyrite, pyrrhotite, pentlandite, garnierite, niccolite, zaratite, and millerite) (EPA nickel, 2006).

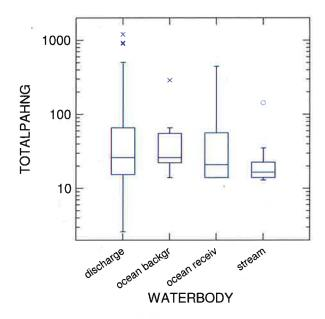


Figure 5.8.6. Ocean Plan PAH

For purposes of recording and assessing PAH data, fluoranthene was combined with the other Ocean Plan PAH compounds. Median and 75th percentile PAH values for discharges, receiving water, and background waters were all somewhat similar. Streams had a similar median level, but a lower 75th percentile value. The discharge PAH concentrations displayed the most variability, with many outliers. Maximum values were much higher for discharges. (It should be noted that the City of San Diego's PAH data was not included in the graph because their Method Detection Limit was measured in micrograms per liter rather than nanograms per liter, thus making all reported levels "Non-Detect" without actual reported levels.)

PAHs may be found in crude oil and petroleum products, and also as a result from the combustion of hydrocarbons. PAHs are known constituents in storm water discharges. The sealcoat found on the surfaces of asphalt, especially parking lots, are a huge source of PAHs found in the environment (USGS PAHs, 2007). The sealcoat can flake off from cars driving on it and then be washed away by rain or erosion into natural bodies of water. Other sources of PAHs include dyes, plastics, and pesticides (EPA PAHs, 2006). PAHs can also bind to sediments in aquatic environments; this leads to

problems in these ecosystems that include: inhibited reproduction, delayed emergence, sediment avoidance, and mortality in aquatic invertebrates (USGS PAHs, 2007).

Based on the available results, 11 ASBS did not have metal concentrations in receiving water or discharges above the instantaneous maximum objectives. However, seven did have receiving water or discharge levels above the instantaneous maximum objectives. At the Heisler Park ASBS, the City of Laguna Beach reported elevated levels of copper at a storm drain flow (high reading of 36 μ g/L). At the La Jolla ASBS, the City of San Diego reported five elevated levels of copper (high reading of 81.2 μ g/L) in storm drain samples taken. At Laguna Point to Latigo Point, the County of Los Angeles reported elevated levels of chromium at four locations (high reading of 97 μ g/L) and copper at four locations (high reading of 81.2 μ g/L) in storm drain samples taken.

The City of Pacific Grove and Hopkins Marine Laboratory reported elevated levels of zinc at one location (high reading of $201\mu g/L$), copper at two locations (high reading of $69.2\ \mu g/L$), mercury at one storm drain was $0.72\ \mu g/L$. (While mercury was elevated, the sampling procedures might not have been adequate to avoid sample contamination. Therefore, the mercury results may or may not be relevant, but are reported anyway.)

At SCI, the Department of Defense, US Navy, reported elevated levels of arsenic at two locations (high reading of 87 μ g/L), chromium at seven locations (high reading of 1,010 μ g/L), copper at fifteen locations (high reading of 309 μ g/L), lead at six locations (high reading of 169 μ g/L), nickel at five locations (high reading of 520 μ g/L), zinc at six locations (high reading of 1150 μ g/L), and mercury at one location (high reading of 0.6 μ g/L) in storm drain samples taken. (Again, while reported here, there is some question regarding the adequacy of sampling techniques for mercury.)

At Northwest Santa Catalina Island, the Santa Catalina Island Company reported elevated levels of chromium at two locations with a high reading of 43.8 μ g/L in storm water runoff. At Southeast Santa Catalina Island, the Connelly-Pacific Company reported elevated levels of copper at three locations (high reading of 40.5 μ g/L), and nickel at one location (high reading of 54.00 μ g/L) in storm water runoff.

Sea otters and other marine wildlife inhabit certain ASBS. Recently sea otters, which inhabit the ASBS along the Central Coast, have been affected by disease and contaminants. Disease is responsible for roughly 40 percent of the deaths; a rate that is relatively high when compared to disease-caused deaths in other wild predators (USGS 1999). The most frequent infectious disease identified has been toxoplasmosis. *Toxoplasma gondii*, a protozoan disease spread by cat feces, causes inflammation of the brain. Other disease-causing agents have also been identified. The sources of *T. gondii* are terrestrial and may be linked to wastewater treatment plant discharges and/or storm water discharges (SWRCB 2006). Coliform and *Enterococcus* bacteria provide

an indication of the presence of fecal contamination, and some part of that fecal contamination may be from domestic animals. For some ASBS, discharge samples were analyzed for indicator bacteria (fecal coliform, total coliform, and enterococci). For fecal coliform, there was a minimum concentration of 1.1 MPN/100 mL, a median of 1,600 MPN/100 mL, and a maximum of 72,699 MPN/100 mL. For total coliform, there was a minimum concentration of 1.1 MPN/100 mL, a median of 4,673 MPN/100 mL, and a maximum of 160,000 MPN/100 mL. For enterococci, there was a minimum concentration of 1.1 MPN/100 mL, a median of 1,702 MPN/100 mL, and a maximum of 92,080 MPN/100 mL.

5.8.2 – Exception Application Toxicity Data

Toxicity tests evaluate the biological response of organisms to the effluent and measure the acceptability of waters for supporting a healthy marine biota. Acute aquatic toxicity tests result in endpoint referred to as a "lethal dose 50" (LC50). The LC50 is the dose that produces mortality in 50% of the test organisms. A high LC50 value indicates low acute toxicity and a low LC50 indicates high toxicity. "Toxicity Units Acute" (TUa) are inverses of the LC50s and are calculated by dividing 100 by the LC50 resulting from a 96-hour toxicity test. High TUa values indicate high toxicity. The Ocean Plan daily maximum objective is 0.3 TUa for acute toxicity.

Samples at various ASBS were measured for acute toxicity in storm water runoff. Eleven samples of storm water runoff were tested for acute toxicity to fish, and many exhibited acute toxic at only moderate levels at or below 1.0 TUa; the most toxic was at the James V. Fitzgerald ASBS with a TUa for two discharge samples of 1.0. Most storm water runoff was not acutely toxic to crustaceans (mysids). However, eight out of 18 samples did exhibit moderate levels of acute toxicity to mysids. The highest acute toxicity to mysids was found in two samples from the City of Pacific Grove runoff discharges into Pacific Grove ASBS, with both samples having a TUa of 1.0.

Thirty six (36) samples of ocean receiving water near storm runoff were also measured for acute toxicity to fish and/or mysids. Half of these samples exhibited no acute toxicity, with the other half exhibiting only slight or moderate acute toxicity. Of these receiving water samples the most toxic of these were at La Jolla ASBS, where two samples had an LC50 for mysids of >75% (95% survival in 65% concentration, 1.33 TUa). One sample of ocean background water offshore of the La Jolla ASBS also displayed slight acute toxicity, with an LC50 for mysids of >75% (1.33 TUa).

Regarding chronic toxicity, the "No Observed Effect Level" (NOEL) is the highest concentration of effluent or receiving water that causes no observable adverse effects on the test organisms in a critical life stage bioassay. NOELs of 100 percent indicate that there was no observed toxicity; NOELs less than 100 percent indicate increasing toxicity with decreasing percent concentration. "Toxicity Units Chronic" (TUc) are

inverses of the NOELs and are calculated by dividing 100 by the NOEL resulting from a critical life stage toxicity test. High TUc values indicate high chronic toxicity. The Ocean Plan daily maximum objective is 1.0 TUc for chronic toxicity. The results of chronic toxicity tests on critical life stages of marine life are more sensitive than acute toxicity results and are therefore more informative for purposes of evaluating ASBS discharges.

Samples at various ASBS were tested for chronic toxicity in storm water runoff. Only one (1) of the 35 runoff samples exhibited slight chronic toxicity to fish. However, invertebrates and kelp displayed more sensitivity to runoff samples. Twenty one (21) out of 29 samples exhibited chronic toxicity to giant kelp greater than the Ocean Plan objective of 1.0 TUc, with the highest values of ≥16 TUc at Trinidad Head, Carmel Bay, Laguna Point to Latigo Point, and La Jolla ASBS. Twelve (12) out of 15 samples exhibited some chronic toxicity to mysids greater than the Ocean Plan objective of 1.0 Tuc, with the highest chronic toxicity (>16 TUc) at Heisler Park ASBS. Twelve (12) out of 12 samples exhibited chronic toxicity to sea urchins greater than the Ocean Plan objective of 1.0 TUc, with seven samples exhibiting the highest chronic toxicity of 32.0 TUc. Mollusks appeared to have sensitivity to runoff, with five (5) out of six (6) runoff samples tested with bivalves having TUc > 1.0 and the two (2) samples of runoff tested with abalone both had TUc > 1.0, (2.0 and 4.0, TUc, both Carmel Bay ASBS).

Thirty nine (39) samples at various ASBS were also tested for chronic toxicity to various species in ocean receiving water. Only two (2) 0out of 38 samples exhibited chronic toxicity to fish greater than the Ocean Plan objective of 1.0 TUc, with the highest chronic toxicity (4.0TUc) at Northwest Santa Catalina Island ASBS at the Isthmus Cove. Ten (10) out of 33 samples exhibited chronic toxicity to giant kelp greater than the Ocean Plan objective of 1.0 TUc, with the highest values of 8.0 TUc at Carmel Bay ASBS (Stillwater Cove Pier) and 16.0 TUc at La Jolla ASBS. Only two (2) out of nine (9) samples exhibited slight chronic toxicity to mysids just above the Ocean Plan objective of 1.0 Tuc. Five (5) out of eleven (11) samples exhibited chronic toxicity to sea urchin fertilization greater than the Ocean Plan objective of 1.0 TUc; notably two samples, at Northwest Santa Catalina Island ASBS at Isthmus Cove were very toxic with ≥16.0 TUc. Two (2) out of nine (9) receiving water samples tested with bivalves had TUc > 1.0, and none of the two samples of receiving water tested with abalone exhibited chronic toxicity.

5.8.3 - ASBS Application Water Quality Data - Staff Conclusions

It is clear that ASBS discharges generally contain some concentrations of anthropogenic waste. However, it appears that a majority of the ASBS waste discharges exhibited metal concentrations below instantaneous maximum objectives, and a majority of ASBS receiving waters had concentrations of ocean plan metals below the six-month median objective for the protection of marine aquatic life. While most of the discharge samples exhibited chronic toxicity to marine life, the majority of the receiving water samples met the daily maximum chronic toxicity objective. Based on its review of the above baseline chemistry and toxicity data, there is ample evidence to support an Ocean Plan exception for nonpoint source and storm water discharges, but only if such discharges are properly controlled to better maintain natural water quality in ASBS.

Still, a number of discharges had elevated metals and PAH concentrations, and exhibited toxicity, and a few receiving water samples were in violation of Ocean Plan objectives. The testing described above generally had very little replication. This indicates that current waste concentrations are temporally and/or spatially variable. In other words, a given waste discharge may meet objectives at least some of the time, but not necessarily all of the time; some other waste discharges definitely do not have adequate BMPs to prevent violation of objectives all of the time, as displayed by some of the minority samples described above. Therefore, BMPs should be designed and implemented to insure maintenance of natural water quality in ASBS receiving water during design storms. The adoption of Special Protections will reduce wastes in discharges to achieve and maintain natural water quality in ASBS. In addition, discharges and receiving water must be adequately monitored to insure compliance with the Special Protections, based on the range of natural water quality conditions at approved reference stations.

The background (away from the direct discharges) ocean water quality data indicated a majority of samples exhibited concentrations of certain metals above the Ocean Plan six month medians. This may be due to the small sample size, but some of the results may be inaccurate due to inadequate methods. Another possibility is that these elevated levels are real and represent pollution from indirect and possibly distant watershed sources. It is important to remember that these "background" ocean water samples were not approved reference sites (SCCWRP 2010) and therefore do not represent "natural water quality. "Should post-exception sampling indicate that some ASBS have background water quality at levels above natural water quality, then further assessment should be performed to identify and control the sources where feasible.

As noted above there was a large variance in the data set. Some part of these large data ranges may represent true variability in the environment. However, staff believes that there was also a fair amount of inconsistency in the applicants' sampling and analysis methodology, which may have contributed somewhat to the variance of the exception application results as well. Regional monitoring programs, with consistent methodology and statewide compatibility, were therefore employed to improve data quality and utility.

5.8.4 - ASBS Regional Monitoring

As described above, a better approach for future ASBS monitoring would be to take a collaborative and coordinated regional approach. Therefore, staff requested the Southern California Coastal Water Research Project to assist, with stakeholder participation, in developing a scientifically sound regional monitoring approach. The goal of this monitoring program is to answer three questions:

- What is the range of natural water quality at reference locations?
- How does water quality along ASBS coastline compare to the natural water quality at reference locations?
- How does the extent of natural quality compare among ASBS with or without discharges?

It was agreed that the regional programs would focus on ASBS ocean water quality. Marine samples would also be collected at reference watershed conditions to answer question number one. Reference conditions were determined as follows:

- At the mouth of a watershed with limited anthropogenic influences and with no offshore discharges in the vicinity.
- Limited anthropogenic influence is defined as a minimum of 95% open space.
 Preferably, the few anthropogenic sources in a reference watershed will be well attenuated (e.g., natural space buffers between a highway and the high tide line).
- There should be no 303(d) listed waterbodies either in the reference watershed or in the coastal zone.

In the 2007-2008 winter season, a pilot study (SCCWRP 2009) was performed on potential reference sites. Table 5.8.5 provides average results and data ranges for all potential reference site samples:

Table 5.8.5. Statewide Pilot Study Potential Reference Sites Average Results and Data Ranges for All Samples Winter Season 2007-2008

		Ittel Ocason Eddi Eddo
		All Sites
Constituent	Units	n = 8
TSS	mg/L	40.8 (2.3 - 180)
Ammonia	mg/L	0.02 (ND - 0.04)
Nitrate	mg/L	0.02 (ND - 0.06)
Nitrite	mg/L	0.005 (ND - 0.01)
Phosphorus	mg/L	0.19 (ND - 1.13)
Chromium	μg/L	0.87 (0.1 - 3.17)
Copper	μg/L	0.86 (ND - 2.76)
Lead	μg/L	0.98 (ND - 4.65)
Nickel	μg/L	1.53 (ND - 4.58)
Zinc	μg/L	2.13 (ND - 9.37)
Total PAH	μg/L	0.081 (0.001 - 0.444)
Total DDT	μg/L	ND
Total PCB	μg/L	ND
Toxicity Assay	% fertilization	96.8 (92 - 99)

It is clear from the above information (Table 5.8.5.) that the mean values for ammonia and metals were below Ocean Plan six-month medians objectives. The only constituents with maximum values slightly above the six month medians were chromium and lead; in the case of chromium the objective is based on hexavalent chromium, and the chromium value presented above was for total chromium. PAHs were present but are known to be naturally present in watersheds and submarine geological features. Most importantly there were no detectable levels of the synthetic pollutants DDT and PCB in the samples. Although there was a small sample size, and this work only represents one winter season, this first year pilot study may give us a good picture of nearshore ocean natural water quality.

Not all of the eight samples were collected when surface stream runoff entered ocean waters. However when comparing samples with surface drainage influence and with samples when no drainage was occurring, the average values for metals and PAH was slightly higher when there was no drainage. This indicates a likelihood that stream runoff provides some reduction of metal and PAH concentration due to natural dilution.

Table 5.8.6. Statewide Pilot Study Potential Reference Sites_Regional Comparison of Potential Reference Stations

		North Coast	Central Coast	South Coast
Constituent	Units	n = 1	n = 2	n = 2
TSS	mg/L	12.3	5.35 (2.3 - 8.4)	34.5 (21.7 - 47.2)
Ammonia	mg/L	0.03	0.02 (ND - 0.04)	0.015 (ND - 0.03)
Nitrate	mg/L	0.06	0.01	0.005 (ND - 0.01)
Nitrite	mg/L	0.01	ND	0.005 (ND - 0.01)
Phosphorus	mg/L	ND	ND	0.016 (ND - 0.032)
Chromium	μg/L	1.12	0.11 (0.1 - 0.12)	0.76 (0.6 - 0.92)
Copper	μg/L	1.07	0.31 (ND - 0.62)	0.91 (0.28 - 1.54)
Lead	μg/L	0.15	0.20 (ND - 0.39)	1.11 (0.51 - 1.71)
Nickel	μg/L	1.56	0.66 (ND - 1.31)	1.88 (0.53 - 3.23)
Zinc	μg/L	ND	0.77 (0.1 - 1.45)	2.56 (2.44 - 2.69)
Total PAH	μg/L	0.003	0.003 (0.001 - 0.004)	0.018 (0.012 - 0.024)
Total DDT	μg/L	ND	ND	ND
Total PCB	μg/L	ND	ND	ND
Toxicity Assay	% fertilization	98	96.5 (96 - 97)	95.5 (92 - 99)

One concern voiced by stakeholders is that there may be differences in natural water quality in different regions of the state. Table 5.8.6. represents a regional comparison of the potential reference station results. There were only slight differences between regions with regard to individual constituents, but there are no clear trends overall. This may be due to the small sample size, so additional work should be performed regionally.

The State Water Board funded a statewide monitoring program during the winter of 2008-09 to assess water quality in ASBS near and far from direct discharges. Over 100 chemical constituents and toxicity were measured from 62 sites using a probabilistic study design; roughly half of sites were sampled in the ocean directly in front of a direct discharge into an ASBS and the other half were located in the ocean greater than 500 m from a direct discharge. Sample sites greater than 500 m from direct discharges may be influenced by other watershed drainages either into or outside of the ASBS, and therefore may represent background but not necessarily natural conditions. Samples at each site were collected less than 24 hr before rainfall and again less than 24 hr after rainfall. Ocean receiving water sites were sampled at most mainland ASBS in California.

The statewide survey illustrated generally good chemical water quality in mainland ASBS sites (Table 5.8.6). None of the constituents exceeded the instantaneous maximum objective in the California Ocean Plan. Seven constituents did not exceed the Ocean Plan's six month median or 30 day average (depending on the specific constituent) including strictly synthetic anthropogenic chemicals such as DDTs or PCBs.

Six constituents (arsenic, cadmium, copper, lead, nickel and zinc) exceeded the six month median but only for relatively small (< 15%) portions of mainland ASBS shoreline. Many of these constituents are common in urban stormwater, but also have natural sources. The lack of excessive chemical contamination in ASBS receiving waters was supported by infrequent (<5% of ASBS shoreline) chronic toxicity to a California endemic species (the purple sea urchin, *Strongylocentrotus purpuratus*).

There were two constituents, chromium and polycyclic aromatic hydrocarbons (PAHs), that exceeded Ocean Plan objectives over relatively large proportions of ASBS shoreline. Chromium exceeded objectives over 50% of ASBS mainland shoreline miles and PAHs exceeded objectives over 87% (Table 5.8.7.). The extent of Ocean Plan exceedence for these two constituents was similar near and far from discharges following storm events, and exceedances of the standards was similar between prestorm and post-storm conditions near discharges. ⁹

Both chromium and PAHs have natural and anthropogenic sources. The chromium objective is based on the more toxic form, hexavalent chromium, but total chromium was analyzed for the statewide probabilistic study. Chromium is a natural product of erosion including that from metamorphic rock, and there is no reason to believe that natural rock erosion products contain significant hexavalent chromium. Also, as mentioned previously, there are natural sources of PAHs (including hydrocarbon seeps, wildfires and plants) and direct atmospheric is another possible source. Furthermore, the objective for PAH is based on human health through bioaccumulation in seafood, and not on the protection of marine aquatic life. Since exceedences were similar between pre-storm and post-storm conditions near discharges, the sources of elevated PAHs may not only be storm related, and may include coastal and beach sediment.

⁹ Report to the State Water Resources Control Board, Summation of Findings, Natural Water Quality Committee, 2006-2009, September 1, 2010.

Table 5.8.7. Statewide Probabilistic Study Percent of ASBS shoreline that exceeded State Water Board Ocean Plan objectives following storm events.

		% Shoreline Greater Than OP Objective				
	Ocean Plan Objective	All ASBS	<500 m from Discharge	>500 m from Discharge		
Ammonia-N ¹	0.6 mg/L	1 84 1		**		
Arsenic ¹	8 ug/L	1.6	2.7			
Cadmium ¹	1 ug/L	2.1	3.6			
Chromium ¹	2 ug/L	50	61	35		
Copper ¹	3 ug/L	6.9	4.8	9.8		
Lead ¹	2 ug/L	4.8	2447	11.5		
Nickel ¹	5 ug/L	15	24	3		
Silver ¹	0.7 ug/L	AT	(##)	166		
Zinc ¹	20 ug/L	3.8	6.5	·		
HCH-lindanes ²	8.0 ng/L	24	-	(***)		
Chlordane ²	0.023 ng/L	- जन) 100 2		
DDTs ²	0.17 ng/L		(44)	New York		
Dieldrin ²	0.04 ng/L	==				
PAHs ²	8.8 ng/L	87	85	89		
PCBs ²	0.019 ng/L	**	144	725:		

⁶⁻month median

A collaborative ASBS effort was formed between several exception applicants, the State and Regional Water Boards, and SCCWRP in southern California as part of the Southern California Bight regional monitoring program (Bight'08). This study identified and sampled reference sites to measure natural water quality. Stakeholders agreed on reference site criteria that avoided anthropogenic sources by sampling in the surf zone at the mouth of streams located in watersheds having less than 90 % development. Reference site concentrations were then compared to concentrations measured near ASBS direct discharges. Similar to the statewide probabilistic survey described above, Bight'08 focused on wet weather.

Regional reference results had generally low concentrations of Ocean Plan constituents (Table 5.8.8) and a lack of chronic toxicity to sea urchin fertilization. Results were somewhat similar to the pilot reference study for most constituents, with the exception of total suspended solids (which was much higher in the Bight 08 study); this difference was likely due to the larger number of samples and different storm conditions in Bight 08. In the Bight 08 monitoring study, following storms, mean reference site concentrations for six out of eight Ocean Plan metals were at or below the six month median objective, with cadmium and lead having mean concentrations only slightly higher (less than 1.0 ug/L greater) than the objective. The maximum concentration for

² 30-day average

reference sites exceeded Ocean Plan objectives for seven metals (cadmium, chromium, copper, lead, nickel, silver and zinc). Maximum concentrations for four of these metals (cadmium, chromium, lead and silver) exceeded the daily maximum following storms, but none exceeded the instantaneous maximum. The mean concentration for PAHs at reference sites was also greater than the 30 day average objective. ¹⁰

Table 5.8.8. Southern California Bight Study Minimum, maximum, median, and mean (\pm 95% confidence interval) of post-storm chemical concentrations at

reference sites in the southern California Bight during 2009-

Parameter	Reference Site Concentrations							
	Units	%ND	Min	Median	Max	Mean	(±)95% CI	Plan Objective
TSS	mg/L	8	Nd	7.7	1692	140	171	(54):
Ammonia-N	mg/L	64	Nd	nd	0.05	0.01	0.01	0.6
Nitrate-N	mg/L	24	Nd	0.04	0.10	0.05	0.01	
Nitrite-N	mg/L	88	Nd	nd	0.010	0.002	0.002	:=):
Total-P	mg/L	44	nd	0.05	0.59	0.08	0.05	
Total-N	mg/L	65	nd	nd	7.0	0.9	0.7	
Arsenic	ug/L	0	0.5	1.5	5.0	1.8	0.4	8
Cadmium	ug/L	4	nd	1.5	4.5	1.8	0.5	1
Chromium	ug/L	0	0.2	0.5	16.9	1.9	1.4	2
Copper	ug/L	0	0.05	0.5	6.1	1.1	0.6	3
Lead	ug/L	0	0.1	0.6	9.5	2.4	1.2	2
Nickel	ug/L	0	0.2	0.5	19	2.0	1.8	5
Silver	ug/L	76	nd	nd	6.0	0.7	0.8	0.7
Zinc	ug/L	24	nd	3.3	29	5.2	2.6	20
Total PAH	ng/L	16	nd	6.5	318	22	24	8.8

nd = not detected

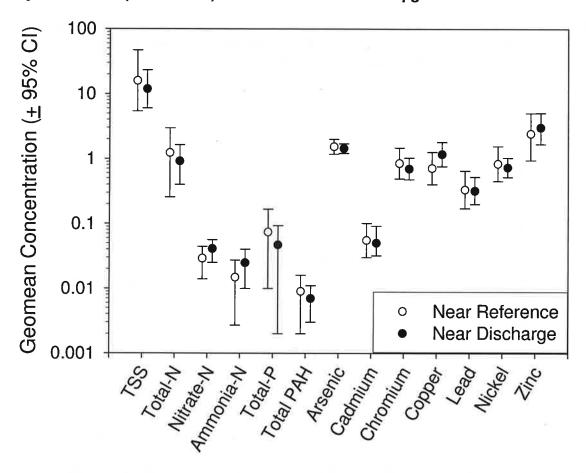
95% CI = confidence interval

The results for ASBS discharge sites as a whole were generally similar to reference sites (Figure 5.8.7.) Mean concentrations at ASBS discharge sites following storm events were not significantly different from mean reference site concentrations for all constituents; however many for copper results at discharge sites were above the maximum reference site concentrations. In addition there were individual direct discharges with concentrations of certain other constituents that exceeded reference concentrations. For comparing discharge sites to a measure of natural water quality, a threshold level equivalent to the 85th percentile of the reference site post-storm concentrations was used. This 85th percentile level was chosen to represent natural water quality to eliminate uncertainty associated with outliers, thereby being protective of water quality.

^{- =} no objectives exist for this parameter

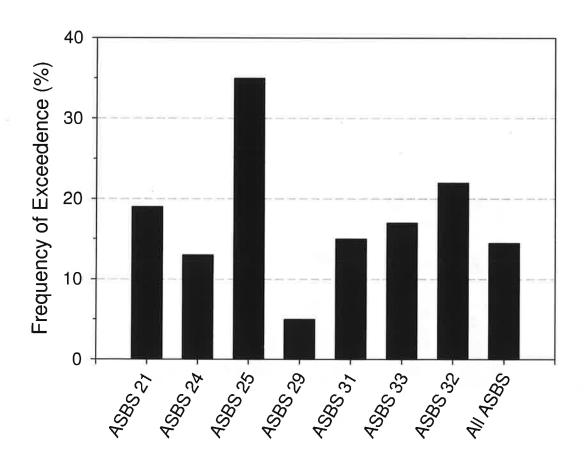
¹⁰ Report to the State Water Resources Control Board, Summation of Findings, Natural Water Quality Committee, 2006-2009, September 1, 2010.

Figure 5.8.7. Southern California Bight Study Comparison of geometric mean (± 95% confidence interval) concentrations in ambient near-shore receiving waters following storm events at reference drainage and ASBS discharge sites. Total suspended solids (TSS) and nutrients in mg/L; Total Polycyclic Aromatic Hydrocarbons (Total PAHs) and total trace metals in µg/L



Exceedences of natural water quality were relatively infrequent at ASBS discharge sites (Figure 5.8.8.). Seven out of eight ASBS in southern California having exceedence rates of less than 25% for all constituents; Northwest Santa Catalina Island ASBS (ASBS 25) had the highest exceedence rate of 35%.

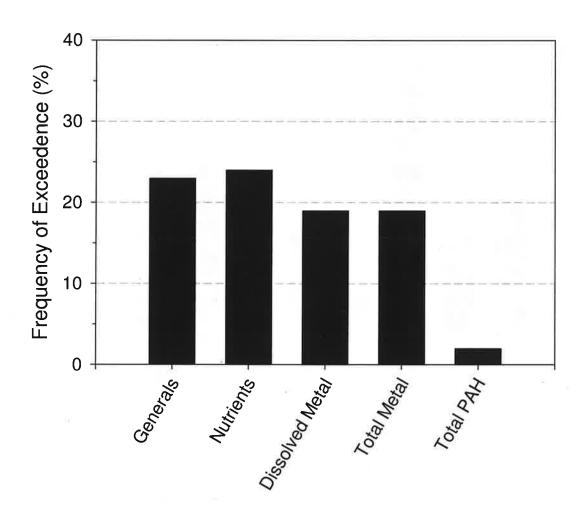
Figure 5.8.8. Frequency of natural water quality exceedences for all parameters during all storm events at each Area of Special Biological Significance (ASBS) in southern California



Where natural water quality was exceeded, general constituents (e.g. total suspended solids), nutrients and trace metals were the most frequent groups to exceed (Figure 5.8.9.). Total and dissolved metals had the same exceedence rate of 19% over the natural water quality thresholds identified in this study. PAHs exceeded the natural water quality threshold in only 2% of the samples. ¹¹

¹¹ Final Draft Report , Defining Natural Water Quality In Southern California's Areas Of Special Biological Significance, Kenneth Schiff, Brenda Luk, Dominic Gregorio, and Steve Gruber, 2010

Figure 5.8.9. Frequency of natural water quality exceedences by parameter group for all storm events and all Areas of Special Biological Significance (ASBS) in southern California



Regional and statewide monitoring in ASBS to date has proven very successful in providing scientific evidence of water quality conditions and indications of locations and certain constituents that require additional focus. The Bight'08 study represents the first comprehensive effort to determine natural water quality characteristics in the nearshore following storm events. The Natural Water Quality Committee stated that the Bight'08 program has provided sufficient information for the State Water Board to move forward, but prudent management should seek additional information. For example, Bight'08 quantified intra-annual (storm-to-storm) variability, but lacked inter-annual known to produce natural alterations in ocean water quality. Similarly, additional reference sites in central and northern California are necessary to quantify regional variability. However, in some instances, the reference site approach may be problematic, such as cases of widespread anthropogenic influence (i.e., PAHs and TCDDs) or where distant sources impinge on reference site water quality. (i.e., transport of large stormwater plumes from outside the ASBS). All of these causes of natural variability, and impacts from unanticipated anthropogenic contributions, should be investigated. Therefore staff recommends that where possible the regional approach to ASBS monitoring be designed and implemented to provide comparable and consistent information to manage ASBS discharges.

5.8.5 - Bioaccumulation

As part of their monitoring program for their ASBS exception and NPDES Permit, Scripps Institution of Oceanography (SIO), who performed a bioaccumulation study in receiving waters. This monitoring, which used both transplanted mussels and resident sand crabs, occurred in the vicinity of localized reference and ASBS discharge sites in the San Diego-Scripps ASBS and the La Jolla ASBS. SIO results indicated that:

- 1) most organic constituents were present at statistically nonsignificant levels relative to a reference sites during the study period;
- 2) certain pollutants were elevated in transplanted mussels near the SIO pier in the San Diego-Scripps ASBS (Cr, Ni, Fe, and Mn) and at the south end of the adjoining La Jolla ASBS (As) where the City of San Diego storm outfalls are located relative to other sites within the study area;
- 3) certain pollutants were elevated in transplanted mussels near the SIO pier (Cr and Ni) relative to historical statewide Mussel Watch results; and
- 4) large relative variability in tissue concentrations from sand crabs due to age/reproductive status precluded an assessment of spatial scale gradients and an evaluation of potential effects. 12

Statewide mussel watch monitoring is an important tool in assessing bioaccumulation and water quality. Data collected by the National Ocean and Atmospheric Administration (NOAA) National Status and Trends (NS&T), and by the State Water Board Mussel Watch Program (SMWP) are provided below to assess spatial distributions and temporal trends in chemical contamination in or near certain ASBS.

5.8.5.1 State Mussel Watch Program Data

The SMWP was initiated in 1977 by the State Water Board to provide a uniform statewide approach to the detection and evaluation of toxic substances in California coastal waters, bays, harbors, and estuaries. The SMWP conducted a monitoring program using transplanted bivalve (*Mytilus californianus*) for trace elements and organic contaminants. The tissue samples were analyzed for the presence of trace elements and legacy pesticides.

An Elevated Data Level (EDL) is defined for the purposes of the SMWP as that concentration of a toxic substance in mussels or clams that equals or exceeds a specified percentile (such as 85 or 95 percent) of all measurements of the toxic substance in the same species and exposure condition (resident or transplant). Historical information on SMWP sites at ASBS are provided in Appendix 3)

¹² Report to the State Water Resources Control Board, Summation of Findings, Natural Water Quality Committee, 2006-2009, September 1, 2010.

The SMWP program has suffered from a lack of funding since 2000. The Department of Fish and Game at Moss Landing Laboratories collected and analyzed mussel samples since 2001 from a limited list of sites. Only 18 sites are currently being monitored for the Water Boards by the California Department of Fish and Game. SMWP primary targets areas with known or suspected impaired water quality. For this report, data from the following sites in or near ASBS have been reviewed: Pacific Grove ASBS, James V. Fitzgerald ASBS, Bodega Head (near but not within the ASBS), and Trinidad Head ASBS.

The available data for trace elements and organic constituents from 2001 to 2005 were reviewed and compared to the EDL 85 and EDL 95. Most trace elements were present at low concentration in all ASBS. However none of the elements exceeded the EDL 85 or EDL 95 in transplanted mussels at any of the ASBS during 2001-2005 sampling periods.

Certain synthetic chlorinated hydrocarbon compounds were elevated at some ASBS sites. Pesticide compounds including cis-chlordane, trans-chlordane, total chlordane, heptachlor epoxide, and dieldrine exceeded the EDL 85 in Trinidad Head, James V. Fitzgerald and Pacific Grove ASBS, and at Bodega Head, during one or more sampling events in 2001 to 2004. Data from James V. Fitzgerald and Pacific Grove ASBS also show exceedences of the EDL 95 for DDD, DDE, and PCB 1254.

Appendix 3 provides State Mussel Watch data at or near ASBS from 2001 to 2005.

5.8.5.2 NOAA NS&T Mussel Watch Program Data

To characterize the spatial distributions and trends in contaminant levels in the coastal ocean, NOAA NS&T Program was formed in 1986. The NOAA NS&T Mussel Watch Program measures the presence of concentrations of a broad suite of trace metals and organic chemicals in resident bivalves. The NS&T Mussel Watch Program is national in scale and the sampling sites are representative of a large area.

The NOAA NS&T Program analyzes bivalve tissue samples from the mussels *M. edulis and M. californianus* for trace metals, synthetic organic constituents, and histopathology. The NOAA NS&T sampling is conducted every two years.

There are several pre-2007 historical sites in the NOAA NS&T data base that are in or near ASBS. These were:

- Klamath River Flint Rock Head (Redwood National Park ASBS)
- Point Delgada Shelter Cove (King Range ASBS)

- Bodega Head (near Bodega ASBS)
- Farallon Islands East Landing (Farallon Islands ASBS)
- Pacific Grove Lovers Point (Pacific Grove ASBS)
- San Miguel Island Otter Harbor (San Miguel, Santa Rosa and Santa Cruz Islands ASBS)
- Santa Cruz Island Fraser Point (San Miguel, Santa Rosa and Santa Cruz Islands ASBS)
- Point Dume (Laguna Point to Latigo Point ASBS)
- Catalina Island Bird Rock (NW Santa Catalina Island ASBS)
- Newport Beach West Jetty (near Robert Badham ASBS)
- La Jolla (near the La Jolla ASBS).

Beginning in 2007, SCCWRP and the State Water Board entered into a partnership with the NOAA Status and Trends Mussel Watch Program. SCCWRP agreed to sample in southern California and the State Water Board staff agreed to sample in central and northern California. Samples are sent to NOAA contracted laboratories for analysis at no cost to the State. In exchange for providing sampling at existing NOAA sites several additional sampling sites were sampled and analyzed, many at ASBS. During the sampling period 2007-2009 the following sites were added in or near ASBS:

- Sea Ranch (near Del Mar Landing ASBS)
- Gerstle Cove (Gerstle Cove ASBS)
- Duxbury Reef (Duxbury Reef ASBS)
- Point Reyes (near Point Reyes Headlands ASBS)
- Ano Nuevo (Ano Nuevo ASBS)
- Partington Point (Julia Pfeiffer Burns ASBS)
- Anacapa (North Middle) Island (Santa Barbara and Anacapa Islands ASBS)
- Mugu Lagoon (adjacent to Laguna Point to Latigo Point ASBS)
- Old Stairs (Laguna Point to Latigo Point ASBS)
- San Nicolas Island (San Nicolas Island and Begg Rock ASBS)
- San Clemente Island (San Clemente Island ASBS)
- Crystal Cove State Park (Irvine Coast ASBS)
- Scripps Reef (San Diego-Scripps ASBS)

Concentrations of ten constituents (including trace metals and PAHs) in samples from 2007 to 2009 were assessed at all mussel watch sites statewide and at ASBS sites. It is important to mention that all of these constituents have both anthropogenic (e.g., polluted runoff) and natural sources. Natural sources for trace metals include natural background in seawater, sometimes accentuated by upwelling and coastal erosion. In fact, certain metals, including copper and zinc, are essential micronutrients that when present at naturally low concentrations are essential for marine life. Hydrocarbon seeps

are an important potential source for PAHs. The following information is provided to give a general status of these constituents in mussel tissue in ASBS.

Arsenic

Mean and median arsenic concentrations for all mussel watch sites statewide were 10.53 μg / dry g and 9.45 μg / dry g, respectively. Mean and median arsenic concentrations for all ASBS sites were 13.35 μg / dry g and 10.8 μg / dry g, respectively. San Clemente Island ASBS has the highest concentration of arsenic in mussels (39.9 μg / dry g) among all ASBS sites, and also had the highest concentration of all mussel watch stations statewide.

Cadmium

Mean and median cadmium concentrations for all mussel watch sites statewide were $5.163~\mu g/$ dry g and $5.01\mu g/$ dry g, respectively. Mean and median cadmium concentrations for all ASBS sites were $7.522~\mu g/$ dry g and $6.825~\mu g/$ dry g, respectively. The Carmel Bay ASBS at Arrowhead Point has the highest concentration of cadmium in mussels ($14.4~\mu g/$ dry g) among all ASBS sites, and also had the highest concentration of all mussel watch stations statewide.

Chromium

Mean and median chromium concentrations for all mussel watch sites statewide were 1.753 μ g/ dry g and 1.46 μ g/ dry g, respectively. Mean and median chromium concentrations for all ASBS sites were 1.76 μ g/ dry g and 1.6 μ g/ dry g, respectively. Bodega Head, near the Bodega Head ASBS, has the highest concentration of chromium in mussels (4.61 μ g/ dry g) among all sites in or near ASBS.

Copper

Mean and median copper concentrations for all mussel watch sites statewide were 9.28 μg / dry g and 8.36 μg / dry g, respectively. Mean and median copper concentrations for all ASBS sites were 9.335 μg / dry g and 8.195 μg / dry g, respectively. The King Range ASBS, at Point Delgada (Shelter Cove) has the highest concentration of copper in mussels (15.5 μg / dry g) among all ASBS sites, and also had the highest concentration of all mussel watch stations statewide (see Figure 5.8.10.).

Lead

Mean and median lead concentrations for all mussel watch sites statewide were 1.948 μg / dry g and 1.36 μg / dry g, respectively. Mean and median lead concentrations for all ASBS sites were 2.279 μg / dry g and 1.345 μg / dry g, respectively. The Farallon Islands ASBS, at East Landing, has the highest concentration of lead in mussels (17.8 μg / dry g) among all ASBS sites, and also had the highest concentration of all mussel watch stations statewide.

Mercury

Mean and median mercury concentrations for all mussel watch sites statewide were 0.116 μ g/ dry g and 0.074 μ g/ dry g, respectively. Mean and median mercury concentrations for all ASBS sites were 0.144 μ g/ dry g and 0.106 μ g/ dry g, respectively.

San Miguel Island (ASBS 17), at Otter Harbor, has the highest concentration of mercury in mussels (0.69 μ g/ dry g) among all ASBS sites, and also had the highest concentration of all mussel watch stations statewide.

Nickel

Mean and median nickel concentrations for all mussel watch sites statewide were 2.913 μg / dry g and 2.18 μg / dry g, respectively. Mean and median nickel concentrations for all ASBS sites were 2.973 μg / dry g and 2.5 μg / dry g, respectively. The Redwoods National Park ASBS at the mouth of the Klamath River has the highest concentration of nickel in mussels (9.23 μg / dry g) among all ASBS sites, and also had the highest concentration of all mussel watch stations statewide.

Silver

Mean and median silver concentrations for all mussel watch sites statewide were 0.166 μg / dry g and 0.061 μg / dry g, respectively. Mean and median silver concentrations for all ASBS sites were 0.131 μg / dry g and 0.084 μg / dry g, respectively. The Laguna Point to Latigo Point ASBS, at Point Dume in Malibu, has the highest concentration of silver (0.842 μg / dry g) among all the ASBS sites.

Zinc

Mean and median zinc concentrations for all mussel watch sites statewide were 144.98 μg / dry g and 138 μg / dry g, respectively. Mean and median zinc concentrations for all ASBS sites were 156.8 μg / dry g and 160.5 μg / dry g, respectively. San Miguel Island (ASBS 17), at Otter Harbor has the highest concentration of zinc in mussels (232 μg / dry g) among all ASBS sites.

Total PAHs

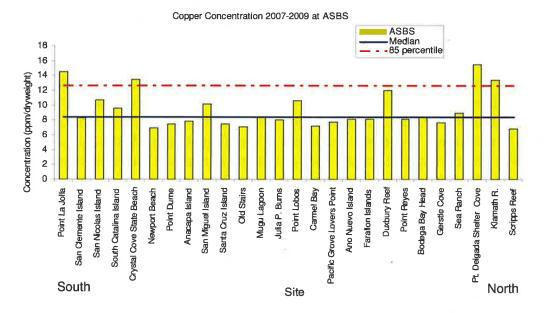
Mean and median total PAH concentrations for all mussel watch sites statewide were 1139.17ng/ dry g and 122.2ng/ dry g, respectively. Mean and median total PAH concentrations for all ASBS sites were 128.68 ng/ dry g and 100.1 ng/ dry g, respectively. Ano Nuevo ASBS has the highest concentration of total PAHs in mussels (688.7ng/ dry g) among all the ASBS sites.

Trends for historical data (1986 – 2009) at several mussel watch sites at or near ASBS were assessed. Most organic pollutants are either staying the same or showing significant decreases in mussel tissues. Chlordane concentrations show a significant decrease at King Range ASBS, Laguna Point to Latigo Point ASBS, NW Catalina Island ASBS, and La Jolla ASBS. Butyltin concentrations show a significant decrease near the Robert Badham ASBS and in the Laguna Point to Latigo Point ASBS. DDT is also decreasing significantly at Laguna Point to Latigo Point ASBS.

Most trace metals are either staying the same or showing significant decreases in mussel tissues. Arsenic concentrations show a significant decrease at the Pacific Grove ASBS, NW Catalina Island ASBS and La Jolla ASBS. Lead concentrations show a significant decrease near in the Robert Badham ASBS and in the La Jolla ASBS.

Mercury concentrations show a significant decrease near in the Laguna Point to Latigo Point ASBS. Selenium concentrations are decreasing at Laguna Point to Latigo Point ASBS. Silver concentrations show a significant decrease near the Robert E. Badham ASBS and in the La Jolla ASBS. Tin concentrations are decreasing at the King Range ASBS, Pacific Grove ASBS, Laguna Point to Latigo Point ASBS, NW Catalina Island ASBS, and near the Robert Badham ASBS. However there were a few metals that were increasing at certain ASBS. Copper concentrations are increasing at the King Range ASBS; this increase in copper in mussels at the King Range ASBS is of concern because that site has the highest copper concentrations in resident mussels of any mussel watch site (Figure 5.8.10). Cadmium concentrations are increasing at the Pacific Grove ASBS and Laguna Point to Latigo Point ASBS. Mercury concentrations are increasing near the Robert Badham ASBS and in the La Jolla ASBS.

Appendix 3 provides the NOAA Mussel Watch data for ASBS.



Copper Concentration 2007-2009 at enclosed bay and open coastal non ASBS

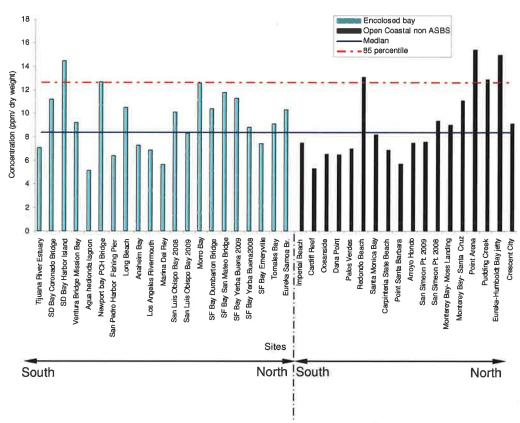


Figure 5.8.10. Mussel watch copper concentrations in ASBS and at other sites statewide.

Exhibit I- SWRCB Comments on Draft ASBS 24 Compliance Plan dated March 17, 2015

Filed in Support of Petition of Natural Resources Defense Council and Los Angeles Waterkeeper for Review of Los Angeles Regional Water Quality Board's September 7 Vote to Take No Further Action to Review Executive Officer's Approval of the North Santa Monica Bay Enhanced Watershed Management Program Pursuant to the L.A. County MS4 Permit





State Water Resources Control Board

MAR 17 2015

Ms. Gail Farber
Director of Public Works
County of Los Angeles
900 South Fremont Avenue
Alhambra, CA 91803

Dear Ms. Farber:

COMMENTS ON DRAFT COMPLIANCE PLAN FOR LAGUNA POINT TO LATIGO POINT (NO. 24) AREA OF SPECIAL BIOLOGICAL SIGNIFICANCE FROM THE COUNTY OF LOS ANGELES, THE LOS ANGELES COUNTY FLOOD CONTROL DISTRICT, AND THE CITY OF MALIBU

The State Water Resources Control Board (State Water Board) received the Areas of Special Biological Significance (ASBS) draft Compliance Plan and draft Pollution Prevention Plan from the County of Los Angeles, the Los Angeles County Flood Control District, and the City of Malibu dated September 20, 2014. A draft compliance plan and draft pollution prevention plan are required under sections I.A.3.b and I.B.2.a of Attachment B of the State Water Board's Resolution No. 2012-0012 Approving Exceptions to the California Ocean Plan for Selected Discharges into ASBS, Including Special Protections for Beneficial Uses, and Certifying a Program Environmental Impact Report (General Exception). Attachment B in the General Exception contains the Special Protections for ASBS, Governing Point Source Discharges of Storm Water and Nonpoint Source Waste Discharges (Special Protections), which describes special conditions required of the discharger.

State Water Board staff has reviewed the draft Compliance Plan and draft Pollution Prevention Plan and provides the following comments:

1. Map of storm water runoff: Section I.A.2.a. of the Special Protections requires a map of storm water runoff that highlights the prioritized discharges and a description of any structural Best Management Practices (BMPs) already employed or to be employed. Priority discharges are those that pose the greatest water quality threat and which are identified to require installation of structural BMPs. Section I.A.2.f. states that the ASBS Compliance Plan shall describe structural BMPs, including any low impact development (LID) measures, currently employed and planned for higher threat discharges and shall include an implementation schedule. Higher threat discharges include permitted storm drains equal to or greater than 18 inches in diameter or width.

Appendix A in the draft Compliance Plan includes a map of storm water runoff and the planned structural BMP at Broad Beach Road. However, the draft Compliance Plan does not identify priority discharges, stating that none of the evaluated outfalls fall into

FELICIA MARCUS, CHAIR | THOMAS HOWARD, EXECUTIVE DIRECTOR

this category, since receiving water monitoring results met the Table B Instantaneous Maximum Water Quality Objectives in Chapter II of the Ocean Plan, and consequently that additional structural BMPs are not necessary. To clarify, in determining exceedances of the natural water quality and identifying priority discharge locations, receiving water monitoring data is compared to the 85th percentile of the threshold of reference water quality data, not to Ocean Plan Table B Instantaneous Maximum Water Quality Objectives. In the draft Compliance Plan, the receiving water monitoring febularies show levels of constituents higher than the 85th percentile threshold of reference water quality data, indicating that additional structural BMPs are required. Staff noted similarities in elevated levels of constituents at core discharge ASBS-028 and its associated receiving water site ASBS-S02. Therefore, core discharge ASBS-028 should be identified as a priority discharge location. In the final Compliance Plan, please identify priority discharges on the map, describe additional structural BMPs and explain how they will reduce pollutants in storm water runoff, and update the implementation schedule accordingly.

 Non-authorized non-storm water runoff: Section I.A.2.b. of the Special Protections requires a description of the measures by which all non-authorized non-storm water runoff has been eliminated, how the measures will be maintained over time, and how these measures are monitored and documented.

The draft Compliance Plan describes actions being taken to eliminate flows that reach the surf. Although dry weather flows that did not reach the surf were observed during dry weather inspections of outfalls, there is no explanation of how these flows will be eliminated. In the final Compliance Plan, please address how dry weather flows will be eliminated as well as how these measures will be maintained over time and how they will be monitored and documented.

3. Implementation schedule: Section I.A.3.d. of the Special Protections stipulates that any structural controls identified in the final Compliance Plan be operational within six years of the effective date. Section I.A.3.e. specifies that all dischargers must comply with the requirement that their discharges into the affected ASBS maintain natural ocean water quality within six years of the effective date.

The draft Compliance Plan lists March 20, 2019 as the date by which necessary structural controls shall be operational and by which all'discharges must be in compliance with the General Exception requirements. The 12-month extension that was granted by the State Water Board applies to the deadlines for the draft and final Compliance Plans. This extension does not apply to the March 20, 2018 deadline for necessary structural controls or compliance with the General Exception requirements. Please be aware that the correct date is March 20, 2018 and that this is the date that should be listed in the implementation schedule.

4. Exceedances in natural water quality: Section I.A.3.e. of the Special Protections requires that, if initial results of post-storm receiving water quality testing indicate levels higher than the 85th percentile threshold of reference water quality data and the prestorm receiving water levels, then the discharger must re-sample the receiving water pre- and post-storm.

The results for receiving water site ASBS-S02 indicate that exceedances in water quality were detected for multiple constituents during receiving water monitoring. Therefore,

ASBS-S02 must be re-sampled pre- and post-storm for an additional storm event. If after re-sampling the post-storm levels are still higher than the 85th percentile threshold of reference water quality data and pre-storm receiving water levels for any constituent, then natural ocean water quality is exceeded, and consequently an exceedance report must be submitted as stipulated in Section I.A.2.h of the Special Protections.

5. Ocean receiving water monitoring: Section IV.B.2.b. of the Special Protections requires that a minimum of three ocean receiving water samples must be collected during each storm season from each station, each from a separate storm. It further specifies that a minimum of one receiving water location shall be sampled in each ASBS per responsible party in that ASBS.

Due to participation in the Southern California Bight 2008 regional monitoring effort, monitoring requirements for the County of Los Angeles, the Los Angeles County Flood Control District, and the City of Malibu were limited to only one storm season. The data from the remaining storm season were included in the draft Compliance Plan and indicate that only one receiving water site (ASBS-S02) was sampled successfully for three storm events. The remaining two sites (ASBS-S01 and 24-BB-03R) were only successfully sampled pre- and post-storm during one storm event. Staff understands that the City of Malibu will continue wet weather monitoring into the 2014-2015 wet season and that this sampling may be performed before submittal of the final Compliance Plan. Additionally, receiving water site ASBS-S01 and its associated core discharge ASBS-016 must be sampled for two additional storm events, to account for the incomplete previous monitoring events.

Also, staff noticed that outfall 24-BB-01Z is included on the map and the outfall descriptions, yet there were no results presented for this outfall, even though the draft Compliance Plan states that it was successfully sampled during the February 28, 2014 storm event. Please include results from that sampling event in the final Compliance Plan.

Staff appreciates the efforts of the County of Los Angeles, the Los Angeles County Flood District, and the City of Malibu on the draft Compliance Plan and will continue to collaborate to resolve the comments mentioned in this letter as needed. Please submit the final Compliance Plan addressing these comments for approval by the State Water Board Executive Director by September 20, 2015.

For further questions pertaining to this subject matter, please contact Dr. Kimberly Tenggardjaja at (916) 341-5473 or <u>Kimberly.Tenggardjaja@waterboards.ca.gov</u> or Dr. Maria de la Paz Carpio-Obeso, Ocean Unit Chief, at (916) 341-5858 or <u>MarielaPaz.Carpio-Obeso@waterboards.ca.gov</u>.

Sincerely,

Victoria A. Whitney, Deputy Director

Division of Water Quality

cc: Mr. Jonathan Bishop

Chief Deputy Director State Water Resources Control Board 1001 I Street Sacramento, CA 95814

Ms. Marleigh Wood Office of Chief Counsel State Water Resources Control Board 1001 I Street Sacramento, CA 95814

Mr. Samuel Unger Executive Officer II Los Angeles Regional Water Quality Control Board 320 W. Fourth Street, Suite 200 Los Angeles, CA 90013

Exhibit J- Petitioners' Request to Appoint Separate Counsel dated August 18, 2016

Filed in Support of Petition of Natural Resources Defense Council and Los Angeles Waterkeeper for Review of Los Angeles Regional Water Quality Board's September 7 Vote to Take No Further Action to Review Executive Officer's Approval of the North Santa Monica Bay Enhanced Watershed Management Program Pursuant to the L.A. County MS4 Permit

2 3	ARTHUR PUGSLEY, Bar No. 252200 LOS ANGELES WATERKEEPER 120 Broadway, Suite 105 Santa Monica, CA 90401 (310) 394-6162	
4	DANIEL COOPER, Bar No. 153576 LAWYERS FOR CLEAN WATER, INC.	
5	1004A O'Reilly Avenue San Francisco, CA 94129	
6	(415) 440-6520	
7	Attorneys for LOS ANGELES	
8	WATERKEEPER	
9	BECKY HAYAT, Bar No. 293986	
10	NATURAL RESOURCES DEFENSE COUNCIL, II 1314 Second Street	NC.
11	Santa Monica, CA 90401 (310) 434-2300	
12	Attorney for NATURAL	
13	RESOURCES DEFENSE COUNCIL, INC.	
14		
15	STATE OF CAL	JFORNIA
16	REGIONAL WATER QUALITY CONTRO	L BOARD, LOS ANGELES REGION
17		
18	Request of Los Angeles Waterkeeper and NRDC) REQUEST TO APPOINT SEPARATE
19	for Appointment of Separate Counsel for Adjudicative and Prosecutorial/Advocacy) COUNSEL FOR ADJUDICATIVE) AND PROSECUTORIAL/
20	Functions at the September 8, 2016 Meeting at) ADVOCACY FUNCTIONS
21	which the Members of the Regional Board will Consider Whether to Review Petition) AND
22	Challenging Executive Officer Approval of North) POINTS AND AUTHORITIES IN SUPPORT THEREOF
23	Santa Monica Bay Enhanced Watershed Management Program Pursuant to the Los	}
24	Angeles County Municipal Separate Storm Sewer System Permit, NPDES Permit No. CAS004001;	}
25	Order No. R4-2012-0175 as amended by State	
26	Water Board Order WQ 2015-0075	
27		

Ш

I. INTRODUCTION

This Request seeks to ensure that the Los Angeles Regional Water Quality Control Board ("Regional Board") can fairly exercise its discretion, and be represented by counsel without conflicts or appearance of conflicts, in reviewing a regional water pollution control plan. To allow staff counsel to both advise and defend staff's approval, and represent the Regional Board in reviewing that approval, undermines the "neutral arbiter" function of the Regional Board and denies Petitioners a fair administrative hearing.

On May 19, 2016, Los Angeles Waterkeeper ("LAW") and the Natural Resources Defense Council ("NRDC") (collectively, "Petitioners") filed a Petition pursuant to California Water Code Section 13320 and 23 Cal. Code Regs. Section 2050 seeking review of the Regional Board's Executive Officer's April 19, 2016 approval of the North Santa Monica Bay ("NSMB") Enhanced Watershed Management Program ("EWMP") prepared by Los Angeles County, the Los Angeles County Flood Control District ("County"), and the City of Malibu ("Malibu") pursuant to the 2012 Los Angeles County Municipal Separate Storm Sewer System ("MS4") Permit (NPDES No. CAS 004001) ("MS4 Permit" or "Permit"). (See Exhibit A.)

Petitioners appealed the Executive Officer's approval because the EWMP fails to meet the requirements for stormwater discharges to Areas of Special Biological Significance ("ASBS"), and specifically ASBS 24, which runs from Laguna Point to Latigo Point. ASBS are subject to heightened standards of protection. Petitioners made four specific claims concerning the failure of the EWMP to comply with the MS4 Permit and the ASBS Exception:

- The NSMB EWMP fails to consider stormwater data for discharges to ASBS 24 generated by the Permittees;
- 2) The NSMB EWMP fails to consider non-stormwater discharge data for ASBS 24 generated by the Permittees;
- The NSMB EWMP fails to apply ASBS Exception standards to stormwater discharges to ASBS 24; and

4) The NSMB EWMP fails to apply the ASBS Exception's prohibition against nonstormwater discharges.

For these reasons, the Regional Board Executive Officer's approval of the NSMB EWMP was an abuse of discretion, inappropriate and improper, not based on substantial evidence, and contrary to law.

On July 19, 2016, the Los Angeles Regional Water Quality Control Board issued a Notice that it would consider whether to review the merits of the Petition at a meeting scheduled for September 8, 2016. (See Exhibit B.)

On July 26, 2016, LAW Staff Attorney Arthur Pugsley sent an e-mail to the Regional Board's Staff Attorney asking several questions regarding the September 8th meeting, including whether the Regional Board intended to retain separate counsel to assure legal advice to the Regional Board would reflect the possible conflict between advising the Regional Board regarding its adjudicatory function in deciding whether to review the merits of the Petition, and advancing legal arguments made in support of the advocacy function of defending the staff approval of the EWMP. (See Exhibit C.)

On July 29, 2016, Regional Board Staff Counsel Jennifer Fordyce in the Office of Chief Counsel responded to Mr. Pugsley's inquiries, and confirmed that the Regional Board had no intention of providing multiple counsel at the September 8th meeting. (See Exhibit D.) Specifically, Ms. Fordyce wrote:

There will not be separate legal counsel for the Board and for staff. There is no requirement that the Board separate functions in order for it to review its Executive Officer's action. As noted above, the Regional Board is not required to hold an evidentiary hearing and the proceeding(s) on the petition are not subject to Chapter 4.5 of the Administrative Procedure Act. Further, Regional Board staff will not have an investigative, prosecutorial, or advocacy role. Regional Board staff will be not be advocating or recommending the Board take a particular action. Like the proceeding on the Regional Board's review of the petition on the WMPs, Regional Board staff's role will be limited to explaining the basis for the Executive Officer's action to approve the EWMP. And Regional Board counsel will advise the Board on its various options. It is entirely up to the Board whether it

chooses to review the petition or not. Neither Regional Board staff nor counsel will be advocating one way or the other.

Thus, Ms. Fordyce asserts that she may properly represent both Regional Board staff and the Regional Board itself because:

- 1) The public forum before the Regional Board is a "meeting" rather than a hearing;
- 2) No evidentiary hearing is required to determine whether to review the EWMP, and thus the Administrative Procedures Act does not apply;
- 3) Regional Board staff will take no position on the Petition, instead merely "explaining" the basis for the Executive Officer's approval of the EWMP; and
- 4) Counsel will only "advise" the Regional Board on its options.

Ms. Fordyce also advised Mr. Pugsley that if Petitioners wished to object to the lack of proposed separation of staff attorney functions, objections should be lodged by August 18, 2016 to ensure that the objections could be addressed in the staff response to the Petition, which would be released by August 29, 2016. This request follows.

II. ARGUMENT

A. Petitioners' Due Process Rights are at Stake

Before the Board makes a decision on whether to review the Petition on the merits, it must assure that the Petitioners' due process rights are safeguarded. Doing so requires that the Board ensure counsel is free from actual or apparent conflicts. Counsel advising the Board in its adjudicatory capacity must be distinct and appropriately screened from counsel advising staff and advocating on behalf of that approval.

Due process requires a fair hearing before a neutral or unbiased decision-maker. Withrow v. Larkin, 421 U.S. 35, 46 (1975). Just as in a judicial proceeding, due process in an administrative hearing also demands an appearance of fairness and the absence of even a probability of outside influence on the adjudication. Nightlife Partners v. City of Beverly Hills, 108 Cal.App.4th 81 (2nd Dist. 2003). The "broad applicability of administrative hearings to the

10

11

12

13

14

15

16

17

18

19

20

21

22

23

24

25

26

various rights and responsibilities of citizens and businesses, and the undeniable public interest in fair hearings in the administrative adjudication arena, [require an assurance] that such hearings are fair." <u>Id.</u> at 90. Due process rights in administrative proceedings are violated when an agency's prosecutorial and adjudicative functions are combined. <u>Howitt v. Superior Court</u>, 3 Cal.App.4th 1575, 1585 (1992).

B. The Administrative Procedure Act Requires Separation of Adjudicative Functions from Advocacy/Prosecutorial Functions

California's Administrative Procedure Act (APA) states that "[t]he adjudicative function shall be separated from the investigative, prosecutorial, and advocacy functions within the agency". (Gov. Code § 11425.10(a)(4)). This provision serves as binding authority on state agencies such as the Regional Board. (Gov. Code § 11000(a)).

Here, at least a potential conflict arises by the failure to ensure separation of counsel's advocacy and adjudicative roles. The Regional Board delegated to staff the responsibility for approving the EWMPs pursuant to Permit section VI.C.4.d. with the possibility that the staff level approval could be appealed to the Regional Board (Permit section VI.A.6). Staff counsel for the Regional Board advises the Executive Officer and staff during the staff review and consultations leading to the EWMP approvals. Such advice is entirely appropriate and expected, especially in consideration of the importance of the EWMPs to the Regional Board's approach to implementing the MS4 Permit, and the large public expenditures required to implement the EWMPs. However, the appeal of the North Santa Monica Bay EWMP approval, or in fact an appeal to the Regional Board of any staff action, creates conflicts for counsel that must be addressed at the resulting hearing. Where staff counsel is advising staff on the merits of an approval, that staff counsel cannot also advise the Regional Board on whether a colorable issue exists with that same approval, warranting the Regional Board to potentially deny review of the Petition on the merits. The appearance of a conflict, and thus the appearance of unfairness in the Regional Board's quasiadjudicative proceeding, is clear. "The mental image comes to mind of a hearing in which [the agency's lawyer, while representing the agency,] raises an objection and then excuses himself from

28

27

counsel table to consult with the [hearing officer] as to whether the objection should be sustained." Howitt v. Superior Court, 3 Cal.App.4th 1575, 1581 (1992). Such an analogous risk is present here, where staff counsel has been given two tasks that potentially conflict. This potential conflict exists whether the Regional Board calls the September 8 proceedings a "meeting" or a "hearing" or any other term. (See Exhibit D.)

C. Due Process Requires Separation of Advocacy and Adjudicative Functions, and Courts Have Applied the APA Requirements in a Variety of Settings to Protect Due Process Rights

Assuming, arguendo, that the Office of Chief Counsel has correctly parsed the difference between a "meeting" versus a "hearing", the Regional Board must still nonetheless separate adjudicative and prosecutorial/advocacy functions at the September 8th proceedings, regardless of whether such separation is mandated by the Government Code. Due process requires such separation. Case law applying the APA in situations not expressly called out in the statute is instructive. Government Code Section 11425.10(a)(4) does not facially apply to local agencies, but California courts have extended the APA's separation of function requirements to local agencies, citing due process concerns. Case law regarding local agencies is thus highly instructive on how a court would likely interpret the responsibilities of the Regional Board even if the APA were persuasive, rather than binding, authority.

California courts have held that when counsel performs as an advocate in a given case, he or she is generally precluded from advising a decision-making body in the same case. Moreover, dual representation issues arising when the same lawyer acts as both advocate for and adviser to a decision maker do not disappear simply because different lawyers in the same office perform the two functions. See Howitt v. Superior Court, 3 Cal.App.4th 1575, 1586 (1992); Nightlife Partners v. City of Beverly Hills, 108 Cal.App.4th 81 (2nd Dist. 2003). Performance of both roles by the agency is appropriate only if there are assurances that the advisor for the decision maker is screened from any inappropriate contact with the advocate. Howitt v. Superior Court, 3 Cal.App.4th 1575, 1586 (1992). The agency has the burden of providing such assurances. Id.

The "meeting" to be held by the Regional Board similarly violates Petitioners' due process rights because of the conflation of advocacy and adjudicative functions in the same attorney. The September 8th meeting is a proceeding in which significant legal rights are at stake. Regional Board staff, advised by their counsel, will act as advocates for the decision made by the Executive Officer. (See Exhibit D ["Regional Board staff's role will be limited to explaining the basis for the Executive Officer's action to approve the EWMP"].) "Explaining the basis" for the decision necessarily implies defending the merits of the approval, especially as agency staff will make arguments, and possibly attempt to rebut the Petitioners' arguments, in the staff comments due by August 29th and/or at the September 8th proceedings. There would be a clear appearance of unfairness should the Board fail toseparate its prosecutorial and adjudicative functions, especially if the Regional Board decide to *not* review the Petition on the merits based on the advice of the same counsel for staff.

D. A Los Angeles County Superior Court Previously Remanded a State Board Decision Based Solely on the Lack of Separation of Counsel Functions in a Factually Analogous Case

Failure to separate advocacy and adjudicatory functions by itself can result in the invalidation of an administrative agency action. Los Angeles County et. al. v. State Water Resources Control Board, Los Angeles County Superior Court Case BS 122704, involved a challenge by Los Angeles County to MS4 Permit amendments related to bacterial standards. The County made a host of substantive claims, in addition to an APA/due process claim based on failure to separate advocacy and adjudicatory functions of counsel at the Regional Board hearing where the Order amending the Permit was approved. The Court issued a writ based solely on the lack of separation between counsel functions, relying on Nightlife Partners. The Court reasoned that "To allow an advocate for one party to also act as one party for the decision maker creates a substantial risk that the decision will be skewed." (See Exhibit E, p.8 L.22). As a result, regardless of how even-handed staff counsel might try to be when playing a dual role, the Regional Board will be biased "because it's getting advice from the same person that is arguing the case for one of the sides that is before the Board." (Id. At p. 9 L. 26.) Here, thanks to the delegated staff

approval followed by an appeal, the same counsel is potentially being asked to advise the Regional Board on whether the appeal of the EWMP has merit while also advising staff on defending that very same EWMP approval.

III. CONCLUSION

In conclusion, to ensure Petitioners' due process rights are not violated, the Regional Board must appoint separate counsel for the adjudicative and advocacy/prosecutorial functions at the September 8, 2016 meeting.

Dated: August 18, 2016

Daniel Cooper
Lawyers for Clean Water, Inc.
Attorney for Plaintiff Los Angeles Waterkeeper

Dated: August 18, 2016

NATURAL RESOURCES DEFENSE COUNCIL, INC.

Becky Hayat

Attorneys for NATURAL RESOURCES DEFENSE COUNCIL, INC.

Dated: August 18, 2016

LOS ANGELES WATERKEEPER

Tother S. Dupley

Attorney for LOS ANGELES WATERKEEPER

Arthur S. Pugsley

.10

REOUEST TO APPOINT SEPARATE COUNSEL

Exhibit K- Petition filed May 19, 2016 by Los Angeles Waterkeeper and Natural Resources Defense Counsel for Review of North Santa Monica Bay EWMP Approval

Filed in Support of Petition of Natural Resources Defense Council and Los Angeles Waterkeeper for Review of Los Angeles Regional Water Quality Board's September 7 Vote to Take No Further Action to Review Executive Officer's Approval of the North Santa Monica Bay Enhanced Watershed Management Program Pursuant to the L.A. County MS4 Permit

1	ARTHUR PUGSLEY, Bar No. 252200
2	LOS ANGELES WATERKEEPER 120 Broadway, Suite 105
3	Santa Monica, CA 90401
4	(310) 394-6162
5	DANIEL COOPER, Bar No. 153576 LAWYERS FOR CLEAN WATER, INC.
6	1004A O'Reilly Avenue
7	San Francisco, CA 94129 (415) 440-6520
8	Attorneys for LOS ANGELES
9	WATERKEEPER
10	BECKY HAYAT, Bar No. 293986 NATURAL RESOURCES DEFENSE COUNCIL, INC.
11	1314 Second Street
12	Santa Monica, CA 90401 (310) 434-2300
13	
14	Attorney for NATURAL RESOURCES DEFENSE COUNCIL, INC.
15	STATE OF CALIFORNIA
16	REGIONAL WATER QUALITY CONTROL BOARD, LOS ANGELES REGION AND
17	STATE WATER RESOURCES CONTROL BOARD
18	
19	Petition of Los Angeles Waterkeeper and NRDC for Review by the California Regional Water Ouality Control Board, Los Angeles Region, and Ouality Control Board, Los Angeles Region, and Ouality Control Board, Los Angeles Region, and
20	Quality Control Board, Los Angeles Region, and the State Water Resources Control Board, of the Output Description: Output Descri
21	Regional Board Executive Officer's Action to) MONICA BAY EWMP PURSUANT
22	Approve the North Santa Monica Bay Watershed Management Group's Enhanced Watershed TO THE L.A. COUNTY MS4 PERMIT TO THE L.A. COUNTY MS4 PERMIT
23	Management Program Pursuant to the Los Angeles County Municipal Separate Storm Sewer
24	System Permit, NPDES Permit No. CAS004001,
25	Order No. R4-2012-0175 as amended by State Water Board Order WQ 2015-0075
26	}
27)
28	Market Control of the
20	

Pursuant to Part VI.A.6 of the Los Angeles County Municipal Separate Storm Sewer System (MS4) Permit (Order No. R4-2012-0175) ("2012 MS4 Permit" or "Permit"), Los Angeles Waterkeeper ("LAW") and the Natural Resources Defense Council ("NRDC") (collectively "Petitioners") hereby petition the Los Angeles Regional Water Quality Control Board ("Regional Board") to review the Regional Board Executive Officer's action in approving the North Santa Monica Bay Watershed Management Group's ("County and Malibu") Enhanced Watershed Management Program (the "NSMB EWMP" or "EWMP") pursuant to the 2012 MS4 Permit. Additionally, in accordance with Section 13320 of the California Water Code and Section 2050 of Title 23 of the California Code of Regulations, Petitioners hereby petition the State Water Resources Control Board ("State Board") to review the Executive Officer's action to issue this approval.

The 2012 MS4 Permit regulates stormwater discharges from MS4s for Los Angeles County, the Los Angeles County Flood Control District, and 84 incorporated cities within Los Angeles County. The 2012 MS4 Permit is the fourth iteration of the MS4 permit for Los Angeles County. Unlike the prior 2001 Permit, the 2012 MS4 Permit provides Permittees the option of developing a Watershed Management Program or an Enhanced Watershed Management Program as an alternative mechanism to comply with permit requirements.

On April 19, 2016, the Executive Officer, on behalf of the Regional Board, approved the NSMB EWMP submitted by the County and Malibu. For reasons discussed below, Petitioners request that the Regional Board invalidate the Executive Officer's approval and remand the matter with instructions to staff to require compliance with Permit conditions. Absent such action by the Regional Board, Petitioners request that the State Board invalidate the Executive Officer's approval and remand the matter to the Regional Board with instructions to the Regional Board and its staff to require compliance with Permit conditions. The State Board has jurisdiction over this matter because the approval constitutes an abuse of discretion and was inappropriate and improper pursuant to Cal. Water Code §§ 13220 and 13330.

The North Santa Monica Bay Watershed Management Group is a group of MS4 Permittees consisting of the City of Malibu, the County of Los Angeles, and the Los Angeles County Flood Control District.

1	1. NAMES, ADDRESSES, TELEPHONE NUMBERS, AND E-MAIL ADDRESSES OF
2	1. NAMES, ADDRESSES, TELEPHONE NUMBERS, AND E-MAIL ADDRESSES OF THE PETITIONERS: Los Angeles Waterkeeper
3	120 Broadway, Suite 105
4	Santa Monica, CA 90401 Attention: Arthur Pugsley, Esq. (arthur@lawaterkeeper.org)
5	Melissa Kelly, Esq. (melissa@lawaterkeeper.org) (310) 394-6162
6	
7	Natural Resources Defense Council, Inc. 1314 Second Street
8	Santa Monica, CA 90401
9	Attention: Becky Hayat, Esq. (bhayat@nrdc.org) (310) 434-2300
10	2. THE SPECIFIC ACTION OR INACTION OF THE REGIONAL BOARD WHICH THI
11	STATE BOARD IS REQUESTED TO REVIEW AND A COPY OF ANY ORDER OR RESOLUTION OF THE REGIONAL BOARD WHICH IS REFERRED TO IN THE
12	PETITION:
13	Petitioners seek review of the Regional Board Executive Officer's action to approve the
14	NSMB EWMP pursuant to the 2012 MS4 Permit. A Copy of the Executive Officer's letter of
15	approval is attached as Exhibit D.
16 17	3. THE DATE ON WHICH THE REGIONAL BOARD ACTED OR REFUSED TO ACT OR ON WHICH THE REGIONAL BOARD WAS REQUESTED TO ACT:
18	April 19, 2016. (Ex. D.)
19	4. A FULL AND COMPLETE STATEMENT OF THE REASONS THE ACTION OR
20	FAILURE TO ACT WAS INAPPROPRIATE OR IMPROPER:
21	In approving the NSMB EWMP, the Executive Officer failed to act in accordance with
22	relevant governing law, acted inappropriately and improperly, and abused his discretion.
23	Specifically, but without limitation, the Executive Officer:
24	A. Improperly approved the NSMB EWMP despite its failure to comply with
25	the relevant terms of the MS4 Permit. (Ex. A.)
26	B. Improperly approved the NSMB EWMP despite its failure to comply with
27	the conditions of State Board Resolution No. 2012-0012 ("ASBS
28	Exception"). (Ex. F.)

C. Improperly approved the NSMB EWMP despite its failure to consider relevant, available ASBS stormwater and non-stormwater data and to comply with the ASBS Exception's prohibition against non-Stormwater discharges. (Ex. B.)

5. THE MANNER IN WHICH THE PETITIONERS ARE AGGRIEVED:

Petitioners are non-profit, environmental organizations that have a direct interest in protecting the quality of Los Angeles County's aquatic resources, including Santa Monica Bay, the portion of the Bay designated as an Area of Special Biological Significance between Laguna Point and Latigo Point ("ASBS 24"), and other Los Angeles area waters, as well as the health of beachgoers and other users. NRDC is a non-profit organization whose purpose is to safeguard the Earth: its people, its plants and animals, and the natural systems on which all life depends. NRDC represents approximately 70,100 members in California, approximately 14,029 of whom reside in Los Angeles County. LAW is a non-profit organization dedicated to the preservation, protection, and defense of the coastal and inland surface and ground waters of Los Angeles County from all sources of pollution and degradation. LAW represents approximately 3,000 members who live and/or recreate in and around the Los Angeles area.

Petitioners have members who regularly use and enjoy waters in the Los Angeles region that are affected by the discharges authorized by the 2012 MS4 Permit. Those members depend on clean water for a variety of sustenance-related, recreational, aesthetic, educational, and scientific purposes, including drinking, hiking, fishing, swimming, boating, wildlife observation, scientific research, photography, nature study, and aesthetic appreciation. Petitioners' members are impacted by polluted stormwater runoff and its resulting health impacts, particularly by beach closures that restrict the ability of residents and visitors in Los Angeles County to use the beach and local waters for recreation and other purposes.

Petitioners' members are aggrieved by the Executive Officer's action to approve the NSMB EWMP because such action is an obstruction to achieving the Permit's ultimate goal of meeting Water Quality Standards ("WQSs"), as required by the Clean Water Act and Porter-Cologne Water Quality Act. Specifically, the Executive Officer's failure to deny the NSMB

EWMP as required by the 2012 MS4 Permit has enormous consequences for Los Angeles County residents and Petitioners' members. The NSMB EWMP is unique in that its geographical scope includes ASBS 24, which requires special protection of species and/or biological communities. The California Water Quality Control Plan, Ocean Waters of California ("Ocean Plan") prohibits all discharge of waste to any ASBS, subject to narrow exceptions articulated in State Board Resolution No. 2012-0012. The County and Malibu applied for and were granted an ASBS exception in 2012, which requires them to abide by the ASBS Exception's conditions.

Unfortunately, the NSMB EWMP fails to protect ASBS 24 and to comply with the 2012 MS4 Permit and ASBS Exception. Monitoring data collected by the County and Malibu show exceedances of Ocean Plan Instantaneous Maximum Limits for ammonia, cadmium, chromium, copper, lead, nickel, zinc, and high concentrations of PAH, pyrethroids, and TSS at outfalls to the ASBS. Thus, approval of the NSMB EWMP will only lead to the continued degradation of water quality in ASBS 24. Both the Regional and State Board have defined the EWMP as the means by which compliance with WQSs is determined. By approving a clearly deficient EWMP, however, the Executive Officer is allowing Permittees to defer compliance with applicable WQSs, resulting in zero improvement in water quality for North Santa Monica Bay.

All of these documented facts demonstrate the considerable negative impact on Petitioners' members and the environment that continues today as a result of the Executive Officer's failure to comply with the terms of the 2012 MS4 Permit by approving the NSMB EWMP.

6. THE SPECIFIC ACTION BY THE REGIONAL OR STATE BOARD WHICH PETITIONERS REQUEST:

Petitioners seek an Order by the Regional Board or State Board that:

Invalidates the Executive Officer's approval of the NSMB EWMP and remands the matter to the Regional Board and its staff with instructions to revise the EWMP to bring it into compliance with the Los Angeles County Municipal Separate Storm Sewer Permit, Order No. R4-2012-0175, NPDES Permit No. CAS004001, and the requirements of State Board Resolution 2012-0012.

7. A STATEMENT IN SUPPORT OF LEGAL ISSUES RAISED IN THE PETITION:

See, Section 4, above. Petitioners have also enclosed a separate Memorandum of Points and Authorities in support of legal issues raised in this Petition.

1 8. A STATEMENT THAT THE PETITION HAS BEEN SENT TO THE APPROPRIATE REGIONAL BOARD AND TO THE DISCHARGERS, IF NOT THE PETITIONER: 2 3 A true and correct copy of this petition was delivered by electronic mail to the State Board, 4 Regional Board and the NSMB EWMP Permittees on May 19, 2016. A true and correct copy of 5 this petition was also mailed via First Class mail to the State Board, Regional Board, and the 6 NSMB EWMP Permittees on May 19, 2016. 7 A STATEMENT THAT THE SUBSTANTIVE ISSUES OR OBJECTIONS RAISED IN THE PETITION WERE RAISED BEFORE THE REGIONAL BOARD, OR AN 8 EXPLANATION OF WHY THE PETITIONER WAS NOT REQUIRED OR WAS UNABLE TO RAISE THESE SUBSTANTIVE ISSUES OR OBJECTIONS BEFORE 9 THE REGIONAL BOARD. 10 All of the substantive issues and objections raised herein were presented to the Regional 11 Board during the period for public comment on the draft EWMPs. Petitioners submitted written 12 comments regarding the NSMB EWMP on August 31, 2015. (Ex. C.) Petitioners presented 13 testimony before the Regional Board on the draft NSMB EWMP on November 5, 2015 and on the 14 revised EWMP on March 3, 2016. 15 16 17 18 Respectfully submitted via electronic mail and U.S. Mail, 19 Dated: May 19, 2016 LOS ANGELES WATERKEEPER 20 21 atthe S. Dupley 22 23 Arthur Pugsley 24 Attorney for LOS ANGELES WATERKEEPER

25

26

27

28

Dated: May 19, 2016

NATURAL RESOURCES DEFENSE COUNCIL, INC.

Becky Hayat

Attorney for NATURAL RESOURCES

DEFENSE COUNCIL, INC.

PROOF OF SERVICE

I am employed in the County of Los Angeles, State of California. I am over the age of 18 and not a party to the within action. My business address is: 1004 O'Reilly Ave, San Francisco, California 94129.

On May 19, 2016, I served the within documents described as PETITION FOR REVIEW OF LOS ANGELES REGIONAL WATER QUALITY CONTROL BOARD EXECUTIVE OFFICER'S ACTION TO APPROVE THE NORTH SANTA MONICA BAY ENHANCED WATERSHED MANAGEMENT PROGRAM PURSUANT TO THE L.A. COUNTY MS4 PERMIT and MEMORANDUM OF POINTS AND AUTHORITIES IN SUPPORT OF PETITION FOR REVIEW OF LOS ANGELES REGIONAL WATER QUALITY CONTROL BOARD EXECUTIVE OFFICER'S ACTION TO APPROVE THE NORTH SANTA MONICA BAY ENHANCED WATERSHED MANAGEMENT PROGRAM PURSUANT TO THE L.A. COUNTY MS4 PERMIT on the following interested parties in said action by submitting a true copy thereof via electronic mail to the email addresses below:

California Regional Water Quality Control Board, Los Angeles Region c/o Sam Unger Executive Officer samuel.unger@waterboards.ca.gov

Howard Gest Burhenn & Gest LLP 624 Grand Ave Suite 2200 Los Angeles, CA 90017 hgest@burhenngest.com

1

2

3

4

5

6

7

8

10

11

12

13

14

15

16

17

18

19

20

21

22

23

24

25

26

27

28

State Water Resources Control Board, Office of the Chief Counsel c/o Adrianna Crowl Staff Services Analyst waterqualitypetitions@waterboards.ca.gov

Eric Conard
Senior Associate County Counsel
648 Kenneth Hahn Hall of Administration
Los Angeles, CA 90012-2713
econard@counsel.lacounty.gov

1	
2	
3 4 5 6	
4	
5	
6	
7	
8	
9	
10	
11	
12	
13	
14	
15	
16	
17	
18	
19	
20	
21	
22	
23	
24	
25	
26	
27	
- 11	

Christi Hogin
Jenkins & Hogin
Manhattan Towers
1230 Rosecrans Suite 110
Manhattan Beach, CA 90266
chogin@localgovlaw.com
llanger@localgovlaw.com

Reva Feldman
City Manager
City of Malibu
23825 Stuart Ranch Road
Malibu CA 90265
RFeldman@malibucity.org

I declare under penalty of perjury under the laws of the State of California that the foregoing is true and correct.

Executed on May 19, 2016, at San Francisco, California.



Daniel Cooper

Exhibit L- Memorandum of Points and Authorities in Support of Petition Filed May 19, 2016

Filed in Support of Petition of Natural Resources Defense Council and Los Angeles Waterkeeper for Review of Los Angeles Regional Water Quality Board's September 7 Vote to Take No Further Action to Review Executive Officer's Approval of the North Santa Monica Bay Enhanced Watershed Management Program Pursuant to the L.A. County MS4 Permit

2 3	ARTHUR PUGSLEY, Bar No. 252200 LOS ANGELES WATERKEEPER 120 Broadway, Suite 105 Santa Monica, CA 90401 (310) 394-6162
4	DANIEL COOPER, Bar No. 153576 LAWYERS FOR CLEAN WATER, INC.
5	1004A O'Reilly Avenue San Francisco, CA 94129
6	(415) 440-6520
7 8	Attorneys for LOS ANGELES WATERKEEPER
9	BECKY HAYAT, Bar No. 293986
10	NATURAL RESOURCES DEFENSE COUNCIL, INC. 1314 Second Street
11	Santa Monica, CA 90401 (310) 434-2300
12	Attorney for NATURAL
13	RESOURCES DEFENSE COUNCIL, INC.
14	
15	STATE OF CALIFORNIA DECIONAL WATER OHALITY CONTROL BOARD LOS ANGELES DECION
15	REGIONAL WATER QUALITY CONTROL BOARD, LOS ANGELES REGION AND
	REGIONAL WATER QUALITY CONTROL BOARD, LOS ANGELES REGION
16	REGIONAL WATER QUALITY CONTROL BOARD, LOS ANGELES REGION AND
16 17	REGIONAL WATER QUALITY CONTROL BOARD, LOS ANGELES REGION AND STATE WATER RESOURCES CONTROL BOARD Petition of Los Angeles Waterkeeper and NRDC (MEMORANDUM OF POINTS AND AUTHORITIES IN SUPPORT OF
16 17 18	Petition of Los Angeles Waterkeeper and NRDC for Review by the State Water Resources Control Regional Page State Water Region Page State Water Region Page State
16 17 18 19	Petition of Los Angeles Waterkeeper and NRDC for Review by the State Water Resources Control Board of the Regional Board Executive Officer Approval of North Santa Monica Bay Enhanced REGIONAL WATER QUALITY CONTROL BOARD, LOS ANGELES REGIONAL WATER QUALITY CONTROL BOARD MEMORANDUM OF POINTS AND AUTHORITIES IN SUPPORT OF PETITION FOR REVIEW OF LOS ANGELES REGIONAL WATER QUALITY CONTROL BOARD
16 17 18 19 20	Petition of Los Angeles Waterkeeper and NRDC for Review by the State Water Resources Control Board of the Regional Board Executive Officer Approval of North Santa Monica Bay Enhanced Watershed Management Program Pursuant to the Los Angeles County Municipal Separate MEMORANDUM OF POINTS AND AUTHORITIES IN SUPPORT OF PETITION FOR REVIEW OF LOS ANGELES REGIONAL WATER QUALITY CONTROL BOARD EXECUTIVE OFFICER APPROVAL OF NORTH SANTATO THE LAST
16 17 18 19 20 21	Petition of Los Angeles Waterkeeper and NRDC for Review by the State Water Resources Control Board of the Regional Board Executive Officer Approval of North Santa Monica Bay Enhanced Watershed Management Program Pursuant to the REGIONAL WATER QUALITY CONTROL BOARD, LOS ANGELES REGIONAL WATER AND MEMORANDUM OF POINTS AND AUTHORITIES IN SUPPORT OF PETITION FOR REVIEW OF LOS ANGELES REGIONAL WATER QUALITY CONTROL BOARD EXECUTIVE OFFICER APPROVAL
16 17 18 19 20 21 22 23 24	Petition of Los Angeles Waterkeeper and NRDC for Review by the State Water Resources Control Board of the Regional Board Executive Officer Approval of North Santa Monica Bay Enhanced Watershed Management Program Pursuant to the Los Angeles County Municipal Separate Stormwater National Pollutant Discharge MEMORANDUM OF POINTS AND AUTHORITIES IN SUPPORT OF PETITION FOR REVIEW OF LOS ANGELES REGIONAL WATER QUALITY CONTROL BOARD EXECUTIVE OFFICER APPROVAL OF NORTH SANTA MONICA BAY EWMP PURSUANT TO THE L.A.
16 17 18 19 20 21 22 23 24 25	Petition of Los Angeles Waterkeeper and NRDC for Review by the State Water Resources Control Board of the Regional Board Executive Officer Approval of North Santa Monica Bay Enhanced Watershed Management Program Pursuant to the Los Angeles County Municipal Separate Stormwater National Pollutant Discharge Elimination System (NPDES) Permit, Order No. MEMORANDUM OF POINTS AND AUTHORITIES IN SUPPORT OF PETITION FOR REVIEW OF LOS ANGELES REGIONAL WATER QUALITY CONTROL BOARD EXECUTIVE OFFICER APPROVAL OF NORTH SANTA MONICA BAY EWMP PURSUANT TO THE L.A. COUNTY MS4 PERMIT
16 17 18 19 20 21 22 23 24 25 26	Petition of Los Angeles Waterkeeper and NRDC for Review by the State Water Resources Control Board of the Regional Board Executive Officer Approval of North Santa Monica Bay Enhanced Watershed Management Program Pursuant to the Los Angeles County Municipal Separate Stormwater National Pollutant Discharge Elimination System (NPDES) Permit, Order No. MEMORANDUM OF POINTS AND AUTHORITIES IN SUPPORT OF PETITION FOR REVIEW OF LOS ANGELES REGIONAL WATER QUALITY CONTROL BOARD EXECUTIVE OFFICER APPROVAL OF NORTH SANTA MONICA BAY EWMP PURSUANT TO THE L.A. COUNTY MS4 PERMIT
16 17 18 19 20 21 22 23 24 25	Petition of Los Angeles Waterkeeper and NRDC for Review by the State Water Resources Control Board of the Regional Board Executive Officer Approval of North Santa Monica Bay Enhanced Watershed Management Program Pursuant to the Los Angeles County Municipal Separate Stormwater National Pollutant Discharge Elimination System (NPDES) Permit, Order No. MEMORANDUM OF POINTS AND AUTHORITIES IN SUPPORT OF PETITION FOR REVIEW OF LOS ANGELES REGIONAL WATER QUALITY CONTROL BOARD EXECUTIVE OFFICER APPROVAL OF NORTH SANTA MONICA BAY EWMP PURSUANT TO THE L.A. COUNTY MS4 PERMIT

I. INTRODUCTION

This petition seeks review of the Los Angeles Regional Water Quality Control Board ("Regional Board") Executive Officer's April 19, 2016 approval of the North Santa Monica Bay ("NSMB") Enhanced Watershed Management Program ("EWMP") prepared by Los Angeles County, the Los Angeles County Flood Control District ("County"), and the City of Malibu ("Malibu") pursuant to the 2012 Los Angeles County Municipal Separate Storm Sewer System ("MS4") Permit (NPDES No. CAS 004001) ("MS4 Permit" or "Permit").

Petitioners' appeal is necessary because the EWMP fails to consider relevant stormwater and non-stormwater data, fails to apply the applicable standards to stormwater discharges, and fails to apply a prohibition on non-stormwater discharges. To protect important aquatic resources, permittees must fully comply with requirements of the EWMP development process and consider all available data. The NSMB EWMP requires particular attention, because it addresses discharges to the Laguna Point to Latigo Point Area of Special Biological Significance ("ASBS 24"). Areas of Special Biological Significance ("ASBS") are zones with special habitats, species or biological communities— coastal ecosystem jewels. Consequently, the California Water Quality Control Plan, Ocean Waters of California (State Water Resources Control Board, 2012) ("Ocean Plan") prohibits all discharge of waste to the ASBS—subject to a narrow exception via a State Board resolution—which authorizes discharges only under specific conditions ("ASBS Exception" or "Exception"). Yet the NSMB EWMP effectively ignores the requirements of the Ocean Plan and ASBS Exception for discharges to ASBS 24. The NSMB EWMP fails to protect ASBS 24 and to comply with the MS4 Permit and the ASBS Exception for at least four reasons:

- The NSMB EWMP fails to consider stormwater data for discharges to ASBS 24 generated by the Permittees;
- 2) The NSMB EWMP fails to consider non-stormwater discharge data for ASBS 24 generated by the Permittees;
- The NSMB EWMP fails to apply ASBS Exception standards to stormwater discharges to ASBS 24; and

4) The NSMB EWMP fails to apply the ASBS Exception's prohibition against non-stormwater discharges.

For these reasons, the Regional Board Executive Officer's approval of the NSMB EWMP was an abuse of discretion, inappropriate and improper, not based on substantial evidence, contrary to law, and therefore must be overturned.

II. REGULATORY BACKGROUND

A. LA County MS4 Permit and North Santa Monica Bay EWMP

Pursuant to the 2012 L.A. County MS4 Permit, the County and Malibu elected to comply with Permit requirements by developing and implementing an EWMP. In developing the EWMP, the Permit requires that the discharger conduct a Reasonable Assurance Analysis ("RAA"), which is a modeling exercise to identify Best Management Practices ("BMPs") sufficient to achieve compliance with applicable standards. The Permit states:

The objective of the RAA shall be to demonstrate the ability of Watershed Management Programs and EWMPs to ensure that Permittees' MS4 discharges achieve applicable water quality based effluent limitations and do not cause or contribute to exceedances of receiving water limitations.

MS4 Permit at 65 (Ex. A).

The Permit sets minimum standards for the RAA:

Permittees shall conduct a Reasonable Assurance Analysis for each water body-pollutant combination addressed by the Watershed Management Program. A Reasonable Assurance Analysis (RAA) shall be quantitative and performed using a peer-reviewed model in the public domain. Models to be considered for the RAA, without exclusion, are the Watershed Management Modeling System (WMMS), Hydrologic Simulation Program-FORTRAN (HSPF), and the Structural BMP Prioritization and Analysis Tool (SBPAT). The RAA shall commence with assembly of all available, relevant subwatershed data collected within the last 10 years, including land use and pollutant loading data, establishment of quality assurance/quality control (QA/QC) criteria, QA/QC checks of the data, and identification of the data set meeting the criteria for use in the analysis.

Id. at 65 (emphasis added).

In June 2015, the County and Malibu submitted a draft EWMP for the North Santa Monica Bay ("NSMB") watershed, which includes ASBS 24. The NSMB EWMP used no stormwater

discharge or receiving water sampling data, stating that "no MS4 discharge monitoring data were available at the time of this assessment." NSMB EWMP at 43 (Ex. B). Similarly, the RAA for dry weather discharges considers no data, and instead proposes a screening of outfalls for dry weather discharges to be completed by December of 2017, and starting 180 days later, for the dischargers to "strive to eliminate, divert, or treat significant non-stormwater discharges that are unauthorized and determined to be causing or contributing to RWL/WQBEL exceedances." *Id.* at 69. Finally, for all ocean discharges, the RAA and EWMP consider and apply the Santa Monica Bay Beaches Bacteria ("SMBBB") TMDL standards *only*, which does not offer the heightened protections necessary for ASBS 24 as the ASBS standards. *Id.* at ES-7.

On August 31, 2015, Petitioners commented on the draft EWMP, pointing out the failure to incorporate ASBS protections and the lack of consideration of existing and available monitoring data. LAWK/NRDC/HTB EWMP Comment Letter (August 31, 2015) at 19-20 (Ex. C). On April 7, 2016, the County and Malibu submitted a final EWMP. To address compliance with the Ocean Plan, and its standards and prohibitions for discharges to ASBS 24, the final EWMP merely states that its findings are consistent with a 2014 draft Compliance Plan for discharges to ASBS 24—also generated by the County and Malibu—which concludes that no additional measures are necessary to protect ASBS 24. NSMB EWMP at 6 (Ex. B). The ASBS Compliance Plan (discussed below) is attached to the NSMB EWMP as Appendix D. On April 19, 2016, the Regional Board Executive Officer approved the EWMP, but without addressing any of the ASBS-related deficiencies.

Regional Board NSMB EWMP Approval Letter (April 19, 2016) ("Regional Board Approval") (Ex. D). Specifically responding to Petitioners' comment that the NSMB EWMP fails to consider ASBS data or ASBS discharge standards, Regional Board staff wrote:

Finally, based on review of the draft EWMP, the Los Angeles Water Board determined that applicable water quality standards were referenced and appropriate monitoring data were reviewed, including those data presented in the ASBS Compliance Plan, which as noted above, is incorporated by reference into the revised EWMP.

Response to Written Comments, NSMBCW Draft EWMP, at 29-30 (Regional Board, May 12, 2016) ("Response to Comments") (Ex. E).

1

B. ASBS Exception

1. Required Incorporation of Exception Terms into NPDES Permits

State Water Resources Control Board Resolution No. 2012-0012 allows discharges of waste into the ASBS only where:

- a. The discharges are covered under an appropriate authorization to discharge waste to the ASBS, such as an NPDES permit and/or waste discharge requirements;
- b. The authorization incorporates all of the Special Protections, contained in Attachment B to this resolution, which are applicable to the discharge; and
- c. Only storm water and nonpoint source waste discharges by the applicants listed in Attachment A to this resolution are covered by this resolution. All other waste discharges to ASBS are prohibited, unless they are covered by a separate, applicable Ocean Plan exception.

Exception at 3 (Ex. F).

Thus, any NPDES permit, such as the 2012 LA County MS4 Permit, can authorize discharges to the ASBS *but only* where the ASBS Exception requirements are *incorporated* into the NPDES permit terms and requirements.

2. ASBS Exception Standards and Prohibitions

a. Stormwater

The ASBS Exception prohibits discharges of stormwater to the ASBS, unless in compliance with the requirements of the Exception. Specifically, discharge of stormwater is allowed only when:

The discharges:

- (i) Are essential for flood control or slope stability, including roof, landscape, road, and parking lot drainage;
- (ii) Are designed to prevent soil erosion;
- (iii) Occur only during wet weather;
- (iv) Are composed of only storm water runoff.

Discharges composed of storm water runoff shall not alter natural ocean water quality in an ASBS.

Exception at Att. B, A.I.E.

Thus, even where discharges to the ASBS fit into these narrow categories, discharges that alter natural ocean water quality in the ASBS are prohibited. The Exception requires sampling to

determine whether natural ocean water quality in the ASBS is being altered by the discharges:

If the initial results of post-storm receiving water quality testing indicate levels higher than the 85th percentile threshold of reference water quality data and the pre-storm receiving water levels, then the discharger must re-sample the receiving water pre- and post-storm. If after re-sampling the post-storm levels are still higher than the 85th percentile threshold of reference water quality data and the pre-storm receiving water levels, for any constituent, then natural ocean water quality is exceeded.

Exception at Att. B, B.3.E.

b. Non-Stormwater Discharges

The Exception does not allow non-stormwater discharges, except for six limited categories of dry weather discharges:

- 1) Discharges associated with emergency fire fighting operations.
- 2) Foundation and footing drains.
- 3) Water from crawl space or basement pumps.
- 4) Hillside dewatering.
- 5) Naturally occurring groundwater seepage via a storm drain.
- Non-anthropogenic flows from naturally occurring stream via a culvert or storm drain, as long as there are no contributions of anthropogenic runoff.

ASBS Exception at Att. B, I.A.1.e.

In all events, these authorized non-stormwater discharges cannot cause or contribute to violations of Ocean Plan objectives or contribute to alterations of natural ocean water quality. *Id.* Compliance with the non-stormwater prohibition was required immediately upon adoption of the ASBS Exception in 2012. *Id.* at Att. B, I.A.3.a.

3. ASBS Compliance Plan and Pollution Prevention Plan¹

The Exception provides six years to achieve compliance with the stormwater discharge prohibitions. Exception at Att. B, I.A.3.e. To implement pollution controls on this compliance schedule, the dischargers had to develop and submit a draft Compliance Plan ("CP") by September

¹ In their ASBS submissions, the County and Malibu inappropriately divided their plans into Compliance Plans (point source) and Pollution Prevention Plans (non-point source) based on pipe size (18 inches). While all pipes are point sources for purposes of the ASBS Exception and the Clean Water Act, for purposes of this Petition, the Compliance Plan and Pollution Prevention Plan are referred to collectively as "CP" or "Compliance Plan."

2013. *Id.* at Att. B, A.3.b. The CP must include a strategy to comply with all special conditions, including maintaining natural ocean water quality. *Id.* at Att. B, I.A.3.b; I.A.2, 2.d., and 2.g. The Exception specifically requires that the CP include:

BMPs to control storm water runoff discharges (at the end-of-pipe) during a design storm [that] shall be designed to achieve on average:

Table B Instantaneous Maximum Water Quality Objectives in Chapter II of the Ocean Plan; or

A 90% reduction in pollutant loading during storm events, for the applicant's total discharges.

Id. at Att. B, I.A.2.d.(1)-(2).

Where receiving water monitoring indicates that storm water runoff is causing or contributing to alteration of natural ocean water quality, the County and Malibu are required to submit an additional report within 30 days of receiving the results. Exception at Att. B, I.A.2.h. The report must:

- 1) identify the constituents in storm water altering natural water quality and the source of the constituents;
- 2) describe BMPs in place, proposed in SWMPs for future implementation, and any additional BMPs to prevent alteration of natural water quality; and
- 3) provide an implementation schedule.

Id. at Att. B, I.A.2.d.

The CP must describe a time schedule to implement structural controls to meet the special conditions, and ultimately be included in the County and Malibu's EWMP submitted pursuant to the MS4 Permit. Exception at Att. B, I.A.3.b. Further, a CP must "describe the measures by which all non-authorized non-storm water runoff (e.g., dry weather flows) has been eliminated." *Id.* at I.A.2.b. Dischargers were required to submit a final CP by September 2015, and where NPDES permits issued by Regional Boards authorize discharges to the ASBS, the draft and final CPs are subject to approval by the Executive Officer of the Regional Board, and incorporation into those NPDES permits. *Id.* at I.2.

4. LA County and Malibu Draft Compliance Plan Monitoring

a. Stormwater Discharge Data

After being granted a one-year extension based on the drought, the County and Malibu submitted a draft compliance plan in September 2014 ("Draft CP"). Draft CP, Cover Page (Ex. G.). A copy of the Draft CP is attached to the NSMB EWMP as Appendix D. The Draft CP includes some, but not all of the sampling required by the ASBS Exception. The Draft CP includes sampling to evaluate alteration of natural ocean water quality by discharges to ASBS 24 primarily at one location, S02. Samples at S02 were collected both at the discharge point of a 36 inch storm drain and in the receiving water at Escondido Beach. *Id.* at ES-4. A single discharge event in 2013 was sampled at S01, at a 60 inch storm drain at Zuma Beach. S02 was sampled during storm events on February 19 and March 8, 2013, and February 28, 2014. S01 was also sampled on February 28, 2014. *Id.* at 61-70.² Using the analysis required by the ASBS Exception, the Draft CP reports that stormwater discharges from S01 and S02 contributed to alteration of natural ocean water quality for selenium, total PAH, and mercury. *Id.* at 67-69.

The County and Malibu also conducted end of pipe monitoring in 2013 and early 2014 at 21 outfalls to the ASBS, with smaller outfall samples analyzed for a limited range of constituents. Draft CP at 71-75. In these samples, the County and Malibu reported repeated exceedances of Ocean Plan Instantaneous Maximum limits, including ammonia, cadmium, chromium, copper, lead, nickel, zinc, and high concentrations of PAH, pyrethroids, and TSS. *Id.* Further, the County and Malibu collected and submitted to the State Board end of pipe monitoring data in ASBS 24 as part of their original ASBS Exception application. This data also documented elevated concentrations of copper, chromium, and PAH, and the State Board confirmed exceedances of Ocean Plan standards of these parameters, as well as acute and chronic toxicity, in discharges to ASBS 24. *See Program Final Environmental Impact Report, Exception to the California Ocean Plan for ASBS Discharge Prohibition for Storm Water and Non-Point Source Discharges, with*

² This sampling scheme itself violates the Exception's monitoring requirement that three samples must be collected during "each storm season." *See* Exception Att. B. at IV.B.2.b. February 2013 and February 2014 are different storm seasons. *See also* Ex (SWRCB Comment letter)

EIS") at 212-228 (Ex. H).

Special Protections (State Water Resources Control Board, Feb 21, 2012) ("ASBS Exception

b. Non-Stormwater Discharge Data

Pursuant to ASBS Exception requirements, the County and Malibu conducted inspections for dry weather discharges during January, February, March and April of 2012, and February, March, May and July of 2013. Draft CP at 50-51, Table 3-3 and 3-4 (Ex F.). The County and Malibu inspected 13 outfalls, and observed dry weather discharges on 73³ occasions during these inspections, many of them repeat discharges. Some, but not all, of these discharges are characterized as "Hillside dewatering," or "Natural stream," but the plan provides no data to support these characterizations, nor does it categorize any of the discharges as permitted or unpermitted. The Draft CP also distinguishes, without basis, between discharges that land on the beach in ASBS 24, and those that flow to the surf line. *Id.* at 49. The Draft CP proposes no measures beyond existing outreach programs to address these continuing violations of the Exception and Ocean Plan standards—particularly the numerous dry weather flows that the plan reports as not reaching the "surf." *Id.* Finally, the Draft CP did not propose, and the County and Malibu have not reported any additional inspections or monitoring of dry weather discharges.

c. LA Waterkeeper and State Board Comments

Both citizen stakeholders and the State Board raised concerns about the Draft CP. In January 2015, LA Waterkeeper commented to the State Board on the deficiencies of the Draft CP, and sent courtesy copies to the County and Malibu. LAWK Draft Compliance Plan Comment Letter (January 13, 2015) ("LAWK Draft CP Comment") (Ex. I). On March 17, 2015, State Board staff commented on the Draft CP. State Board Draft Compliance Plan Comment Letter (March 17, 2015) ("State Board Draft CP Comment") (Ex. J). State Board staff noted alteration of Natural ocean water quality by ASBS discharges, and required additional sampling and a description of structural BMPs to abate the pollution. *Id.* at 1-2. Staff further noted that: the Draft CP's

³ This total includes non-stormwater discharges from 10 outfalls that the CP identifies as "ownership unknown." CP at 19.

distinction between non-stormwater discharges reaching surf and those not reaching surf was irrelevant, and that the Draft CP did not document that non-stormwater discharges would be eliminated, or how measures to eliminate discharges would be maintained over time. Staff required correction to both these gaps. *Id.* at 2-3. Finally, State Board staff required, consistent with the extended ASBS Exception deadline, submission of a Final CP containing the corrections by September 20, 2015. *Id.* at 3.

To date no Final CP has been approved by either the Regional Board or State Board. See NSMB EWMP at Appendix D; see also

http://www.waterboards.ca.gov/water_issues/programs/ocean/asbs_general_exception.shtml

II. STANDARD OF REVIEW

Petitioners seek State Board review under both the terms of the MS4 Permit (MS4 Permit at VI.A.6) and California Water Code § 13320, which states, "Upon finding that the action of the regional board, or the failure of the regional board to act, was inappropriate or improper, the state board may direct that the appropriate action be taken by the regional board, refer the matter to any other state agency having jurisdiction, take the appropriate action itself, or take any combination of those actions." In reviewing the Executive Officer's action pursuant to either the Permit process or Water Code § 13320, the Board must exercise its independent judgment as to whether the action was reasonable and in order to uphold the action, the Board must find that the action was based on substantial evidence. See State Water Resources Control Board, In the Matter of the Petition of Stinnes-Western Chemical Corporation, September 18, 1986, at 11.

Agency actions, such as approval of the EWMP, must be supported by findings. See Environmental Protection Information Center v. California Dept. of Forestry & Fire Protection (2008) 44 Cal. 4th 459, 520-521 ("EPIC") (citing Topanga Assn. for a Scenic Community v. County of Los Angeles, 11 Cal.3d at 518-522). The record supporting the decision "must set forth findings that bridge the analytical gap between the raw evidence and ultimate decision" to survive a challenge alleging an abuse of discretion. See Topanga, 11 Cal.3d at 514-516. Further, findings

must provide "the analytic route [it] traveled from evidence to action" to satisfy this requirement, so as to allow the reviewing court to satisfy its duty to "compare the evidence and ultimate decision to 'the findings." *Id.* at 515. "While the findings need not be 'extensive or detailed,' 'mere conclusory findings without reference to the record are inadequate." *AGUA*, 210 Cal.App.4th at 1281 (citing *EPIC*, 44 Cal.4th at 516-517). Thus, in reviewing the Executive Officer's approval of the EWMP, the Regional Board, State Board, and Court may not speculate as to the administrative agency's basis for decision. *Topanga*, 11 Cal.3d at 514-516.

III. ARGUMENT

A. The RAA and EWMP Fail to Consider Relevant, Available ASBS Stormwater Data

The MS4 Permit requires the County and Malibu to assemble all available, relevant subwatershed data collected within the last 10 years. MS4 Permit at 65. If those data meet QA/QC requirements, the County and Malibu must identify those data, and use them in the RAA. *Id.*

Since at least 2008, sampling data for metals, PAH, ammonia, and other pollutants have been submitted to the State Board for direct discharges to the ASBS. ASBS Exception EIS at 214. In 2007 through 2008, as part of the Exception application process, the County, Malibu, and State Board collected discharge and receiving water data in ASBS 24. This data included documented exceedances of Ocean Plan standards for chromium and copper. *Id.* at 200-208. In 2013 and 2014, the County and Malibu also sampled 21 MS4 outfalls to the ASBS. Draft CP at 73-75. The County and Malibu reported to the State Board repeated exceedances of Ocean Plan Instantaneous Maximum limits, including ammonia, cadmium, chromium, copper, lead, nickel, zinc, and high concentrations of PAH, pyrethroids, and TSS. *Id.*

Yet despite readily available and highly relevant data in the County's, Malibu's and State Board's files, and the 2013 and 2014 stormwater data attached to the NSMB EWMP itself as an appendix, the EWMP states:

Stormwater and non-stormwater discharges have not yet been characterized within the

NSMBCW EWMP Area. No MS4 discharge monitoring data were available at the time of this assessment, but discharge characterization will occur as part of the implementation of the CIMP. Since outfall monitoring data from the CIMP were not available at the time of EWMP development, information from regional MS4 land use studies (eg. Los Angeles County, 2000) and/or TMDL technical reports were used in Section 2.2 for the water body prioritization.

NSMB EWMP at 43.

Thus, rather than collecting all of the available and relevant data – or even considering data that the County and Malibu themselves collected and attached to the EWMP – and including those data in the RAA as required by the MS4 Permit, the EWMP simply denies that any such data exist. Instead, the EWMP uses generalized land use data to conduct the RAA. *Id.* Itself a violation of Permit requirements, this self-acknowledged refusal to consider available and highly relevant data not only violates permit requirements but significantly undermines the ability of the RAA and EWMP to protect ASBS 24.

Petitioners pointed out the failure to consider relevant and available data in the RAA and EWMP to Regional Board staff in August 2015—yet the Regional Board Executive Officer approved the NSMB EWMP without addressing the issue. In the subsequently issued Response to Comments, Regional Board staff assert that appropriate data "were reviewed," and the data contained in the ASBS CP were "incorporated by reference" into the NSMB EWMP. Response to Comments at 30 (Ex. E). The express language of the NSMB EWMP itself that *no* stormwater or receiving water data for ASBS 24 were considered in the EWMP assessment directly contradicts the staff claim; moreover, a simple review of the RAA reveals that the data were not considered. NSMB EWMP at 43. Attachment of the CP as an appendix to the NSMB EWMP, and "incorporation by reference," is not equivalent to consideration of relevant and available data—particularly when the NSMB EWMP states that no such consideration took place. Further, Regional Board staff can point to no evidence in the EWMP or anywhere else that all the discharge and receiving water data for ASBS 24 referenced in the ASBS Exception EIS were considered as part of the NSMB EWMP. Regional Board staff's "mere conclusory findings without reference to the record," both contradict the NSMB EWMP itself and fail to provide "the analytic route

traveled from evidence to action." (AGUA, 210 Cal.App.4th at 1281 (citing EPIC, 44 Cal.4th at 516-517).) The Executive Officer is bound by the unambiguous language of the EWMP when considering whether to approve the document, and cannot rely on counterfactual post hoc assertions that the EWMP considered data that the EWMP itself clearly states that it did not consider. The self-serving statement in the Response to Comments that the EWMP included review of relevant data is blatantly contradicted by the record and thus entitled to no weight. (See, for example, Scott v. Harris (2007) 550 U.S. 372, 380 [reversible error to rely on "utterly discredited" assertions].) As such, the Executive Officer acted inappropriately and improperly in approving the NSMB EWMP as the decision was clearly not based on substantial evidence.

B. The RAA and EWMP Fail to Consider ASBS Non-Stormwater Data

As noted above, as part of the ASBS Draft CP monitoring program, the County and Malibu conducted inspections for dry weather discharges during January, February, March and April of 2012, and February, March, May and July of 2013 at outfalls to ASBS 24. Draft CP at 50-51, Table 3-3 and 3-4. The County inspected 13 outfalls, and observed dry weather discharges on 73 occasions during these inspections, many of them repeat discharges. The Draft CP containing these dry weather inspection data was attached as an appendix to the NSMB EWMP.

Despite the considerable effort expended by the County and Malibu on its ASBS dry weather discharge inspections, the NSMB EWMP nowhere mentions or considers the data submitted by the County and Malibu in the Draft CP. In fact, rather than using these data to inform the non-stormwater discharge program, the EWMP proposes to essentially repeat the process conducted pursuant to the ASBS Exception. NSMB EWMP at 65-69. The EWMP proposes to complete its initial screening and source identification of non-stormwater discharges by December 28, 2017, to begin monitoring of those outfalls within 90 days of completion of the screening, and to strive to take some action 180 days thereafter. Thus, the NSMB EWMP proposes to delay implementation of any BMPs to address non-stormwater discharges until September 2018 at the soonest—six years after the Exception and the 2012 LA County MS4 Permit were adopted, five years after the County and Malibu submitted data documenting non-stormwater discharges to the

I

 ASBS, and more than two years from now.

The failure of the NSMB EWMP to consider the available and relevant data generated by their own non-stormwater discharge survey violates the requirements of the MS4 Permit, creates unnecessary and harmful delays in program implementation, and wastes public resources by using data collection for delay rather than to inform decision-making. Regional Board staff's conclusory statement in the Response to Comments that appropriate data were considered is contradicted by the NSMB EWMP itself, which considered no existing non-stormwater field data in its analysis. In approving the NSMB EWMP, the Executive Officer acted inappropriately and improperly, and that approval must be overturned.

C. The RAA and EWMP Fail to Utilize Applicable ASBS Stormwater Standards

The 2012 LA County MS4 Permit requires that EWMPs "[p]rovide for meeting water quality standards and other CWA obligations by utilizing provisions in the CWA and its implementing regulations, policies and guidance." MS4 Permit at 49; see also 24 ("Pursuant to California Water Code Section 13263(a) the requirements of this Order implement the Ocean Plan."). Further, the ASBS Exception allows discharges to the ASBS only where the special protections of the ASBS Exception are incorporated into the authorizing NPDES Permit. Exception at 3.

For the portion of the NSMB EWMP applicable to ASBS 24, the Ocean Plan standards for stormwater discharges are those set out in the ASBS Exception. They are:

Prohibition of Alteration of Natural Water Quality--post-storm receiving water quality with levels higher than the 85th percentile threshold of reference water quality data and the pre-storm receiving water levels. Exception at Att. B, B.3.E; and

For CP (incorporation into EWMP, successor to SWMP, mandatory) BMPs sufficient to meet Table B Instantaneous Maximum Water Quality Objectives in Chapter II of the Ocean Plan; *Id.* at I.A.2.d; or

For CP (incorporation into EWMP, successor to SWMP, mandatory) BMPs sufficient to achieve a 90% reduction in pollutant loading during storm events, for the applicant's total discharges. *Id.*

Ocean samples collected by the County and Malibu for the Draft CP confirm that the County and Malibu ASBS stormwater discharges alter natural ocean water quality for at least selenium, total PAH, and mercury. Draft CP at 71-75. Further, outfall samples collected by the County and Malibu demonstrate exceedances of Ocean Plan Chapter II limits for ammonia, cadmium, chromium, copper, lead, nickel, zinc, and high concentrations of PAH, pyrethroids, TSS. *Id.* at 71-75; ASBS Exception EIS at 212-228. Given these documented exceedences, the RAA and resulting NSMB EWMP must consider and apply ASBS Exception standards in order to address these discharges, and to comply with the requirements of the MS4 Permit.

Yet the NSMB EWMP nowhere references any of these ASBS standards. In fact, for discharges to the ASBS beaches, the RAA considers and applies the SMBBB TMDL standards only. NSMB EWMP at ES-7. SMBBB TMDL standards limit indicator bacteria in the surf zone, apply to all Santa Monica Bay beaches, and are based on an exceedance day determination. While important for public health, the SMBBB TMDL does not achieve the heightened protections required for ASBS – and fails to address the myriad additional pollutants (like metals) being discharged to the ASBS in excess of background levels. Without consideration of these standards in the RAA, the RAA and NSMB EWMP cannot ensure compliance with the Ocean Plan and Exception ASBS standards, nor can BMPs be developed that achieve required compliance. Because the EWMP fails to incorporate the proper standards from the ASBS Exception, there can be no reasonable assurance that the EWMP will meet those standards. And by failing to consider those standards, the EWMP violates the requirements of the MS4 Permit. Moreover, by failing to incorporate those standards into the analysis and resulting program, the EWMP also violates the requirements of the ASBS Exception.

Apparently in response to Petitioner's comments pointing to the lack of ASBS Exception protections, the final NSMB EWMP includes a reference to the Draft CP, and attaches the Draft CP as Appendix D. The EWMP defers to the analysis in the Draft CP, which concluded that no structural BMPs were required. The EWMP's deferral to the Draft CP fails to meet the requirements of the MS4 Permit and the ASBS Exception for at least three reasons: 1) the Draft

4 5

6

7 8

10

9

11 12

13

14 15

16 17

18 19

20 21

22 23

24 25

26 27

28

CP is a draft document, and to date, no Final CP has approved by the State or Regional Board; 2) the Draft CP failed to conduct all required sampling, to propose measures to prevent alteration of natural ocean water quality, or to prevent non-stormwater discharges—failures noted by State Board staff; and 3) the MS4 Permit and the ASBS Exception require incorporation of ASBS Exception standards into any NPDES Permit terms independent of the CP.

Because the NSMB EWMP fails to apply ASBS Exception protections, it violates the MS4 Permit and the ASBS Exception, and the Regional Board Executive Officer's approval of the NSMB EWMP was an abuse of discretion, inappropriate and improper, not based on substantial evidence, contrary to law, , and thus should be overturned.

D. The RAA and EWMP Fail to Utilize Applicable ASBS Non-Stormwater Standards

The ASBS Exception imposes a prohibition on non-stormwater discharges to ASBS, with certain limited exceptions for firefighting and natural sources. Exception at Att. B, I.A.I.e. No matter what the source, non-stormwater discharges cannot cause or contribute to violations of Ocean Plan objectives or contribute to alterations of natural ocean water quality. Id.

The EWMP proposes a "semi-quantitative conceptual model" to evaluate non-storm water discharges, using a four part test. NSMB EWMP at 63. Any one of the four elements would establish compliance with the MS4 Permit's qualified dry weather discharge prohibition. Id. at 64-65. As an initial matter, the EWMP screening is inconsistent with the ASBS Exception's dry weather discharge prohibition, and would permit non-stormwater discharges beyond the six limited categories set out in the ASBS Exception. Compare ASBS Exception, Att. B. at I.A.e. and NSMB EWMP at 66-69.

Further, element three of the EWMP methodology states:

For the Santa Monica Bay Beaches Bacteria TMDL compliance monitoring locations, if the allowed summer-dry and winter-dry singles sample exceedance days have been achieved for four out of the past five years and the last two years, then the existing water quality conditions at this compliance monitoring location are acceptable, and reasonable assurance is demonstrated. Id. at 69.

1 As noted above, while the SMBBB TMDL provides important beach standards, it is not equivalent 2 3 4 5 6 7 8 9 10

11

12

13

14

15

16

17

18

to ASBS protection. In addition, the evaluation in the EWMP fails to even require strict SMBBB TMDL compliance because the EWMP methodology allows additional exceedances to be deemed acceptable. Finally, the EWMP ultimately commits the County and Malibu only to "strive to eliminate, divert, or treat significant non-stormwater discharges that are unauthorized and determined to be causing or contributing to RWL/WQBEL exceedances"—a standard falling far short of the Exception's prohibition on non-stormwater discharges. Id. at 69. Again, the Executive Officer's approval of the EWMP without application of the ASBS Exception prohibition on nonstormwater discharges was inappropriate and improper, and not based on substantial evidence. It must therefore be overturned.

IV. REQUEST FOR RELIEF

Petitioners seek an order by the Regional Board to invalidate the Regional Board Executive Officer's April 19, 2016 final approval of the NSMB EWMP, and an order remanding the matter to the Regional Board with instructions for staff to require compliance with Permit requirements. Further, should the Regional Board deny Petitioners' request, Petitioners seek an order by the State Board to invalidate the Regional Board's Executive Officer's April 19, 2016 final approval of the NSMB EWMP, any approval by the Regional Board thereof, and an order remanding the matter to the Regional Board with instructions for staff to require compliance with Permit requirements.

19

20

Respectfully submitted,

Dated: May, 19, 2016

21

22

23

24

25 26

27

Daniel Cooper

Lawyers for Clean Water, Inc.

Attorney for Plaintiff Los Angeles Waterkeeper

28

1	
2	
3	
4	
5	
6	
7	
8	
9	
10	
11	
12	
13	
14	
15	1
16	
17	
18	l
19	
20	
21	
22	
23	
24	
25	
26	
27	

Dated: May 19, 2016

Dated: May 19, 2016

NATURAL RESOURCES DEFENSE COUNCIL, INC.

Bookyllaget

Becky Hayat

Attorneys for NATURAL RESOURCES DEFENSE COUNCIL, INC.

LOS ANGELES WATERKEEPER

Tither S. Dugsley

Arthur S. Pugsley

Attorney for LOS ANGELES WATERKEEPER

Exhibit M- Regional Board Notice Regarding September 8 "Meeting" Regarding May 19 Petition

Filed in Support of Petition of Natural Resources Defense Council and Los Angeles Waterkeeper for Review of Los Angeles Regional Water Quality Board's September 7 Vote to Take No Further Action to Review Executive Officer's Approval of the North Santa Monica Bay Enhanced Watershed Management Program Pursuant to the L.A. County MS4 Permit





Los Angeles Regional Water Quality Control Board

NOTICE OF OPPORTUNITY TO RESPOND TO PETITION AND NOTICE OF PUBLIC MEETING

CONSIDERATION OF PETITION FOR REVIEW OF THE LOS ANGELES REGIONAL WATER QUALITY CONTROL BOARD EXECUTIVE OFFICER'S ACTION TO APPROVE THE NORTH SANTA MONICA BAY ENHANCED WATERSHED MANAGEMENT PROGRAM PURSUANT TO THE LOS ANGELES COUNTY MUNICIPAL SEPARATE STORM SEWER SYSTEM (MS4) PERMIT

(ORDER NO. R4-2012-0175; NPDES PERMIT NO. CAS004001)

NOTICE IS HEREBY GIVEN THAT the Los Angeles Regional Water Quality Control Board (Los Angeles Water Board or Board) will hold a public meeting to consider a petition for review of the Los Angeles Water Board Executive Officer's approval of the North Santa Monica Bay Enhanced Watershed Management Program (North Santa Monica Bay EWMP or NSMB EWMP) pursuant to the Los Angeles County MS4 Permit (Order No. R4-2012-0175). By this notice, the Los Angeles Water Board is also providing an opportunity for Permittees and interested persons to submit written responses to the petition prior to the meeting.

I. BACKGROUND

On November 8, 2012, the Los Angeles Water Board adopted Order No. R4-2012-0175, Waste Discharge Requirements for Municipal Separate Storm Sewer System (MS4) Discharges within the Coastal Watersheds of Los Angeles County, except those Discharges Originating from the City of Long Beach MS4 (hereafter, Los Angeles County MS4 Permit or Permit). Part VI.C of the Permit allows Permittees the option to develop, either individually or as part of a group, either a Watershed Management Program (WMP) or an Enhanced Watershed Management Program (EWMP) to implement permit requirements on a watershed scale through customized strategies, control measures, and best management practices (BMPs). Development of a WMP or EWMP is voluntary and allows a Permittee to address the highest watershed priorities, including complying with the requirements of Part V.A (Receiving Water Limitations) and Part VI.E and Attachments L through R (Total Maximum Daily Load Provisions), by customizing the control measures in Parts III.A (Prohibitions — Non-Storm Water Discharges) and VI.D (Minimum Control Measures), except the Planning and Land Development Program.

Pursuant to Part VI.C.4.c.iv of the Los Angeles County MS4 Permit, the City of Malibu (Malibu), the County of Los Angeles (County), and the Los Angeles County Flood Control District (LACFCD) (collectively, Permittees) submitted a draft EWMP for the North Santa Monica Bay Coastal Watersheds to the Los Angeles Water Board on June 29, 2015 for review. The Board then provided a 61-day public review and written comment period on the draft EWMP. On July 9, 2015 and November 5, 2015, the Board held workshops at its regularly scheduled Board meetings and provided an opportunity for oral comments on the draft North Santa Monica Bay EWMP, along with the other draft EWMPs submitted to the Board. Thereafter, in consideration of written and oral comments made by interested persons, the Board sent a comment letter to

the Permittees providing comments on the draft North Santa Monica Bay EWMP, identified the revisions that needed to be addressed prior to the Board's approval of the EWMP, and directed the Permittees to submit a revised draft EWMP addressing the Board's comments by January 19, 2016 for Board review. Both before and after submittal of the revised draft EWMP, Board staff participated in meetings, phone calls, and email exchanges with Permittees and interested persons. The Board held a third public workshop on March 3, 2016 for Permittees and interested persons to discuss the revised draft North Santa Monica Bay EWMP, along with the other revised draft EWMPs, with the Board's Executive Officer, Board members, and staff. Part VI.C.4.c of the Permit required that the Board or the Board's Executive Officer on behalf of the Board approve or deny the revised draft EWMP within 3 months of its submittal. On April 19, 2016, the Los Angeles Water Board's Executive Officer, on behalf of the Board, approved the North Santa Monica Bay EWMP pursuant to the Los Angeles County MS4 Permit.

Part VI.A.6 of the Los Angeles County MS4 Permit provides that any Permittee or interested person may request review by the Los Angeles Water Board of any formal determination or approval made by the Executive Officer pursuant to the Permit. A Permittee or interested person may request such review by the Los Angeles Water Board upon petition within 30 days of the notification of such decision to the Permittee(s) and interested parties on file at the Board. It is at the Los Angeles Water Board's discretion whether to review a petition and, if so, how to resolve it.

On May 19, 2016, pursuant to Part VI.A.6 of the Los Angeles County MS4 Permit, Los Angeles Waterkeeper and Natural Resources Defense Council (NRDC) (collectively, Petitioners) submitted to the Los Angeles Water Board a "Petition for Review of Los Angeles Regional Water Quality Control Board Executive Officer's Action to Approve the North Santa Monica Bay EWMP Pursuant to the L.A. County MS4 Permit." The Petitioners allege that the Executive Officer improperly approved the NSMB EWMP despite its failure to: 1) comply with the relevant terms of the Los Angeles County MS4 Permit; 2) comply with the conditions of State Water Resources Control Board (State Water Board) Resolution No. 2012-0012 pertaining to exceptions to the California Ocean Plan for discharges into the Laguna Point to Latigo Point Area of Special Biological Significance ("ASBS Exception")²; and 3) consider relevant available ASBS stormwater and non-stormwater data and to comply with the ASBS Exception's prohibition against non-stormwater discharges. The Petitioners request that the Los Angeles Water Board invalidate the Executive Officer's approval of the NSMB EWMP and direct its staff to revise the EWMP to comply with the Los Angeles County MS4 Permit and State Water Board Resolution No. 2012-0012.

¹ The petition filed by Los Angeles Waterkeeper and NRDC indicates that it also serves as a petition to the State Water Resources Control Board (State Water Board) pursuant to Water Code section 13320.

² The California Ocean Plan prohibits the discharge of waste to designated Areas of Special Biological Significance (ASBS). ASBSs are designated by the State Water Board as ocean areas requiring protection of species or biological communities to the extent that alteration of natural water quality is undesirable. One ASBS is the Laguna Point to Latigo Point ASBS (ASBS Index No. 24), which is the largest of the mainland ASBS in Southern California.

The Ocean Plan authorizes the State Water Board to grant an exception to Ocean Plan provisions where the State Water Board determines that the exception will not compromise protection of ocean waters for beneficial uses and the public interest will be served. In Resolution No. 2012-0012, the State Water Board approved, subject to specific conditions, certain exceptions to the California Ocean Plan's prohibition against waste discharges to ASBS, including discharges of stormwater by Malibu, the County, and LACFCD for the Laguna Point to Latigo Point ASBS.

³ Absent such action by the Los Angeles Water Board, the Petitioners seek "an order by the State Board to invalidate the Regional Board Executive Officer's April 19, 2016 final approval of the NSMB EWMP, any approval by the Regional Board thereof, and an order remanding the matter to the Regional Board with instructions for staff to require compliance with Permit requirements."

The Los Angeles Water Board will hold a public meeting to consider the petition for review of the Executive Officer's action. Such consideration includes whether the Los Angeles Water Board will review the petition or not. The Los Angeles Water Board may either: 1) decide to review the petition on its merits or 2) decide not to review the petition. If the Los Angeles Water Board decides to review the petition on its merits, it will do so at a subsequent publicly-noticed meeting. If the Los Angeles Water Board decides not to review the petition, there will be no further Board proceedings on the petition.

II. DATE AND LOCATION OF MEETING

The Los Angeles Water Board is scheduled to consider the petition at its regularly scheduled meeting on:

Date:

September 8, 2016

Time:

9:00 a.m.

Place:

Metropolitan Water District of Southern California (Board Room)

700 North Alameda Street Los Angeles, CA 90012

Please check the Board's website (http://www.waterboards.ca.gov/losangeles/) for the most upto-date public meeting date and location as they are subject to change. If there is not a quorum on the scheduled date of the public meeting, all items will be automatically continued to the next scheduled meeting. A continuance of this item will not automatically extend any deadlines set forth herein.

Any person desiring to receive future public notices regarding this matter must sign up for the Lyris e-mail list. To sign up for the Lyris list, access the E-mail List Subscription form, check the box for "Storm Water – Los Angeles County MS4," and fill in the required information. The subscription form is available at:

http://www.waterboards.ca.gov/resources/email subscriptions/reg4 subscribe.shtml

III. AVAILABILITY OF DOCUMENTS

The petition, as well as documents associated with the development and approval of the North Santa Monica Bay EWMP, is posted on the Los Angeles Water Board's website at:

http://www.waterboards.ca.gov/losangeles/water_issues/programs/stormwater/municipal/waters hed_management/index.shtml

http://www.waterboards.ca.gov/losangeles/water_issues/programs/stormwater/municipal/waters hed_management/santa_monica/north_santamonicabay/index.shtml.

Documents associated with the development and approval of the NSMB EWMP include the following: July 9, 2015 Draft Enhanced Watershed Management Program Presentation, draft Enhanced Watershed Management Program, Review of draft Enhanced Watershed Management Program, Revised Enhanced Watershed Management Program, Permittee Response to Comments, March 3, 2016 Public Workshop Revised EWMP Presentation, 2nd Revised Enhanced Watershed Management Program with Permittee Response to Comments, 3rd Revised Enhanced Watershed Management Program, and Approval of the Enhanced Watershed Management Program.

Public comments on the draft EWMP and responses to public comments are posted at: http://www.waterboards.ca.gov/losangeles/water issues/programs/stormwater/municipal/waters hed management/comments/9-3-2015/index.shtml.

These documents are also available for inspection and copying between the hours of 8:00 a.m. and 4:30 p.m. at the following address:

California Regional Water Quality Control Board Los Angeles Region 320 West 4th Street, Suite 200 Los Angeles, CA 90013

Arrangements for file review and/or obtaining copies of these documents may be made by calling the Los Angeles Water Board at (213) 576-6789. Appointments are encouraged so the documents can be readily available upon arrival. Responses to the petition and other subsequent relevant documents will be available online as they are generated.

IV. OPPORTUNITY TO SUBMIT WRITTEN RESPONSE TO PETITION FOR REVIEW BY LOS ANGELES WATER BOARD

Permittees and other interested persons may submit written responses to the petition for review by the Los Angeles Water Board. Responses may address the merits of the petition, as well as whether the Los Angeles Water Board should review the petition. Petitioners may not submit a response to their own petition.

To be evaluated by Los Angeles Water Board staff, included in the Los Angeles Water Board's agenda binder, and fully considered by the Los Angeles Water Board members in advance of the meeting, all written responses must be submitted to the Los Angeles Water Board, as provided in Section VII below, and received at the Los Angeles Water Board office by 5:00 pm on August 18, 2016. Written comments should be submitted electronically, preferably as a PDF file with optical character recognition.

Permittees and interested persons should not include with their responses copies of documents that are already posted on the Los Angeles Water Board's website. The Los Angeles Water Board, however, does encourage reference and citation to such documents, including applicable sections.

V. EX PARTE COMMUNICATIONS PROHIBITED

This matter is subject to the prohibition on ex parte communications. An ex parte communication is a communication to a Los Angeles Water Board member from any person, about a pending matter, that occurs in the absence of other parties and without notice and opportunity for the parties to respond. Therefore, Petitioners, Permittees, and other interested persons may not communicate with Los Angeles Water Board members regarding the petition, or subject matter thereof, except through submission of timely written responses and during the meeting described in this notice.

VI. MEETING PROCESS AND PROCEDURES

The Los Angeles Water Board's consideration of the petition at its scheduled meeting will generally be conducted in the following order:

Administration of oath to persons who intend to testify Los Angeles Water Board staff presentation Petitioners' comments
Permittees' and other interested persons' comments Petitioners' rebuttal
Questions from the Los Angeles Water Board
Deliberations
Los Angeles Water Board decision

Petitioners, Permittees, and other interested persons are invited to attend the meeting and present oral comments. Oral commenters are generally limited to 3 minutes each, but time limits can vary at the discretion of the Chair, depending on the number of persons wishing to be heard. Those entities or persons seeking more than 3 minutes to present oral comments at the meeting must contact the Los Angeles Water Board staff, as provided in Section VII below, no later than 5:00 pm on August 18, 2016 to request additional time. It is the Los Angeles Water Board's intent that reasonable requests be accommodated. Permittees and interested persons with similar comments are encouraged to choose one representative to speak and coordinate their comments to avoid redundancy. Each entity or person will be advised after the receipt of written responses, but prior to the date of the Board meeting, of the amount of time the entity or person will be allocated for its comments.

VII. LOS ANGELES WATER BOARD STAFF CONTACTS

Please email written responses to the petition for review, as well as additional requests for time to make oral comments, to losangeles@waterboards.ca.gov (with a copy to Deborah.Brandes@waterboards.ca.gov) with the subject line "LA County MS4 Permit – Response to Petition for Review of NSMB EWMP Approval."

Any other communications with the Los Angeles Water Board concerning this matter should be directed to:

Ms. Renee Purdy, Chief, Regional Programs Section Los Angeles Regional Water Quality Control Board 320 West 4th Street, Suite 200 Los Angeles, CA 90013 Phone: (213) 576-6622

Email: Renee.Purdy@waterboards.ca.gov

Date: July 19, 2016

Exhibit N- E-mail from Arthur Pugsley to Jennifer Fordyce dated July 26, 2016

Filed in Support of Petition of Natural Resources Defense Council and Los Angeles Waterkeeper for Review of Los Angeles Regional Water Quality Board's September 7 Vote to Take No Further Action to Review Executive Officer's Approval of the North Santa Monica Bay Enhanced Watershed Management Program Pursuant to the L.A. County MS4 Permit

Arthur S. Pugsley

From:

Arthur S. Pugsley

Sent:

Tuesday, July 26, 2016 11:23 AM 'Fordyce, Jennifer@Waterboards'

To: Cc:

Melissa Kelly

Subject:

questions regarding September 8 Public Meeting on North SM Bay EWMP appeal

I had a few questions I wanted to chat with you about (I left a voice mail to that effect yesterday), but in case you find it easier to reply via e-mail (or to have a prior sense of what my questions are), here are the most important ones:

- 1) When will the Regional Board staff response to the Petition be released for public review, and what type of written comment period would be associated with it? Or is the Sept. 8 meeting the only venue where Petitioners could raise issues in response to staff comments on the Petition?
- 2) If the Board votes to take the appeal, is there a chance they will then have the hearing on the merits at the same meeting, or is the matter definitely put off to a separate meeting? (The Notice seems to imply it will be at a future date, but I suppose you could notice a meeting for the merits on the same date at a later time, which would be consistent with the Notice. I might be unnecessarily confused having been staff counsel to the Coastal Commission, which would do both on the same day occasionally, so if you could clarify I would appreciate it.)
- 3) Does the Regional Board attach any significance to calling the Sept. 8 proceedings a "Meeting" as opposed to a "Hearing"?
- 4) Will there be separate legal counsel for the Board (since the Board is performing an adjudicatory function) and for staff (who presumably will have a more adversarial role advocating for upholding the staff approvals)? If the legal roles are combined in one person, and petitioners wish to formally object and request separate counsel for staff and the Board, procedurally how would we get the issue raised in front of the Board? (for example, would another Petition be necessary, would a letter suffice, oral comments on the record, etc.)

Thanks,

Arthur

ARTHUR S. PUGSLEY STAFF ATTORNEY ARTHUR@LAWATERKEEPER.ORG



120 BROADWAY, SUITE 105 • SANTA MONICA, CALIFORNIA 90401 PH: 310-394-6162 X102 • FX: 310-394-6178 • LAWATERKEEPER ORG

Exhibit O- Reply E-mail from Jennifer Fordyce to Arthur Pugsley dated July 29, 2016

Filed in Support of Petition of Natural Resources Defense Council and Los Angeles Waterkeeper for Review of Los Angeles Regional Water Quality Board's September 7 Vote to Take No Further Action to Review Executive Officer's Approval of the North Santa Monica Bay Enhanced Watershed Management Program Pursuant to the L.A. County MS4 Permit

Arthur S. Pugsley

From:

Fordyce, Jennifer@Waterboards < Jennifer.Fordyce@waterboards.ca.gov>

Sent:

Friday, July 29, 2016 4:07 PM

To:

Arthur S. Pugsley Melissa Kelly

Cc: Subject:

RE: questions regarding September 8 Public Meeting on North SM Bay EWMP appeal

Hello Arthur,

I apologize I haven't had the opportunity to return your call, but do appreciate you following up by email with your questions. Please find below my responses to your questions (my responses are in bold following your questions):

- 1) When will the Regional Board staff response to the Petition be released for public review No later than August 29, 2016, and what type of written comment period would be associated with it? There will be no written comment period on the Regional Board staff response. Or is the Sept. 8 meeting the only venue where Petitioners could raise issues in response to staff comments on the Petition? Petitioners can make oral comments regarding the Regional Board staff's response at the September 8th meeting and, if the Regional Board decides to review the petition on its merits, at the subsequently scheduled Board meeting.
- 2) If the Board votes to take the appeal, is there a chance they will then have the hearing on the merits at the same meeting, or is the matter definitely put off to a separate meeting? (The Notice seems to imply it will be at a future date, but I suppose you could notice a meeting for the merits on the same date at a later time, which would be consistent with the Notice. I might be unnecessarily confused having been staff counsel to the Coastal Commission, which would do both on the same day occasionally, so if you could clarify I would appreciate it.) If the Regional Board decides to review the petition on its merits, it will definitely do so at a subsequently publicly-noticed meeting (i.e., not the same day). This is because our September agenda is very full. However, we did want to provide the Petitioners and the State Board with certainty as soon as possible as to whether the Regional Board would review the petition or not. Given my October vacation schedule and other items that need to be considered in October and November, if the Regional Board decides to review the petition on its merits, the merits proceeding would likely be scheduled in December.
- 3) Does the Regional Board attach any significance to calling the Sept. 8 proceedings a "Meeting" as opposed to a "Hearing"? Yes. The Regional Board is not required to hold an evidentiary hearing to determine whether to review a determination made by its Executive Officer, or to review the petition on its merits to determine whether the Executive Officer's approval was appropriate. In fact, there is no established process found in law for these types of actions. In deciding whether to review the petition or not, the Regional Board will not be considering additional evidence not previously provided to the Regional Board. The Regional Board will be looking at the record for the Executive Officer's approval of the NSB EWMP (i.e., the various iterations of the EWMP, comments, etc.), as well as the petition and responses prepared by Board staff, permittees, and interested persons. It is therefore appropriate to call the September 8th proceeding a meeting.
- 4) Will there be separate legal counsel for the Board (since the Board is performing an adjudicatory function) and for staff (who presumably will have a more adversarial role advocating for upholding the staff approvals)? There will not be separate legal counsel for the Board and for staff. There is no requirement that the Board separate functions in order for it to review its Executive Officer's action. As noted above, the Regional Board is not required to hold an evidentiary hearing and the proceeding(s) on the petition are not subject to Chapter 4.5 of the Administrative Procedure Act. Further, Regional Board staff will not have an investigative, prosecutorial, or advocacy role. Regional Board staff will be not be advocating or recommending the Board take a particular action. Like the proceeding on the Regional Board's review of the petition on the WMPs, Regional Board staff's role will be limited to explaining the basis for the Executive Officer's action to approve the EWMP. And Regional Board counsel will advise the Board on its various options. It is entirely up to the Board whether it chooses to review the petition or not. Neither Regional Board staff nor counsel will be advocating one way or

the other. If the legal roles are combined in one person, and petitioners wish to formally object and request separate counsel for staff and the Board, procedurally how would we get the issue raised in front of the Board? (for example, would another Petition be necessary, would a letter suffice, oral comments on the record, etc.) To avoid disrupting the proceedings for an already busy day, any objection should be raised to the Board prior to September 8th. However, I don't see a need for you to file another petition with the Regional Board on this. Therefore, if you wish to formally object, we prefer that you do so in writing by sending a letter to the Board by August 18, 2016. This would allow the Board to address the objection prior to or at the beginning of the proceeding. If needed, the Board can revise the public notice to provide this deadline for objections to the process to be used.

If you would like to discuss further or you have additional questions, please let me know and we can schedule an appointment early next week.

Jennifer

Jennifer L. Fordyce, Attorney III
Office of Chief Counsel
State Water Resources Control Board
1001 | Street, 22nd Floor
Sacramento, CA 95814
Phone – (916) 324-6682
Fax – (916) 341-5199

Email - Jennifer.Fordyce@waterboards.ca.gov



From: Arthur S. Pugsley [mailto:arthur@lawaterkeeper.org]

Sent: Tuesday, July 26, 2016 11:23 AM **To:** Fordyce, Jennifer@Waterboards

Cc: Melissa Kelly

Subject: questions regarding September 8 Public Meeting on North SM Bay EWMP appeal

I had a few questions I wanted to chat with you about (I left a voice mail to that effect yesterday), but in case you find it easier to reply via e-mail (or to have a prior sense of what my questions are), here are the most important ones:

- When will the Regional Board staff response to the Petition be released for public review, and what type of written comment period would be associated with it? Or is the Sept. 8 meeting the only venue where Petitioners could raise issues in response to staff comments on the Petition?
- 2) If the Board votes to take the appeal, is there a chance they will then have the hearing on the merits at the same meeting, or is the matter definitely put off to a separate meeting? (The Notice seems to imply it will be at a future date, but I suppose you could notice a meeting for the merits on the same date at a later time, which would be consistent with the Notice. I might be unnecessarily confused having been staff counsel to the Coastal Commission, which would do both on the same day occasionally, so if you could clarify I would appreciate it.)
- 3) Does the Regional Board attach any significance to calling the Sept. 8 proceedings a "Meeting" as opposed to a "Hearing"?

4) Will there be separate legal counsel for the Board (since the Board is performing an adjudicatory function) and for staff (who presumably will have a more adversarial role advocating for upholding the staff approvals)? If the legal roles are combined in one person, and petitioners wish to formally object and request separate counsel for staff and the Board, procedurally how would we get the issue raised in front of the Board? (for example, would another Petition be necessary, would a letter suffice, oral comments on the record, etc.)

Thanks,

Arthur

ARTHUR S. PUGSLEY STAFF ATTORNEY ARTHUR GLAWATERKEEPER.ORG



120 BROADWAY, SUITE 105 • SANTA MONICA, CALIFORNIA 90401 PH: 310-394-6162 X102 • FX: 310-394-6178 • LAWATERKEEPER.ORG

Exhibit P- Reporter's Transcript of Proceedings, June 2, 2010, Los Angeles County Superior Court Case BS 122704, Los Angeles County v. State Water Resources Control Board et. al.

Filed in Support of Petition of Natural Resources Defense Council and Los Angeles Waterkeeper for Review of Los Angeles Regional Water Quality Board's September 7 Vote to Take No Further Action to Review Executive Officer's Approval of the North Santa Monica Bay Enhanced Watershed Management Program Pursuant to the L.A. County MS4 Permit

1	SUPERIOR COURT OF THE STATE OF CALIFORNIA	
2	FOR THE COUNTY OF LOS ANGELES	
3	DEPARTMENT 86 HON. DAVID P. YAFFE, JUDGE	
4		
5	COUNTY OF LOS ANGELES, ET AL.,	
6	PETITIONER,	
7	VS. BS 122704	
8	STATE WATER RESOURCES CONTROL) BOARD, ET AL.,	
9	RESPONDENT.	
10	RESPONDENT.	
11	REPORTER'S TRANSCRIPT OF PROCEEDINGS	
12	JUNE 2, 2010	
13	APPEARANCES:	
14	MIT BINANOLO.	
15	FOR THE PETITIONER: BURHENN & GEEST BY: HOWARD D. GEST	
16	AND DAVID W. BURHENN	
17	624 S. GRAND AVENUE, SUITE 2200 LOS ANGELES, CA 90017	
18	(213) 629-8788	
19	FOR THE RESPONDENT: STATE OF CALIFORNIA DEPARTMENT OF JUSTICE	
20	OFFICE OF THE ATTORNEY GENERAL BY: HELEN G. ARENS	
21	DEPUTY ATTORNEY GENERAL 300 S. SPRING STREET, SUITE 1702	
22	LOS ANGELES, CA 90013 (213) 897-2607	
23	FOR THE INTERVENER: STEVE FLEISCHLI, ESQ.	
24	2215 WILSHIRE BOULEVARD SANTA MONICA, CA 90403	
25	(310) 829-5568	
26		
27	CYNTHIA CRUZ, CSR 9095 OFFICIAL REPORTER	
28		

1	LOS ANGELES, CALIF.; WEDNESDAY, JUNE 2, 2010; A.M. SESSION
2	DEPARTMENT NO. 86 HON. DAVID P. YAFFE, JUDGE
3	
4	APPEARANCES:
5	(THE PETITIONER WITH THEIR COUNSEL,
6	HOWARD D. GEST AND DAVID W. BURHENN,
7	ATTORNEYS AT LAW; THE RESPONDENT WITH
8	THEIR COUNSEL, HELEN G. ARENS, DEPUTY
9	ATTORNEY GENERAL; THE INTERVENER WITH
10	THEIR COUNSEL, STEVE FLEISCHLI, ATTORNEY
11	AT LAW.)
12	
13	(CYNTHIA S. CRUZ, CSR NO. 9095)
14	
15	(THE FOLLOWING PROCEEDINGS WERE HELD IN
16	OPEN COURT:)
17	
18	THE COURT: COUNTY OF LOS ANGELES AGAINST STATE WATER
19	RESOURCES CONTROL BOARD.
20	MS. ARENS: GOOD MORNING. HELEN ARENS, FOR
21	RESPONDENT, STATE WATER RESOURCES BOARD.
22	THE COURT: SPELL YOUR LAST NAME.
23	MS. ARENS: A-R-E-N-S.
24	MR. FLEISCHLI: GOOD MORNING. STEVE FLEISCHLI, F-L-E-
25	I-S-C-H-L-I, FOR INTERVENER, HEAL THE BAYS.
26	MR. GEST: GOOD MORNING, YOUR HONOR. HOWARD GEST OF
27	BURHENN AND GEST ON BEHALF OF PETITIONERS, COUNTY OF LOS
28	ANGELES AND LOS ANGELES COUNTY FLOOD CONTROL DISTRICT.

THE COURT: SPELL YOUR LAST NAME.

MR. GEST: G-E-S-T. AND WITH ME IS DAVID BURHENN OF MY OFFICE, B-U-R-H-E-N-N.

THE COURT: B-U-R-H-E-N-N?

MR. BURHENN: THAT'S CORRECT, YOUR HONOR.

THE COURT: REPRESENTING THE PETITIONERS?

MR. GEST: RIGHT.

THE COURT: ALL RIGHT. THE TENTATIVE RULING IS TO GRANT THE PETITION ON THE SOLE GROUND THAT THE HEARING BEFORE THE REGIONAL WATER BOARD WAS NOT A FAIR HEARING BECAUSE THE SAME PERSON ACTED AS COUNSEL FOR THE BOARD AS A PARTY, AND ADVISED THE BOARD DURING THE HEARING AS ITS COUNSEL, THE DECISION-MAKER AND TO NOT DECIDE ANY OF THE OTHER ISSUES RAISED BY THE PETITION.

SO, MR. BURHENN OR MR. GEST, WHAT DO YOU WANT TO TELL ME ABOUT THE TENTATIVE RULING?

MR. GEST: YOUR HONOR, WE'RE PREPARED TO SUBMIT ON THE TENTATIVE.

THE COURT: ALL RIGHT. MS. ARENS.

MS. ARENS: YOUR HONOR, IF I MAY ADDRESS <u>NIGHTLIFE</u>

<u>PARTNERS</u>, WHICH APPEARS THE TENTATIVE RELIES ON.

THE COURT: YES.

MS. ARENS: <u>NIGHTLIFE PARTNERS</u> DID NOT REQUIRE A SEPARATE COUNSEL AT THE PERMIT ISSUE LEVEL. <u>NIGHTLIFE</u>

<u>PARTNERS</u> IS ABOUT THE REVIEW OF AN AGENCY DECISION. IN <u>NIGHTLIFE PARTNERS</u>, THE REJECTION OF THE RENEWAL OF THE PERMIT WAS NOT AT ISSUE. WHAT WAS AT ISSUE WAS THE APPEAL OF THAT REJECTION. AND IN <u>NIGHTLIFE PARTNERS</u> --

THE COURT: I DON'T UNDERSTAND WHAT DISTINCTION YOU'RE
MAKING. THE SAME PERSON IN <u>NIGHTLIFE PARTNERS</u>, IN BOTH
CAPACITIES AT THE FINAL ADMINISTRATIVE HEARING THAT THE
COURT WAS TO REVIEW. IS THAT NOT CORRECT?

MS. ARENS: THE FINAL ADMINISTRATIVE HEARING WE'RE TALKING ABOUT IS THE APPEAL OF THAT AGENCY DECISION. THE ATTORNEY FOR RICHARDS, WATSON AND GERSHON IN THAT CASE WAS THE ATTORNEY FOR THE CITY AND WROTE THE LETTER DENYING THE PERMIT RENEWAL. THEN WHEN THE NIGHT CLUB APPEALED THAT DENIAL, THE HEARING OFFICER THEN TURNED TO THIS SAME ATTORNEY FOR ADVICE ON HOW TO RULE ON THE APPEAL.

IN THIS CASE, THAT'S NOT WHAT HAPPENED. IN THIS CASE, THE REGIONAL BOARD WAS JUST DEALING WITH ISSUING A PERMIT AMENDMENT. IT WAS NOT AN APPEAL OF THAT PERMIT AMENDMENT. THE APPEAL OF THE BOARD'S DECISION TO ISSUE THAT PERMIT AMENDMENT WAS AT THE STATE BOARD LEVEL, AND NO ONE IS ARGUING THAT THE STATE BOARD WAS ARGUING ON MR. LEVY'S ADVICE.

THE COURT: BECAUSE THE STATE BOARD DIDN'T CONSIDER

THE ISSUE. THE STATUTE SPECIFICALLY SAYS WHEN THIS

HAPPENS, IT'S THE REGIONAL BOARD'S DECISION THAT'S REVIEWED

BY THE COURT.

MS. ARENS: RIGHT. THEN YOU BRING IT TO THE COURT TO REVIEW.

THE COURT: I DON'T UNDERSTAND YOUR POINT. IF AT THE HEARING, THEN IT'S BROUGHT HERE FOR THE COURT TO REVIEW IT, IS NOT A FAIR HEARING, WHY SHOULDN'T A WRIT BE ISSUED?

MS. ARENS: YOUR HONOR, THE HEARING THAT WOULD BE

HERE, I ASSUME, WOULD BE FAIR. MR. LEVY IS NOT ADVISING THIS COURT.

THE COURT: IF THE HEARING AT WHICH THE DECISION WAS MADE THAT IS BEING REVIEWED BY THIS COURT WAS NOT A FAIR HEARING, WHY SHOULD NOT A WRIT BE ISSUED BY THIS COURT?

MS. ARENS: BUT, YOUR HONOR, THE HEARING AT WHICH THIS
PERMIT AMENDMENT WAS ISSUED WAS FAIR. THERE IS NO REASON
TO SEPARATE COUNSEL -- TO HAVE SEPARATE COUNSEL AT THE
REGIONAL BOARD LEVEL BECAUSE THE REGIONAL BOARD STAFF AND
THE BOARD ITSELF ARE ONE IN THE SAME. TO SAY THAT THE
REGIONAL BOARD STAFF WAS SOMEHOW AN ADVERSARIAL PARTY
SEPARATE FROM THE REGIONAL BOARD ITSELF IS WRONG. BECAUSE
THEY ACT --

THE COURT: YOU DON'T SEEM TO WANT TO ANSWER THE COURT'S QUESTION.

MS. ARENS: THE COURT'S QUESTION IS IF THE HEARING WAS UNFAIR --

THE COURT: IF THE HEARING, ADMINISTRATIVE HEARING
THAT THIS COURT IS TO REVIEW UNDER SECTION 1094.5, TO SEE
WHETHER IT'S FAIR, THAT'S --

MS. ARENS: ABSOLUTELY.

THE COURT: -- THE PURPOSE. IF THE HEARING ISN'T FAIR, WHY SHOULDN'T THE COURT ISSUE A WRIT? THAT'S THE QUESTION. WHAT'S THE ANSWER?

MS. ARENS: OF COURSE YOU WOULD GRANT THE WRIT IF THE HEARING WAS UNFAIR. BUT I WANT TO ADDRESS THE ISSUE OF WHETHER OR NOT THE HEARING WAS UNFAIR, YOUR HONOR.

THE COURT: THANK YOU.

1 MS ARENS: AND THE HEARING HERE, THE BOARD HAS TO 2 ISSUE THOUSANDS OF PERMITS EACH YEAR. THE PERMIT ISSUANCE 3 PROCESS IS NOT AN ADVERSARIAL HEARING, THAT'S A COMPLETELY 4 DIFFERENT SITUATION. WHEN THEY'RE ENFORCING THE PERMIT, 5 THEY GET A SEPARATE COUNSEL IN TO ARGUE AND ADVOCATE FOR ENFORCING THE PERMIT THAT THERE HAS BEEN A SORT OF 6 7 VIOLATION OF THE PERMIT. BUT WHEN THE REGIONAL BOARD IS 8 JUST ISSUING A PERMIT AMENDMENT THE PERMITEES WANT BECAUSE THEY CAN'T DISCHARGE WITHOUT A PERMIT, IT'S NOT AN 9

ADVERSARIAL PROCEEDING.

CERTAINLY, IN THIS CASE IT WAS CONTENTIOUS AND IT WAS A BIZARRE SYSTEM WHERE THEY INTRODUCED EVIDENCE LIKE IT WAS IN A COURTROOM TRIAL. THIS IS NOT A FORMAL SITUATION. THIS IS A VERY ABERRATIONAL HEARING AND IT WAS DONE AT THE REQUEST OF THE PERMITEE'S COUNSEL, WHO APPARENTLY IS MORE COMFORTABLE PRESENTING EVIDENCE IN A COURTROOM-STYLE PROCEEDING WHERE HE IS MAKING OBJECTIONS AND MAKING OPENING ARGUMENTS AND CLOSING ARGUMENTS AND THERE ARE DESIGNATED PARTIES SO THAT TIME CAN BE PERFECTLY ALLOCATED BETWEEN THE PARTIES AND NO ONE GETS MORE TIME THAN ANYONE ELSE.

NORMALLY, IT'S MUCH MORE INFORMAL. THE PARTIES COME UP TO THE PODIUM AND GIVE THEIR EVIDENCE, THE STAFF STATES THEIR EVIDENCE, AND THERE'S NO OPENING AND CLOSING ARGUMENT. THEY JUST ISSUE A PERMIT OR THEY DON'T ISSUE A PERMIT.

THE COURT: SUPPOSE A DEVELOPER WANTS A PERMIT TO DEVELOP REAL PROPERTY, THINGS LIKE VARIANCES AND CONDITIONAL USE PERMITS AND ALL THAT STUFF. I MEAN HE GOES

26

10

11

12

13

14

15

16

17

18

19

20

21

22

2.3

24

25

27 28 TO THE PLANNING COMMISSION, THE PLANNING DEPARTMENT OF THE GOVERNMENT AGENCY AND HE ASKS FOR A PERMIT, AND THEY DENY IT. SO HE APPEALS IT TO THE PLANNING COMMISSION, OR THE CITY COUNCIL, OR WHATEVER THE BODY IS THAT REVIEWS THAT, AND THEY HOLD A HEARING AND THEY UPHOLD THE DENIAL OF HIS PERMIT. NOW, YOU'RE TELLING ME WHEN HE COMES TO THIS COURT TO HAVE THAT DECISION REVIEWED, I SHOULD TELL HIM, WELL, THAT WAS NOT AN ADVERSARY HEARING, ALL THAT WAS DECIDED IS WHETHER YOU SHOULD GET A PERMIT OR NOT. SO YOU SHOULD GO AHEAD AND TRY TO BUILD YOUR DEVELOPMENT WITHOUT THE PERMIT AND WHEN THEY TRY TO ENFORCE THAT, THEN YOU COME IN. IS THAT RIGHT, IS THAT WHAT YOUR ARGUMENT IS?

MS. ARENS: NO, YOUR HONOR.

THE COURT: HOW DOES IT DIFFER FROM THAT?

MS. ARENS: YOU JUST DESCRIBED TWO SEPARATE HEARINGS
IN YOUR EXAMPLE. THE FIRST PART WAS WHETHER HE GETS THE
PERMIT, AND THE SECOND PART WAS THE APPEAL. THIS APPEAL IS
THE ADVERSARIAL PROCEEDING, NOT THE ISSUANCE OF THE PERMIT
WHERE THE AGENCY IS JUST ACTING AS ONE WITH ITS STAFF. AND
IN NIGHTLIFE PARTNERS, THAT'S EXACTLY WHAT HAPPENED. IN
NIGHTLIFE PARTNERS, THE AGENCY SENT OUT THIS LETTER THROUGH
ITS COUNSEL OF RICHARDS WATSON STATING THAT THE RENEWAL WAS
REJECTED.

AND THEN IT WAS AFTER THAT, THAT THE COURT HAD A PROBLEM WITH THIS DUAL AGENCY. AND THE TWO -- IT'S IMPORTANT TO NOTE THAT THE COURT, THE TWO ROLES THAT THE COURT WAS HAVING PROBLEMS WITH WAS NOT THAT THE RICHARDS WATSON ATTORNEY WAS SENDING OUT THIS LETTER DENYING THE

PERMIT RENEWAL, IT WAS THE DUAL ROLES. AND IT'S AT PAGE 96

OF -- IN THE DUAL ROLES, THAT, NUMBER ONE, HE WAS ADVOCATE

FOR THE INITIAL DENIAL OF THE RENEWAL APPLICATION AND

ADVISOR TO THE DECISION-MAKER ON APPEAL.

THE COURT: THIS IS EVEN WORSE, 'CAUSE HE WAS DOING THE -- TRYING TO FULFILL BOTH ROLES AT THE SAME HEARING.

MS. ARENS: WELL, THE REGIONAL BOARD NEEDS LEGAL COUNSEL, ESPECIALLY IN A COMPLICATED, CONTENTIOUS --

THE COURT: AND IT'S ENTITLED TO LEGAL COUNSEL, BUT IT CAN'T TAKE -- IT CAN'T LOOK TO THE LAWYER THAT IS PROSECUTING HERE, DEFENDING THE CASE FOR IT IN THAT PROCEEDING, FOR LEGAL ADVICE IN THAT PROCEEDING. HE'S NOT TO BE ADVOCATE OR ADVISOR TO THE BOARD. HE CANNOT BE BOTH, THAT'S THE RULE LAID DOWN BY THE COURT IN NIGHTLIFE PARTNERS.

MS. ARENS: HE WAS NOT ADVOCATING A POSITION. HE WAS THERE AS ADVISOR TO THE BOARD, AS TO PROVIDE LEGAL COUNSEL TO THE BOARD AND HELP THEM WITH THIS LEGALISTIC HEARING THAT WAS SET UP, THAT THE PETITIONERS INSISTED ON. AND IN NIGHTLIFE PARTNERS, JUST CROSS-EXAMINING WITNESSES DOES NOT AMOUNT TO --

THE COURT: WHAT IN THE WORLD DOES IT AMOUNT TO,

ADVISING THE BOARD WHEN YOU CROSS-EXAMINE A WITNESS THAT IS

HOSTILE TO THE BOARD'S POSITION?

MS. ARENS: ABSOLUTELY, YOUR HONOR. LET ME READ RIGHT FROM <u>NIGHTLIFE PARTNERS</u> WHERE IT TALKED ABOUT THIS 12319 CORPORATION VERSUS BUSINESS LICENSE COMMISSION FOR THE L.A. COUNTY. THE APPELLATE COURT HELD THAT "THE ATTORNEY

ASSISTED WITH THE EXAMINATION OF A WITNESS AND THAT DID NOT EFFECT A FORFEITURE OF THE NEUTRAL POSITION HE HELD AS COUNSEL TO THE COMMISSION BECAUSE THE TOTAL EXTENT OF SUCH ASSISTANCE CONSISTED OF INOUIRING WHETHER THE WITNESS WAS FAMILIAR WITH THE AUTHOR'S SIGNATURE, AND SO FORTH, TO MAKE SURE THAT THE EVIDENCE WAS SUBMITTED PROPERLY AND THAT THE EVIDENCE WAS PROPERLY BEFORE THE COMMISSION, AND THIS DID NOT AMOUNT TO THE ADOPTION OF THE PROSECUTORIAL ROLE."

THE COURT: HOW ABOUT MAKING CLOSING ARGUMENT ON BEHALF OF THE BOARD'S POSITION, THAT WASN'T ADVOCACY EITHER?

MS. ARENS: YOUR HONOR, HE'S REPRESENTING THE BOARD AND THE BOARD MEMBERS CAN'T ALL STAND UP AT THIS PODIUM AND MAKE CLOSING ARGUMENT. THEY ARE ACTING THROUGH THEIR STAFF AND THROUGH MR. LEVY, THAT IS THEIR VOICE AND HE'S THE ONE PROVIDING THE INFORMATION THAT THEY NEED TO HEAR. AND SO, --

THE COURT: SO HIS CLOSING ARGUMENT IS ON THE SAME BASIS AS THE OTHER SIDE'S CLOSING ARGUMENT? IF HE'S ACTING AS THEIR ADVISOR, THE OTHER SIDE'S CLOSING ARGUMENT IS NOT BEING GIVEN TO THEM AS THEIR ADVISOR, RIGHT?

MS. ARENS: OF COURSE NOT.

THE COURT: TO ALLOW AN ADVOCATE FOR ONE PARTY TO ALSO ACT AS ONE PARTY FOR THE DECISION-MAKER CREATES A SUBSTANTIAL RISK THAT THE DECISION WILL BE SKEWED, THAT'S WHAT NIGHTLIFE PARTNERS SAYS.

MS. ARENS: BUT THAT THE DECISION-MAKER IS THE PARTY, THE DECISION-MAKER IS THE REGIONAL BOARD. THE DECISION-

27

1

2

3

4

5

6

7

8

9

10

11

12

13

14

15

16

17

18

19

20

21

22

23

24

25

26

28

MAKER IS BASICALLY MR. LEVY. MR. LEVY WORKED FOR THE REGIONAL BOARD. THE BOARD MEMBERS --

THE COURT: SO WHO WAS THE NEUTRAL HERE?

MS. ARENS: THIS IS NOT AN ADVERSARIAL PROCEEDING.

THIS IS NOT A REVIEW OF A PERMIT. THE BOARD IS SIMPLY

ISSUING A PERMIT. AND THEN IF THAT IS REVIEWED AT THE

STATE BOARD LEVEL, YOU HAVE A NEUTRAL WITH SEPARATE

COUNSEL. AND IF THE BOARD DECIDES NOT TO REVIEW IT, THEY

CAN COME STRAIGHT TO THIS COURT AND, OF COURSE, THEY WILL

THEN GET A NEUTRAL --

THE COURT: ALL RIGHT. YOU WISH TO ADD ANYTHING ON BEHALF OF INTERVENER?

MR. FLEISCHLI: YES, I DO, PLEASE, YOUR HONOR, WITH REGARD TO THE ISSUE OF BIAS. IN <u>NIGHTLIFE PARTNERS</u>, I THINK THIS IS CLEARLY DIFFERENT HERE. THE BIAS IN THAT CASE OF THE LAWYER, THE RICHARDS WATSON LAWYER, WAS BECAUSE THE LAWYER HAD ALREADY DENIED THAT PERMIT IN THE UNDERLYING PROCEEDING. THEN WHEN IT WAS UP IN FRONT OF THE HEARING OFFICER, HE ADVISED THE HEARING OFFICER WITH REGARD TO HOW THAT PERMIT SHOULD PROCEED.

IN THAT CASE, THE LAWYER HAD A CLEAR BIAS BECAUSE
HE HAD ALREADY DENIED THAT UNDERLYING PERMIT. HERE, MR.
LEVY DID NOT HAVE ANY BIAS OF THAT NATURE. AS MS. ARENS
POINTED OUT, HE WAS MERELY ADVISING THE BOARD ON WHAT THE
STAFF RECOMMENDATION WAS FOR THE PERMIT ADOPTION.

THE COURT: IT'S NOT MR. LEVY'S BIAS THAT'S AN ISSUE
HERE, IT'S THE BOARD'S BIAS. IT'S THE BOARD'S BIAS BECAUSE
IT'S GETTING ADVICE FROM THE SAME PERSON THAT IS ARGUING

THE CASE FOR ONE OF THE SIDES THAT IS BEFORE THE BOARD.

THAT'S WHERE THE BIAS IS.

MR. FLEISCHLI: BUT, YOUR HONOR, THE PROBLEM IS

THAT -- IS THE REGIONAL BOARD STAFF IS NOT A SIDE IN THE

ARGUMENT, AND THE COUNTY HAS NOT CITED TO ANY CASE, THEY

HAVE NOT CITED TO ANY REGULATIONS THAT INDICATE THAT THE

STAFF FOR THE REGIONAL BOARD IS A SIDE FOR THE PROCEEDING,

OR A PARTY IN THE PROCEEDING. INSTEAD, THE REGIONAL BOARD

STAFF IS MERELY AN ADVISOR IN THE PROCEEDINGS.

IN ADDITION, YOUR HONOR, THE TENTATIVE CREATES
RIGIDITY IN A SYSTEM WHERE THE REGULATIONS PROVIDED
FLEXIBILITY. THE BOARD OF REGULATIONS GIVES THE HEARING
OFFICER DISCRETION IN THE MANNER IN WHICH THEY MAY CONDUCT
THESE HEARINGS. AS JUDGE CHANEY IN THE PHASE I DECISION
SAID IN THAT CONTEXT, THREE MINUTES, IN ADDITION TO THE
WRITTEN PUBLIC COMMENT PERIOD, PLUS OTHER INFORMAL HEARINGS
WERE HELD, WERE SUFFICIENT TO GIVE THE PERMITEES THE
OPPORTUNITY TO PRESENT THEIR INFORMATION TO THE BOARD ABOUT
THE PERMIT.

HERE WHAT THE COURT IS SAYING IS THAT BECAUSE THE REGIONAL BOARD, AT THE REQUEST OF THE COUNTY, PROVIDED MORE THAN THESE THREE MINUTES, PROVIDED THE FULL -- SORT OF FULL PROCESS WITH ALL THE BELLS AND WHISTLES THAT THE COUNTY WANTED, INCLUDING CLOSING STATEMENTS, WHICH THE REGIONAL BOARD IS NOT REQUIRED TO INCLUDE UNDER 4 -- EXCUSE ME, 23 CCR, 648 AND 648.5, THE HEARING OFFICER HAS THE DISCRETION OVER THAT.

INSTEAD, WHAT'S HAPPENING HERE, THE COURT IS

1 SAYING THAT BECAUSE THE REGIONAL BOARD ENTERTAINS THE COUNTY'S WISHES, BY GRANTING A LENGTHY HEARING, NOW THE 2 3 REGIONAL BOARD HAS PUT ITSELF IN THE POSITION WHERE THEY'RE FORCED TO HAVE THE LAWYERS AT ALL THESE HEARINGS WHEN THEY HAVE A MASSIVE BACKLOG ON PERMITS ALREADY IN THE LOS ANGELES REGION, THEY ISSUE THOUSANDS OF PERMITS IN THE LOS

ANGELES REGION.

4

5

6

8

9

10

11

12

13

14

15

16

17

18

19

20

21

22

NOW, BECAUSE THEY WENT OUT OF THEIR WAY TO TRY TO ACCOMMODATE THE COUNTY BY PROVIDING ADDITIONAL TIME AND ADDITIONAL OPPORTUNITY, THEY'RE BEING PUT IN THIS BOX OF RIGIDITY, AND ESSENTIALLY YOU'RE PUTTING THE REGIONAL BOARD AND EVERYONE ELSE IN THE SITUATION THE TENTATIVE IS, WHERE THE REGIONAL BOARD, IN THE FUTURE, IS GOING TO SAY EVERYBODY GETS THREE MINUTES, AND WE'RE NOT GOING TO PLAY THESE GAMES, AND IT DISCHARGES AND DICTATES HOW THESE PROCESSES PROCEED ON. THE REGIONAL BOARD IS GOING TO BE PUT IN A SITUATION WHERE THEY HAVE A 10-HOUR HEARING ON ALL THESE PERMITS AND THEY'RE GOING TO HAVE TWO LAWYERS, AND NOTHING WILL EVER GET DONE, AND THE PUBLIC HEALTH IS NOT GOING TO BE PROTECTED.

LET US NOT FORGET WHAT THIS REALLY IS ABOUT IS PROTECTING THE PUBLIC HEALTH. AND THE REGIONAL BOARD IS BEING PUNISHED UNDER THE TENTATIVE FOR TRYING TO ACCOMMODATE A REQUEST FOR ADDITIONAL TIME.

THE COURT: MR. GEST.

MR. GEST: YES, YOUR HONOR. I THINK THE COURT UNDERSTANDS THE ISSUES. THE CALIFORNIA ADMINISTRATIVE PROCEDURES ACT APPLIES TO THE REGIONAL BOARD. APA PROVIDES

23 24

25

26

27

28

THAT THERE SHOULD BE THIS DECISION, AND THE REGIONAL BOARD'S REGULATIONS PROVIDE THAT CHAPTER 4.5 OF THE ADMINISTRATIVE PROCEDURE ACT APPLIES TO THESE REGIONAL BOARD HEARINGS. THAT'S JUST THE LAW, AND THEY SHOULD COMPLY WITH THE LAW AS THE COURT HAS FOUND. IF, FOR SOME REASON, THEY FIND THAT THEY NEED TO SEEK A REVISION OF LAW, THEY CAN GO TO THE LEGISLATURE AND DO IT. BUT THE REGIONAL BOARD IS NO DIFFERENT THAN OTHER ADMINISTRATIVE AGENCIES THAT HOLD ADMINISTRATIVE HEARINGS, AND THE COUNTY AND THE FLOOD CONTROL DISTRICT ARE ENTITLED TO A, IF YOU WILL, CONTROL DISTRICT.

THANK YOU.

THE COURT: MS. ARENS, YOU GET THE LAST WORD.

MS. ARENS: YES, YOUR HONOR. THE REGIONAL BOARD IS

VERY DIFFERENT IN THIS SITUATION BECAUSE IT DEALS WITH

LEGALISTIC ISSUES. IT'S DIFFERENTLY TREATED UNDER THE

GOVERNMENT CODE AND UNDER APA, IT'S PROVIDED A SPECIFIC

EXEMPTION TO THIS RULE UNDER GOVERNMENT CODE SECTION

11430.30, WHICH SPECIFICALLY ALLOWS THE REGIONAL BOARD TO

HAVE THIS STAFF COUNSEL AT THIS LEVEL ADVISING IT. IN

FACT, IN THE -- ALLOWING THEM TO HAVE EX PARTE

COMMUNICATIONS WITH THIS STAFF COUNSEL.

IN THIS SITUATION, THE STAFF COUNSEL WASN'T DOING EX PARTE COMMUNICATIONS, HE WAS ADVISING THEM IN FRONT OF EVERYONE.

THE COURT: WHAT DOES THAT STATUTE SAY THAT YOU'RE CITING?

MS. ARENS: ALL RIGHT, IT'S 11430.30. "THE

1 COMMUNICATIONS" -- EXCUSE ME. "PERMISSIBLE COMMUNICATIONS 2 FROM EMPLOYEES OR REPRESENTATIVES OF AGENCIES" -- IT 3 SAYS "A COMMUNICATION OTHERWISE PROHIBITED BY SECTION 11430.10." -- WHICH IS WHAT THE COUNTY IS REFERRING TO --5 "FROM AN EMPLOYEE OR REPRESENTATIVE OF AN AGENCY THAT IS A 6 PARTY TO THE PRESIDING OFFICER, IS PERMISSIBLE IN ANY OF 7 THE FOLLOWING CIRCUMSTANCES." THEN, UNDER SUBSECTION 8 (C)(2), IT SAYS "THE ADVICE INVOLVED AN ISSUE IN A PROCEEDING OF THE SAN FRANCISCO BAY CONSERVATION AND 9 10 DEVELOPMENT COMMISSION, CALIFORNIA TAHOE REGIONAL PLANNING AGENCY, DELTA PROTECTION COMMISSION, WATER RESOURCES 11 12 CONTROL BOARD, OR A REGIONAL WATER QUALITY CONTROL BOARD." 13 SO THIS ISSUE WAS SPECIFICALLY DEALT WITH BY THE 14 LEGISLATURE, BECAUSE IT KNEW THE REGIONAL BOARD NEEDED TO 15 HAVE COUNSEL AT THESE SORT OF CONTENTIOUS AND VERY 16 LEGALISTIC HEARINGS THAT DEAL WITH FEDERAL AND STATE LAW. 17 THE COURT: I DIDN'T HEAR COUNSEL BEING MENTIONED IN 18

THAT STATUTE AT ALL. DID I MISS IT?

MS. ARENS: IT SAYS "OTHERWISE PROHIBITED BY SECTION 11430.10, FROM AN EMPLOYEE OR REPRESENTATIVE." AND THAT IS WHAT II IS REFERRING TO, THE COUNSEL FOR THE REGIONAL BOARD. IN FACT, THAT --

THE COURT: I DON'T SEE ANYTHING IN THAT STATUTE. MAYBE I'M MISSING IT, MS. ARENS, BUT I DON'T SEE ANYTHING IN THAT STATUTE THAT ALLOWS THE SAME PERSON AT A HEARING CONDUCTED BY THE REGIONAL WATER BOARD TO ACT AS ITS ADVISOR, AND AS AN ADVOCATE FOR ONE -- AGAINST THE PARTY THAT IS APPEARING BEFORE THE BOARD.

28

19

20

21

22

23

24

25

26

27

MS. ARENS: THE BOARD HAVE STAFF AND THAT'S WHO LEVY WAS REPRESENTING.

THE COURT: ALL RIGHT, I'M GOING TO STICK WITH THE TENTATIVE AND GRANT THE PETITION FOR WRIT OF MANDATE FOR THE REASONS SET FORTH THEREIN.

COUNSEL FOR THE PETITIONER IS TO SUBMIT A
PROPOSED JUDGMENT AND PROPOSED WRIT TO THIS DEPARTMENT
WITHIN 10 DAYS WITH A PROOF OF SERVICE SHOWING THAT COPIES
HAVE BEEN SERVED UPON OPPOSING COUNSEL BY HAND DELIVERY OR
FAX. THE COURT WILL HOLD THE DOCUMENT FOR 10 DAYS BEFORE
SIGNING AND FILING THE JUDGMENT AND CAUSING THE CLERK TO
ISSUE THE WRIT.

MS. ARENS: YOUR HONOR --

MR. GEST: THANK YOU VERY MUCH, YOUR HONOR.

MS. ARENS: -- WE NEED TO ADDRESS --

MR. FLEISCHLI: WE'D LIKE TO REQUEST ON THE REMEDY,
YOUR HONOR, THAT THE COURT REMAND WITHOUT VACATUR BECAUSE
OF THE PUBLIC HEALTH ISSUES IN EFFECT HERE AND BECAUSE OF
THE --

THE COURT: WHAT DOES "REMAND IT WITHOUT VACATUR" MEAN?

MR. FLEISCHLI: BECAUSE YOU RULED ON PROCEDURAL
GROUNDS, AS OPPOSED TO ON THE MERITS, THIS PERMIT WOULD
STAY IN PLACE, YOUR HONOR, UNTIL THAT HEARING IS HELD, SO
THAT THE PUBLIC HEALTH CAN BE PROTECTED IN THE MEANTIME.
ESSENTIALLY, BECAUSE THIS IS A PROCEDURAL VIOLATION THAT
YOU'RE FINDING AND BECAUSE THE PUBLIC HEALTH RISK CASE LAW
HAS FOUND REMAND WITHOUT VACATUR IS PROPER IN THESE CASES.

WE'D LIKE TO REQUEST --

THE COURT: THE REQUEST IS DENIED. IF YOU WANT A STAY FROM THE COURT, YOU CAN SEEK THAT WITH THE APPELLATE COURT.

MS. ARENS: WITH REGARD TO THE REMAND, THE REGIONAL BOARD WILL NOT BE ABLE TO HAVE ANOTHER HEARING UNTIL SEPTEMBER, AT THE EARLIEST. THE JULY CALENDAR IS ALREADY BOOKED. THERE'S NO HEARING IN AUGUST. THERE IS NO REGIONAL BOARD MEETING IN AUGUST, SO THE WHOLE SUMMER IS GOING TO GO BY WITH A TOXIC TRICKLE THAT COMES OUT OF THESE STORM DRAINS NOT BEING ADDRESSED.

THE COURT: I THOUGHT YOU STARTED OUT YOUR ARGUMENT BY SAYING THAT THIS DIDN'T ALLOW FOR NOTICE OF THIS PERMIT TO TAKE PLACE ANYWAY. ISN'T THAT WHAT YOU TOLD ME AT THE OUTSET OF THE HEARING?

MS. ARENS: THIS IS THE ENFORCEMENT, IN TERMS OF GOING AFTER THEM FOR VIOLATIONS OF THE PERMIT.

THE COURT: RIGHT.

MS. ARENS: IF THIS PERMIT IS NOT IN PLACE, YOUR
HONOR, THEN NOT ONLY IN THE COUNTY, BUT 84 CITIES WILL
THROW UP THEIR HANDS. WE DON'T HAVE -- WE HAVE TO WORRY
ABOUT WORK ON THIS PERMIT. AND THERE'S 43 BEACHES THAT ARE
GOING TO BE POISONED THIS SUMMER. PEOPLE ARE GOING TO
THINK THERE'S NOTHING THEY NEED TO DO --

THE COURT: THE REQUEST FOR WHATEVER IT IS YOU'RE ASKING FOR IS DENIED. THANK YOU.

MR. GEST: THANK YOU VERY MUCH, YOUR HONOR.

MR. BURHENN: THANK YOU.

(THE PROCEEDINGS WERE CONCLUDED.)

1	SUPERIOR COURT OF THE STATE OF CALIFORNIA
2	FOR THE COUNTY OF LOS ANGELES
3	DEPARTMENT 86 HON. DAVID P. YAFFE, JUDGE
4	
5	COUNTY OF LOS ANGELES, ET AL.,
6	PETITIONER,
7	VS. BS 122704
8	STATE WATER RESOURCES CONTROL) BOARD, ET AL.,) REPORTER'S CERTIFICATE
9	RESPONDENT.
10	
11	
12	I, CYNTHIA CRUZ, OFFICIAL REPORTER OF THE
13	SUPERIOR COURT OF THE STATE OF CALIFORNIA, FOR THE
14	COUNTY OF LOS ANGELES, DO HEREBY CERTIFY THAT I DID
15	CORRECTLY REPORT THE PROCEEDINGS CONTAINED HEREIN
16	AND THAT THE FOREGOING PAGES, 1 THROUGH 15 COMPRISE
17	A FULL, TRUE AND CORRECT TRANSCRIPT OF THE PROCEEDINGS
18	HELD AND THE TESTIMONY TAKEN IN THE ABOVE-CAPTIONED
19	MATTER ON JUNE 2, 2010.
20	
21	DATED THIS DAY OFJULY, 2010.
22	
23	8
24	
25	OFFICIAL COURT REPORTER
26	
27	
28	

PROOF OF SERVICE

I am employed in the County of Los Angeles, State of California. I am over the age of 18 and not a party to the within action. My business address is: 120 Broadway Suite 105, Santa Monica CA 90401

On August 18, 2016, I served the within documents described as "Request of Los Angeles Waterkeeper and NRDC for Appointment of Separate Counsel for Adjudicative and Prosecutorial/Advocacy Functions at the September 8, 2016 Meeting at which the Members of the Regional Board will Consider Whether to Review Petition Challenging Los Angeles Regional Water Quality Board Executive Officer's Approval of North Santa Monica Bay Enhanced Watershed Management Program Pursuant to Los Angeles County Municipal Separate Storm Sewer System (MS4) Permit (Order R4-2012-0175; NPDES Permit No. CAS004001)" on the following interested parties in said action by submitting a true copy thereof via electronic mail to the email addresses below:

California Regional Water Quality Control Board, Los Angeles Region c/o Sam Unger Executive Officer samuel.unger@waterboards.ca.gov

Howard Gest
Burhenn & Gest LLP
624 Grand Ave Suite 2200
Los Angeles, CA 90017
hgest@burhenngest.com

State Water Resources Control Board,
Office of the Chief Counsel
c/o Adrianna Crowl,
Staff Services Analyst
Adrianna.Crowl@waterboards.ca.gov
waterqualitypetitions@waterboards.ca.gov

Eric Conard Senior Associate County Counsel 648 Kenneth Hahn Hall of Administration Los Angeles, CA 90012-2713 econard@counsel.lacounty.gov

/// /// /// /// POS Page 2
Request for Appointment of Separate Counsel

Christi Hogin
Jenkins & Hogin
Manhattan Towers
1230 Rosecrans Suite 110
Manhattan Beach, CA 90266
chogin@localgovlaw.com
llanger@localgovlaw.com

Reva Feldman
City Manager
City of Malibu
23825 Stuart Ranch Road
Malibu CA 90265
RFeldman@malibucity.org

I declare under penalty of perjury under the laws of the State of California that the foregoing is true and correct.

Executed on August 18, 2016, at Santa Monica, California.

Arthur S. Pugsley

Tother S. Dugsley

Exhibit Q- Regional Board Chair letter to Petitioners Denying Request for Separate Counsel, dated September 6, 2016

Filed in Support of Petition of Natural Resources Defense Council and Los Angeles Waterkeeper for Review of Los Angeles Regional Water Quality Board's September 7 Vote to Take No Further Action to Review Executive Officer's Approval of the North Santa Monica Bay Enhanced Watershed Management Program Pursuant to the L.A. County MS4 Permit





Los Angeles Regional Water Quality Control Board

DENIAL OF PETIONERS' "REQUEST TO APPOINT SEPARATE COUNSEL FOR ADJUDICATIVE AND PROSECUTORIAL/ADVOCACY FUNCTIONS AND POINTS AND AUTHORITIES IN SUPPORT THEREOF"

IN THE MATTER OF
PETITION TO REVIEW EXECUTIVE OFFICER APPROVAL OF
NORTH SANTA MONICA BAY ENHANCED WATERSHED
MANAGEMENT PROGRAM
PURSUANT TO LOS COUNTY MS4 PERMIT
ORDER NO. R4-2012-0175
(NPDES PERMIT NO. CAS004001)

On November 8, 2012, the California Regional Water Quality Control Board, Los Angeles Region (Los Angeles Water Board or Board) adopted Order No. R4-2012-0175, Waste Discharge Requirements for Municipal Separate Storm Sewer System (MS4) Discharges within the Coastal Watersheds of Los Angeles County, except those Discharges Originating from the City of Long Beach MS4 (MS4 Permit).

The MS4 Permit allows Permittees the option to develop an Enhanced Watershed Management Program (EWMP) and provides that the Los Angeles Water Board itself or the Board's Executive Officer, on behalf of the Board, may approve or deny an EWMP. Pursuant to the MS4 Permit, the City of Malibu, the County of Los Angeles, and the Los Angeles County Flood Control District submitted a draft EWMP for the North Santa Monica Bay Coastal Watersheds to the Board for review. On April 19, 2016, the Executive Officer, on behalf of the Board, approved the North Santa Monica Bay EWMP.

On May 19, 2016, the Los Angeles Waterkeeper and Natural Resources Defense Council, Inc. (Petitioners) submitted to the Los Angeles Water Board a "Petition for Review of Los Angeles Regional Water Quality Control Board Executive Officer's Action to Approve the North Santa Monica Bay EWMP Pursuant to the L.A. County MS4 Permit." At its regularly scheduled meeting on September 7, 2016, the Los Angeles Water Board will consider whether or not to review the petition. If it chooses to review the Executive Officer's approval it will do so at a future Board meeting.

On August 18, 2016, Petitioners submitted to the Los Angeles Water Board a "Request to Appoint Separate Counsel for Adjudicative and Prosecutorial/Advocacy Functions and Points and Authorities in Support Thereof". As explained below, the Chair of the Los Angeles Water Board denies the request to appoint separate counsel.

Petitioners' Request:

The Petitioners request that the Regional Board assign separate counsel to advise the Regional Board in its consideration of the petition and assert several bases for this request. They contend that Petitioners' due process rights are at stake, asserting that due process requires a fair hearing before a neutral or unbiased decision-maker. Petitioners point out that California's Administrative Procedure Act (APA) states that "[t]he adjudicative function shall be separated from the investigative, prosecutorial, and advocacy functions within the agency." (Gov. Code § 11425.10(a)(4)). Based on this provision of the APA, they argue that there is "at least a potential conflict by the failure to ensure separation of counsel's advocacy and adjudicative roles." They assert that the "appeal" of the "North Santa Monica Bay EWMP approval, or in fact an appeal to the Regional Board of any staff action, creates conflicts for counsel that must be addressed at the resulting hearing." They also assert that due process requires the separation of adjudicative and prosecutorial/advocacy functions regardless of whether such separation is mandated by the APA. Petitioners also state that the failure to separate advocacy and adjudicatory functions by itself can result in the invalidation of an administrative agency decision, citing to County of Los Angeles and Los Angeles County Flood Control District v. State Water Resources Control Board and Los Angeles Regional Water Quality Control Board, Los Angeles County Superior Court Case No. BS122724.

Chair's Determination:

Petitioners' request is DENIED.

The Petitioners fundamentally misunderstand or misstate the provisions of the MS4 Permit and this proceeding before the Los Angeles Water Board in considering their petition. In the MS4 Permit, the Board delegated to the Executive Officer the authority to approve the EWMPs and allowed a permittee or member of the public to seek the Board's review of the determinations made by the Executive Officer. Pursuant to California Water Code section 13223(b), actions that can be taken by a regional board include such actions by its executive officer pursuant to powers and duties delegated to him by the regional board. In other words, delegated actions of the executive officer are considered actions of the regional board. Thus, in this case, the proceeding before the Board is a meeting for the Board to consider whether or not to review the Executive Officer's action taken on its behalf, i.e., it is a reconsideration of a Board action. It is not an "appeal".

Government Code section 11400.10, states that this chapter is applicable to an adjudicative proceeding commenced on or after July 1, 1997. Government Code section 11405.20, defines an "adjudicative proceeding" as "an evidentiary hearing for determination of facts pursuant to which an agency formulates and issues a decision." The Board's proceeding whether to consider the petition is not an adjudicative proceeding because the Board will not be taking evidence or issuing a decision regarding the petition. Further, nothing in the Porter-Cologne Water Quality Control Act or the Clean Water Act requires an adjudicative proceeding for this matter.

Although the APA does not apply to this proceeding, even if it did there would be no obligation or due process requirement to appoint separate counsel. Government Code section 11425.10 provides that "[t]he adjudicative function shall be separated from the investigative, prosecutorial, and advocacy functions within the agency...." (emphasis added.) This proceeding involves none of these functions. This is a proceeding to consider a petition to review a determination by the Executive Officer on behalf of the Regional Board. The proceeding is not an investigation. No

investigative order is under consideration, and no investigation functions are involved in this proceeding. Likewise, the proceeding does not involve a prosecution. Neither sanctions, liability, nor criminal, civil, or administrative penalties of any sort are being sought during this proceeding. There is nothing to prosecute, and, therefore, no prosecutorial function is involved.

Board staff and attorneys also have no advocacy function in this proceeding. Board staff will present and explain the action taken by the Executive Officer and similar to the underlying permit proceeding, neither staff nor attorneys have or will act as an advocate as if they are a party. Typically, the Board does not designate its staff as a party for permit proceedings. Here, as in virtually all permit proceedings, staff's proposals, recommendations, and their participation exists for the purpose of advising and assisting the Board. Likewise, attorneys for the Board advise and assist the Board, which includes the Board members and its entire staff. Howitt v. Superior Court (1992) 3 Cal. App. 4th 1575, 1585, held that, "[b]y definition, an advocate is a partisan for a particular client or point of view." It is possible that the Board might determine that an advocative approach could assist the Board its determination. That seldom occurs and is certainly not the case here. Given the nature of this proceeding, assigning a separate staff to "advocate" on behalf of a particular position would not further the development of the issues before the Board. In the end, attorneys for the Board cannot be serving as a representative for both the decision maker and the "advocacy staff" if there is no advocacy staff to begin with. Absent specific Board direction to create an advocacy staff, in a non-prosecutorial, noninvestigative proceeding, staff's role is well-settled. Staff and attorneys merely advise the Board members.

Assuming arguendo that some limited advocacy function takes place (which is expected not to occur), it would still be true that these proceedings involve a non-prosecutorial proceeding. Government Code section 11430.30 expressly allows Board staff to advise the presiding officer on issues in non-prosecutorial adjudicative proceedings. The provisions of Government Code sections 11430.10-11430.80 obviate the need for a separation of functions in non-prosecutorial proceedings. Subject to limited exceptions, Government Code section 11430.10 generally prohibits communications concerning issues in a pending adjudicative proceeding between the presiding officer and an employee of the agency. One such limited exception is found at Government Code section 11430.30, which provides in relevant part:

A communication otherwise prohibited by Section 11430.10 from an employee or representative of an agency that is a party to the presiding officer is permissible in any of the following circumstances:

- ...(c) The communication is for the purpose of advising the presiding officer concerning any of the following matters in an adjudicative hearing that is non-prosecutorial in character:
- ...(2) The advice involves an issue in a proceeding of the San Francisco Bay Conservation and Development Commission, California Tahoe Regional Planning Agency, Delta Protection Commission, Water Resources Control Board, or a regional water quality control board.

This exception indicates that the Legislature has recognized that communications that would customarily be prohibited are appropriate for Board staff during a non-prosecutorial adjudicative proceeding. (Gov. Code, § 11430.30, subd. (c)(2).) By the same token, a separation of functions in such circumstance is not necessary.

In addition, Petitioners' reliance on Nightlife Partners, LTD. V. City of Beverly Hills (2003) 108 Cal.App.4th 81, is misplaced and easily distinguishable. Nightlife Partners involved a city attorney who served in conflicting functions in different phases of a proceeding about the plaintiff's application for a cabaret license. The attorney advocated to the decision maker (executive staff) that it should determine that the application was incomplete, and the decision maker rejected the application on that basis. Thereafter, the same attorney also served as the advisor to the hearing officer during the plaintiffs' subsequent administrative appeal of that ruling. Unlike the city attorney in Nightlife Partners, the Board's attorneys are not tasked with an advocacy function in the proceeding. Nightlife Partners did not even involve the exercise of dual functions in the same proceeding. It certainly did not rule that a public body was required to task its staff with an advocacy function when it reviews an Executive Officer's action made under its delegated authority. Perhaps most significantly, however, unlike the Board staff, the city attorney in Nightlife Partners did not have the benefit of an express grant of statutory authority to advise the presiding officer off the record on any issues in a non-prosecutorial adjudicative proceeding. As Board staff is not tasked with an advocacy function in the instant proceeding, and because Government Code section 11430.30, subdivision(c)(2) allows for such communications and is expressly limited to the Board (and a very small number of other agencies), Nightlife Partners has no application to this proceeding.

Following the Los Angeles Water Board's adoption of the MS4 Permit in 2012, multiple parties to that proceeding, filed petitions seeking review by the State Water Resources Control Board (State Water Board). Some petitioners contended, among other assertions, that their rights to due process of law were violated because of the Los Angeles Water Board's failure to appoint separate counsel to advise the Board. In its Order, the State Water Board concluded that in a permitting proceeding, water board counsel have an advisory role, not an investigative, prosecutorial, or advocacy role. The State Water Board further stated that "[b]ecause counsel and staff are advisors to the Board rather than advocates for a particular position, the same counsel may advise staff in the course of development of the permit and the board in the adoption proceedings." See State Water Board Order WQ 2015-0075, at p. 71. It follows that in a non-adjudicative and non-investigatory or prosecutorial proceeding involving the Board's review of actions its Executive Officer takes under the Board's delegated authority, there is even less basis for assigning separate counsel in this matter.


So determined:

Irma Muñoz, Chair

Sept, 6, 2016

Exhibit R- Regional Board Staff PowerPoint Presentation at September 7 "Meeting" Regarding Petition of May 19

Filed in Support of Petition of Natural Resources Defense Council and Los Angeles Waterkeeper for Review of Los Angeles Regional Water Quality Board's September 7 Vote to Take No Further Action to Review Executive Officer's Approval of the North Santa Monica Bay Enhanced Watershed Management Program Pursuant to the L.A. County MS4 Permit



Part VI.A.6 – Regional Board Review

6. Regional Water Board Review

Any formal determination or approval made by the Regional Water Board Executive Officer pursuant to the provisions of this Order may be reviewed by the Regional Water Board. A Permittee(s) or a member of the public may request such review upon petition within 30 days of the effective date of the notification of such decision to the Permittee(s) and interested parties on file at the Regional Water Board.

Petition for Review and Summary of Contentions

- May 19, 2016 Petition for Review of EO's Action to Approve the NSMB EWMP filed
 - *issue with ASBS 24 portion of area only
- Petitioners allege that EO improperly approved the NSMB EWMP despite its failure to:
 - "comply with the relevant terms of the MS4 Permit,"
 - "comply with the conditions of State Board Resolution No. 2012-0012 ('ASBS Exception')," and
 - "consider relevant, available ASBS stormwater and nonstormwater data and to comply with the ASBS Exception's prohibition against non-stormwater discharges."
- Remedy Sought Invalidation of EWMP approval

Options

- The Regional Board may either:
 - Decide to review the petition on its merits at a subsequent meeting; or
 - Decide not to review the petition. In which case, there will be no further Regional Board proceedings.
- Staff are not making a recommendation.

I. Background:

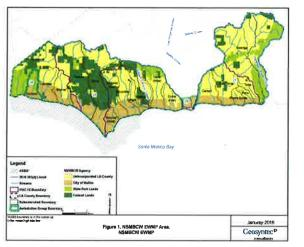
A. NSMB EWMP and ASBS 24 Geography

NSMB EWMP:

- 86 square miles
- tributary to Santa Monica Bay
- 20 subwatersheds, 10 drain to ASBS 24

ASBS 24:

- · 24 coastal miles
- largest ASBS along mainland of Southern CA



I. Background:

B. Ocean Plan and ASBS Special Protections



- Adopted 1972
- Establishes water quality objectives
- Applicable to both point source and nonpoint source discharges
- Prohibits discharge of waste to ASBS unless exception is granted

- I. Background:
- B. ASBS Exception, Resolution No. 2012-0012
- Exceptions to discharge prohibition conditionally allowed
- 2004: State Board notified entities that they must cease discharges into ASBSs or request exception
- 27 entities submitted applications for an exception
 - Including City of Malibu, LA County, and LACFCD for their MS4 discharges

1. Background:

B. ASBS General Exception

March 2012: State Board adopted General Exception to Ocean Plan for 27 applicants, provided:

- Discharges are authorized (e.g., covered under a MS4 permit)
- 2. Authorization incorporates all the "ASBS special protections"

LA County, LACFCD, and City of Malibu MS4 discharges to ASBS 24 meet these criteria.

I. Background:

C. ASBS Compliance Plans

For point sources, such as MS4 discharges:


- ASBS Special Protections require a "Compliance Plan" to address:
 - Prohibition of non-stormwater discharges
 - Requirement that stormwater discharges do not alter natural ocean water quality
- Permittees prepared an ASBS Compliance Plan:
 - Draft 09/2014
 - Revised in response to State Board comments 09/2015; under review
 - Additional monitoring in winter '15-'16

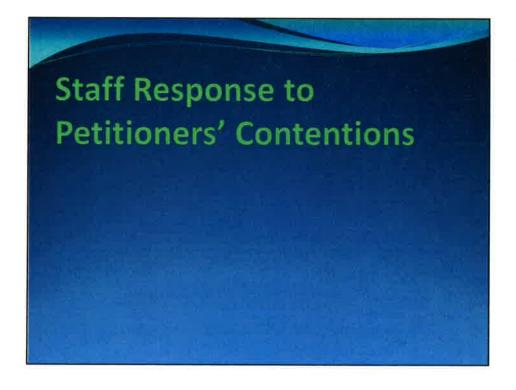
I. Background:

C. ASBS Monitoring Data Evaluation

Assessment process:

- 1. Ocean water quality within the ASBS relative to natural ocean water quality; and, if necessary:
- Linkage between altered ocean water quality & adjacent MS4 stormwater discharges.





II. NSMB EWMP - Development, Review, and Approval Process

- Notification of intent June 2013
- EWMP work plan June 2014
- Draft EWMP June 2015
- Board staff written comments October 2015
- Revised EWMP January 2016
- Executive Officer approval April 19, 2016

II. NSMB EWMP – Stakeholder Input during Review Process

- TAC meetings July 2013 Aug. 2014
- 2-month long public review & written comment period June 29, 2015 Aug. 30, 2015
- Public workshops June 29, 2015, Nov. 5, 2015, Mar. 3, 2016
- Opportunity for oral comments at 2nd and 3rd workshops
- Board staff meetings with Petitioners and Heal the Bay Feb. and Mar. 2016

III. Petitioners' Two Main Contentions

- Ocean Plan General Exception (ASBS) stormwater standards & prohibition against non-stormwater discharges not applied in EWMP
- 2. ASBS stormwater and non-stormwater data not considered or utilized in the EWMP, including the Reasonable Assurance Analysis (RAA)

Application of ASBS Standards 1. ASBS Stormwater Standards 11. ASBS Non-Stormwater Discharge Prohibition

III.A. NSMB EWMP utilizes ASBS stormwater standards

- EWMP implements Receiving Water Limitations (Permit Part V.A), which include:
 - Numeric objectives, Ocean Plan Table 1
 - No alteration of natural ocean water quality in an ASBS
- Data comparison to ASBS standards Attachment E, NSMB EWMP
- EWMP implements ASBS Special Protections prohibition on discharge of trash

III.D. NSMB EWMP, including the RAA, utilizes ASBS non-stormwater standards

The EWMP prohibits non-stormwater discharges to the ASBS consistent with Ocean Plan General Exception requirement:

- EWMP Section 4.1.1, Non-Stormwater Discharge Screening to eliminate 100% of non-stormwater discharges
- EWMP Section 5.3.2, Reasonable Assurance Analysis Dry Weather to evaluate requirement to eliminate 100% of non-exempt, non-stormwater discharges

III.D.1. The RAA is consistent with ASBS Non-stormwater standards (cont.)

Dry weather RAA <u>does not</u> "establish compliance" with nonstormwater discharge prohibition:

- Purpose of RAA ≠ "establish compliance"
- "Four part test" <u>does</u> provides evidence regarding impact of non-stormwater discharges on receiving water
- Compliance based on outfall screening and monitoring data

III.D.1. The RAA is consistent with ASBS Non-stormwater standards (cont.)

- Dry weather RAA is consistent with SMB Beaches Bacteria TMDL
 - EWMP does <u>not</u> propose a new compliance schedule or new limits
 - 5 years of data used; reevaluate regularly through adaptive management
- Dry weather RAA criteria are consistent with nonstormwater discharge prohibition ("Four part test")

Consideration & Utilization of Available, Relevant ASBS Data

- L ASBS Stormwater Data
- II. ASBS Non-Stormwater Data

III.B. NSMB EWMP considers relevant, available ASBS stormwater data

"No MS4 discharge monitoring data were available at the time of this assessment" is Petitioners' focus.

- However, evaluation of ASBS stormwater discharge data and ocean receiving water data in Appendix E.
- 2. Sentence addresses MS4 outfall monitoring data only (not receiving water data, which is addressed in Section 2.1.2)
- 3. Characterizes MS₄ outfall data availability for entire EWMP area

III.C. ASBS Stormwater Data Not Appropriate for RAA

- ASBS stormwater data not sufficient to modify RAA model inputs
- 2. No linkage shown between MS4 stormwater data and ocean receiving water quality data in ASBS; therefore, not considered category 3 pollutants

III.C. Discharges Not Causing Alteration of Natural Ocean Water Quality

Evaluation of Appendix E found:

- Paired outfall data found Permittees' discharges were not causing altered ocean water quality
- Data consideration of Appendix E found additional or different BMPs in the EWMP not needed to protect ASBS 24.

III.E. NSMB EWMP and RAA consider ASBS non-stormwater data

Petitioners mischaracterize extent and outcome of non-storm-water outfall inspections (2012-2013).

- 31 outfalls (not 13) inspected
- of 251 inspections, ~10% unauthorized/undetermined
- discharges ceased or significantly reduced by 2013
- "hillside dewatering" or "natural stream" flows are allowed non-stormwater discharges

III.E. NSMB EWMP and RAA consider ASBS non-stormwater data (cont.)

- Petitioners focus on distinguishing between flows that reach the surf versus the beach; however
 - EWMP commits to eliminating discharges of non-
 - authorized, non-stormwater, whether they reach the surf or not.

III.E. NSMB EWMP and RAA consider ASBS non-stormwater data (cont.)

Petitioners incorrectly state that dry weather RAA considers no data; however

- Five years of shoreline bacteria monitoring data used (NSMB EWMP Table 31), and
- EWMP contains more up-to-date data than Compliance Plan (2014-2015 vs. 2012-2013)

III.E. NSMB EWMP and RAA consider ASBS nonstormwater data (cont.)

Petitioners criticize additional "dry weather screening" pursuant to the Ocean Plan General Exception.

- More data appropriate highly variable nature of nonstormwater
- Screening schedule is misinterpreted 50% of screening complete by 12/16, not 12/17
- Many measures in Appendices B and D of the EWMP address non-stormwater discharges and are ongoing

III.F. ASBS Compliance Plan Status

- Revised Compliance Plan is under review
 - Revisions included additional sampling, monitoring, and reporting
- Ocean Plan General Exception does not require ASBS Compliance Plan approval prior to inclusion in SWMP/EWMP
 - Adaptive management process can be used if there are additional changes to Compliance Plan

Conclusion

Contrary to Petitioner's contentions, the NSMB EWMP:

- Applies the proper standards from the Ocean Plan's ASBS Special Protections, including the prohibition on non-stormwater discharges
- Appropriately considers and utilizes available ASBS stormwater and non-stormwater data
- Demonstrates reasonable assurance that implementation of the EWMP will meet all applicable standards