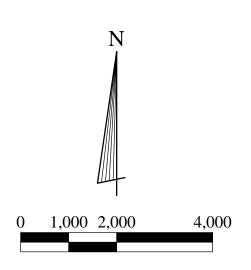


Aerial Imagery per U.S. Department of Agriculture (USDA) - Aerial Photography Field Office, National Agricultural Inventory Project, flown May 29, 2012.



# **Existing Points of Diversion and Rediversion (NAD 83 Coordinates - No Physical** Change to Location of Point of Diversion or Point of Rediversion):

Point	Description
Diversion	Located N.2,275,755' and E.6,062,020', California Coordinate
(Waterfall Gulch)	System, NAD83, Zone 2, being within the NW¼ of NW¼ of Section 28, T18N, R17W, MDB&M.
Rediversion (Newman Gulch)	Located N.2,286,936' and E.6,061,896', California Coordinate System, NAD83, Zone 2, being within the NE¼ of NE¼ of Section 16, T18N, R17W, MDB&M.

### **Proposed Off-Stream Storage Reservoir:**

<b>Reservoir</b>	Description
Summers Lane	Located within the NW¼ of NW¼ of Section 16, T18N, R17W, MDB&M.

#### **Place of Use (No Change):**

Within the boundaries of the City of Fort Bragg Service Area, within Section 31, T19N, R17W, MDB&M, Sections 6, 7, 8, and 18, T18N, R17W, MDB&M, and Sections 1, 12, and 13, T18N, R18W, MDB&M, as shown on maps filed with State Water Resources Control Board.

Legend:

**T18N T19N** 

Authorized Place of Use



Proposed Pipeline

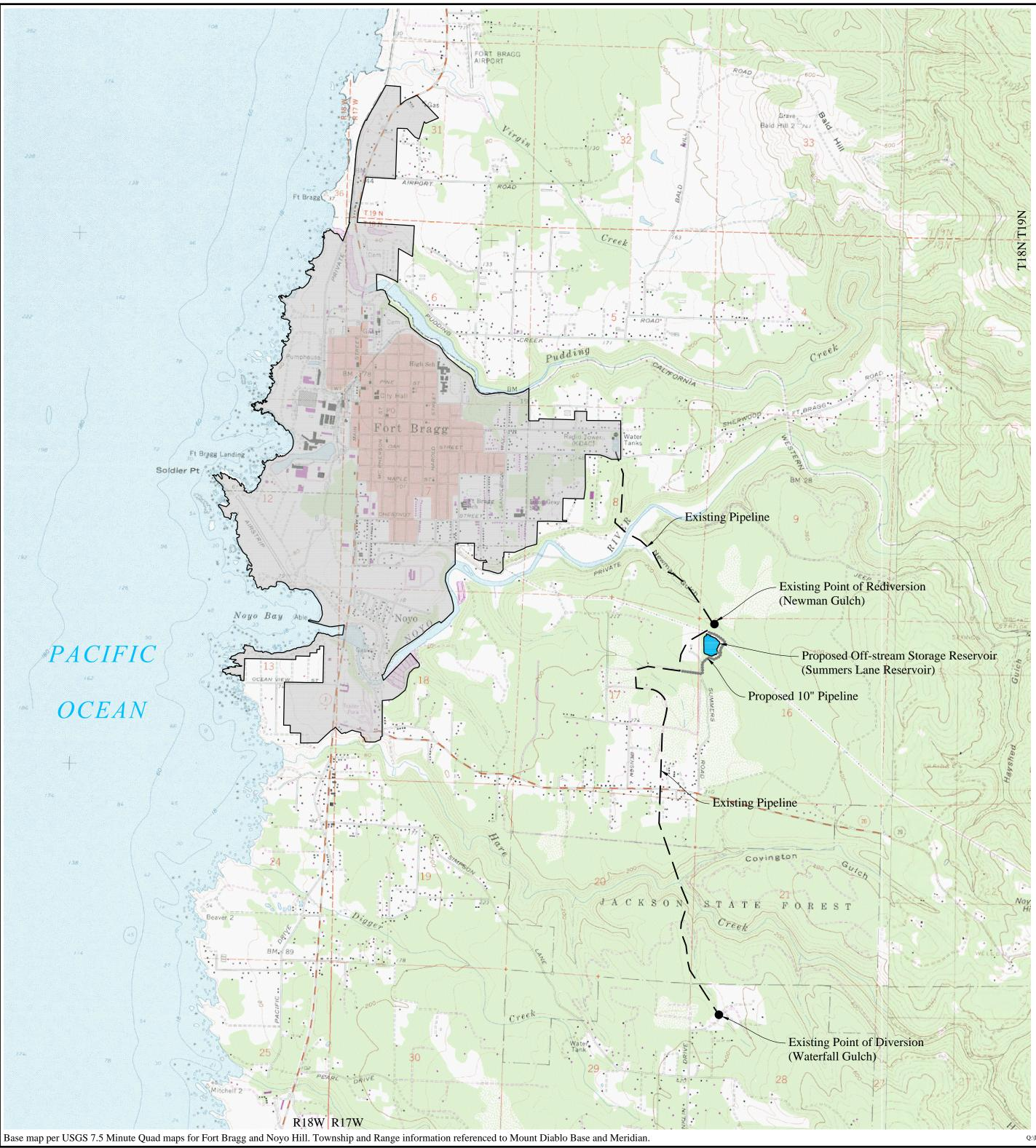
- Existing Pipeline

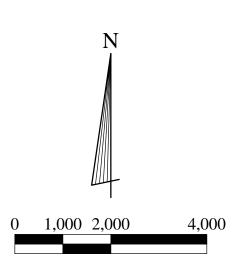
Map to Accompany Petition for Change for Water Right License 12171 (A025418) City of Fort Bragg

Mendocino County, California

Wagner Bonsignore

Proposed Off-stream Storage Reservoir (Summers Lane Reservoir)





### **Existing Points of Diversion and Rediversion (NAD 83 Coordinates - No Physical Change to Location of Point of Diversion or Point of Rediversion):**

Change to Elocation of I only of Diversion of I only of Real version).	
Point	Description
Diversion	Located N.2,275,755' and E.6,062,020', California Coordinate
(Waterfall Gulch)	System, NAD83, Zone 2, being within the NW¼ of NW¼ of Section 28, T18N, R17W, MDB&M.
Rediversion (Newman Gulch)	Located N.2,286,936' and E.6,061,896', California Coordinate System, NAD83, Zone 2, being within the NE <sup>1</sup> / <sub>4</sub> of NE <sup>1</sup> / <sub>4</sub> of Section 16, T18N, R17W, MDB&M.

## **Proposed Off-Stream Storage Reservoir:**

Reservoir	Description
Summers Lane	Located within the NW¼ of NW¼ of Section 16, T18N, R17W, MDB&M.

# Place of Use (No Change):

Within the boundaries of the City of Fort Bragg Service Area, within Section 31, T19N, R17W, MDB&M, Sections 6, 7, 8, and 18, T18N, R17W, MDB&M, and Sections 1, 12, and 13, T18N, R18W, MDB&M, as shown on maps filed with State Water Resources Control Board.

Legend: Auth

Authorized Place of Use

Point of Diversion or Rediversion

Proposed Pipeline

Existing Pipeline

Map to Accompany Petition for Change for Water Right License 12171 (A025418) by City of Fort Bragg

Mendocino County, California

Wagner Bonsignore Consulting Civil Engineers, A Corporation