power 476 United Atolics of america Acoust of Conforming to me to whoma there fromto 11:24.16 please cine kenting ! peterious emper cent provincione of in gens of the united blotter approved the entirely of differentes and an eliqueaning again hum. dead and fifty substitud that the incepted the lease of Chileminana anna peter states to renterme homeing dance. million ethani lumela sie salapid the secondary of party mund citting whent bearing and consefermed dans purey our photes came showers the Engenhalises of the lover of Emergennia du prompaint for the mile and coiner of que's downed by Millings arranged from Time to time: and whenever is approved by the bestighantery the aguer y the said- samuel office humber 200 a sound was afreenabled. 300 as one shows and eight human smal security and arrest sections so consortences and its promisions of laws star ats hines of terming and Own Conside Conside hearing this described from been comy and people overegot or merordance with law; the free frequenced has been much to att state for the some inter of the parties of the security of parte-et etterifie : build limete buring autimated sin burglinger loosently could attended no fortune to men. Therety the 1200. 1207. 1816. 1821. 1222 1800 amos particula of 1272 and 1275 becausely and Overflowed Lands Landboughering Commenty Presentages the same a wheath wind a descrip-Thereign see is of sums a think mount Brack member as of himself 14 a or a marketing parties of oris 1 12. 00. 02 ou ou ou se Pricions of said norman on in 9. a it of is to bear server and parties of quet ser up so age are an are arrest see in the care of or the Anna se sail see in at sit sommer portains of said 16. st sa st. spice annual. is the safe to a the season so the season of and species ing see up amore so as sp out of 66 Continue of mis 12 4 the south and set so Sp i'd Co or her then so much pertine of that the 7-17- 19 and so at 94 1 to the and person front see the descendent on foregons, all of lowership and

ordered formany south of philosophy and the above demand of the second forman south for a phasilian count statement for the south forman south forman south forman south forman statement of the south forman statement of the south forman south formal south forman south so

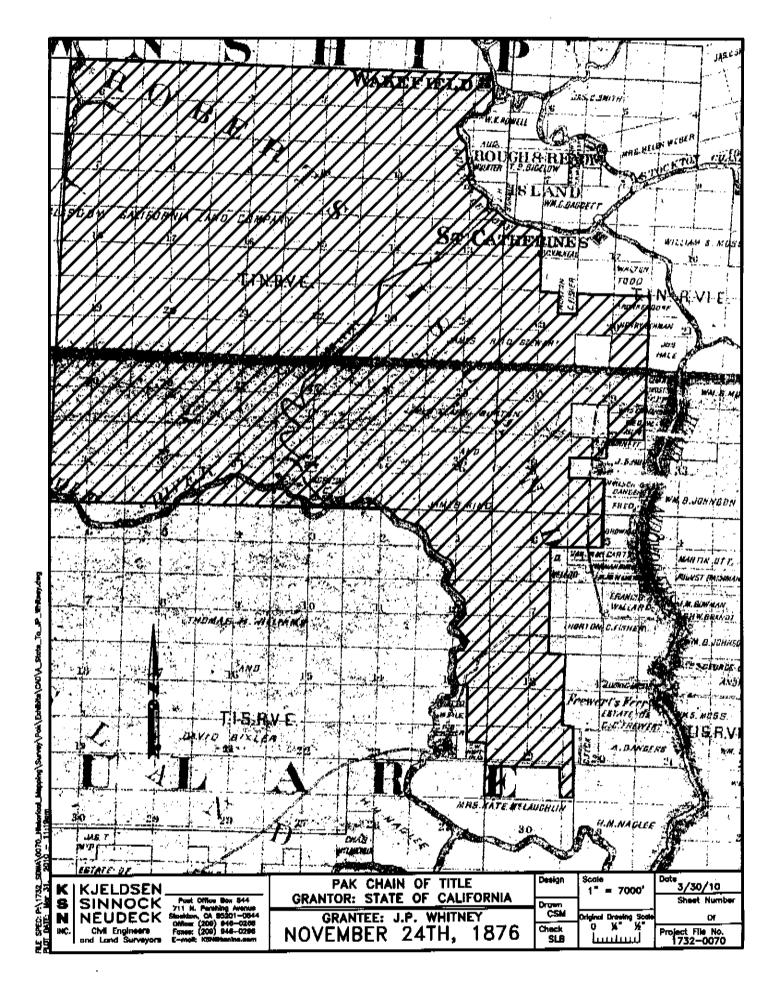
Mellinen Deranio Lawrence of Wines Cost Cultur Showers Charle Secretary of Errice

Comming Maritadian Beauther of Africa of most set of there of the second the second of the second of the second the second the second of the s

Le orace est ile sequent & production from 1900 and

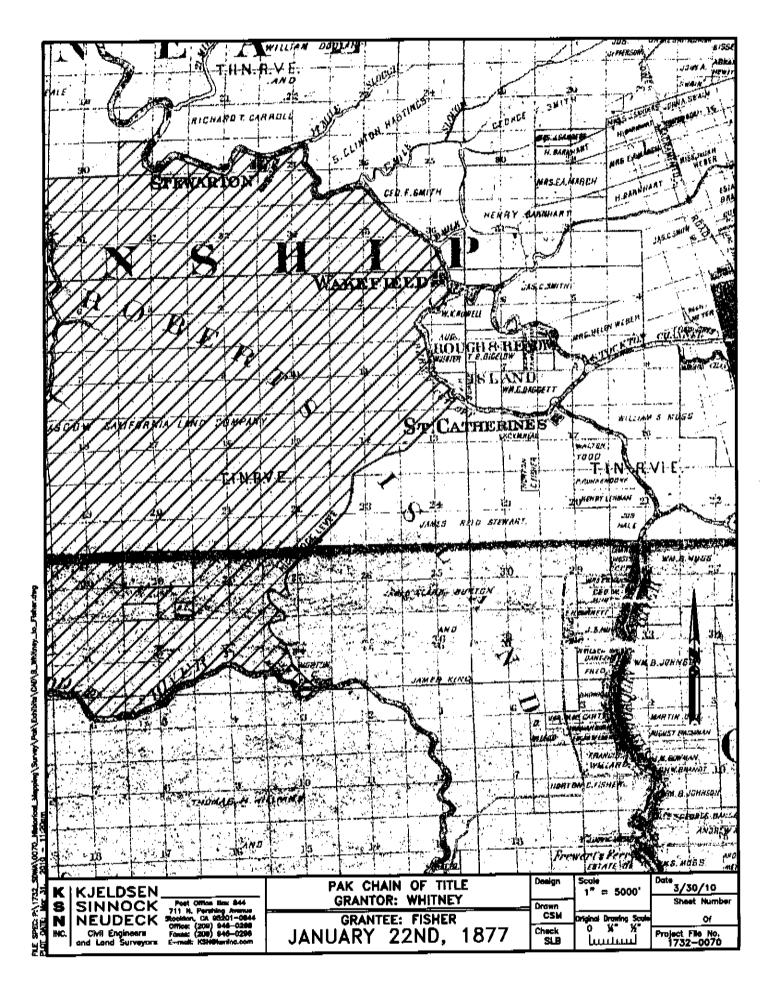
State of brieforman Christist blesses of Consum bearing to be to solve to s

what of Congress of the United Attacks experienced the turney engine story of Repterosters. A & Can Thousand engine united to the second and the second and



Joel O. Montrey. This andertiers, mode the Goodfle & feet, thouse duy of Dumber one themsand ing e at right at of beginning Moston b. Gisher Gundred and wenty in the Jul P. Whitney fruity of the first recolutionmente partiand of Coston 6. Fisher party of the second great, Its my wise applied nesette, That the said farty of the first frait, for our rivder and in consideration of the sum of Sixty two thousand finds France and hundred & rivard, Told Coin of the United States of other with dinerica, to him in band paid by the said fronting ucond the second part at or before the inscaling and deline : Whereof of these presents, the recipil whout is hereby acknowledge set their Has granted, bugained, weld conveyed and confirmed and by these presents I ver grant, bargain, sell, works and confism unto the said faity of the second for and to sur his and assigned forever, All three frequent . I france of land situate and being on About have jourgeness County, Otale of California, described antifall , of Samuery 🖁 The metional facts of the South East 14 of Setting A ja seeman worth wir (20) and of Section Thinty six (36) horing . in and for of Misky Dlongs in Townships 2 Anthe Change & pleased Larren Mont weath Meridian Duline Buty two (03) And march the (1) Mity for (4), Outh 1/2 of Section There in to me to His fraction of factor Sections Twenty six (20) Teresty ted the said 1-9). Twenty eight (21), Tresty nine (2). Thirty for and that and Thirty in (66) Going South and Street of the A e said done Joanin Sires and of Outer Thirty one (1) lying a much the East and Ante of Whitey Daugh, in Township commenter we Ageth lang; a Casty xi in the inthe Strendian Section her ouquain-Two (2), There (1), Fing (1), Six (1), Sweet (1) 1 thousepers Sight D), Aire (9), Fire (10), Eleven (1), Sifteen (4) Sistem (1), Gives tens (17). Eighter (1), Ainthon answer and Lioner dow Mitlaffired. (1), Birty, on GI, Antho 1/2. South Want 14, And of Sout East Id. and South State It of Salt Sandagin

of sections one (and timber (3) lying Hest of the Say Diggin Clive, Grand Cutoff and Duck Blough Off partitional furte of sections Thisteen (3), Furtien (4) The styles (22) and Twenty swen (21) logung dest of Stack Oridate Lever which extends soon theres thatite to Middle Cliver, the fractional fruit of Section The to four of lying between Vigle Clidge and Middle Chier, and the frastional funt of dutions Thirty two bay and Mitty three (3) Cying Anth of Middle Liver in Tour Settings One V. Turcher (2), and Thirtier Win Town printly of Sections There (1) Time (1) and Six (6) Syring And for the Cline, in Townships I Swith Jung & back. will Diffe Meridian. Section . Fronte .. (14) S. Hours all three feed, Twenty founders. Twenty save west most The fearth real frusts of sections wisters it Twenty some I Timberty two (42), Twenty and (46) Twenty serow (24) Mostly Live (10) and Thirty six (11) lying East of Friendle Conv. Townships I North Change & Coult, Containing in the whole about Twenty singlet the man not some borned applifiture and a matinfine less advertible (a grow that and Together with all as all singular the true occute beild amost and application was theren to belonging or in anywise africationing, and the reverse a most per see second, remainder and remainders united insuese and first to thereof land also all the solute sign title, interest front reter produces in a claim and demund whatever, as well in ever as in excellen of the said fast, of the frest parts of in a to the alone described for source, and wary fast and for cet thereof, with the apprettenessed To base with to hold, all and singular, the above mentioned and The or book proceedings, higher willies , the appropriate manual



Antany Partie I at the request of & d. Olendricks dept 11 to d. D. 10gg at 10 mins fruit 10 Colock a. On. 75 D 480 This Indicative, made the twentieth day of James . The showand eight himdied and seventy seven. Commen Burton The Glasgow Bulgforman 6. Fisher of the bity of Sundows England Land Company (Similar). of the first part, and and The Mayor California Sand Confung (Similar) a confunction, of the second part, Witnessth, other the end party of the first fact for and in consideration of the sum of Faften thousand framedo Sterling to him in hand fraid by the said party if the second fait, at or before the ensealing and delivery of the presentes the weight whereof is hereby returned god and in further ameideration of the feture payments amounting to about Sisty etimeand from de stirling and sever thousand fine hundred fully paid up shores of Jew franche and in the Glanger Colifornian Sand Company Similed so per articles of agreement copy hereto attached. Hathe granited, burgained, sold conveyed and confirmed and by where presenter Doth grant bayain, sell muy, and confirm unto the said party of the seems part its encurer and marigner former, all their prime and panels of land situate and bring on Roberte Deland, dan Jongmin launty, Itale of lealifornia, described as follows 1 The fractional parts of the South East 14 of Section- Twenty five (ac and of dution Thirty six Od) equing East of Orchistry Slungh in Township i Stath. Clange at East. mount Diable Orientiam Section Shirty to (a) Edity stree (3) Edity four 64 doubt to

~ (27), Eventy eight (20) Swenty mine (49) Thirty five B. med thirty sie (16) lying double and breat of the Son for quin live and of Section Chief one All tying best and And of Orkindry blough in Trumbife a duth anyo where Brement Dull Branding Section Line Stan is Time to Since to shirt Sum (is highe to dime to Sim (is Elementis Siften (is Sitem (6) Summer (17) Eighter is directed 19) Time to live of and Obert 14 Anth 11 of Small East " and durch Orace to of South East 1/4 of Section Twenty nine py), the feetimest parte of Sections One (1) and Timber (the lying Met of the San Jonguin Piver, Clume but off and Duck Slong the fractional parts of Section Thinker (10), Timber Tuesty to Cas and Twenty seven (2 / Spring West of Chigh days Sens which extends from aum out off to middle lim the free part of Section dility for the lying & Trum Right Ridge and Brittle inen and the fractional of of sections thirty to cris much stirty sheres lying chret of misele are in dimentif . And any o tent. Com Ointle minisian who furtimed doubt half of rection the med for (ou) Tumbife I doubt Range Fine (s) Ent weafite si dutino meros timelaria, and Siduteres in Surraching 1 Mith Cange & Ent Count Dieble Counting Dailine fraction of Sections dive as and sie as lying duth of aniel Min in Formships , doubt langer or East Count Diels Davidian Sailinna Friender City Differe (10), Junty when 20) Twenty form (24) Turnity five (20) and the Frantismal Fig. of helieve sistem (is directly one (as) Townty two to it the un aid Timenty sevents of delicty fine (it) and thirty will lying but of middle River Tombeliefe the Rough a Containing in its while about Twenty eight shown one hundred and fiften and eventy fire durch state, (asy a. Topeller with all and singular she to

sel through with the appart. wer To have and to held, all and singular the about not received formisees together with the affection to the said party of the second part its success signs former and the said party of the first part for himself and him him who said granted premises in de quiet and persualle pression of the said fresty of ... the sund part its encurred and migue against the is party of the first part and his hire and against Il and every person whomever, lawfully staining or to in the same shalfwill warrant and by where fre. & forest defond & Niteur Whenf the said party of the first part hack havents set his hand and Morton & Fisher Class tigner Sealed To Delivered in presence of sommetanty. The under met 14 on the 11 thine of shed prize new striken intend the word half invested before sign Jammilety. State of Belifornia (se han Jangerin) Our shire Bightenth day of stap. and me downed eight hundred and en beforemer Jaronowbarty a detay Public in a he said bounty of San Jonguin framally ap. and stome that he seemed

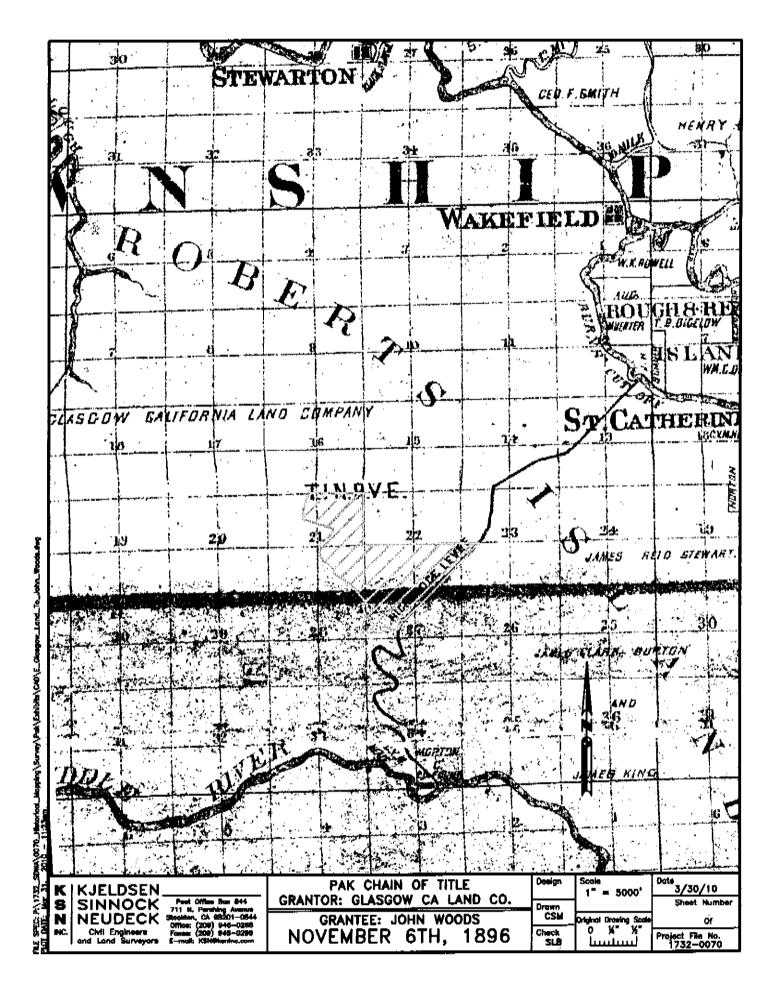
Autifunt first when writher, Jammbuty Many allie Chaicles of Agreement made whis Paintenth day of lipide 107% between Drate lante Sicher of 19 Bust Minchester Street, in the Bity of London as Randon of the one parts. and Oscilar Johnston of Ow. 10 Betwell Street, Glangows in behalf of a lampung interested to be forward with himsted liability and to be called the Glasgow California Sand lemping (Similed), refrom a Communication on articles of assistion already agreed upon, and which Company is horamafter called the fundaming Company of the other part, as follows ; I. The Under whall sell, und the purchasing Company shall functions referre the terms humafter mentioned, soon were of land, part of about Island in the San Jongin bely in Bylifonia. Buch Island is delineated my the maps herente unwerd, and the furtion who shall include their parte which are columned friend in weeks make and if such furtion shall have to contain less than 30,000 weres, the Vendor shall auch hely the definiting from some adjacent part of such Faland. 2. The friend of it land will shall be & 1/5,000 in Cash, and of son Show of & 10 each, fully haid who in the weathering Company to be recent to the Genders had to be hald in musity by who Company want to the broke of and Company would in francist her a 3. Level sum of & years, shall be fraint to who are dor as follows - & 15,000 on 100 Q Maye, & 15: angusty and \$ 15,000, on 1th Mounter 187% & on thetway, and & 10,000 on the may 1878. the Table Vemilia like shall commence much from the Romanon of the and and fell by

much on fragles Comtract file Cinduce of Points of trade Companies in rechange for Commence but Gender or Alme, by his direction Cand sold. a If who land about find from in secretary o good acres, and the lander shall a himself muchled make in farmer a consequence to the functioning lampung of the land to supply the defining she functioning Company shell anspit a Commy and of The land coloured friend on the maps, but shall be entitled to retain to you were (half in each and the other half in chance) for the array what of some comprised in the land alward friend of howevers the acreage records source . The Company have the option, it may time within two years from receipt of matice thereof, of purchasing any wares mayor over and alone the said sours. I the price & t. were dalf in Beach ste The half in there. of The Conder quantities interest at & 6 per cent her an upon the & your which aball have been paid up, to provide the functions money to be paid to him in each until such time as the net profile derivable from the property comment to a survey officient to fray interest at that rate ! with however, the right, free where provided for in the articles of associations. 1. The Cender contracte (Trially) For the hickling of the necessary Lace, Dams, Shine Gater and other unde for the reducention and protection of the land. which is it present subject to overflow of waters and uncentereste maintimence of some in proper on for a period of five yearsefrom ampletion of fundly) For followyling and howevery not been charmed present the land ready to receive the fact swings The Chies to be paid for the cultimet

to her count of the amount due, the remainder, a or cout whell become due and payable stree months after the word has been completed, and the price to be fraid for the playing and havening shall be at whe set if 168. her and fragable upon the playeling and harrowing of early 1000 weeks I and much price respectively whatle paid at the often of the purchasing lampany wither in dhere of the Confuncy or fruit not exceeding one half in tack and the remainder in Strange such Share to be. chance in the purchase of lampany, when at from a issued under proper registered Contractes Morton B. Fisher Willack Johnston Witness My More Muchant 10 Bothwell Street Mayour Copy of agreement refused to in Dead from Butter to to the Blogger Colfonian Land Company (Similed) June an 1049 June. The age. Consellie at low & Consequences Runded at the request of B. D. Dr. deals Sept 18th a.D. 18 at of min. part 11 Will a. On. 1. 7. Fraker This Anderene, made the sweety first days of change in the year of our dust, our observed into deed and severily weer . Getween 8 8. Bille the for of the first part and have the Freder the francy of the second part, William who, what the wine fronty of the & part for and in amideralism of the aum of One Define Dellar, Roll Bries of the bries dance of churing to in hand fraid by who find purity of sele money facts will



-	<u>ं</u>	<u> </u>			September 1 September	
-	Hagan but Land Er.		Jadantors, Me	de their Carit	through cight buster	A L
	Go Vinda, John Gu Winda, E. W. S.	To or	She Hay (a) of Hay first part Joquin bo	on black	h. Or Le 2 Le Secretario Le Secretario	1
H	Sentence of America to Sent and great of the sent of t	in hard god Acres Sanganana	id in the table parents	a of the second part. Continuous grand and	of the Colle the Occipt whereas secondary	4 4
Cold deptement in the trees	January of parell of the would perform to the world plant of facility facility facility and 27, 512, R. F. The Jale Leve whenever along	and so there is a second of the second of th	tion and miger to being ground from Monarade all who he grown and 2 the Mark \$102 the formal decement	of total	to carting of the	A S A A A
	therefore Labor English the stands of the section of the sections, remains	with the first of	felome france	Managel Comments of the Commen	2 6	
			misse, rogether with th	ne abhrigographicar rinto	the wid parameter of	
	In untresp inherent, the sai	a and assigns forever.		سيور ريكاندين و		-
	Signed, Seniol and Adicomi in the	and	la le frances Colombia Grand	, faire Array ord in fairt	-	
4	STATE OF CALIFORNIA COUNTY OF SAN COUNTY	<u>-</u> -				43.43
	recording thereon dely personally appeared John 18. 18.	any of Fernance a New Arrange	lande Helfer El my Pallic in and two weeks summer and	and being	mit shooty (Grayd)	
	terms to se so be the wines to the season to	theyen belgh			- 20-00	
j	Come material by the section of the					
	1 1 1 1 1 1 1 1 1 1 1 1 1 1 1 1 1 1 1	Pat :		7.20		796 27



5180 284

word, ".Y.E. (Dec.)

ALIOT WANTED
HOUSE, ALIOT WANTED
HOUSE, ATHER
HOUSE, ATHER
HOUSE, ALIOT & HARL

LLOTE HUNY. R.

IN THE SIPHISM COURT OF FIRE STATE OF CALL MARKED.

In the Entter of the Winds of C.W.S. WHODE.

ALICE M. WOOLS, NEOTH S.WOOLS and W.Y. MITTER, the daly appointed, qualified and nating exception and exce

estore respectively of the last will and testament of t.W.S. WVDS, decembed, having hereestore remarked, premented and filed herein their petition, therein praying for the final
terfore remarked, premented and filed herein their petition, therein praying for the final
elevisibation of said estate, and said matter essing on regularly for hearing on this day
in open Sayerior court, it having been first proven to the estimation of the court that
the slark of the court by virtue of the mathematical him weeted, appointed this day as the
day for the hearing of ents petition, and gave due and legal motice of the time and place
of hearing thereof, for the time and in the manner, and in all respects as required by

And the court having proceeded to the hearing of enid notition and the profes prodemed in support thereof, and it appearing to the satisfaction of this court that after, the appearance and conditionation of said executrix and executors, and after the identage to them of sentent qualificationser embly experience and after the identage to them of letters featumentary in the matter of said estate, they enused natice to the dreditors of and all persons having claims against said estate to be ambliated for the time and in the samper, and as received by law, are that some them ten months have chapted since the date of the first mublication of said notice to creditors, and more than may year has expired since the samples to mediate of said will and the qualification of said executrix and executors, and the intensive to them of letters restamentary in the sector of said estate.

That this court by its secree duly given, make and entered on the 27th day of 20vember, 1922, has decreed that due and level notice to the creditors of said estate and of said decembed had been duly eigen, and that notice thereof was within thirty days after the first publication thereof filed in the office of the clerk of this court as by law required.

That after the aspeintment and sumification of anid executric and executors, they daly unde, returned to and filed in this opert a true and correct is takeny and appraisement of all the property of anid estate that had come to their necession or knowledge.

That the first and final account and report of the administration of said entate, filed with said petition for distribution, have been duly approved, allowed and settled by this court.

That all the cobts of said entate and of said descende, and all expected of said one tate, and all taxes legally lavied assists said estate and the property thereof have been paid, satisfied and dispharase; and that the report of the inheritance tax appraises for the State of California, filed in this sourt, specifying the assent of said taxes due the State of California, had been confirmed and approved, and said taxes paid, as shown by said firely account on file hereis.

That all the interitance tures due the United States Townsment have been paid and displayed, and are included in anid account.

That all the property of said estate was community property of Reviews and Luice M. Wonds, his asserting mile.

That E.V.S. 20'03 6146 toutate on the 22m6 day of June, 1930, in the county of San Josquin, state of California, leaving him servicing on heirs and only being at law.

CLICK N. WOODS, Serviving wife, residing at 1100 Heath Widorets Street, Stockton, California; California; LLOYD W. Woods, eduly con, residing at 207 West Hore Street, Stockton, California; ARMAND WANTE, asult and, restring at 1100 North Rispeals Etreet, Stockton, California; mandy wonth, asult and, restring at 1100 North Winrest Street, Stockton, California, and MARIT RINGKY, Evanded and the following a descript of the state of the state

That on the 18th day of July,1980, by an order of this court, and after proceedings doly and revoluty had, the last will and testament of this decount who on said may admitted to probate, and in and by said last will and testament, he deviced and bequesthed his processing as follows, to-wit:

To ALIGN M. TOCAL, his curviviny wife, one-half of vaid property, which he resognized and which in feet was her half of the community property;

To RELIES ACTION, misse, one thousand dollars:

To MIRRIE WOOD, niege, five handred dallers;

To 1953914 931 138 five hundred dollars;

To ETHNITTHE PURKE OFFICERY, Five happined sollars to be much and extended in the case of his wealt and lot:

To ALICE M. WHER, his curviving wife, a life estate in and to all the remaining onehalf of the experty of said estate, being his encohalf of the assessity property, for and caring the term of her natural life;

To MARIS TRUMSEY, erendementer, two hundred dollars per south and sertain real property detiranted as the Daily warm, for life, subject to the life extract of 4500 M. 27005, and upon conditions in Said will mentioned;

To ALICE TRIAIN. FIGHE, grandensymbor, cortain real property, applies to the life em-

To NAOTA STREET HOURS, St., grandson, certain Feel processy, emblect to the life estate of thiox H. Willis, and open conditions in said will mentioned;

TO LLOYD W. WHILE, CHIMIN WHILE and MINOT FROM, adult four, in equal masses, all the rest, rentime and remainder of testator's helf of the community property of said matate, subject to the life actate of alice M. Woody.

That the acceptory vanit rentirees in each will of toutator her practically been somplated and quastrupted.

That what is referred to in said will as the "Dairy Farm", which is draised to MARTS PROPERTY for life, and mean the conditions in said will mentioned, and ambient to the life estate of thice M.Wande, has been runwayed, so that an accordate description of the same has been propertiesed and determined, and weld trust of land so terrayed in the same trust of land referred to in said will as the "Entry Farm",

That \$120% IN FOUR, Surviving wife of teatment, was the owner of one-helf of the said four hundred ears treat of lens, referred to in only will as the "Dairy Farm", being her community half thereof: and said Alice M. woods, destring to carry out the wishes of teatments and to pareit the court to distribute the whole of the four hundred core treat known as the "Lairy Farm" to Marry IN NEXY, door the conditions to writ will mentioner, has executed a dead to MARRY TRUMMENT, reserving to hertelf a life estate therein, upon the same terms and conditions specified in the will of testator, conveying to WARRY TRUMMENT her half interest in the wais lairy Farm, to the intent and surpose that this court might distribute the entire four hundred more treat to MARRY TRUMMENT, subject to the life estate of Alice M. Hoder, and upder the expeditions in "will not forth.

That the wals ALICH M. LOOKS has likewise under conveyance to ALICH ATHER TROODS, grandementer of testetor, of the one hundred sixty more treat not forth in axis will as deviant to ALICH ARMAD WOOLS, reserving anto herealt a life estate therein, subject to the constituent in said will, enveyant her half interest in the same, being ber half interest in the

somewhity property, for the purpose and with the intemploy of emphine this court to 644tythute to the seld ALIGE ARMANI. WIGHS said one hundred staty sere treet markings in wald will us devices to her, subject to the life estate of Alies M. Tools and maker the estaditions meatlened in mid will.

That the maid AVIC'S M. WHOLE has likewise made conveyance to view, Thirty words. It., spandeon of testator, of the one hundred sixty more track not forth in said will as devised to TACTO WINEY WYDE. In . recovering anto herself a life estate therein, subject to the conditions in said will, conveyior her half interest in the sawe, being her half interest in the community property, for the purpose and with the intention of enacting this court to distribute to the said LLOYD HERRY WOODE, JR. walk one hundren winty sere trast mentioned in each will as seviced to him, subject to the life estate of ALICY M. MODIL and under the conditions sentiamed in said will.

That pursuent to the terms of said will, the property on hand for distribute tion should be distributed to the parties to the extent and under the limitations and open eltiano no in onid will specified.

That MARIE TRUET, areald auchter of testator, was maded in the will as MARIA MUMBER Ly inedvertence in the spelling of her first name, but her true name is MARIA UNIMEET, and she is one and the same person who is pend in out a will as MURIA MURIA.

That so to the four hundred sero tract specified in said will as the "party TARM", and which has been surveyed and the demortation thereof eccurately determined, is described no all that sertain lot, piece and varcel of land rituate, lying and being in the escenty of Sen Josepha, State of California, warthoularly demorthed as follows:-

A pertion of the Stath half of Section 15. Township 1 North, Range 5 Mast, M.L.T. AM., and a portion of the Southwest quarter of Section 16, roumanip 1 Secth, Range Six Best, M.D.t.s M., were particularly described on follows: Commenciar at the Southwest corner of maid Section is, and run thence whise the Seath line of said Section 18, hast \$640.0 feet to an iron pipe at the Southeast corner of the Southwest quarter of said Section 18; themse along the Bast line of the Bogthwest quarter of smit Regtion 18, H.O. OS' S. 3678.5 feet to an tren wipe 160 feet South of the Eartheast corner of the Southwest quarter of wait Section 10, theme S. 50. 50. 50. W. along the feace on the South line of the South to Po Bailroad Company property 2656.0 feet to a point in the east line of said Section 15, cald waint being 60 foot West of am Iron wipe in the Sant line of a 45 fact county road; themse along the east line of seld mention 18, W. O+ 14* w. MS.O feet to a point in the South line of Santa De Railroad Company property; themos along the routh line of Sunta To Rathrook country proverty as follows: N. 80- 89' 50" W. 5500.00 feet: N. 0" 00' 50" N. 88.0 feet; N. 88" 69' 50" w. 1006.1 feet; themse 5. 0" 15" N. 2641.5 feet to un from sipe in the South Limb of said Section 15; theses along the south line of said section 15, 3.000 500 4. 4800.0 feet to the point of beginning and containing 400.00 meres. Reserving the quet 20 feet to the Southwest quarter of said section 18 for county

read. mention in for esembly read.

Also remerting the South SO feet of the touthment quarter of said seption 18, and the sours SO foot of that perties of the weath belt of maid continu 15, included in the above femoritot 400.00 apres, for eventy real.

That maid setute is in condition to be closed and finally distributed, and the residen of property on hand for distribution is described as follows, to-mix:

```
Outh in the sum of $1,368.76.
100 mares of the expital stook of Donto Table Salt Co. evidences by eartificate Mo.100.
100 marces of the capital stock of Dente Table Salt Co. evidences by sertificate No.140,
11495 shares of the capital steek of the Shady Run. Mining Co., evidenced by contifi-
aste #1. 69.
1000 theres of the capital cowers etack of the Stockton wire and Remel Write Co.,
evidences by serbificate No. 7 67.
1000 shares of the consists cormon office of the Stackton Fire and Teamel Brick Co.,
evidenced by ourtiflicate Da. 7 21.
1000 charge of the empital engage stock of The Stockton wire and Resmel Write Co.,
 evidenced by certificate No. 3 SC.
250 theres of the capital professed stock of the Squekter Fire one insuc! Stick Co.,
 evidenced by certificate Eo. & 79.
 $60 Shapes of the comital preferred Stock of the Stackton Fire and Toursel Wick Co.,
 evidenced by certificate Ec. A 64.
 507 shares of the aspital preferred about of the Stockton Fire and memol brick Co.,
 evidences by servificate No. & 46.
 1900 shares of the empital preferred stock of The Stockton wire and Tropel brick Co.,
  egitemes by certificate Fo. 4 17.
 3 abores of the capital erock of Talero Herototile Company, evidenced by cortificate No.
  176. Shares of the outsitel whose of Roberts Island Tradeing & Improvement Co., evidenced
  by certificate No. 22.
  100 shares of the capital common stock of Pacific Coast Salt Co., avidence by certi-
  MEG wherew of the expital common stock of recific Gram's Salt Co., evidences by certific
   figate No. LET.
  sate No. 297.
  100 charge of the qupital preferred stack of Pacific Count Selt Co., evidence by certi-
   250 enteres of the sepital preferred stock of Penific Coast Salt Co., evidences by certi-
   ficate Fo. 116.
   figate Po. #LR.
   $500 shares of the capital stock of Woods Irrication Co., evidenced by e 'tificate Bo.l.
   1080 charge of the capital stock of Table Irrivation Co., evidence by certificate Me.13.
   25 where of the mapital stock of Stockton Investment Company evidenced by cortificate
    I warrant No. 469, issued by Board of Trustees of Regimention District No. 584,
    A parrent No. 450, issued by west of Trustees of Reclemation District No.584, for
    6 United States war Savines Certificates, series of 1918, Series A, numbers #8141661...
    92-95-94-95-97, new value $100,00 each-
     4 United States for Saviors Certificator, Serian of 1918, Series A, numbers $8147683-25-
     24-25. per value $100.00 cosh.
     Ronnehold and kitchen farmiture mituate in late revidence of december, in Specktem, Cali-
                                                         Personal Property on Woods & Wilhest Vineyeras
      An undivided one-helf interest in and to the following:
                                                                                                                  a traducto pant parter,

Stanton tantoto

I tan edopa patant

Stantoto principa

Appleto eleptone

Appleto eleptone

Eliminato funtone

Eliminatorio

Elimin
       $ 5.0 look tinefers white plow

5 yed look the part wher "Tifer"

5 tree bone place "Tifer"

5 tree bone place "Tifer"

5 tree bone place "Direc"

5 tree bone place "Direct place"

5 tree bone place "Direct place
```

S Armelange and you brea

S Judice bles collect, g less 10 Philosoph sactude ede à Nevie 14 peut à 195 S meto of hursons 3800 les bomes l'esting magnis

in undivided one-frurth interset in and to I fers automobile.

Temponal Property on Toberts Telmis Remet

buf howd of wronk wattle 32 hood howses 5 hood of shoom 148 hood of hows 1/± interest in traction empired
1 %5 h.p. res envise
1 %7 page
1 10 h.p. res engine
1 %0 h.p. mptor
1 %7 page

7 Sermporm
2 mayore
1 rake
15 main hermonn
1 rake
1 rake
1 derrick
6 warane
6 herrows

1 quambile 1 podge truck 1 por estembile 1 casilles touring our,5 sylinter, 1919 mosel

3 place 1 blocken) th endipment Provisory note dated March 10, 1916, payable air months after date, for the Provisory note dated by principal roa of \$1656.5%; interest as eight per cent. (85) per endem. exceuted by R.S. Vakus Co. and M. Silva, assequires.

prominenty note 6 sted December 22nd, 1919, for the principal sum of2200.00, payable four months after date, with interest at eight per cent, (8,5) per conum, executed by F.C.Sequira and John F. Costa.

All those certain lets, pieces or percels of land situate, lying and being in the County of San Jacquin, State of California, and bounded and particularly described an follows, to-wit:

Fancel Case. An undivided three-rearrhy (5/4) interest in and to:-

All that portion of the Hortheast quarter (H.R.T) of the Seatheast quarter (S.R.T) of Section Fourteen (AA), Termship Cae (1) North, Range Five (5) Heat, Mount Disble Pase and Derities, lying Morth of the center line of the Leves known as "Rich Ridge Leves" and South of the line drawn perallel with and 100 feet Southerly at right uncles from the lesented center line of the San Francisco and San Jesquin Valley Railway Company's Railways, said piece of land containing an area of 12,74 mores, more or less, as delicented upon that certain map entitled "Man of Roads, Wilhelt and Douglass" Lands an Middle Division of Reberts Island, in the County of Dan Jesquin, State of California, in the office of the county recorder of the County of Dan Jesquin, State of California, on May-embar 4th ,1909, at 3:15 P.M.

Percel Two:- All that portion of the South one-half (8.9) of Section T Atytwo [28] and the Southwest quarter (8.4.2) of Section Twenty-three (45) Tourship One (1) North, Reage Pive (5) Best, Mant Diable Same and Mariaian, lying Nest of the Conter of Might Ridge Large.

Formal Threat. All that portion of Section Twenty-Loven (17), formally Que(1) Forth, Hadre Five (5) Year, Mount Diable Base and Meridian, lying Nest of the center line of Righ Ridge Levue and North of the center line of the Green Levue between "The Ponyet" and Namber Leta Trans.

Parcel Pour: All that portion of Section Tounty-Sight (28), Tournish one(1)
North. Rance Five (5) Body, Houst pinkle Tane and Meridian, lying Dant of the center
line of Englar Lake Laves, and North of the center line of the Grand Laves between
"The Poores" and Tanker Lake Frant.

Parent Pivot- Regimeins at the common extract of Sections Mightons (16) and Mineteem (10) Township One (1) North, Rause Mix (6) Tourship One (1) North, Rause Mix (6) Township One (1) North, Rause Pivo(6) Sine, and Sections Thirteen (13) and Toursty-four (24) Township One (1) North, Rause Fivo(6) Tours, Meant Pinble Take and Moridian, and Francisc thomas State close the section line Section for four to the center of a Main Irrigation Canali thomas along the center line of

100

said canal, the following common and distances, to-sit-Seath 0= 45° Seat 2631.8 fest; Themse South 50° 55' Seet 615 fost to the half contine line Forth and South through Section 34, Termship 1 North, Range 5 Test, Medat Diable Tore and Meridian; thomse South 9014.5 feet along the half seption line Borth and Bouth through Smytlege E4, T5 and 36; themes South 15- 41' Yest 78.2 feet; themes South \$6-11' Unot 61.1 feet; themes South 48-18' Bunt 1888.2 feet: themse Bouth Sir RO' Bant 148.9 feet; themse Bouth 6- 49' tast 486.5 fact: thomas South 18" 80" West 4662.0 Fact: thomas South 45" 80" West 500.4 Fort to the Fight bank of Middle River: those membertue the right bank of said Middle River: from etrone, to the section line between faction t. Township 1 South, leage 5 host, Hough Clable Tame and Meridian, and Section 56, Township 1 North, Same 5 Nost, Mount pinble hase and Meridisp; themse East to the common corner of Southons 1 and 2, Tournhip 1 South, Reage 5 East, Mount Diable Same and Meridian, and Sections 55 and 34, Toubanto 1 Merch, Hanne 5 Sect, West Dimble Town and Mr. (61mm; thempe North to the cumrter section enther between Sections S5 and No in Frenchiv I worth, Range & Mast, Mount Diable temp and Moridian; thomas west winny the half section line through sections 35 and 34, formucip 1 North, Rents 5 Mast, Mount Diable Tues and Meridian, to the center of the leves anoun as the "Mich Ridge Leves"; thomas following the mounderings of said leves Herth 17: 24: Will 4,10 chains; thomas North 54: 44: west 4.89 shains: Theme North 55: 16' Yest 7.55 chains: theme North 56: 18' west 5.64 chains; themes Morth 16- 41' that 6.20 chains to the South line of that certain 100.08 here trust of land as conveyed by Jan. Reld Etembert, Jan. Clark Walton and Jan. King to 2.N.Robinson by dwed dated termst SOM, 1800, and recerted in Book "A" of Deeds, Vol. 69, page 432, San Joseph's teachin themse that 11.76 shales to the Southeast sorner of raid tract of land; thence Morth O- 15' Yest 60 chains to the Morthwest corner of the Wast half of the Southeast questor of Seption 27, Toubulip 1 North, Range 5 West, Mogat Diable Tage and Meridian; themse west to the menter of Sention 27, Temmskip 1 Harth, Tange 5 tast. Mount Plable while and moridian; thomps forth along the half section line to the ecutor of High Ridge Leves: thouse membering the easter of Wigh Ridge Leves in a Marthonsterly direstion through scutions 15, 14, 82, 85 and 87, township 1 Morth 6 Mast, Nount Diable Take and Meridian; to the center line of the right of way of the Atchieum, Tepech and Santa We Reiluny Company, as located by that cortain deed dated they \$1st, 1898, and resported in Book "A" of Docks, Vol. 96, page 540, at mag., Man Janquin County hospess, make " is excepted by John W. Woods wid M.W. Woods to the San Francisco and San Joseph Walley Railway Company; thence Best along the center line of mais right of way of soid Atchiesa, Topola and Basta To Railway Company to the helf seption line North and Boath through Resting 18, formula 1 Borth, Names 6 Bant, Might Diable Tase and Moridian; themes South alone the half esotion line to the marter sention corner between restions 18 and 19, Township 1 Forth, Range Stapt, Mount Diable take and and Meridian; themes went to the weint of terinaine, and being a pertime of Section Timbteen (18), Toubship (1) One Horth, Hunte Siz (6) Heet, Spant Diable Table and Meridian; all of Section recety-six (th) and portions of Sections (hirteen (15), burtoom (34), Tounty-two (42), Teamty-three (55), Teamty-four (84), Teamty-five (85), Teamtyneventiry, Thirty-fram (54), Thirty-five (48), and Thirty-bix (84), Tousehip One (1) Morth, Remove Five (8) Bant, Mount Diable Take and Maridian, and particles of Sentions (and(1) and Two (E), Tournell's Qué (I) South, Rease Flys (S) Year, Mount Disble Rese and Moriétes, on Selimented upon that cortain map entitled "Map of Tooks, Wilkoit and Docalass" Lands on Widels Division of Roberts Island in the County of San Josquis, State of California", Files in the effice of the enemty reporter of the county of the Josephin, State of Delifornia, on control or follows: Perinning at the intersection of the sector list of said canni with the right bank of Mahlo River and run themes North 45- 80' East 600.4 feet.

Also save and except the Southwest quarter (S.W.2) of scoting trouty-five(SS), Township One (1) Horis, Reaso Five (6) Best, Mount bloble have and Meridian.

Also sero and except all of continu Two (2) Tournhip the (1) Seath, Range Five (8) that, Mount Dickle Town and Meridian, Marth of Middle River.

Perced Simts - Vertime of Sections Tooles (18) and Thirteen (15) Tomoring the (1) Horst, Dennis of Sections Tooles and Heridian, and more particularly described as follows: Regimeing at an iron wipe in the center of a private road on the most line of Section Then Patrices (15), Symmetry Cas (1) Horst, Range Piva (5) Eve. Month Diable Take and Maridian, and iron pipe being North Co of Beat 2555.57 feet from the senter of the Atalians, Copelin and Hants ve Railroad, and run themse "North 51. 50" tool 250.54 feet to the Yest line of a 50 foot drainage exact right of way; themse continuing same averse Morth 51. 50" tool 260.4 feet to the Mast line of Land of J.D.McKellar; themse North Co 27" Just along the Med Line of lands of J.D.McKellar; themse North Co 27" Just along the Med Line of lands of J.D.McKellar; themse South Co 27" Just along the Med Line of lands of J.D.McKellar; themse Section 15, Townsellar line of lands of J.D.McKellar; the left bank of Section 15, Townsellar line of lands of J.D.McKellar Jest to the Best line of Section 15, Townsellar line in the left bank of Section 15, Townsellar line is the left bank of Section 25, Townsellar line is the last line of Section 25, Townsellar line is the last line of Section 25, Townsellar line is the last line of Lord Decide 25, Townsellar line is the last line of Section 15, Townsellar line is the last line of Lord Decide 365.7 feet line and Section 15, Townsellar line is the last line of Section 15, Townsellar line is the last line of Section 15, Townsellar line is the last line of Section 15, Townsellar line is the last line of Lord Decide 365.7 feet line is the last line of Section 15, Townsellar line is the last line of Lord Decide 365.7 feet line last line of Lord Decide 365.7 feet line last line is the last line in the last line in the last line is the last line in the last line in the la

Save and excepting therefrom a strip of lead 50 feet wide over and zerous the above dederibed lead as conveyed by S.W.R.Heeds, et al., to Tooks Irrigation Co., a corporation by Soul detes Squarry 10th, 1910, and recorded in Book "A" of heads, Val. 166, page 545,566 Jacquis County Records.

Also save and emorphism therefrom that cortain right of may for an irrigation canal or pipe line, as someoped by Jacob Lee Wilsoit and Mary L. Escalass to 1.7 Wilhoit,M.D. Witnesday W.B. Berkley by deed dated December 15th, 1912, and resorted in book "A" of Acade, vol. 21s, page 585, San Jonquin County Records.

Also nave and emorptise therefrom the following described tract of land, as conveyed by T. V.B. World, et al to J.D. Markellar by deed dated May 18th, 1918, and recorded in Nock "A" of Deads, Tol. 487, page 548, San Josephin County Records, and particularly described as follows to -151

laws, to wit:

Commenciate at the intersection of the mart line of Section Thirteen (15; forgonic)

Commenciate at the intersection of Newt, Neut Finble Tense and Northiam, with the emiter line of

The Atomicon, foreth and Sente to Entireed and run theses North de GB. Sent along the mart

line of said Section 15, said formship and Neuro, also being in the center of a private spad,

Number foot to an iron pape; thence Borth 51° 50° West 840.54 feet to the paint of begin
ning of the hardle Section trust, said point being on the "materly line of sace" wight of

ways and from said point of beginning run theme North 51° 50° Sect 858.4 feet to the Naut

line of the land of J.B. Marellar; themse North 0° 27° Seat along the Newt line of F.B., in

fullar's land 345.7 feet to the left bank of Sarms Out Off; themse up atrees along the left

beginning Theme Out Off to a point, which weight is North 26° 40° Seat 344 feet from the point

of beginning these Spath 25° 40° west along the Tent line of canal right of way set feet

to the point of beginning. Take and emorph a strie of lend 35 feet wide and 344 feet lang

the canal visit of way, and emorphise southling 6.20 serve. The land bereby emorphise con
taking 4.81 aspec. Also exception containing 6.20 serve.

Paper Movem:— A postion of land in the Strthoutt quarter (S.f.2) of Section Totallyeight (SD) Tourship the (1) Syrth, Stage Str (4) test, Heart Minhle Test and Spridger, without, lying and below in the Sounty of the Secquin, State of California, and bounded and partieslarry described on Californ, to-wit:

n the most hand of the first of the portlement quarter (p.s.e.)

of Section Treaty-state (SA) Township Can (1) Ports. Reage Six (6) Sant, Mount 95thle Table and Muridian, from which point 4" x 6" reduced pont act by the State Angusaring Department and surples on the Seath olde with beaming lynn (5.12) and on the Mount 40.8feet, also (4.1 bears Seath 10 10° Meet tree bearing (Variation 17° Meet) is distant 40.8feet, from said reduced planes on the loves yes Morth 00 80° Meet 140.8 feet to reduced planes Morth so. 4 is senter of loves, from which point the Scattacht sames of the werehouse bears Morth so. 5 is senter of loves, from this reduced planes was Routh 7° Meet 200.6 feet to reduced vicket Ho. 5 is senter of loves, from this reduced planes Ho.5 was Morth 10° 40° Meet 40° Meet 40° Meet 40° Meet 10° Feet to reduced planes Ho.5 was Morth 10° 40° Meet 10° Feet to reduced planes act to mark Morthwesterly sames of Loss themse was South 40° Meet 10° Meet to reduced planes act to mark the Seathmeeter loss; themse was South 4° 00° Meet 400.8 feet to a reduced planes act to mark the Seathmeeter loss; themse was South 4° 00° Meet 400.8 feet to a reduced planes act to mark the Seathmeeter loss; themse was South 4° 00° Meet 400.8 feet to a reduced planes act to mark the Seathmeeter loss of trees in 0.75mletres was North 80° Meet 10° Meet 10°

Also that nervou strip of land embraced between the land above described and the San Josevin River, the same being the autural bank of each River, and also the right of way far a unblic road grown as the Perry and Josep Three road to the argument above described, and emveyed by 7.7. heavy to John F. Woods and E. T. E. Woods by deed fasted Publisher February 200. 1885, and resorted in Rock "4" of Deeds, Yel. 77, wage 350, the Josephin County Resorts.

(a) An embivised ma-half interest in qui to:- Note numbered (me (1) and Ten (2) of the minthest quarter (5.5.2) and the most half (3.5) of the Sentenest quarter (5.5.2) of Section Phirty-two (54) Tounehip Pour (4) North, Sampe Server (7) quart, Sound Simble Sens and Maria inc.

Also on maivided one-half (\$) interest is and to: The South ann-half (\$ \$) of the Douthouse quarter (\$,5,\$) of the Mortswood summer (\$,7,\$) of one-tien universe fact, Transport for the Mortswood fact, Transport for the Mortswood fact, Transport for the the realized Francisc Trends for the last to exact read.

- (b) An amilyided ann-half (f) interest in and to:- The Bouth exc-half (S) of the Southment quarter (S,W.2) of Bootlen Twenty-cirkt (S),Tournhip Four (4) Theth, Ronge Seven (7) That, Monte State Sees out Invition.
- (a) An unlivided une-helf (a) interest in und to:- The Southeast quarter (8.2.2) of the Southeast quarter (8.3.3) of Section Treaty-size (30) Meanship Four (4) South, Energy Seven (7) Test, Mount Dishle under and Maridian.

Exception therefrom a strip of last 40 feet wide off the North end thereof and off the West and thereof endwards to the example of San Josephin, for mostury by deed remarked in York "A" of Bunds, Tol. 189, page 31, San Josephin County Resords.

- (4) An undividud one-mail (2) interest in and in; The Southwest quarter (5.5.2) of Section Dirty-tee (32); the South one-half (2) of the dertheast quarter (3.8.2) of the Morthwest quarter (5.3.2) of the Sections quarter (5.3.2) of Section Shirty-tee (52) all 12 Security Four (4) North, Rusge Seven (7) Next, Meant Diable Sace out moridies.
- (a) An undivided sec-helf (t) interest in and to: The Unit one-helf (th) of the Test one-helf (th) of the Test one-helf (th) of Section thirty-three (35) and Lote numbered Five (5), his (a), to the (10) and Eleven (11), of Section Thirty-three (35), all in Touchilp Four (4) parts, Easte Section 7.

 Bout, Next Bibbs term and Marieles.
- (2) As undivided enc-half (3) interest in and to: that certain place of last beglaring at a veint 1800.7 fort must of the Sorthwest corner of Southin Four (4) Sequents Three (5) Sorth Rempe Soten (7) Seat, themt Diable Toro and Meridian, and run themeo must (unguestic verinties 16+ th' Seat) 16s foot; themeo South the Chi test South Seat to beginning, topother footh SP 84+ test SOL-1 feat; themeo Sorth 1+ CD* test 445.5 foot to beginning, topother

-

of the tweeter of last lylar between the South and Toot widow of the above Ameribed treet and the Borth and word bank of Mohelman's River containing altegrather 1,004 serve.

fo) An unityies ann-half (\$) interest in and to:- Not numbered the (1) of the Herthand quarter (F.L.) of Section Five (5) Trumbin Three (5) Herth, Range Seven (7) Name, Myone Diable Dane and Moridian, spatninging 18,11 aprob.

All that cortain real property situate, lying and below in the County of Talare, State of Galifornia, bounded and particularly described as follows, to-mit: The Bouth half (88) of Bouthoust quarter (5.7.2) of Section Pairty-five (35), in Tomohiy Finetoen (10) South of Emple Sweety-four (24) Best, containing 60 mores.

an antivided one-helf interest in end to:-

All these sertain late, places or paraels of land situate, lying and boing in aldise Square Tract, in Termin City, County of the Ampelos, State of California, desprises on follows, to-wit: [52] and Thrity-three (55) in Nick Two (8).

As undivided me-half interest in and to: .

All these workin late or persons of less situate, lyine and heing in West Stocktrm. County of San Josephin, State of California, described on follows, to-wit:

. Lote One (1) and Three (5) is block Seven (7) in Sept Stockton.

IT IS THE THE TENT OF THE WORLD AND LEADING that all that cortain root property specified as the "betry vara", and temperated as all that contain lot, place or persol of land mituate, lying and being in the county of San Jonquin, State of California, described as follows, to-mit: A portion of the South helf of Section 15, remains 1 Sorth, Rampe & Sect. M.L.7.

& M., and a portion of the Southwest confer of Sentime 18, Toungaly 1 North, Range Six Sect. M.D.S.A M., more particularly constant as follows: Compensating at the Southwest corner of mais Seption 16, and run thates along the South line of said Restina 18, must seek to an iron pipe at the Southeast payer of the Southeast west querter of said montion is; there also the ment line of the Houthwest quarter of Section 18, G.O. OS. N. \$470.8 fact to an iron pipe 140 feet South of the sortheast sermer of the Southwest quarter of said Section 18; theme? N. 00. No. 30. W. along the forme on the Worth line of the Sents To Red Front Company property, \$656.0 feet to a spint in the most line of said Seption 18, said weint being 60 feet west of an iron pape in the Mant line of a 48 foot County Heat; themse slowe the that line of said Section 15,5.00 24' W. 35.0 fort to a point in the South line of State Po Railrock Company property, themse along the South line of Bents to Hallrook Company property as follows: H.W. 804 NO. 2800.0 fact: N.O. CO. SC. E. ME'C feet: N. CO. 20.20. M. 2008.1 feet: themse M.O. 16 . 2. 1841.8 feet to an iron pape in the Mouth line of maid Sention 19, thomas along the South line of said Section 15, N. See Ser S.4808.7 feet to the point of beginning, and con-Minime 460.00 mores. Minime 460.00 mart 86 feet of the Southwest quarter of me 4 seption 16 few county real. ALSO RESULTED the most 45 feet of the test 50 feet of the Seathwest quarter of cald bee-

AISO REMERTED the South SO feet of the Southwest quarter of said Souther 18, and the South 20 feet of that portion of the South half of eath Restinh 25, implant in the above described 400.00 meres, for easily read.

be and the same in hereny distributed to ALEGE W. WORDS for any daring the turn of her satand life; the IV IS PROPER ANDRESS, abrevious and large these, subject to the life entate of alice Milhels, that teld real property there teneribed, more as the "point term" but end-Anderlay AGD carped, he and the dame in hereby distributed to Mails Chicago, for and during the of her subsets 1150, and upon the feeth of their dramity, to her those, in equal marce,

if the leave them. If the die before the death of Alice M. Woods, leavier lance, the said trant known on the "Dairy Parm", subject to the life optate of Alice M. Woods, shell on to was leave in each where, absolutely: but, if said Marie Granky die prior to the death of Alice M. Moods, without lance, or if Marie Transity die after the Seath of Alice M. Woods, without lance, them said property known he the "Dairy Parm", shall so to said west in test-ator's seas, to-mit, Libys W. Moods, Argand Moods and Marcy Tooks, or the survivor of sur-vivers of them, in equal shares, absolutely.

17 IS FURTHER CORRESP. ADJUSTED AND DESCRIPTION that all that particularly described on Lying and being in the County of the Judgein, State of Galifornia, particularly described on allows possess.

Tollows, themit: Northwest quarter (N.W.?) of Sentiam 25, Tourship toe (1) North, Inngs Five (5) Sent. Mant Dickle base and Marielane

he and the sent is hereby distributed to ALIGH M. NORDS, for and during the term of her seteral life; and IT IS "CRIME CODERTO, ADJUDIED AND DEFINE that, subject to the life setate of Alise M. Noeds, each real property be and the same is hereby distributed to ALIGH
ARMAND "CODE, granddamphter of testator; provided, however, that if said flice Armand Woods
die prior to arriving at the age of twenty-one years, then each property shall go to her faens, in equal mannes if she leave issue, absolutely; but if each Alies Armand Woods die
without leaving issue, prior to arriving at the sen of twenty-one years, then each real proty shall so to Eleyk E. Woods, her father, and Wilsmoots, her mother, or the survivor of them, is equal miners, absolutely.

TO IN PERSON OF THE ADJUSTED AND DECIME that all that cortain real property extense, lying and being in the downty of the Jonaphia, State of California, Sectionalisty Security as follows, to-mit:

BOTH CORP. TOTAL CORP.** TOTAL CORP.** (N.T.) of Section Tourty-win (25). Tournelly

One 313 North, Rance vive (5) East, Meant Diable Rase and Meridian,
be and the case is tereby distributed to Aline M. Woods, for and during the term of her
anteral life; did 17 IS FRETERS OND MED. ADJUSTED AND DERRED that, subject to the life
estate of Alice M. Woods, exid real property be tand the same is hereby sintributed to ISPM
MEMERY WOODS, JR., grandwood of testator provided, however, that if said Eleph Memry
Woods, St. 41e eries to assisting at the case of termity—ans pears, then each property shall
up to his issue, in equal wheres if he leave issue, absolutely: but if that Eleph Memry
Woods, Jr. 41e without toeving issue, prior to arriving at the saje of testaty—any years, then
maid real property shall so to Eleph M. Woods, his father, and discussing W. Speece, his methor,
or the operators of Mess, in equal shares, absolutely.

IT IS FRIER GROWN, MIND'S AND DEFINE that Alice M. Maple, corridary wife of testator, from the date of this beares of Distribution, each very to Marke Scaning, the sum of two humbres dollars (\$200.00) per south, until the death of said thise M. Woods, at this bins will represent whall county but it makes transmy chemic dis prior to the death of Alice M. Woods, then said payments shall county and payments to be made by Alice M. Woods to Marie Drugsky shall.

Ty In vertice CEPAID, abstract and DESCRIP that there he and there is hereby distributed to "NELLIE PERSON, of Talure City, Telese County, California, the sam of Can Rectand Dollars (C.C., CO., CO.), and the same of the Section County County to the Section County County to the Section County County to the Section Dollars (County), and the same of the Section Dollars (County), the same of the Section Dollars (County) that there he sad there is hereby black thinked to County Section County County

IT IS FUNTURE COUNTY, AD RECED AND DESIRED that there be end there is hereby the tributed to the STOULTON RULL CHESTERY ASSOCIATION, the out of Five Empired Delians (\$400.40), the owne to be much and emperiod by outs Association in the perpetual configura-

quintenness of the let and wealt of teathers stracte in call Stracton Barel Seastery. TO IS PERFORM COMPERED. AD-MEDICAL AND DESCRIPTION COME there he and there he were he equivilence to Alice M. Mondo, Surviving wife of testator, an undivided sea-helf of all the real and personal preparty hereinbefore described, empoys that certain real property

Sintribated to Murie Brancky, and that contain real property distributed to alice Arange Woods, and that cortain real property distributed to Lloyd Meany woods, Jr., and the same legenter hereinbefore distributed, as her one-maif of the community property of hereolf

me tobtator, absolutely and forever,

IT is F京元宝 (20年中、1979)= AP DER W that the requising sechelf of all deld coul and personal property, being twatater's assumant of the community property. except that cortain real property distributed to marie frequety, and that cortain real property distributed to Alice Armed Woods, and that cortain real property distributed to Mary Henry Woods, Jr., and the casts legacies hereinbefore distributed, he and the mand is hereby distributed to ALICE M. worth, surviving wife of testator, for and dering the term of her material life; and 19 to resting economic, absolute and Destroit that, sobjust to the life actute of Alice Madrote, said preparty being testator's one-half of the community property, exact that sectain real property distributed to made Granday, and that portain real property distributed to dline Arment Woods; and that certain real proporty distributed to blank Repry Weeks, Jr., be and the steam in hereby distributed to testator's three same, to-mit, Maps S. Woods, Armed Woods and Marcy Woods, in equal

Shared, checkely, to it is your and the property as any property as any limens or dispersers, or shether now known or dispersed, which belonged to said estate, or in which said Sevensed or nie baid extate had any interest, be and the Same in hereby Significated to Alice M. Woods, the half thereof, absolutely, and to Alice M. Herete & life cotate of, in and to the remaining ann-half thereof, and, subject to said life estate of Alice M.Woods, to Mays E. Hoods, Arment Moods and Marcy Woods, some of teevator. in equal shares, absolutely.

IT IN WHITE ORDER D. ADJUDIED AND DECIME that If any of the preparty hereintefore described and distributed is incorrectly described, that then said property by Ith estrout description be and the mass is hereby distributed to the parties kareinbefore maged in the proportions as hereinvelors upt forth.

IF IS FURNISH FOR TO, ID HOTEL AND DECEMBE that said executriz and executors deliver up and pay to the parties to show the same is distributed the property hereinbefore described, and the ... spox preduction of matiefultory proof thereof, that said exesatrix and exceptors respectively be displayed from all limbility to be hereafter inparrol, and that duid extate be decreed rettled and ploads.

home in seen Superior Court this Mith day of December, 1928.

J.A.Flumer

Judge of the Saperior Court.

MARTIN Dog to Mart 18-James D. Graham, Olork

MARS OF GULFREDIA. I, WHEN P. MANAK, GREATH STORE OF the Greaty of sparts of the Joseph. the Seagain, State of Galifernia, and ex-officie Clerk of the Septrior Court of the State of Galifornia, in and for the questy of the Junquia, do hereby sertify the faragoing to be a fail, true and approant copy of the principal Final decree of final distribution in the will the ustate of 4.7.5.4000 Descript tagether with the efficial antaroughly thursin on this in Mr office, and that I have corntally compared the mass with the original.

the second of th

214

In witness thereof I have hereunts out my hand and officed the cont of the Repositor Tours, thin Asta day of Dunmber, 1988.

(# 0 SMAT)

terone D. traken. Gently Clerk

\$ 20521 Reserved at Request of Dietrick & Laistner Dec 26 1922 at 48 min. past 1 a'clack Y.M., in Nost "A" Vol. Six of Decrees of Distribution page 254 San Jenquin County Seconds.

Poor: \$ 10.70 John D.Finney, Respirer.

COPT

TAYE (o mastimes and me of Tropical TAYE and NATATION TO THE TAYE.)

IN THE SUPERIOR COURT OF THE STATE OF CALIFORNIA, IN

AND THE COURTY OF DAIR SPACULE.

MYE. PULL M.

In the Watter of the Tetate of Co.t. MAYE, especials known and called Co.THOMAS MAYE and CLIVER FROMAS MAYE.

No. 7527 Dept. 2.

LEERE OF LESTRIBUTION.

HAYE JACK

by Shanghnessy and Atherton, her attorneys, and proves to the entistection of the maid enterty has been retition for distribution herein was filed on the lath day of December, 1988; that on the same day the clerk of this Court appointed the Soth day of December, 1982, for the hearing thereof; and that due and level notice of the time and place of said hearing has been given as required by law and by the order of the Court; and maid perition being now precented to the Court, and no region appearing to content or object to the same, the Court after hearing

That the expenser of the last illness, funeral expenses and all expenses of administration have been wais;
That all taxes upon the property of and estate or due from eaid estate have been paid and that their is no inharitance tax due or payable from eaid estate;

That the decement left surviving him the following being:

PART STATES STATES STATES STATES STATES.

1 THE MANY OVER SI PROFES. Wife. Stankton, California.

2. PROMAS HAVE, accel 10 years. son. Stankton, California.

JACK HAYE, aged 6 years. Som,
That 0.THOMAS HAYE 6196 on the A6th day of Hovember: 1921, after the death of the above
maked desident and prior to distribution harein;

That at the time of the death of O.E. HAYS last hereinshove mentioned, he was said eleven years and left surviving him as his sale heir, his mother DELIA M. HATE.

That Bll of the outste of suld depended was and is community property;

That the reciens of said estate constitution of the property hereinafter particularly described in now ready for distribution and that said estate is now in a consistent to be closed:

IT IS TERRITORY ONE TO ADJECT AND FROM that the residue of cold sainte of O.T. MAYN. constitues known and called O.THOMAS WAYS and OLIVER MOMAS WAYS. Described hereing after particularly described and any other property which may belong to the anis estate, or in which the bald estate may have any interact, which may hereafter be disappeared, be said the

To LVIA W. TATE, surviving wife of decedent and sole heir of D. Froma MATS, hell man, now decembed, on undivided three-fourths (3/4) thereof; to Jank TATS, a son, an undivided then fourth (1/4) thereof.

The redider of each entate hereby distributed as for an known, is more particular then the redider of each entate hereby distributed as for an known, is more particular them.

