# Pinecrest Reservoir Public Workshop

October 4, 2012

State Water Resources Control Board

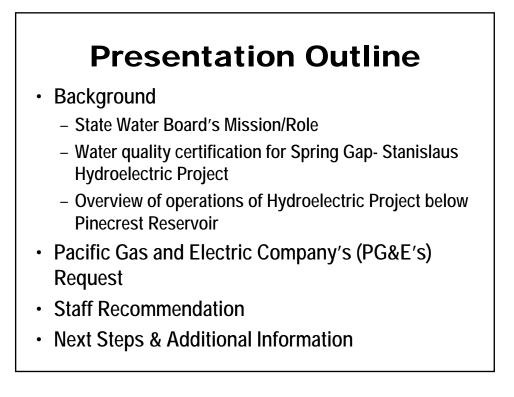
**Division of Water Rights** 

## **Workshop Schedule**

- 1. Welcome and Review of Ground Rules
- 2. Presentation by State Water Board Staff
- 3. Comments by Attendees
- 4. Closing and Next Steps

## **Meeting Ground Rules**

- Sign in sheet and speaker cards are at ------
- Fill out a speaker card if you wish to comment
- Comments may be limited to a set amount of time based on the number of people wishing to speak
- Questions will be answered to best of staff's ability (please save questions for end of presentation)
- Please respect all speakers, all points of view are valid
- No decisions will be made today



#### State Water Board's Mission

To preserve, enhance, and restore the quality of California's water resources, and ensure their proper allocation and efficient use for the benefit of present and future generations.

http://www.waterboards.ca.gov

#### State Water Board: Background

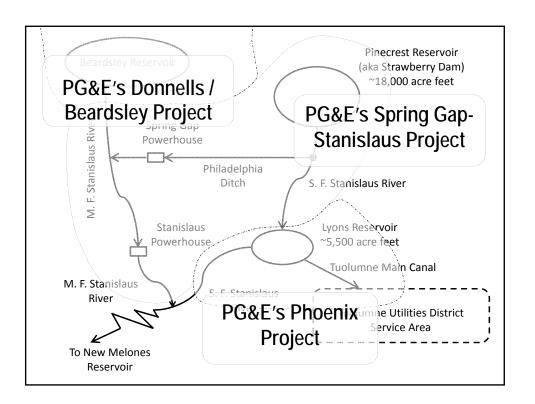
- Joint authority for water rights and water quality to provide protection of California's waters
- Protect and enforce many water uses including needs of industry, agriculture, municipal districts, and environment
- Balancing role between the various beneficial uses
  of water

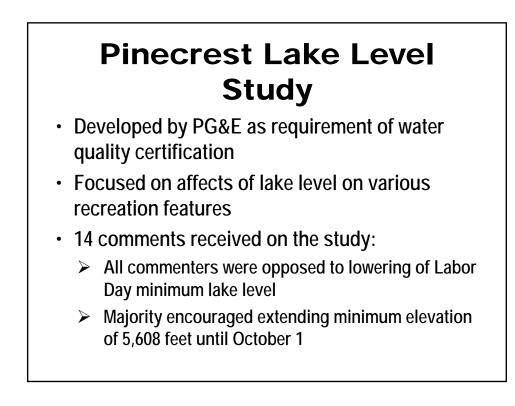
## Why are we here?

- State Water Board regulates hydroelectric projects via issuance of water quality certifications (§401 of Clean Water Act)
  - Protect water quality
  - Balance beneficial uses
  - Consider existing water rights

#### Spring Gap-Stanislaus Hydroelectric Project

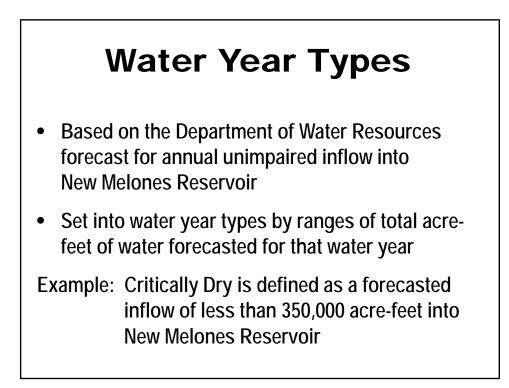
- PG&E owns Hydroelectric Project
- Pinecrest Reservoir part of Hydroelectric Project, regulating water distribution downstream
- Water quality certification
  - Originally issued September 15, 2008, minimum Pinecrest Lake level of 5,610 feet on Labor Day
  - Amended via State Water Board Order 2009-0039, minimum Pinecrest Lake level of 5,608 feet on Labor Day





## **PG&E's Request**

- PG&E requested the following modifications to minimum lake level:
  - ➤ 5,606 feet in Wet Water Years
  - 5,604 feet in Wet-Normal Water Years
  - 5,600 feet in Normal-Dry and Dry Water Years



#### Staff Recommendation on Lake Levels

- Lake levels to remain at 5,608 feet until Labor Day except in Dry water years when the spills from Pinecrest Reservoir end before July 1 (such as this past year)
  - In those (dry) years minimum lake levels would be lowered to 5,606 feet
- In critically dry years, PG&E is able to request a minimum lake level appropriate for that year's situation (existing condition)

#### Factors Influencing Staff Recommendations

- Historic lake levels on Labor Day before this condition was in effect are not comparable
  - Leakage through the Dam during summer elevations was ~10 cubic feet per second (cfs) in 1980's and ~20 cfs in the 1990's
  - Repair work by PG&E in 2002 reduced that leakage to a range of 1 – 5 cfs

#### Factors Influencing Staff Recommendations

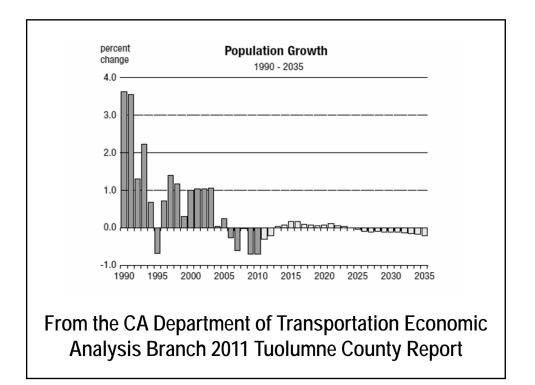
- Staff recommendation would have covered Tuolumne Utilities District's (TUD) needs for 2012, which had earliest end of spill on record
- TUD's 2010 Urban Water Management Plan, finalized in June 2011, estimates there is a reliable supply of water through 2035\*, even considering multiple dry years

\*The estimate assumes steady population growth through 2035, however 2011 Department of Transportation growth analysis estimates a flat or negative population growth for Tuolumne County

				Water Demand (ac-ft/yr) Raw and Recycled Water				
		reated Wate	r		Raw and Re	cycled wate	r	
Year	Treated Water Sales	Additional Treated Water Uses and Losses <sup>(2)</sup>	Wholesale Deliveries	Agriculture Irrigation as Raw Water	Agriculture Irrigation as Recycled Water	Wholesale Deliveries	Additional Raw Water Uses and Losses <sup>(3)</sup>	Water Demand Total
2010 <sup>(1)</sup>	4,197	926	208	2,366	1,850	501	5,465	15,513
2015	5,257	1,017	289	2,829	2,308	575	6,645	18,920
2020	5,904	1,142	305	2,985	2,421	607	7,295	20,659
2025	6,636	1,284	321	3,149	2,540	641	8,021	22,592
2030	7,465	1,444	339	3,322	2,664	676	8,831	24,741
2035	7,870	1,522	358	3,505	2,794	713	9,312	26,074

From TUD's 2010 Urban Water Management Plan

	Normal Water Year	Single-Dry Water Year	Multiple-Dry Water Years			
Source			Year 1	Year 2	Year 3	
Surface Water	24,500	24,500	24,500	24,500	24,500	
Groundwater	1,311	656	656	656	656	
Recycled Water	2,794	2,217	2,217	2,217	2,217	
Total	28,606	27,372	27,372	27,372	27,372	
Percent of Normal		96%	96%	96%	96%	
ch accounts for 89	epercent of the	water supply from total available wa	ter supply a	nd 95 percer	nt of the sup	
ch accounts for 89	TUD's surface v percent of the use, is expected	water supply from	ter supply a nt reliable. A	nd 95 percer s shown in T	nt of the sup	



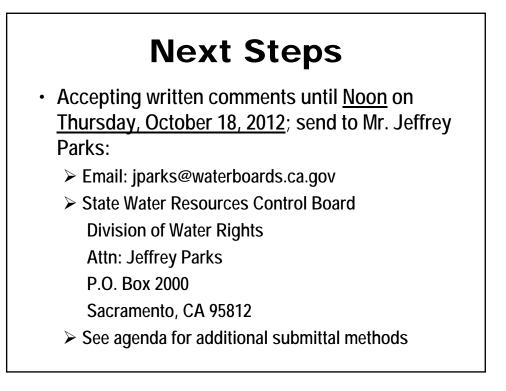
#### Factors Influencing Staff Recommendations

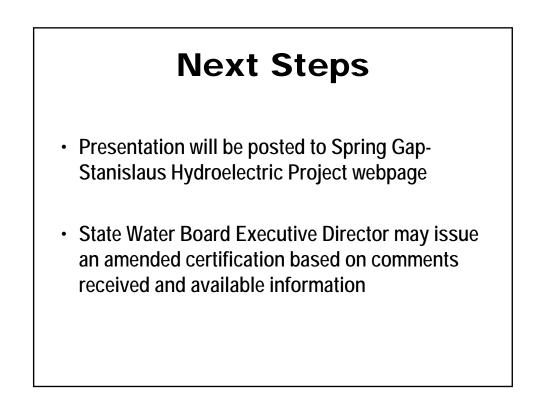
- PG&E's Lake Level Study and comments from Pinecrest recreationists cite that water hazards or loss of recreation viability begin to appear below 5,606 feet
- Each foot of elevation equates to about 260 acrefeet (af), which after an estimated 40 percent loss during delivery only provides 156 af of water to TUD customers

#### Waste & Unreasonable Use (WURU)

- Complaint received claiming PG&E's Tuolumne Main Canal and TUD's ditch system water losses represent a WURU of water because of claimed 40 percent\* water loss in canal
- Staff recommendation would add a condition allowing an update to water quality certification if action is taken on the WURU complaint

\* 40 percent is consistent with the estimated losses included in TUD's 2010 Urban Water Management Plan





## **Additional Information**

 Available on State Water Board's webpage at: http://www.waterboards.ca.gov/waterrights/water \_issues/programs/water\_quality\_cert/ceqa\_proje cts.shtml#ferc2130

#### **Future Updates**

• To receive future updates sign up to receive emails online at:

http://www.waterboards.ca.gov/resources/email\_ subscriptions/

- Select "State Water Resources Control Board"
- > Enter email address and full name
- Under Categories, select "Water Rights"
- Select Box for "Water Rights Water Quality Certification"
- Click "Subscribe" button at top

### Questions

Following questions we will proceed with the public comment period