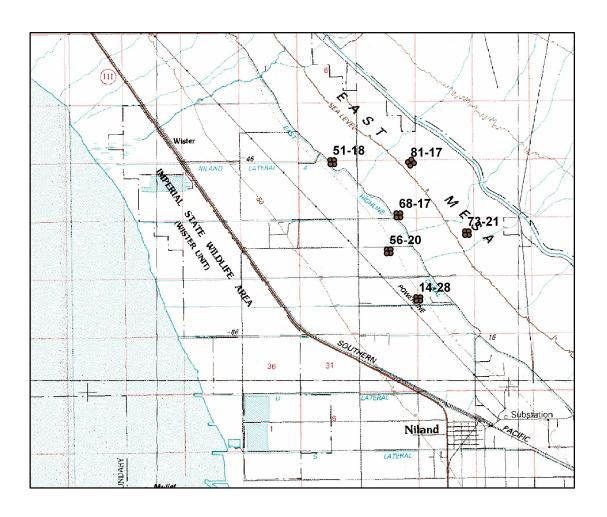
CALIFORNIA REGIONAL WATER QUALITY CONTROL BOARD COLORADO RIVER BASIN REGION

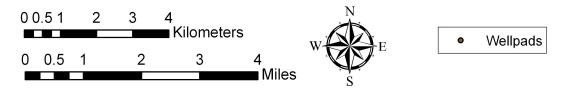


ATTACHMENT A

ORNI 21,LLC., OWNER/OPERATOR
WISTER GEOTHERMAL EXPLORATION PROJECT
WELLFIELD MUD SUMPS/CONTAINMENT BASINS
Salton Sea Known Geothermal Resource Area (KGRA) - Imperial County
Board Order No. R7-2009-0053

CALIFORNIA REGIONAL WATER QUALITY CONTROL BOARD COLORADO RIVER BASIN REGION

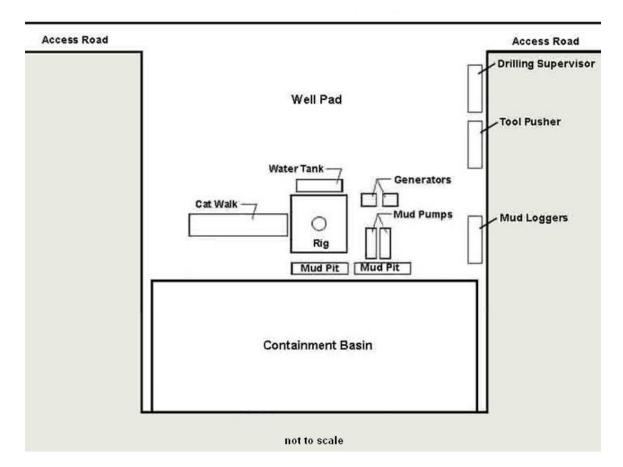




ATTACHMENT B

ORNI 21,LLC., OWNER/OPERATOR
WISTER GEOTHERMAL EXPLORATION PROJECT
WELLFIELD MUD SUMPS/CONTAINMENT BASINS
Salton Sea Known Geothermal Resource Area (KGRA) - Imperial County
Board Order No. R7-2009-0053

CALIFORNIA REGIONAL WATER QUALITY CONTROL BOARD COLORADO RIVER BASIN REGION



TYPICAL WELL PAD LAYOUT DIAGRAM

ATTACHMENT C

ORNI 21, LLC., OWNER/OPERATOR
WISTER GEOTHERMAL EXPLORATION PROJECT
WELLFIELD MUD SUMPS/CONTAINMENT BASINS
Salton Sea Known Geothermal Resource Area (KGRA) - Imperial County
Board Order No. R7-2009-0053