

Status Update on a Pathway to Water Quality Restoration in the Santa Margarita River Estuary

Hiram Sarabia, Environmental Scientist

San Diego Water Board September 13, 2017

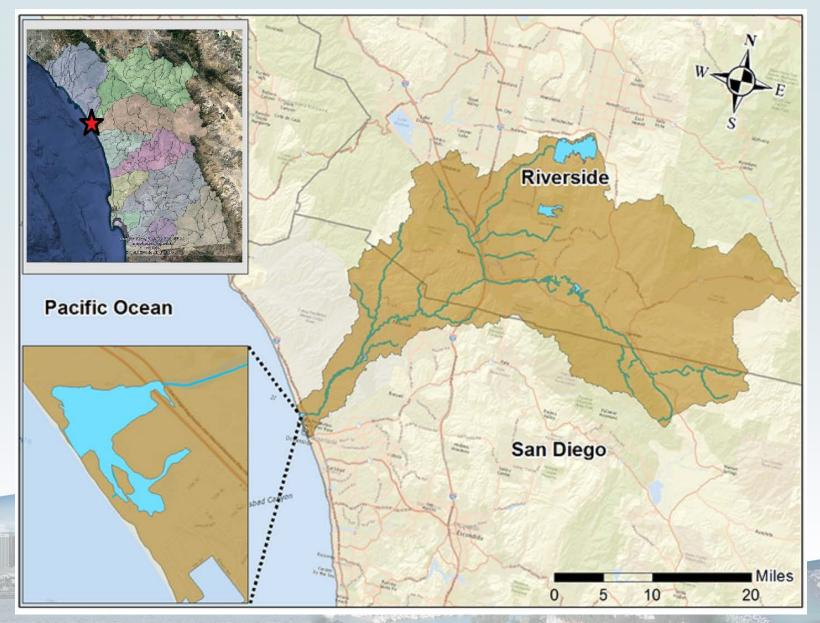


Outline

- 1) Importance of Santa Margarita River Estuary
- 2) Impairment and Causes
- 3) Restoration Strategy



Santa Margarita River Estuary



Wild River





192 Acres of Estuarine Habitat





Rare and Endangered Species





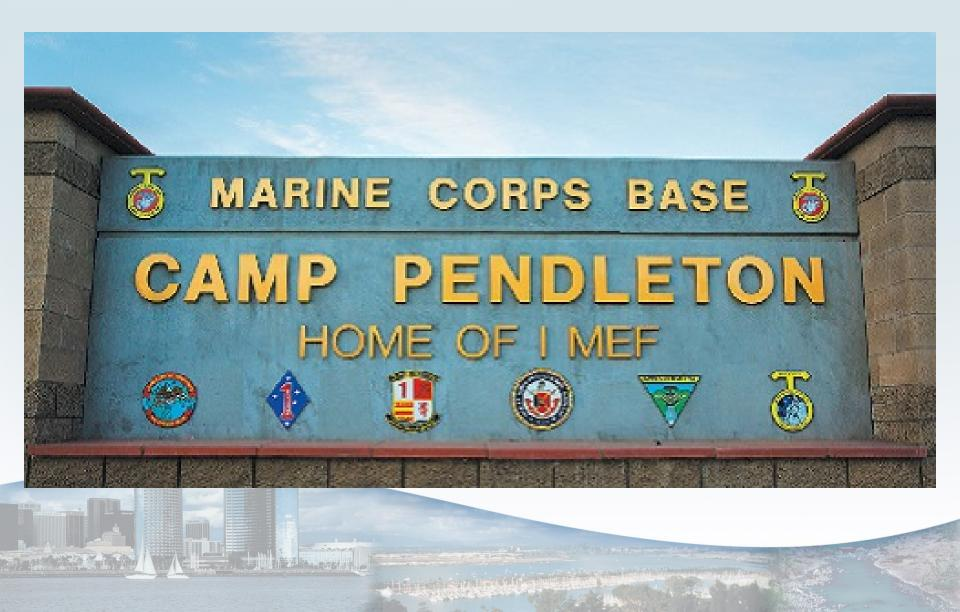








Drinking Water

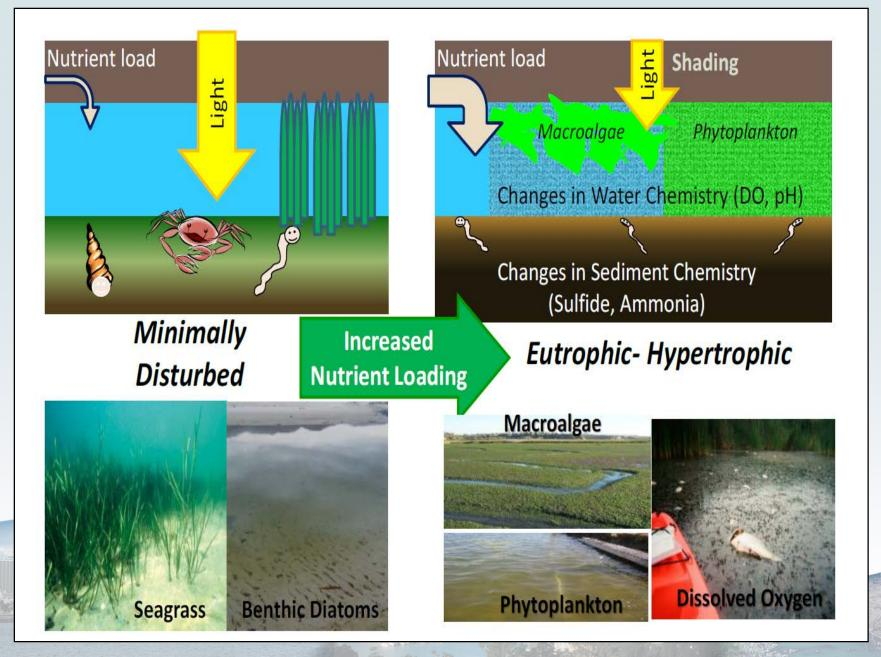




Eutrophic Conditions

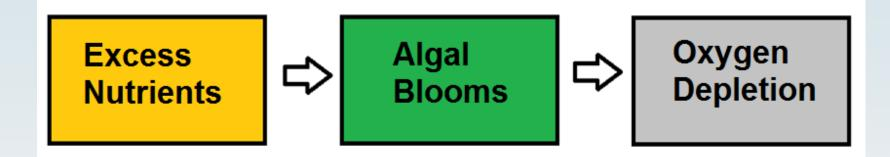


Process of Eutrophication



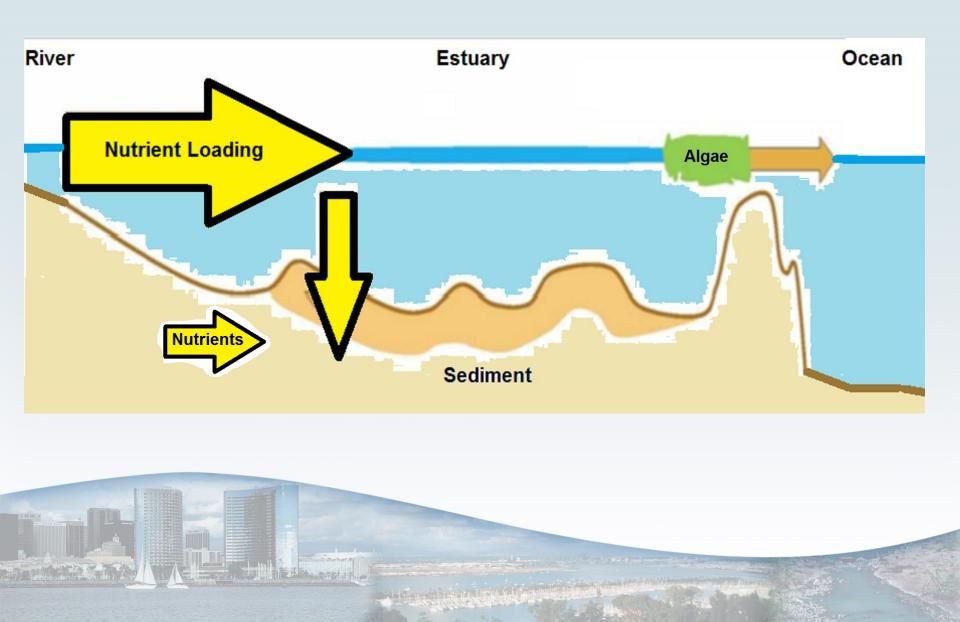


Eutrophication

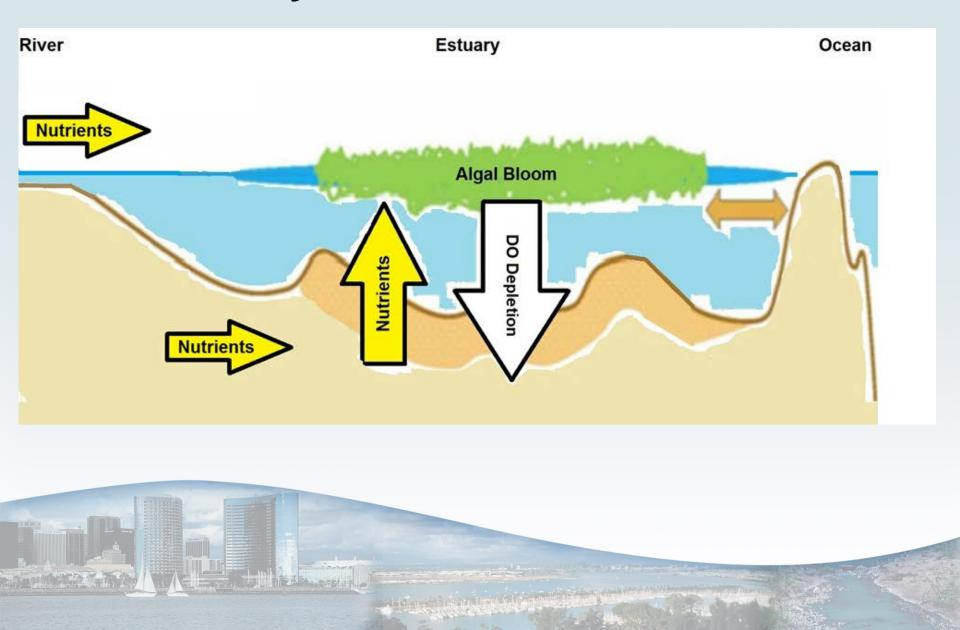




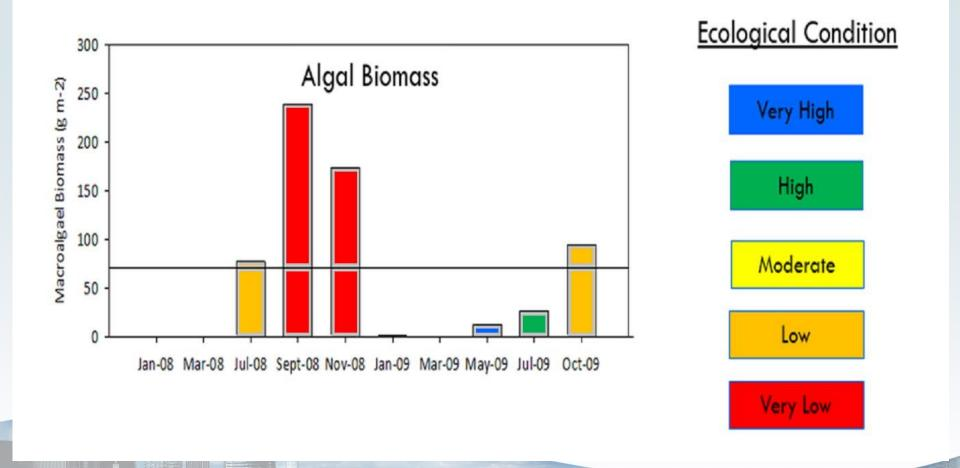
Santa Margarita River Estuary Wet Weather Conditions



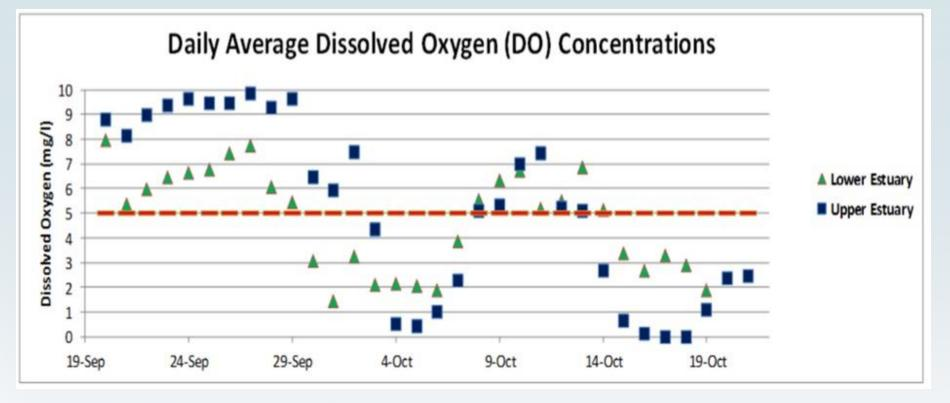
Santa Margarita River Estuary Dry Weather Conditions



Santa Margarita River Estuary Algal Blooms

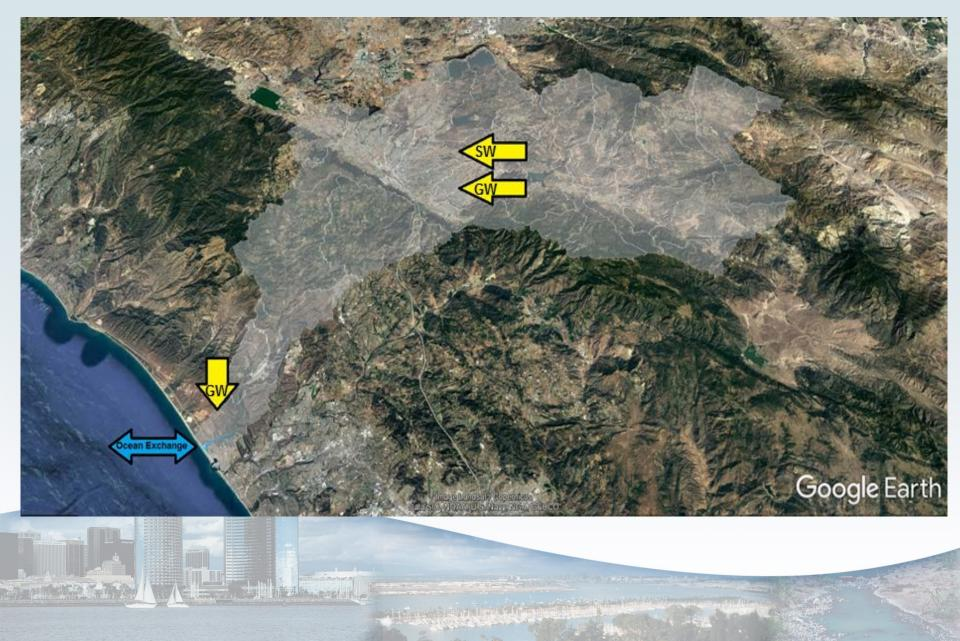


Santa Margarita River Estuary Depressed Dissolved Oxygen





Nutrient Sources



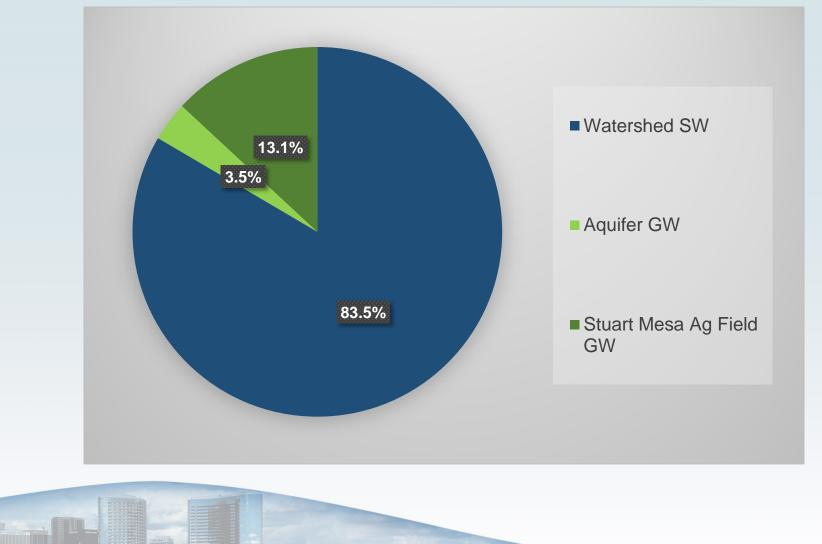


Historic Nutrient Sources



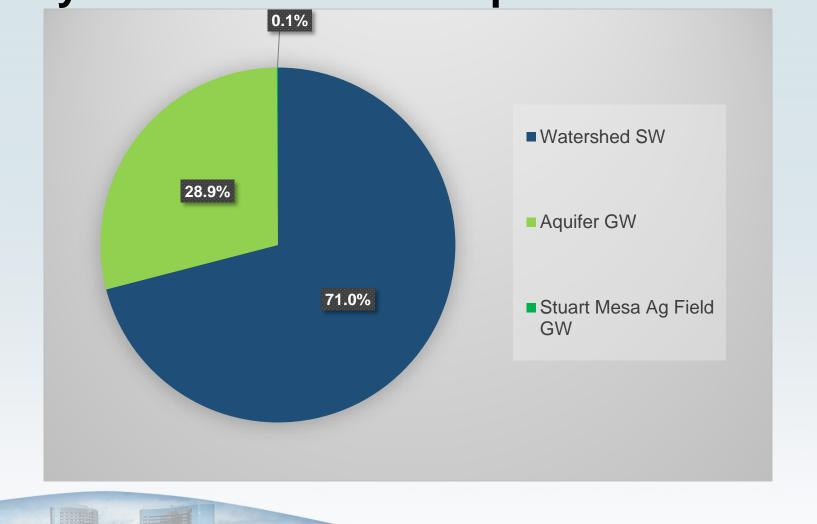


Dry Weather Total Nitrogen Sources





Dry Weather Total Phosphorus Sources



Stakeholder Group Restoration Strategy

• Santa Margarita River Nutrient Initiative Stakeholder Group (Stakeholder Group)

County of San Diego Riverside County Flood Control and Water Conservation District County of Riverside Rancho California Water District **City of Temecula** City of Murrieta **City of Wildomar** U.S. Marine Corps Base Camp Pendleton NAVY Space and Naval Warfare Systems – Systems Center Pacific Pechanga Band of Luiseno Indians Sierra Club Cal Trout Tetra Tech. Inc. Stetson Engineers Larry Walker and Associates

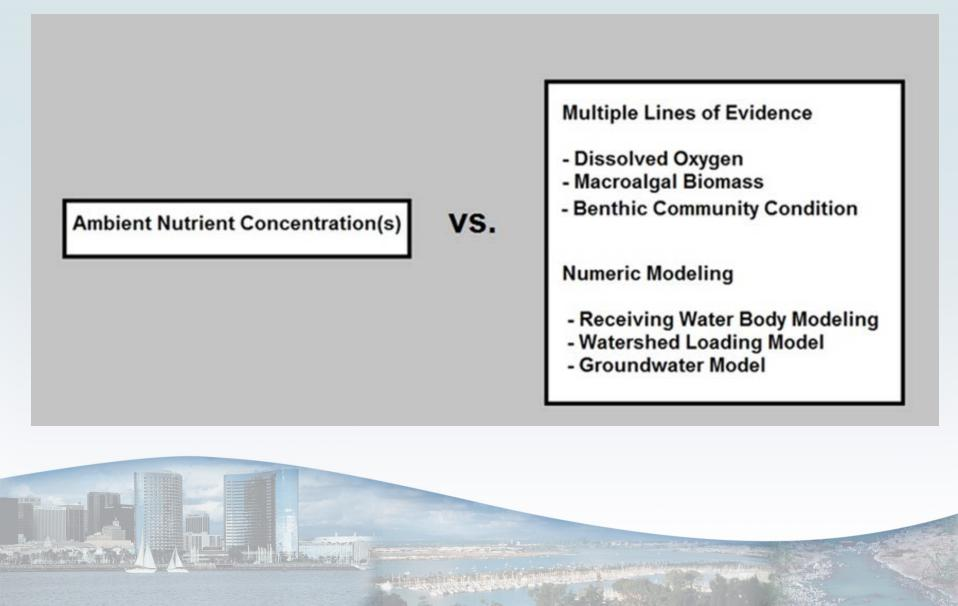
United States Environmental Protection Agency

Southern California Coastal Water Research Project

Stakeholder Group Restoration Strategy

Point Sources	Non-point Sources	Background
MS4s Industrial Sites Construction Sites Municipal Sewer Spills Private Sewer Lateral Spills Groundwater Dewatering Discharges Recycled Water Discharges	 Agricultural Discharges Polluted Groundwater from Former Agricultural Fields on Stuart Mesa Rising Polluted Groundwater from Watershed Leaking Septic Systems 	 Open Space Ocean Water

Nutrient Numeric Endpoint (NNE):





NNE- Based Numeric Targets

Numeric	Metric
Targets	Macroalgal Biomass
	Dissolved Oxygen
	SQO Benthic Condition Category Score

Implementation of Stakeholder Group Restoration Strategy

- The San Diego Water Board has issued new or revised permits that are more stringent
 - Regional Municipal Separate Storm Water (MS4) Permit
 - Statewide Phase II Small MS4 Permit
 - Regional Commercial Agricultural WDRs



Monitoring and Assessment

- Implement New and Robust Monitoring and Assessment Program
 - Monitoring and Assessment Framework



Monitoring and Assessment





Schedule

- Public Workshop : Early 2018
- San Diego Water Board Hearing: Spring 2018
- Estimated attainment: 2038




Questions

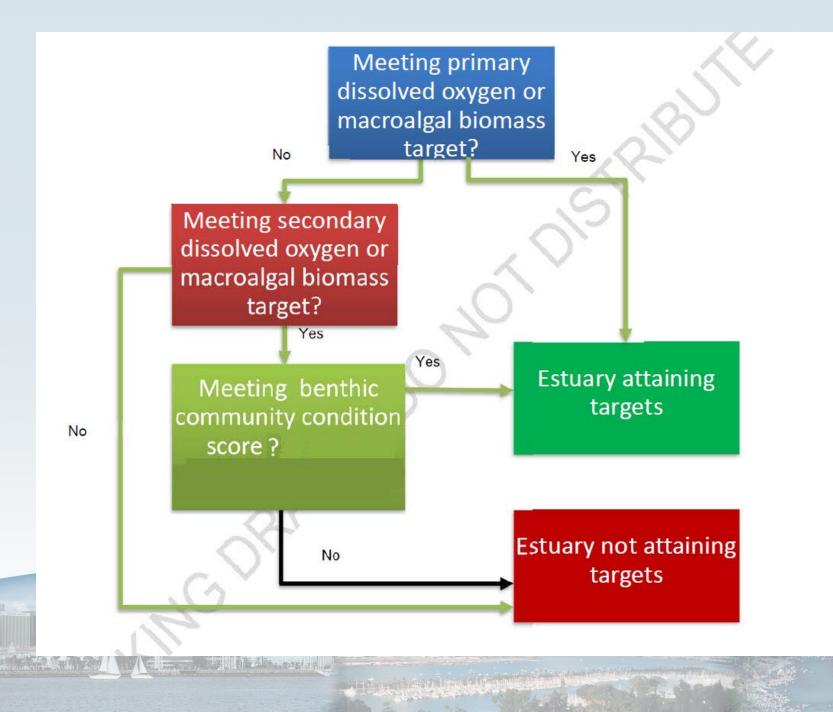
Hiram Sarabia

Santa Margarita Project Lead Environmental Scientist <u>hiram.sarabia@waterboards.ca.gov</u> 619-521-8037

Cynthia Gorham

(Supervisor) Senior Environmental Scientist <u>cynthia.gorham@waterboards.ca.gov</u> 619-521-3921





Implementation: Secondary Permits

- Supporting-Role Permits:
- Caltrans General Permit (2012-0011-DWQ);
- Construction General Permit (2009-0009-DWQ);
- Industrial General Permit (2014-0057-DWQ);
- General Discharge Requirements for Sanitary Sewer
- Systems Permit (Order No. 2006-0003-DWQ); and
- Small Domestic Wastewater Treatment Systems Permit (Order No. WQ 2014-0153-DWQ).

Source	2008 Total Nitrogen Loads (Ibs/yr)	2008 Total phosphorus Loads (Ibs/yr)
Point Sources		
San Diego County MS4	74	5
Riverside County MS4	9,932	990
U.S. Marine Corps Base Camp Pendleton Phase II MS4	530	52
Caltrans MS4	404	46.2
Nonpoint Sources		
Commercial Agricultural Dischargers - SD County	30,421	1,156
Commercial Agricultural Dischargers – Riverside	43,916	2,166
Commercial Agricultural Dischargers - Federal Lands	353	13
Dairy Farms	49	5
Background Sources		
Natural Sources	16,184	1,351
Total	101,863	5,784

Monitoring and Assessment



