



March 24, 2015

Mr. Thomas Howard
Executive Director
State Water Resources Control Board
1001 I Street
Sacramento, California 95814

#### Dear Mr. Howard:

The Department of Water Resources (DWR) and the U.S. Bureau of Reclamation (Reclamation) request a modification of the Revised Order that Approved a Temporary Urgency Change in License and Permit Terms and Conditions Requiring Compliance with Delta Water Quality Objectives in Response to Drought Conditions (dated March 5, 2015) (Order). The CVP and SWP Drought Contingency Plan (DCP), submitted to the State Water Resources Control Board on January 15, 2015 provides a description of the hydrologic conditions as of that date and actions proposed to balance multiple needs in a fourth consecutive dry year. The DCP serves as an initial framework to develop proposed modifications for conditions contained in Water Rights Decision 1641 (D-1641). DWR and Reclamation request the proposed modifications in the attached TUCP to be effective from April through the end of September.

Reclamation and DWR worked collaboratively with state and federal fish and wildlife agencies to prepare the DCP, as well as the Interagency Drought Strategy (Draft December 11, 2014). These documents outline the strategic goals of operations for this fourth year of drought, which serve as the context for the modifications the Projects are requesting. These overarching goals and objectives include:

- Operating the CVP and SWP during the continuing drought to meet essential human health and safety needs and lessen critical economic losses.
- 2. Controlling of salt water intrusion in the Sacramento-San Joaquin Delta.
- Preserving cold water pools in upstream reservoirs for temperature management to maintain cool water temperatures for salmon and steelhead.
- Maintaining adequate protections for state and federally endangered and threatened species and other fish and wildlife resources.
- 5. Providing an overview of biological monitoring to improve water deliveries while also meeting water quality and species requirements.





The current Order allows Reclamation and DWR the following D-1641 modifications for CVP and SWP operations for the months of February and March:

- The minimum daily Delta outflow of 7,100 cfs or equivalent salinity (2.64 millimhos per centimeter (mmhos/cm) at Collinsville), plus the requirement to meet higher flows of 11,400 cfs or equivalent salinity (2.64 mmhos/cm at Chipps Island) for a specified number of days depending on hydrology, was reduced to a minimum Delta outflow requirement of 4,000 cfs;
- 2. A minimum level of exports from the Delta when outflow is between 4,000 cfs and 7,100 cfs was approved at 1,500 cfs; authorized the use of an intermediate export rate under very limited conditions. The intermediate export rate could be increased up to 3,500 cfs when Delta outflow is between 5,500 cfs and 7,100 cfs, the DCC Gates are closed, DWR or Reclamation determined additional water is necessary to meet minimum public health and safety needs, and notifying the Executive Director of the State Water Resource Control Board:
- 3. The minimum San Joaquin River flow requirement at Vernalis was reduced from between 710 cfs or 1,140 cfs, depending on hydrology, to 500 cfs; and
- The requirement to close the DCC Gates was changed to allow the gates to be open under certain circumstances.

The intent of the proposed modifications included in this letter, and the attached TUCP modification, for April to September operations is to continue the focus on conserving as much water as possible in upstream reservoirs in order to protect aquatic species, water quality, and water supplies in this fourth consecutive dry year. The conservation of storage will help meet fall Sacramento River temperature requirements and minimize potential impacts from a continuation of drought including for the benefit of Chinook salmon. The proposed suite of operational modifications from April 1 through September 30 includes continuation of provisions in the current TUC Order regarding compliance specifications for outflow requirements.

Because of the severity of drought impacts to water users south of the Delta, Reclamation and DWR are revising and resubmitting their previous request for approval of a step in intermediate export rate for the period between April, May and June. As with the previous proposal, the intermediate export is a contingency to improve south of Delta water supply in the event that hydrologic conditions remain dry and sporadic precipitation events occur. This requested Export Limit modification would only be implemented when Delta Outflow is within the range of 5,500 cfs to 7,100 cfs, and is intended to give the Projects the flexibility to capture increased natural and abandoned flows resulting from a sporadic storm event. Given the current dry hydrology and continuing dry forecast, the Projects anticipate that exercising this modification is unlikely.





For clarity, this is a request for regulatory flexibility. If a storm event creates hydrologic conditions that would allow for this modification to be implemented, Reclamation and DWR would consult with RTDOT to consider real-time conditions, including water quality and latest fisheries survey information. If consensus is obtained at RTDOT that any additional exports can be implemented without causing unreasonable harm to fish and wildlife, Reclamation or DWR would notify the State Water Resource Control Board Executive Director and seek final approval.

This request was conditionally approved in the revised March 5, 2015 Order, to apply only when Reclamation or DWR determines that additional water is necessary to meet minimum public health and safety needs. Due to the severity of drought conditions in the SWP and CVP south of Delta service areas and the limited amount of water that might be exported under this modification in April, May and June, Reclamation and DWR believe it would be impractical to attempt to track this increment of water separately from other project deliveries.

Specifically, and as described in more detail in the attached TUCP, Reclamation and DWR request the following modifications:

- The minimum monthly Net Delta Outflow Index (NDOI) described in Figure 3 of D-1641 during the months of April, May and June to be no less than 4,000 cfs; for the month of July, the monthly requirement for NDOI shall be no less than 3,000 cfs. The 7-day running average shall be no less than 1,000 cfs below the monthly average.
- 2. The San Joaquin River at Airport Way Bridge, Vernalis river flow requirement during the 31-day pulse flow period to be no less than 710 cfs. For the period following the 31-day pulse flow through May 31st, the San Joaquin River flow at Vernalis river flow to be approximately 300 cfs. For June, the San Joaquin River flow Vernalis river flow to be approximately 200 cfs.
- 3. The minimum level of exports from the Delta when outflow is between 4,000 cfs and 7,100 cfs to be 1,500 cfs; and the use of an intermediate export rate under very limited conditions. The intermediate export rate could be increased up to 3,500 cfs when Delta outflow is between 5,500 cfs and 7,100 cfs under certain conditions.
- The minimum monthly Sacramento River flow requirements measured at Rio Vista for September to be no less than 2,500 cfs, with the 7-day running average no less than 2,000 cfs.
- The critical year D-1641 Agricultural Western Delta Salinity Standard at Emmaton (14 -day running average of 2.78 millimhos per centimeter) compliance point to be moved to Three Mile Slough from April to August 15.
- The San Joaquin River at Vernalis Salinity requirement to be modified to 1.0 EC from April to August.





These proposed modifications reflect the elements included in the DCP 99% hydrology (without installation of Emergency Drought Barriers) as well as additional concepts for potential water operations. Currently DWR and Reclamation are closely monitoring and analyzing the need to install rock barriers in the Delta to protect water quality and minimize impacts on stored water supplies. If it is decided that Emergency Drought Barriers must be installed this water year, the Projects will submit a subsequent TUCP, based on most recent hydrology, to request additional modifications to D-1641 requirements. A preliminary evaluation in the DCP, as well as recent modeling, indicates the following D-1641 requirements could need modification:

- The minimum monthly NDOI described in Figure 3 of D-1641 during the months of June through October.
- 2. The critical year D-1641 Agricultural Western Delta Salinity Standard at Emmaton (14-day running average of 2.78 millimhos per centimeter through August 15).
- 3. The mean monthly Rio Vista flow standard in September, October, and November.
- 4. The salinity standards for Eastern and Western Suisun Marsh beginning in May.

# Urgent Need, Effects on Other Uses, Reasonable Protection of Fish and Wildlife and Protective of the Public Interest

The "urgent need" described in the previous change requests continue to exist. So far this year, the hydrology has been extremely dry with minimal precipitation events. The lack of precipitation events in 2015, combined with the past three dry year conditions have resulted in diminishing water supplies throughout the state. San Luis Reservoir and DWR's and Reclamation's reservoirs north of the Delta remain critically low. As a result, the proposed change remains urgent. This TUCP request adds additional measures to help address critically low storage levels in San Luis Reservoir and DWR's and Reclamation's reservoirs north of the Delta and associated water supply needs of those reservoirs.

This action should also not have an unreasonable impact to fish and wildlife. Reclamation and DWR have conducted a Biological Review and are seeking concurrence from National Marine Fisheries Service and U.S. Fish and Wildlife Service that these actions are consistent with the federal Endangered Species Act (Attachment A). DWR will also plan to consult with the California Department of Fish and Wildlife to determine if the existing Consistency Determination would remain in effect.

The attached analysis indicates that legal users of water will not be injured by this action (Attachment B). Delta water quality objectives protective of municipal/industrial and agricultural uses remain in place and the proposed combination of outflows and export levels are expected to continue to provide water quality adequate to meet the needs of beneficial uses. However, hydrologic conditions indicate that sufficient water may not be available in upstream reservoirs to maintain a cold water pool and also meet the Emmaton standard. Additionally, as occurs in the South Delta when water quality objectives are met, there may be an exception in achieving the agricultural objective for Old River at Tracy Road.





By conserving reservoir storage through the remainder of this year, providing protections for aquatic species, water quality and water supply, and thereby avoiding the severe consequences associated with depletion of reservoir capacity, the proposed changes are in the public interest. This request has been considered and is supported by the RTDOT established to recommend additional changes to the Order necessary to address risks presented by the ongoing and severe drought.

Sincerely,

David Murillo <sup>'</sup> Regional Director

Bureau of Reclamation

Date: 3/24/2015

Mark W. Cowin

Director

Department of Water Resources

Date: 3/24/2015

# TUCP for April – September Draft Outline of Proposed Changes

This proposed suite of modifications includes continuation of a number of provisions in the current TUCP Order and other elements of D-1641 that could be modified.

### I. Requested Changes

#### 1. Modification of Net Delta Outflow Index

D-1641 requires a Delta outflow minimum monthly average Net Delta Outflow Index (NDOI) of 7,100 cfs 3-day average and salinity requirements during the months of April, May and June. Reclamation and DWR petition the State Water Board to adopt a Delta outflow standard of a minimum monthly NDOI during the months of April, May and June to be no less than 4,000 cfs; for the month of July, the monthly requirement for NDOI shall be no less than 3,000 cfs. The 7-day running average shall be no less than 1,000 cfs below the monthly average.

These modifications are necessary because of the extraordinarily dry conditions of the past several years in combination with the forecasts of limited future precipitation, low reservoir storage, and the competing demands on water supply of fish and wildlife protection, Delta salinity control, and critical water supply needs.

#### 2. Modification of San Joaquin River Flow

D-1641 requires a San Joaquin River at Airport Way Bridge, Vernalis minimum monthly average flow. D-1641 also requires a 31-day pulse flow period in April and May. The Projects petition the State Water Resource Control Board to adopt the following San Joaquin River at Airport Way Bridge, Vernalis river flow requirements:

- During the Vernalis 31-day pulse flow period, the monthly average flow to be no less than 710 cfs.
- For the period following the 31-day pulse flow through May 31<sup>st</sup>, the SJ River flow at Vernalis would be no less than 300 cfs on a 30-day running average.
- In June, the SJ River flow at Vernalis would be no less than 200 cfs average for the month.

This modification is necessary because of the extraordinarily dry conditions of the past several years in combination with the forecasts of limited future precipitation, extremely low reservoir storage, high water temperatures, and the competing demands on water supply of fish and wildlife protection, Delta salinity control, and critical water supply needs.

## 3. Modification of Export Limit

Table 3 of D-1641 describes export limits. Generally, exports are limited to 35% of Delta inflow from February through June of each year, and 65% of Delta inflow from July through January of each year. Reclamation and DWR petition the State Water Resource Control Board to adopt the following, modified from the maximum Export Limits included in Table 3 of D-1641, for the months of April, May, and June.

- When precipitation and runoff events occur, and the DCC Gates are closed, and Footnote 10 of Table 3 of D-1641 is being met [3-day average Delta outflow of 7,100 cfs, or electrical conductivity of 2.64 millimhos per centimeter on a daily or 14-day running average at the confluence of the Sacramento and the San Joaquin Rivers (Collinsville station C2) if applicable], but any additional Delta outflow requirements contained in Table 4 of D-1641("Chipps days" or "Port Chicago days" requirements) are not being met, then exports of natural and abandoned flows are permitted up to Export Limits contained in Table 3 of D-1641 at the SWP Banks Pumping Plant and at the CVP Jones Pumping Plant, subject to other applicable laws and regulations including the federal Endangered Species Act (ESA) and California ESA (CESA).
- When NDOI of at least 7,100 cfs is not being met as specified above, or the DCC Gates are open, then the combined maximum exports at the SWP Banks Pumping Plant and the CVP Jones Pumping Plant shall be no greater than 1,500 cfs with one exception. DWR and Reclamation may export up to a combined 3,500 cfs of natural and abandoned flows, on a 3-day running average, provided that NDOI is greater than 5,500 cfs and the DCC Gates are closed. Before implementing this action, DWR and Reclamation will consult with RTDOT to confirm that real-time conditions are consistent with the conditions evaluated as part of this petition. If consensus is obtained at RTDOT, Reclamation or DWR would notify the SWB Executive Director for final approval.
- During the effective period of any issued Order, if precipitation events occur that enable DWR and Reclamation to fully comply with the Delta outflow, river flows, and DCC Gate Closure requirements contained in D-1641, then D-1641 requirements shall be operative, except that any SWP and CVP exports greater than 1,500 cfs shall be limited to natural or abandoned flow, or transfers as specified in condition 1e of the March 5, 2015, modified Order.

#### 4. Modifications of DCC Gate Operations

D-1641 and the NMFS Biological Opinion require the closure of the DCC gates from February 1 through May 20. Reclamation and DWR petition the State Water Resources Control Board to modify the DCC gate operation requirements contained in Table 3 of D-1641 such that the DCC gates may be opened during April and May as necessary to

reduce intrusion of high salinity water into the Delta while preserving limited storage in upstream reservoirs and reducing impacts to migrating Chinook salmon. The DCC gate triggers matrix (as described in Appendix G of the April 2014 Drought Operations Plan and Operational Forecast) will be used by the Projects to determine operation of the DCC gates. If the Projects determine that the DCC gates must open to provide for salinity management in the Delta during a period that requires closure under D-1641 or the NMFS Biological Opinion then the Projects, through the RTDOT process, will provide at least a 5-day notice to the fish and wildlife agencies so that enhanced monitoring can begin. The Projects will implement enhanced monitoring and triggers to open and close the gates, as needed for protection of listed species.

#### 5. Modification of Rio Vista Flow Requirement

D-1641 Table 3 dictates a minimum monthly Sacramento River flow requirement measured at Rio Vista of 3,000 cfs in the months of September (for critically dry water years). This requirement also states that the 7-day running average Sacramento River flow measured at Rio Vista shall be no lower than 2,000 cfs during this time. Reclamation and DWR petition the State Water Resource Control Board to modify the D-1641 Table 3 Sacramento River at Rio Vista flow requirements to be no less than 2,500 cfs on a monthly average in September. The 7-day running average shall not be less than 2,000 cfs.

## 6. Modification of Western Delta Salinity Compliance Point

In a critical year, D-1641 requires the Agricultural Western Delta Salinity Standard at Emmaton have a 14-day running average of 2.78 millimhos per centimeter from April 1 to August 15. Reclamation and DWR petition the State Water Resource Control Board to modify this requirement by moving the compliance location from Emmaton to Three Mile Slough on the Sacramento River beginning April 1.

#### 7. Modification of San Joaquin River Salinity Requirement

In all year types, D-1641 requires a San Joaquin River at Vernalis Salinity limit of 0.7 EC from April through August. Reclamation petitions the State Water Resource Control Board to modify the San Joaquin River at Vernalis Salinity requirement from 0.7 EC to 1.0 EC from April to August.

# Attachment A

**Biological Review for Endangered Species Act Compliance** 

# **Methods and Modeling**

Conceptual models of impacts from drought management actions were presented in the Biological Review for the February-March Project Description (Figure 1, Reclamation 2015). The potential effects of the proposed April through September 2015 operational actions are considered in the context of these conceptual models. Additionally, the biological opinions (NMFS 2009, USFWS 2008) were reviewed regarding biological linkage to the considered actions.

M A A G E M E N T	<u>DCC Gate Operation</u> (Interior delta salinity)	Outflow (NDOI) (Change in Location)	Inflow (Storage impacted by DOP, seasonal depletions)	OMR (change in BiOp criteria)	Exports ( E/I calculation)
L N K A G	Route entrainment	Tidal influence     Migration rate     Rearing period     Survival rate	Migration rate     Rearing period     Survival rate	Route entrainment     Migration rate     Rearing period     Survival rate	Route entrainment     Migration rate     Facility survival
A S S E S S M E N	DJFMP periodicity  Changes in DSM2 proportion daily flow  Delta survival information	Changes in DSM2 velocity characteristics Changes in DSM2 proportion daily flow Delta survival information	Changes in DSM2 velocity characteristics Changes in DSM2 proportion daily flow Delta survival information	SD/CD DJFMP presence/absence     Facility salvage (Density, total, timing)     Delta survival information	SD/CD DJFMP presence/absence     Facility salvage (Density,total, timing)     Delta survival information

Figure 1 Conceptual model of drought contingency plan elements and their biological linkage to salmonids and assessment information available for evaluation.

# **Operational Forecast Model**

The February 90% Operational Forecast provides potential tributary and Delta operational conditions. In particular, this information is useful for evaluating potential Central Valley Project and State Water Project (CVP and SWP) tributary operations during April through September. The reservoir releases in this forecast include implementation of RPA actions from the NMFS Biological Opinion on the Long Term Coordinated Operations of the CVP and SWP for Clear Creek, American River, and Stanislaus River. These are described in the Project Description, which includes some modifications of these actions. When these monthly average flows assume implementation different from the RPA, a qualitative description of habitat-related impacts are described. Temperature related impacts of the forecast related to divisions of the CVP are not included at this time, since the Sacramento River Temperature Task Group (SRRTG) is actively meeting to provide advice and review of the temperature forecast modeling to support development of the seasonal Sacramento Temperature Management Plan. Temperature

management for the American River Group will be considered by the American River Group (ARG).

#### **DSM2 Model**

Delta Simulation Model II (DSM2) simulations were performed and evaluated for three operational management scenarios (Table 1). These simulations were designed to evaluate potential effects of the Project Description's reduced Sacramento and San Joaquin River outflow and other operational modifications on potential Delta hydrodynamics for the months of April through May when listed salmonids are most likely to be present in the Delta and hydrology forecasts are more foreseeable. These scenarios were concatenated to look at a 31-day pulse flow period ("April") and post-pulse period ("May") to evaluate DSM2 results. The Baseline scenario (Hydrology 1) represents an unmodified set of D-1641 standards for NDOI, Vernalis flows, and Delta Cross Channel Gate operations, while a Project Description scenario (Hydrology 2) included a modified NDOI and Vernalis flows.

The April modeled Vernalis average monthly flow, which were inclusive of an Appendix 2e pulse flow volume is likely positively biased compared to the predicted Vernalis average monthly flow during the pulse flow period, which in the TUCP is proposed to be no less than 710cfs. According to the modeled flows at Channel 6 (Mossdale, downstream of Vernalis but likely to have similar flow) summarized in Table 4 and 5, the modeled monthly average flow during April and May was 951 cfs, 241 cfs more than the 710 cfs proposed in the current TUCP order. Whether realized flows at Vernalis will more closely match the modeled flows or the proposed flows will depend on accretions and depletions during April and May. This uncertainty suggests modeled flows under the Project Description are likely greater than what will actually be observed, which influences the interpretation of any possible impacts on fishes resulting from the Project Description. Additionally, results from a hydrodynamic scenario with similar NDOI and Vernalis flows and an open DCC gate for two months are presented (Hydrology 2'). Other input values remained constant and reflected the best information available to DWR modelers when models were run on March 13, 2015. These flows do not necessarily reflect current forecast information and actual conditions have and will differ from the modeled scenarios. The modeled scenarios represent minimum values, yet provide the best evaluation approach to describing the worst conditions likely to be observed for the flow measures. These issues increase the uncertainty of assessments of impacts to all species reviewed.

Table 1. DSM2 Model Input for Scenarios Evaluated in the Biological Review. DSM2 Run Name is Listed Parenthetically for Each Scenario

	ND	OOI	Free flow	port (cfs)	Vernal (cf	is flow		bined ts (cfs)	
Scenario	April	May	April	May	April	May	April	May	DCC Status
Baseline (Hydrology 1)	7,1	00		(VNS port)	710 +3 (4/1		1,5	500	Closed
Project Description – DCC Gate Closed (Hydrology 2)	4,0	000		(Lower export)	300+A flow ( 5/1	(4/1 –	1,5	500	Closed
Project Description DCC Gate Open (Hydrology 2')	4,0	000		(Lower export)	300+A flow ( 5/1	(4/1 -	1,5	500	Open for 2 months

DSM2 modeling outputs for each scenario were used to evaluate the distribution of 15-minute flow and velocity values for multiple channels, including:

- Upstream of Head of Old River on San Joaquin (Channel 6)
- Downstream of Head of Old River on San Joaquin (Channel 9)
- Upstream of Stockton Deepwater Shipping Channel (Channel 12)
- Jersey Point on San Joaquin River (Channel 49)
- Sherman Island on San Joaquin River (Channel 50)
- Downstream of Head of Old River on Old River (Channel 54)
- Old River south of Railroad Cut (Channel 94)
- Old River at San Joaquin River (Channel 124)
- Middle River north of Railroad Cut (Channel 148)
- Three Mile Slough near San Joaquin River (Channel 310)
- Sacramento River near Sherwood Harbor (Channel 412)
- Sacramento River at Sutter Slough (Channel 388)
- Sacramento River upstream of Delta Cross Channel (Channel 421)
- Sacramento River downstream of Delta Cross Channel (Channel 422)

<sup>&</sup>lt;sup>1</sup> The TUCP identifies proposed modification of the average monthly flow during the Vernalis 31-day pulse flow period to be no less than 710 cfs.

- Sacramento River upstream of Georgiana Slough (Channel 422)
- Sacramento river downstream of Georgiana Slough (Channel 423)
- Sacramento River near Cache Slough (Channel 429)
- Sherman Island on Sacramento River (Channel 434)

#### **Hydrodynamic Metrics**

Hydrodynamic metrics, such as daily mean velocity and flow were calculated (Tables 2-5). Additionally, mean daily proportion positive velocity, daily mean velocity, and daily mean flow were used to assess changes in the Delta at these locations. These were calculated over the separate April and May periods (Tables 6-7).

These data are also visualized spatially at both temporal steps to assess regional impacts and more complex hydrodynamics around the Delta Cross Channel and Head of Old River under each scenario. Daily proportion positive velocity is the percentage of the day that river flows have a positive velocity value (flows in downstream direction). Daily mean velocity and mean flow are the average of all values summed over the 24 hour period, which takes into account the effects of tidal stage on velocity magnitudes. These daily values are then averaged for the period of interest. The difference in the values of these hydrodynamic metrics between the Baseline and Project Description model run was calculated to assess how the metric was affected by the Project Description. We also calculated the difference in the values of these hydrodynamic metrics between the Project Description and Project Description with DCC gates open scenarios.

Density plots of DSM2 modeled 15-minute velocity data were developed for the eighteen channel nodes modeled for the two scenarios. Figures 2-23 show nodes showing variation between modeled scenarios in April and May periods for the different hydrology scenarios. These plots show low levels of change in the 15-minute velocity plots and in the lower river reaches tidal hydrodynamics and channel morphology drive channel velocities to a greater extent than the operational differences evaluated in the modeled scenarios. Figures 24-27 show spatially key channel nodes through the Delta during April and May for a few of the hydrodynamic metrics.

Differences in the river inflow between the Project Description and Baselines modeled scenarios are seen in the velocity plots at the upper extent of the tidal influence on the Sacramento near Sherwood Harbor (Figure 2-3) and San Joaquin river near Head of Old River (Figures 16-17). In the May portion of the model runs, there is a larger difference between the Baseline and Project Description modeled velocities due to reduced San Joaquin River contribution to the NDOI and thus greater flows at Freeport in May than April (Figures 2 and 3). At all other channel nodes during May and all nodes for the April portion of the model runs, the influence of these river inflows quickly dissipates as tides begin to dominate on the Sacramento (Figures 4-15). An open DCC gates during these months also impacts velocities upstream of the DCC gates (Channel node 421, Figures 6-7), and modeled results show a greater range of velocities, both negative and positive in this reach, due to increased flows rates downstream on an ebbing tide and upstream on a flooding tide. Modeled channel velocities in the Sacramento River near the DCC and Georgiana Slough differ between the Baseline and Project Description scenarios. Modeled results from the Project Description with an open DCC show a reduction in daily mean velocities in April and May downstream of the DCC (Channel node 422; Figures 8-9). At locations in the

North Delta further south, tidal conditions dominate and the range and magnitude of velocities observed in the modeling are similar into the western Delta (Figures 10-15).

Difference between the Project Description and Baseline model run influence the velocity along the San Joaquin River more during the modeled April period than May period (Figures 16-21) from upstream of Head of Old River to downstream of the Stockton Deepwater Ship Channel. These differences influence the proportion of daily positive flow (Tables 6-7), daily velocities (Tables 2-3), and daily flows (Tables 4-5). In the South Delta along Old and Middle River corridor, these changes are less significant due to the low export levels in the Baseline and Project Description model run. The modeled daily average hydrodynamic changes resulting from the proposed operations for both the April and May periods are small (Tables 4-5, approximately 62cfs for channel 148 in April and 152cfs in May) and do not show substantive differences in daily average velocities (Tables 2-3, Figure 22-23) between Baseline period at channel node 148 (Middle River north of Railroad Cut).

Table 2. Daily Mean Velocities (ft/sec) between Base and Project Description Model Scenarios and Their Difference (Hydrology 2 minus Hydrology 1) at All Channel Nodes during April

									Hyar	olog	y 1) a	at All	<b>Una</b>	nnei	Noae	es au	rıng	April									
Date		Node 6			Node 9			Node 12			Node 49			Node 50			Node 54			Node 94			Node 12	4		Node 14	
	Hydr #1	Hydr #2	Difference	Hydr #1	Hydr #2	Difference	Hydr #1	Hydr #2	Difference	Hydr #1	Hydr #2	Difference	Hydr #1	Hydr #2	Difference	Hydr #1		Difference	Hydr #1	,	Difference	Hydr #1	Hydr #2		Hydr #1	Hydr #2	
1-Apr	1.20	0.26	-0.94 0.87	1.29	0.20	-1.09	1.05	0.19	-0.86 0.88	0.09	0.07	-0.03 0.02	0.10	0.08	-0.02 0.02	0.36	-0.06 -0.06	-0.20 0.18	-0.01 -0.04	-0.03 -0.03	-0.04 0.02	-0.06 -0.07	-0.06 -0.06	0.01 -0.01	-0.02 -0.03	-0.03 -0.03	-0.01 0.01
2-Apr 3-Apr	1.21	0.34	0.87	1.38	0.30	1.08 1.03	1.14	0.26	0.88	0.08	0.06	0.02	0.10	0.07	0.02	0.37	-0.06	0.18	-0.04	-0.03	0.02	-0.07	-0.06	-0.01	-0.03	-0.03	0.01
4-Apr	1.21	0.38	0.82	1.38	0.35	1.02	1.14	0.31	0.83	0.07	0.03	0.02	0.03	0.07	0.02	0.37	-0.06	0.16	-0.03	-0.03	0.02	-0.07	-0.06	-0.01	-0.03	-0.03	0.01
5-Apr	1.20	0.38	0.82	1.38	0.36	1.02	1.15	0.32	0.83	0.06	0.04	0.02	0.08	0.06	0.02	0.37	-0.06	0.16	-0.02	-0.03	0.02	-0.07	-0.06	-0.01	-0.02	-0.03	0.01
6-Apr	1.20	0.38	0.82	1.38	0.36	1.02	1.15	0.32	0.83	0.05	0.02	0.02	0.06	0.04	0.02	0.37	-0.07	0.16	-0.02	-0.03	0.02	-0.07	-0.07	-0.01	-0.03	-0.03	0.01
7-Apr	1.20	0.38	0.82	1.38	0.36	1.02	1.15	0.32	0.83	0.04	0.01	0.02	0.05	0.03	0.02	0.37	-0.07	0.16	-0.02	-0.03	0.02	-0.07	-0.07	-0.01	-0.03	-0.03	0.01
8-Apr	1.20	0.38	0.82	1.38	0.36	1.02	1.15	0.32	0.83	0.02	0.00	0.02	0.03	0.01	0.02	0.37	-0.07	0.16	-0.03	-0.04	0.02	-0.08	-0.07	-0.01	-0.03	-0.04	0.01
9-Apr	1.21	0.39	0.82	1.39	0.38	1.01	1.16	0.33	0.83	0.02	-0.01	0.02	0.03	0.00	0.02	0.37	-0.06	0.17	-0.02	-0.04	0.02	-0.07	-0.06	-0.01	-0.03	-0.04	0.01
10-Apr 11-Apr	1.21	0.40	0.81 0.81	1.41	0.42	0.99	1.17	0.36	0.81 0.81	0.02	0.00	0.02	0.03	0.01	0.02	0.36 0.36	-0.05 -0.04	0.17 0.17	0.01	-0.02 0.00	0.02	-0.06 -0.05	-0.05 -0.04	-0.01 -0.01	-0.02 0.00	-0.02 0.00	0.01
12-Apr	1.22	0.40	0.82	1.42	0.42	1.00	1.19	0.38	0.82	0.09	0.05	0.02	0.00	0.04	0.02	0.36	-0.04	0.17	0.04	0.00	0.02	-0.05	-0.04	-0.01	0.00	0.00	0.01
13-Apr	1.21	0.39	0.82	1.41	0.40	1.01	1.18	0.36	0.82	0.10	0.08	0.02	0.11	0.09	0.02	0.36	-0.04	0.17	0.05	0.00	0.02	-0.05	-0.04	-0.01	0.01	0.00	0.01
14-Apr	1.21	0.39	0.82	1.40	0.39	1.01	1.17	0.35	0.82	0.11	0.09	0.02	0.12	0.10	0.02	0.36	-0.04	0.17	0.04	0.00	0.02	-0.05	-0.04	-0.01	0.01	0.00	0.01
15-Apr	1.20	0.38	0.83	1.38	0.36	1.02	1.17	0.34	0.82	0.11	0.09	0.02	0.13	0.10	0.02	0.36	-0.05	0.16	0.03	0.00	0.02	-0.06	-0.05	-0.01	0.00	0.00	0.01
16-Apr	1.20	0.38	0.82	1.37	0.35	1.02	1.15	0.33	0.83	0.11	0.09	0.02	0.13	0.11	0.02	0.36	-0.05	0.16	0.02	-0.01	0.02	-0.06	-0.05	-0.01	0.00	-0.01	0.01
17-Apr	1.19	0.37	0.81	1.36	0.34	1.02	1.14	0.31	0.83	0.11	0.09	0.02	0.13	0.11	0.02	0.36	-0.06	0.16	0.00	-0.02	0.02	-0.07	-0.06	-0.01	-0.01	-0.02	0.01
18-Apr	1.18	0.37	0.81	1.35	0.34	1.01	1.13	0.31	0.82	0.10	0.08	0.02	0.12	0.10	0.02	0.36	-0.06	0.16	-0.02	-0.03	0.02	-0.07	-0.06	-0.01	-0.02	-0.03	0.01
19-Apr	1.18	0.37	0.81	1.35	0.35	1.00	1.13	0.31	0.82	0.08	0.05	0.02	0.10	0.08	0.02	0.36	-0.07	0.16	-0.03	-0.03	0.02	-0.08	-0.07	-0.01	-0.03	-0.03	0.01
20-Apr 21-Apr	1.18	0.37	0.80	1.35 1.36	0.35	1.00 1.01	1.14	0.31	0.82	0.05	0.03	0.02	0.08	0.05	0.02	0.36	-0.07 -0.07	0.16	-0.03 -0.03	-0.04 -0.04	0.02	-0.08 -0.08	-0.07 -0.07	-0.01 -0.01	-0.03 -0.03	-0.04 -0.04	0.01
22-Apr	1.19	0.38	0.81	1.38	0.36	1.02	1.15	0.32	0.83	0.03	0.00	0.02	0.03	0.01	0.02	0.36	-0.07	0.16	-0.03	-0.04	0.02	-0.08	-0.07	-0.01	-0.03	-0.04	0.01
23-Apr	1.20	0.40	0.81	1.40	0.40	1.00	1.16	0.34	0.82	0.02	-0.01	0.02	0.03	0.00	0.02	0.36	-0.06	0.16	-0.01	-0.03	0.02	-0.07	-0.06	-0.01	-0.03	-0.03	0.01
24-Apr	1.22	0.40	0.81	1.42	0.42	1.00	1.19	0.38	0.81	0.03	0.01	0.02	0.04	0.02	0.02	0.36	-0.05	0.17	0.03	-0.01	0.02	-0.05	-0.05	-0.01	0.00	-0.01	0.01
25-Apr	1.22	0.41	0.82	1.43	0.43	1.01	1.20	0.38	0.82	0.07	0.05	0.02	0.07	0.05	0.02	0.36	-0.04	0.17	0.05	0.00	0.02	-0.05	-0.04	-0.01	0.01	0.00	0.01
26-Apr	1.23	0.40	0.83	1.43	0.42	1.01	1.20	0.38	0.83	0.09	0.07	0.02	0.09	0.07	0.02	0.37	-0.04	0.17	0.05	0.00	0.02	-0.05	-0.04	-0.01	0.01	0.00	0.01
27-Apr	1.23	0.40	0.83	1.42	0.41	1.02	1.19	0.36	0.83	0.10	0.08	0.02	0.11	0.08	0.02	0.37	-0.04	0.18	0.04	0.00	0.02	-0.05	-0.04	-0.01	0.01	0.00	0.01
28-Apr	1.23	0.36	0.87	1.42	0.36	1.06 0.58	1.18	0.32	0.86	0.10	0.08	0.02	0.11	0.09	0.02	0.37	-0.04	0.19	0.03	-0.01	0.02	-0.05 -0.05	-0.04 -0.04	-0.01 -0.01	0.00	-0.01	0.01
29-Apr 30-Apr	0.79	0.38	0.41	0.92	0.34	0.58	0.75 0.25	0.28	0.47	0.09	0.07	0.02	0.10	0.08	0.02	0.26	-0.04 -0.05	0.09	0.01	-0.01 -0.01	0.02	-0.05	-0.04	0.00	-0.01 -0.01	-0.01 -0.01	0.01
30-Api	0.37	0.34	0.03	0.50	0.27	0.03	0.25	0.23	0.02	0.00	0.07	0.01	0.03	0.00	0.01	0.10	-0.03	0.01	0.00	-0.01	0.00	-0.05	-0.03	0.00	-0.01	-0.01	0.00
Date		Node 310	0		Node 38	8		Node 41	2		Node 42	1		Node 42	2		Node 42	3		Node 429	9		Node 43	4			
	Hydr #1	Hydr #2	Difference	Hydr #1	Hydr #2	Difference	Hydr #1	Hydr #2	Difference	Hydr #1	Hydr #2	Difference	Hydr #1	Hydr #2	Difference	Hydr #1	Hydr #2	Difference	Hydr #1	Hydr #2	Difference	Hydr #1	Hydr #2	Difference			
1-Apr	0.05	0.02	-0.03	0.52	0.46	-0.06	0.63	0.56	-0.07	0.51	0.45	-0.05 0.07	0.45	0.40	-0.05	0.36	0.32	-0.05	0.33	0.29	-0.04	0.12	0.10	-0.01			
2-Apr				0.54														0.00									
	0.04	0.01	0.03	0.51	0.44	0.07	0.63	0.53	0.10	0.50			0.44	0.38	0.06	0.36	0.29	-0.06	0.32	0.27	-0.05	0.11	0.09	-0.01			
3-Apr	0.03	0.00	0.03	0.51	0.44	0.07	0.63	0.53	0.10	0.50	0.43	0.07	0.44	0.38	0.06	0.35	0.29	-0.06	0.32	0.27	-0.05	0.10	0.09	-0.01			
3-Apr 4-Apr		0.00	0.03 0.03		0.44 0.44	0.07 0.07	0.63 0.64	0.53 0.54	0.10 0.10	0.50 0.50	0.43 0.43	0.07 0.07			0.06 0.06	0.35 0.35		-0.06 -0.06			-0.05 -0.05	0.10 0.09	0.09	-0.01 -0.01			
3-Apr	0.03 0.02	0.00	0.03	0.51 0.52	0.44	0.07	0.63	0.53	0.10	0.50	0.43	0.07	0.44 0.44	0.38	0.06	0.35	0.29 0.28	-0.06	0.32 0.31	0.27 0.26	-0.05	0.10	0.09	-0.01			
3-Apr 4-Apr 5-Apr	0.03 0.02 0.01	0.00 0.00 -0.01	0.03 0.03 0.03	0.51 0.52 0.52	0.44 0.44 0.44	0.07 0.07 0.07	0.63 0.64 0.64	0.53 0.54 0.54	0.10 0.10 0.10	0.50 0.50 0.50	0.43 0.43 0.43	0.07 0.07 0.07	0.44 0.44 0.44	0.38 0.38 0.38	0.06 0.06 0.06	0.35 0.35 0.35	0.29 0.28 0.28	-0.06 -0.06 -0.06	0.32 0.31 0.31	0.27 0.26 0.26	-0.05 -0.05 -0.05	0.10 0.09 0.09	0.09 0.08 0.07	-0.01 -0.01 -0.01			
3-Apr 4-Apr 5-Apr 6-Apr	0.03 0.02 0.01 0.00	0.00 0.00 -0.01 -0.02	0.03 0.03 0.03 0.03	0.51 0.52 0.52 0.51	0.44 0.44 0.44 0.44	0.07 0.07 0.07 0.07	0.63 0.64 0.64 0.64	0.53 0.54 0.54 0.54	0.10 0.10 0.10 0.10	0.50 0.50 0.50 0.50	0.43 0.43 0.43 0.43	0.07 0.07 0.07 0.07	0.44 0.44 0.44 0.44	0.38 0.38 0.38 0.38	0.06 0.06 0.06 0.06	0.35 0.35 0.35 0.35	0.29 0.28 0.28 0.28	-0.06 -0.06 -0.06 -0.06	0.32 0.31 0.31 0.30	0.27 0.26 0.26 0.25	-0.05 -0.05 -0.05 -0.05	0.10 0.09 0.09 0.08	0.09 0.08 0.07 0.06	-0.01 -0.01 -0.01 -0.01			
3-Apr 4-Apr 5-Apr 6-Apr 7-Apr 8-Apr 9-Apr	0.03 0.02 0.01 0.00 -0.01 -0.02	0.00 0.00 -0.01 -0.02 -0.03 -0.05	0.03 0.03 0.03 0.03 0.03 0.03 0.03	0.51 0.52 0.52 0.51 0.51 0.51 0.51	0.44 0.44 0.44 0.44 0.44 0.44	0.07 0.07 0.07 0.07 0.08 0.08	0.63 0.64 0.64 0.64 0.64 0.64 0.65	0.53 0.54 0.54 0.54 0.54 0.54 0.55	0.10 0.10 0.10 0.10 0.10 0.10 0.10	0.50 0.50 0.50 0.50 0.50 0.50 0.50	0.43 0.43 0.43 0.43 0.43 0.43 0.44	0.07 0.07 0.07 0.07 0.07 0.07	0.44 0.44 0.44 0.44 0.44 0.44	0.38 0.38 0.38 0.38 0.38 0.38	0.06 0.06 0.06 0.06 0.06 0.06	0.35 0.35 0.35 0.35 0.35 0.35 0.35	0.29 0.28 0.28 0.28 0.28 0.28 0.28	-0.06 -0.06 -0.06 -0.06 -0.07 -0.07	0.32 0.31 0.31 0.30 0.30 0.30 0.30	0.27 0.26 0.26 0.25 0.25 0.25 0.25	-0.05 -0.05 -0.05 -0.05 -0.05 -0.05 -0.05	0.10 0.09 0.09 0.08 0.06 0.05 0.04	0.09 0.08 0.07 0.06 0.05 0.04 0.02	-0.01 -0.01 -0.01 -0.01 -0.01 -0.01			
3-Apr 4-Apr 5-Apr 6-Apr 7-Apr 8-Apr 9-Apr	0.03 0.02 0.01 0.00 -0.01 -0.02 -0.02 -0.01	0.00 0.00 -0.01 -0.02 -0.03 -0.05 -0.05	0.03 0.03 0.03 0.03 0.03 0.03 0.03 0.03	0.51 0.52 0.52 0.51 0.51 0.51 0.51 0.54	0.44 0.44 0.44 0.44 0.44 0.44 0.44 0.45	0.07 0.07 0.07 0.07 0.08 0.08 0.08 0.08	0.63 0.64 0.64 0.64 0.64 0.64 0.65 0.65	0.53 0.54 0.54 0.54 0.54 0.54 0.55 0.55	0.10 0.10 0.10 0.10 0.10 0.10 0.10 0.10	0.50 0.50 0.50 0.50 0.50 0.50 0.51 0.52	0.43 0.43 0.43 0.43 0.43 0.43 0.44 0.46	0.07 0.07 0.07 0.07 0.07 0.07 0.07	0.44 0.44 0.44 0.44 0.44 0.44 0.45 0.46	0.38 0.38 0.38 0.38 0.38 0.38 0.38	0.06 0.06 0.06 0.06 0.06 0.06 0.06	0.35 0.35 0.35 0.35 0.35 0.35 0.35 0.35	0.29 0.28 0.28 0.28 0.28 0.28 0.29 0.31	-0.06 -0.06 -0.06 -0.07 -0.07 -0.07 -0.07	0.32 0.31 0.31 0.30 0.30 0.30 0.30 0.30	0.27 0.26 0.26 0.25 0.25 0.25 0.25 0.25	-0.05 -0.05 -0.05 -0.05 -0.05 -0.05 -0.05 -0.05	0.10 0.09 0.09 0.08 0.06 0.05 0.04	0.09 0.08 0.07 0.06 0.05 0.04 0.02	-0.01 -0.01 -0.01 -0.01 -0.01 -0.01 -0.01			
3-Apr 4-Apr 5-Apr 6-Apr 7-Apr 8-Apr 9-Apr 10-Apr	0.03 0.02 0.01 0.00 -0.01 -0.02 -0.02 -0.01 0.03	0.00 0.00 -0.01 -0.02 -0.03 -0.05 -0.05 -0.04 0.00	0.03 0.03 0.03 0.03 0.03 0.03 0.03 0.03	0.51 0.52 0.52 0.51 0.51 0.51 0.51 0.54 0.58	0.44 0.44 0.44 0.44 0.44 0.44 0.44 0.46 0.50	0.07 0.07 0.07 0.07 0.08 0.08 0.08 0.07	0.63 0.64 0.64 0.64 0.64 0.65 0.66 0.67	0.53 0.54 0.54 0.54 0.54 0.54 0.55 0.56 0.57	0.10 0.10 0.10 0.10 0.10 0.10 0.10 0.10 0.10	0.50 0.50 0.50 0.50 0.50 0.50 0.51 0.52 0.54	0.43 0.43 0.43 0.43 0.43 0.43 0.44 0.46	0.07 0.07 0.07 0.07 0.07 0.07 0.07 0.07	0.44 0.44 0.44 0.44 0.44 0.45 0.46 0.48	0.38 0.38 0.38 0.38 0.38 0.38 0.38 0.40	0.06 0.06 0.06 0.06 0.06 0.06 0.06 0.06	0.35 0.35 0.35 0.35 0.35 0.35 0.35 0.37	0.29 0.28 0.28 0.28 0.28 0.28 0.29 0.31	-0.06 -0.06 -0.06 -0.07 -0.07 -0.07 -0.06 -0.06	0.32 0.31 0.31 0.30 0.30 0.30 0.30 0.31	0.27 0.26 0.25 0.25 0.25 0.25 0.25 0.25 0.25	-0.05 -0.05 -0.05 -0.05 -0.05 -0.05 -0.05 -0.05 -0.05	0.10 0.09 0.09 0.08 0.06 0.05 0.04 0.03	0.09 0.08 0.07 0.06 0.05 0.04 0.02 0.02	-0.01 -0.01 -0.01 -0.01 -0.01 -0.01 -0.01 -0.01			
3-Apr 4-Apr 5-Apr 6-Apr 7-Apr 8-Apr 9-Apr 10-Apr 11-Apr 12-Apr	0.03 0.02 0.01 0.00 -0.01 -0.02 -0.02 -0.01 0.03 0.06	0.00 0.00 -0.01 -0.02 -0.03 -0.05 -0.05 -0.04 0.00 0.03	0.03 0.03 0.03 0.03 0.03 0.03 0.03 0.03 0.02 0.02	0.51 0.52 0.52 0.51 0.51 0.51 0.51 0.54 0.58	0.44 0.44 0.44 0.44 0.44 0.44 0.44 0.46 0.50	0.07 0.07 0.07 0.07 0.08 0.08 0.08 0.07 0.07	0.63 0.64 0.64 0.64 0.64 0.64 0.65 0.66 0.67	0.53 0.54 0.54 0.54 0.54 0.54 0.55 0.56 0.57	0.10 0.10 0.10 0.10 0.10 0.10 0.10 0.10 0.10 0.10 0.10	0.50 0.50 0.50 0.50 0.50 0.50 0.50 0.51 0.52 0.54 0.55	0.43 0.43 0.43 0.43 0.43 0.43 0.44 0.46 0.47 0.48	0.07 0.07 0.07 0.07 0.07 0.07 0.07 0.07 0.07 0.07	0.44 0.44 0.44 0.44 0.44 0.45 0.46 0.48	0.38 0.38 0.38 0.38 0.38 0.38 0.38 0.40 0.42	0.06 0.06 0.06 0.06 0.06 0.06 0.06 0.06	0.35 0.35 0.35 0.35 0.35 0.35 0.35 0.35	0.29 0.28 0.28 0.28 0.28 0.28 0.29 0.31 0.34	-0.06 -0.06 -0.06 -0.06 -0.07 -0.07 -0.07 -0.06 -0.06	0.32 0.31 0.31 0.30 0.30 0.30 0.30 0.31 0.34	0.27 0.26 0.25 0.25 0.25 0.25 0.25 0.26 0.29 0.30	-0.05 -0.05 -0.05 -0.05 -0.05 -0.05 -0.05 -0.05 -0.05 -0.05	0.10 0.09 0.09 0.08 0.06 0.05 0.04 0.03 0.06 0.09	0.09 0.08 0.07 0.06 0.05 0.04 0.02 0.02 0.04 0.07	-0.01 -0.01 -0.01 -0.01 -0.01 -0.01 -0.01 -0.01 -0.01			
3-Apr 4-Apr 5-Apr 6-Apr 7-Apr 8-Apr 9-Apr 10-Apr 11-Apr 12-Apr 13-Apr	0.03 0.02 0.01 0.00 -0.01 -0.02 -0.02 -0.01 0.03 0.06 0.07	0.00 0.00 -0.01 -0.02 -0.03 -0.05 -0.05 -0.04 0.00 0.03 0.05	0.03 0.03 0.03 0.03 0.03 0.03 0.03 0.02 0.02 0.02 0.02	0.51 0.52 0.52 0.51 0.51 0.51 0.51 0.54 0.58 0.58	0.44 0.44 0.44 0.44 0.44 0.44 0.46 0.50 0.51 0.50	0.07 0.07 0.07 0.07 0.08 0.08 0.08 0.07 0.07 0.07	0.63 0.64 0.64 0.64 0.64 0.65 0.65 0.66 0.67 0.67	0.53 0.54 0.54 0.54 0.54 0.54 0.55 0.56 0.57 0.57	0.10 0.10 0.10 0.10 0.10 0.10 0.10 0.10 0.10 0.10 0.10 0.10	0.50 0.50 0.50 0.50 0.50 0.50 0.51 0.52 0.54 0.55	0.43 0.43 0.43 0.43 0.43 0.43 0.44 0.46 0.47 0.48 0.47	0.07 0.07 0.07 0.07 0.07 0.07 0.07 0.07 0.07 0.07 0.07	0.44 0.44 0.44 0.44 0.44 0.45 0.46 0.48 0.48	0.38 0.38 0.38 0.38 0.38 0.38 0.38 0.40	0.06 0.06 0.06 0.06 0.06 0.06 0.06 0.06	0.35 0.35 0.35 0.35 0.35 0.35 0.35 0.37	0.29 0.28 0.28 0.28 0.28 0.28 0.29 0.31	-0.06 -0.06 -0.06 -0.07 -0.07 -0.07 -0.06 -0.06 -0.06	0.32 0.31 0.31 0.30 0.30 0.30 0.30 0.31 0.34 0.35	0.27 0.26 0.25 0.25 0.25 0.25 0.25 0.26 0.29 0.30 0.31	-0.05 -0.05 -0.05 -0.05 -0.05 -0.05 -0.05 -0.05 -0.05 -0.05 -0.05	0.10 0.09 0.09 0.08 0.06 0.05 0.04 0.03 0.06 0.09 0.11	0.09 0.08 0.07 0.06 0.05 0.04 0.02 0.02 0.04 0.07 0.09	-0.01 -0.01 -0.01 -0.01 -0.01 -0.01 -0.01 -0.01 -0.01 -0.01			
3-Apr 4-Apr 5-Apr 6-Apr 7-Apr 8-Apr 9-Apr 10-Apr 11-Apr 12-Apr 13-Apr 14-Apr	0.03 0.02 0.01 0.00 -0.01 -0.02 -0.02 -0.01 0.03 0.06	0.00 0.00 -0.01 -0.02 -0.03 -0.05 -0.05 -0.04 0.00 0.03	0.03 0.03 0.03 0.03 0.03 0.03 0.03 0.03 0.02 0.02	0.51 0.52 0.52 0.51 0.51 0.51 0.51 0.54 0.58	0.44 0.44 0.44 0.44 0.44 0.44 0.44 0.46 0.50	0.07 0.07 0.07 0.07 0.08 0.08 0.08 0.07 0.07	0.63 0.64 0.64 0.64 0.64 0.64 0.65 0.66 0.67	0.53 0.54 0.54 0.54 0.54 0.54 0.55 0.56 0.57	0.10 0.10 0.10 0.10 0.10 0.10 0.10 0.10 0.10 0.10 0.10	0.50 0.50 0.50 0.50 0.50 0.50 0.50 0.51 0.52 0.54 0.55	0.43 0.43 0.43 0.43 0.43 0.43 0.44 0.46 0.47 0.48	0.07 0.07 0.07 0.07 0.07 0.07 0.07 0.07 0.07 0.07	0.44 0.44 0.44 0.44 0.44 0.45 0.46 0.48	0.38 0.38 0.38 0.38 0.38 0.38 0.38 0.40 0.42 0.42	0.06 0.06 0.06 0.06 0.06 0.06 0.06 0.06	0.35 0.35 0.35 0.35 0.35 0.35 0.35 0.37 0.40 0.41	0.29 0.28 0.28 0.28 0.28 0.29 0.31 0.34 0.35 0.35	-0.06 -0.06 -0.06 -0.06 -0.07 -0.07 -0.07 -0.06 -0.06	0.32 0.31 0.31 0.30 0.30 0.30 0.30 0.31 0.34	0.27 0.26 0.25 0.25 0.25 0.25 0.25 0.26 0.29 0.30	-0.05 -0.05 -0.05 -0.05 -0.05 -0.05 -0.05 -0.05 -0.05 -0.05	0.10 0.09 0.09 0.08 0.06 0.05 0.04 0.03 0.06 0.09	0.09 0.08 0.07 0.06 0.05 0.04 0.02 0.02 0.04 0.07	-0.01 -0.01 -0.01 -0.01 -0.01 -0.01 -0.01 -0.01 -0.01			
3-Apr 4-Apr 5-Apr 6-Apr 7-Apr 8-Apr 9-Apr 10-Apr 11-Apr 12-Apr 13-Apr 14-Apr 15-Apr	0.03 0.02 0.01 0.00 -0.01 -0.02 -0.02 -0.01 0.03 0.06 0.07	0.00 0.00 -0.01 -0.02 -0.03 -0.05 -0.05 -0.04 0.00 0.03 0.05 0.05	0.03 0.03 0.03 0.03 0.03 0.03 0.03 0.02 0.02 0.02 0.02 0.03 0.03	0.51 0.52 0.52 0.51 0.51 0.51 0.51 0.54 0.58 0.58 0.58 0.57	0.44 0.44 0.44 0.44 0.44 0.44 0.46 0.50 0.51 0.50	0.07 0.07 0.07 0.07 0.08 0.08 0.08 0.07 0.07 0.07 0.07	0.63 0.64 0.64 0.64 0.64 0.65 0.66 0.67 0.67 0.67	0.53 0.54 0.54 0.54 0.54 0.55 0.55 0.56 0.57 0.57 0.57	0.10 0.10 0.10 0.10 0.10 0.10 0.10 0.10 0.10 0.10 0.10 0.10	0.50 0.50 0.50 0.50 0.50 0.50 0.51 0.52 0.54 0.55 0.54	0.43 0.43 0.43 0.43 0.43 0.43 0.44 0.46 0.47 0.48 0.47	0.07 0.07 0.07 0.07 0.07 0.07 0.07 0.07 0.07 0.07 0.07 0.07	0.44 0.44 0.44 0.44 0.44 0.45 0.46 0.48 0.48 0.48	0.38 0.38 0.38 0.38 0.38 0.38 0.38 0.40 0.42 0.42 0.42 0.42	0.06 0.06 0.06 0.06 0.06 0.06 0.06 0.06	0.35 0.35 0.35 0.35 0.35 0.35 0.35 0.37 0.40 0.41 0.41	0.29 0.28 0.28 0.28 0.28 0.28 0.29 0.31 0.34 0.35 0.35 0.34	-0.06 -0.06 -0.06 -0.07 -0.07 -0.07 -0.06 -0.06 -0.06 -0.06	0.32 0.31 0.30 0.30 0.30 0.30 0.30 0.31 0.34 0.35 0.36	0.27 0.26 0.26 0.25 0.25 0.25 0.25 0.25 0.26 0.29 0.30 0.31	-0.05 -0.05 -0.05 -0.05 -0.05 -0.05 -0.05 -0.05 -0.05 -0.05 -0.05	0.10 0.09 0.09 0.08 0.06 0.05 0.04 0.03 0.06 0.09 0.11 0.12	0.09 0.08 0.07 0.06 0.05 0.04 0.02 0.02 0.04 0.07 0.09 0.11	-0.01 -0.01 -0.01 -0.01 -0.01 -0.01 -0.01 -0.01 -0.01 -0.01 -0.01			
3-Apr 4-Apr 5-Apr 6-Apr 7-Apr 8-Apr 9-Apr 10-Apr 11-Apr 12-Apr 13-Apr 14-Apr 15-Apr 16-Apr	0.03 0.02 0.01 0.00 -0.01 -0.02 -0.02 -0.03 0.06 0.07 0.07	0.00 0.00 -0.01 -0.02 -0.03 -0.05 -0.05 -0.04 0.00 0.03 0.05 0.05 0.05	0.03 0.03 0.03 0.03 0.03 0.03 0.03 0.02 0.02 0.02 0.02 0.03 0.03	0.51 0.52 0.52 0.51 0.51 0.51 0.51 0.54 0.58 0.58 0.58 0.57 0.56	0.44 0.44 0.44 0.44 0.44 0.44 0.46 0.50 0.51 0.50 0.50 0.49	0.07 0.07 0.07 0.08 0.08 0.08 0.09 0.07 0.07 0.07 0.07	0.63 0.64 0.64 0.64 0.64 0.65 0.66 0.67 0.67 0.66 0.65	0.53 0.54 0.54 0.54 0.54 0.54 0.55 0.56 0.57 0.57 0.57 0.56 0.55	0.10 0.10 0.10 0.10 0.10 0.10 0.10 0.10 0.10 0.10 0.10 0.10 0.10	0.50 0.50 0.50 0.50 0.50 0.50 0.50 0.51 0.52 0.54 0.55 0.54 0.53	0.43 0.43 0.43 0.43 0.43 0.43 0.44 0.46 0.47 0.48 0.47 0.47	0.07 0.07 0.07 0.07 0.07 0.07 0.07 0.07 0.07 0.07 0.07 0.07 0.07	0.44 0.44 0.44 0.44 0.44 0.45 0.46 0.48 0.48 0.48 0.48 0.48	0.38 0.38 0.38 0.38 0.38 0.38 0.38 0.40 0.42 0.42 0.42	0.06 0.06 0.06 0.06 0.06 0.06 0.06 0.06	0.35 0.35 0.35 0.35 0.35 0.35 0.35 0.37 0.40 0.41 0.41	0.29 0.28 0.28 0.28 0.28 0.29 0.31 0.34 0.35 0.35	-0.06 -0.06 -0.06 -0.07 -0.07 -0.07 -0.06 -0.06 -0.06 -0.06 -0.06 -0.06	0.32 0.31 0.30 0.30 0.30 0.30 0.30 0.31 0.34 0.35 0.36 0.36	0.27 0.26 0.26 0.25 0.25 0.25 0.25 0.26 0.29 0.30 0.31 0.31	-0.05 -0.05 -0.05 -0.05 -0.05 -0.05 -0.05 -0.05 -0.05 -0.05 -0.05 -0.05	0.10 0.09 0.09 0.08 0.06 0.05 0.04 0.03 0.06 0.09 0.11 0.12	0.09 0.08 0.07 0.06 0.05 0.04 0.02 0.02 0.04 0.07 0.09 0.11	-0.01 -0.01 -0.01 -0.01 -0.01 -0.01 -0.01 -0.01 -0.01 -0.01 -0.01 -0.01			
3-Apr 4-Apr 5-Apr 6-Apr 7-Apr 8-Apr 9-Apr 10-Apr 11-Apr 12-Apr 13-Apr 14-Apr 15-Apr 16-Apr 17-Apr 18-Apr	0.03 0.02 0.01 0.00 -0.01 -0.02 -0.02 -0.03 0.06 0.07 0.07 0.07 0.07 0.06 0.05	0.00 0.00 -0.01 -0.02 -0.03 -0.05 -0.04 0.00 0.03 0.05 0.05 0.05 0.05	0.03 0.03 0.03 0.03 0.03 0.03 0.02 0.02	0.51 0.52 0.52 0.51 0.51 0.51 0.54 0.58 0.58 0.58 0.58 0.57 0.56 0.57 0.56 0.57 0.57 0.57 0.57 0.58	0.44 0.44 0.44 0.44 0.44 0.44 0.45 0.50 0.51 0.50 0.50 0.49 0.48 0.47 0.46	0.07 0.07 0.07 0.07 0.08 0.08 0.08 0.07 0.07	0.63 0.64 0.64 0.64 0.64 0.65 0.66 0.67 0.67 0.67 0.66 0.65 0.64 0.64	0.53 0.54 0.54 0.54 0.54 0.55 0.56 0.57 0.57 0.57 0.57 0.56 0.57 0.57 0.56 0.57 0.54	0.10 0.10 0.10 0.10 0.10 0.10 0.10 0.10 0.10 0.10 0.10 0.10 0.10 0.10 0.10	0.50 0.50 0.50 0.50 0.50 0.50 0.51 0.52 0.54 0.55 0.54 0.55 0.54 0.55 0.54 0.55	0.43 0.43 0.43 0.43 0.43 0.43 0.44 0.46 0.47 0.48 0.47 0.47 0.47 0.47 0.49 0.47	0.07 0.07 0.07 0.07 0.07 0.07 0.07 0.07	0.44 0.44 0.44 0.44 0.44 0.45 0.46 0.48 0.48 0.48 0.48 0.48 0.49 0.45 0.40 0.45	0.38 0.38 0.38 0.38 0.38 0.38 0.40 0.42 0.42 0.42 0.41 0.41 0.40 0.39 0.38	0.06 0.06 0.06 0.06 0.06 0.06 0.06 0.06	0.35 0.35 0.35 0.35 0.35 0.35 0.35 0.37 0.40 0.41 0.41 0.40 0.39 0.38 0.37	0.29 0.28 0.28 0.28 0.28 0.28 0.29 0.31 0.34 0.35 0.35 0.34 0.35 0.35 0.34 0.35	-0.06 -0.06 -0.06 -0.07 -0.07 -0.07 -0.06 -0.06 -0.06 -0.06 -0.06 -0.06 -0.06 -0.06 -0.06	0.32 0.31 0.30 0.30 0.30 0.30 0.30 0.31 0.34 0.35 0.36 0.36 0.35 0.35 0.35	0.27 0.26 0.26 0.25 0.25 0.25 0.26 0.29 0.30 0.31 0.31 0.30 0.30 0.30	-0.05 -0.05 -0.05 -0.05 -0.05 -0.05 -0.05 -0.05 -0.05 -0.05 -0.05 -0.05 -0.05	0.10 0.09 0.09 0.08 0.06 0.05 0.04 0.03 0.06 0.09 0.11 0.12 0.13 0.14	0.09 0.08 0.07 0.06 0.05 0.04 0.02 0.04 0.07 0.09 0.11 0.12 0.12	-0.01 -0.01 -0.01 -0.01 -0.01 -0.01 -0.01 -0.01 -0.01 -0.01 -0.01 -0.01 -0.01 -0.01 -0.01 -0.01 -0.01			
3-Apr 4-Apr 5-Apr 6-Apr 7-Apr 8-Apr 9-Apr 10-Apr 11-Apr 12-Apr 13-Apr 14-Apr 15-Apr 16-Apr 17-Apr 18-Apr	0.03 0.02 0.01 0.00 -0.01 -0.02 -0.02 -0.01 0.03 0.06 0.07 0.07 0.07 0.07 0.06 0.05 0.05	0.00 0.00 -0.01 -0.02 -0.03 -0.05 -0.05 -0.04 0.00 0.03 0.05 0.05 0.05 0.05 0.05	0.03 0.03 0.03 0.03 0.03 0.03 0.02 0.02	0.51 0.52 0.52 0.51 0.51 0.51 0.51 0.54 0.58 0.58 0.57 0.56 0.55 0.55 0.55	0.44 0.44 0.44 0.44 0.44 0.44 0.46 0.50 0.50 0.50 0.49 0.49 0.46 0.46	0.07 0.07 0.07 0.08 0.08 0.08 0.07 0.07	0.63 0.64 0.64 0.64 0.64 0.65 0.66 0.67 0.67 0.66 0.65 0.64 0.64	0.53 0.54 0.54 0.54 0.54 0.55 0.56 0.57 0.57 0.57 0.56 0.55 0.56 0.57	0.10 0.10 0.10 0.10 0.10 0.10 0.10 0.10	0.50 0.50 0.50 0.50 0.50 0.50 0.51 0.52 0.54 0.54 0.54 0.53 0.55 0.50 0.50	0.43 0.43 0.43 0.43 0.43 0.43 0.44 0.46 0.47 0.48 0.47 0.47 0.46 0.47 0.47 0.47 0.46 0.47	0.07 0.07 0.07 0.07 0.07 0.07 0.07 0.07	0.44 0.44 0.44 0.44 0.44 0.45 0.46 0.48 0.48 0.48 0.48 0.48 0.49 0.45 0.40 0.44 0.44	0.38 0.38 0.38 0.38 0.38 0.38 0.40 0.42 0.42 0.42 0.41 0.41 0.40 0.39 0.38	0.06 0.06 0.06 0.06 0.06 0.06 0.06 0.06	0.35 0.35 0.35 0.35 0.35 0.35 0.37 0.40 0.41 0.40 0.39 0.38 0.37 0.39	0.29 0.28 0.28 0.28 0.28 0.29 0.31 0.34 0.35 0.35 0.34 0.33 0.32 0.30 0.29	-0.06 -0.06 -0.06 -0.07 -0.07 -0.07 -0.06 -0.06 -0.06 -0.06 -0.06 -0.06 -0.06 -0.06 -0.06	0.32 0.31 0.30 0.30 0.30 0.30 0.30 0.31 0.34 0.35 0.36 0.36 0.35 0.35 0.35 0.35	0.27 0.26 0.26 0.25 0.25 0.25 0.26 0.29 0.30 0.31 0.31 0.30 0.30 0.30 0.30	-0.05 -0.05 -0.05 -0.05 -0.05 -0.05 -0.05 -0.05 -0.05 -0.05 -0.05 -0.05 -0.05 -0.05 -0.05 -0.05 -0.05 -0.05 -0.05	0.10 0.09 0.09 0.08 0.06 0.05 0.04 0.03 0.06 0.09 0.11 0.12 0.13 0.14 0.13	0.09 0.08 0.07 0.06 0.05 0.04 0.02 0.04 0.07 0.09 0.11 0.12 0.12 0.12	-0.01 -0.01 -0.01 -0.01 -0.01 -0.01 -0.01 -0.01 -0.01 -0.01 -0.01 -0.01 -0.01 -0.01 -0.01 -0.01 -0.01 -0.01 -0.01			
3-Apr 4-Apr 5-Apr 5-Apr 7-Apr 8-Apr 9-Apr 10-Apr 11-Apr 12-Apr 13-Apr 15-Apr 16-Apr 17-Apr 18-Apr 19-Apr 20-Apr	0.03 0.02 0.01 0.00 -0.01 -0.02 -0.02 -0.01 0.03 0.06 0.07 0.07 0.07 0.07 0.05 0.05 0.05 0.05	0.00 0.00 -0.01 -0.02 -0.03 -0.05 -0.04 0.00 0.05 0.05 0.05 0.05 0.05 0.05 0.05 0.05 0.05 0.00 0	0.03 0.03 0.03 0.03 0.03 0.03 0.02 0.02	0.51 0.52 0.52 0.51 0.51 0.51 0.54 0.58 0.58 0.57 0.56 0.55 0.55 0.55 0.55	0.44 0.44 0.44 0.44 0.44 0.46 0.50 0.51 0.50 0.50 0.49 0.48 0.47 0.46 0.48	0.07 0.07 0.07 0.07 0.08 0.08 0.08 0.07 0.07	0.63 0.64 0.64 0.64 0.64 0.65 0.66 0.67 0.67 0.66 0.65 0.64 0.64 0.64	0.53 0.54 0.54 0.54 0.54 0.55 0.56 0.57 0.57 0.56 0.57 0.56 0.55 0.54 0.54 0.54 0.55	0.10 0.10 0.10 0.10 0.10 0.10 0.10 0.10	0.50 0.50 0.50 0.50 0.50 0.50 0.51 0.52 0.54 0.54 0.54 0.53 0.52 0.51 0.50 0.50 0.50	0.43 0.43 0.43 0.43 0.43 0.43 0.44 0.46 0.47 0.47 0.46 0.47 0.46 0.47 0.47 0.46 0.45 0.43 0.43	0.07 0.07 0.07 0.07 0.07 0.07 0.07 0.07	0.44 0.44 0.44 0.44 0.45 0.46 0.48 0.48 0.48 0.48 0.47 0.46 0.45 0.48	0.38 0.38 0.38 0.38 0.38 0.38 0.40 0.42 0.42 0.41 0.41 0.40 0.38 0.38	0.06 0.06 0.06 0.06 0.06 0.06 0.06 0.06	0.35 0.35 0.35 0.35 0.35 0.35 0.37 0.40 0.41 0.40 0.39 0.38 0.37 0.40	0.29 0.28 0.28 0.28 0.28 0.29 0.31 0.34 0.35 0.34 0.33 0.32 0.30 0.29	-0.06 -0.06 -0.06 -0.06 -0.07 -0.07 -0.07 -0.06 -0.06 -0.06 -0.06 -0.06 -0.06 -0.06 -0.06 -0.06 -0.06 -0.06 -0.06 -0.06 -0.06	0.32 0.31 0.31 0.30 0.30 0.30 0.31 0.34 0.35 0.36 0.35 0.35 0.35 0.35	0.27 0.26 0.26 0.25 0.25 0.25 0.26 0.29 0.30 0.31 0.31 0.30 0.30 0.30 0.29 0.28	-0.05 -0.05 -0.05 -0.05 -0.05 -0.05 -0.05 -0.05 -0.05 -0.05 -0.05 -0.05 -0.05 -0.05 -0.05 -0.05 -0.05 -0.05 -0.05 -0.05	0.10 0.09 0.09 0.08 0.06 0.05 0.04 0.03 0.06 0.09 0.11 0.12 0.13 0.14 0.13 0.14	0.09 0.08 0.07 0.06 0.05 0.04 0.02 0.04 0.07 0.09 0.11 0.12 0.12 0.12 0.12 0.10	-0.01 -0.01			
3-Apr 4-Apr 5-Apr 6-Apr 7-Apr 8-Apr 9-Apr 10-Apr 11-Apr 12-Apr 13-Apr 14-Apr 15-Apr 16-Apr 17-Apr 19-Apr 20-Apr	0.03 0.02 0.01 -0.02 -0.02 -0.03 0.06 0.07 0.07 0.07 0.07 0.06 0.05	0.00 0.00 -0.01 -0.02 -0.05 -0.05 -0.04 0.00 0.03 0.05 0.05 0.05 0.04 0.04 0.03 0.03 0.04 0.03	0.03 0.03 0.03 0.03 0.03 0.03 0.02 0.02 0.02 0.03 0.03 0.03 0.03 0.03 0.03 0.03	0.51 0.52 0.52 0.51 0.51 0.51 0.51 0.58 0.58 0.58 0.58 0.55 0.56 0.55 0.54 0.53 0.53 0.53	0.44 0.44 0.44 0.44 0.44 0.44 0.45 0.50 0.51 0.50 0.50 0.50 0.49 0.48 0.47 0.46 0.46 0.45	0.07 0.07 0.07 0.07 0.08 0.08 0.08 0.07 0.07	0.63 0.64 0.64 0.64 0.64 0.65 0.67 0.67 0.67 0.65 0.64 0.64 0.64 0.64	0.53 0.54 0.54 0.54 0.54 0.55 0.56 0.57 0.57 0.57 0.57 0.55 0.54 0.54 0.54 0.54	0.10 0.10 0.10 0.10 0.10 0.10 0.10 0.10	0.50 0.50 0.50 0.50 0.50 0.50 0.50 0.51 0.52 0.54 0.53 0.52 0.51 0.50	0.43 0.43 0.43 0.43 0.43 0.43 0.44 0.46 0.47 0.48 0.47 0.46 0.45 0.44 0.43 0.43	0.07 0.07 0.07 0.07 0.07 0.07 0.07 0.07	0.44 0.44 0.44 0.44 0.44 0.45 0.46 0.48 0.48 0.48 0.48 0.49 0.45 0.40	0.38 0.38 0.38 0.38 0.38 0.38 0.42 0.42 0.42 0.41 0.40 0.39 0.38 0.38	0.06 0.06 0.06 0.06 0.06 0.06 0.06 0.06	0.35 0.35 0.35 0.35 0.35 0.35 0.37 0.40 0.41 0.41 0.40 0.39 0.38 0.37 0.35	0.29 0.28 0.28 0.28 0.28 0.29 0.31 0.34 0.35 0.35 0.34 0.35 0.30 0.29 0.20	-0.06 -0.06 -0.06 -0.07 -0.07 -0.07 -0.06 -0.06 -0.06 -0.06 -0.06 -0.06 -0.06 -0.06 -0.06 -0.06 -0.06 -0.06	0.32 0.31 0.30 0.30 0.30 0.30 0.30 0.31 0.34 0.35 0.36 0.35 0.35 0.35 0.35 0.35 0.35 0.35	0.27 0.26 0.26 0.25 0.25 0.25 0.25 0.29 0.30 0.31 0.31 0.30 0.30 0.30 0.29	-0.05 -0.05	0.10 0.09 0.09 0.08 0.06 0.05 0.04 0.03 0.06 0.09 0.11 0.13 0.13 0.14 0.13 0.14 0.09 0.09	0.09 0.08 0.07 0.06 0.05 0.04 0.02 0.04 0.07 0.09 0.11 0.12 0.12 0.12 0.10 0.07 0.09	-0.01 -0.01			
3-Apr 4-Apr 5-Apr 6-Apr 7-Apr 8-Apr 9-Apr 10-Apr 11-Apr 12-Apr 13-Apr 14-Apr 15-Apr 16-Apr 17-Apr 18-Apr 19-Apr 20-Apr 21-Apr	0.03 0.02 0.01 0.00 -0.02 -0.02 -0.03 0.06 0.07 0.07 0.07 0.07 0.06 0.05 0.03 0.06 0.05 0.03	0.00 0.00 0.00 0.00 1-0.01 -0.02 -0.03 -0.05 -0.04 0.00 0.05 0.05 0.05 0.05 0.04 0.00 0.03 0.00 0.00 0.03	0.03 0.03 0.03 0.03 0.03 0.03 0.02 0.02	0.51 0.52 0.52 0.51 0.51 0.51 0.54 0.58 0.58 0.58 0.57 0.56 0.55 0.54 0.53 0.53 0.53 0.53	0.44 0.44 0.44 0.44 0.44 0.44 0.50 0.50 0.50 0.50 0.50 0.48 0.47 0.46 0.46 0.45 0.45	0.07 0.07 0.07 0.07 0.08 0.08 0.08 0.07 0.07	0.63 0.64 0.64 0.64 0.65 0.65 0.67 0.67 0.67 0.66 0.65 0.64 0.64 0.64 0.64	0.53 0.54 0.54 0.54 0.54 0.55 0.56 0.57 0.57 0.57 0.56 0.55 0.54 0.54 0.54 0.54	0.10 0.10 0.10 0.10 0.10 0.10 0.10 0.10	0.50 0.50 0.50 0.50 0.50 0.50 0.51 0.52 0.54 0.53 0.54 0.54 0.55 0.54 0.55 0.50	0.43 0.43 0.43 0.43 0.43 0.44 0.46 0.47 0.48 0.47 0.47 0.46 0.47 0.45 0.43 0.43 0.43 0.43	0.07 0.07 0.07 0.07 0.07 0.07 0.07 0.07	0.44 0.44 0.44 0.44 0.45 0.48 0.48 0.48 0.48 0.48 0.49 0.45 0.40 0.44 0.44 0.44	0.38 0.38 0.38 0.38 0.38 0.38 0.42 0.42 0.42 0.41 0.41 0.41 0.40 0.39 0.38 0.38	0.06 0.06 0.06 0.06 0.06 0.06 0.06 0.06	0.35 0.35 0.35 0.35 0.35 0.35 0.37 0.40 0.41 0.40 0.39 0.38 0.37 0.40 0.41 0.40 0.39 0.39 0.35	0.29 0.28 0.28 0.28 0.28 0.29 0.31 0.34 0.35 0.35 0.34 0.35 0.30 0.29 0.20	-0.06 -0.06 -0.06 -0.07 -0.07 -0.07 -0.06 -0.06 -0.06 -0.06 -0.06 -0.06 -0.06 -0.06 -0.06 -0.06 -0.06 -0.06 -0.06 -0.06 -0.06 -0.06 -0.06 -0.06 -0.06	0.32 0.31 0.30 0.30 0.30 0.30 0.30 0.31 0.34 0.35 0.36 0.36 0.35 0.35 0.35 0.35 0.35 0.35 0.30	0.27 0.26 0.26 0.25 0.25 0.25 0.25 0.26 0.29 0.30 0.31 0.31 0.30 0.30 0.30 0.29 0.28 0.29	-0.05 -0.05	0.10 0.09 0.09 0.08 0.06 0.05 0.04 0.03 0.06 0.09 0.11 0.12 0.13 0.14 0.13 0.11 0.09 0.06	0.09 0.08 0.07 0.04 0.02 0.02 0.04 0.07 0.09 0.11 0.11 0.12 0.12 0.12 0.10 0.07	-0.01 -0.01			
3-Apr 4-Apr 5-Apr 6-Apr 7-Apr 8-Apr 9-Apr 10-Apr 11-Apr 12-Apr 13-Apr 14-Apr 15-Apr 16-Apr 17-Apr 18-Apr 19-Apr 20-Apr 21-Apr 22-Apr	0.03 0.02 0.01 -0.02 -0.02 -0.03 0.06 0.07 0.07 0.07 0.07 0.06 0.05	0.00 0.00 -0.01 -0.02 -0.03 -0.05 -0.04 0.00 0.05 0.05 0.05 0.05 0.04 0.00 -0.04 0.00	0.03 0.03 0.03 0.03 0.03 0.03 0.02 0.02 0.02 0.03 0.03 0.03 0.03 0.03 0.03 0.03	0.51 0.52 0.52 0.51 0.51 0.51 0.51 0.58 0.58 0.58 0.58 0.55 0.56 0.55 0.54 0.53 0.53 0.53	0.44 0.44 0.44 0.44 0.44 0.44 0.45 0.50 0.51 0.50 0.50 0.50 0.49 0.48 0.47 0.46 0.46 0.45	0.07 0.07 0.07 0.08 0.08 0.08 0.07 0.07	0.63 0.64 0.64 0.64 0.64 0.65 0.67 0.67 0.67 0.65 0.64 0.64 0.64 0.64	0.53 0.54 0.54 0.54 0.54 0.55 0.56 0.57 0.57 0.57 0.56 0.55 0.54 0.54 0.54 0.54 0.54 0.54	0.10 0.10 0.10 0.10 0.10 0.10 0.10 0.10	0.50 0.50 0.50 0.50 0.50 0.50 0.51 0.52 0.54 0.55 0.54 0.53 0.52 0.51 0.50 0.50 0.50 0.51	0.43 0.43 0.43 0.43 0.43 0.43 0.44 0.46 0.47 0.48 0.47 0.46 0.45 0.44 0.43 0.43	0.07 0.07 0.07 0.07 0.07 0.07 0.07 0.07	0.44 0.44 0.44 0.44 0.44 0.45 0.46 0.48 0.48 0.48 0.47 0.46 0.45 0.46 0.47 0.46 0.45 0.46 0.47 0.46 0.47 0.46 0.47 0.46 0.47 0.46 0.47 0.46 0.47 0.47 0.46 0.47 0.48 0.49	0.38 0.38 0.38 0.38 0.38 0.38 0.42 0.42 0.42 0.41 0.40 0.39 0.38 0.38	0.06 0.06 0.06 0.06 0.06 0.06 0.06 0.06	0.35 0.35 0.35 0.35 0.35 0.35 0.37 0.40 0.41 0.41 0.40 0.39 0.38 0.37 0.35	0.29 0.28 0.28 0.28 0.28 0.29 0.31 0.34 0.35 0.35 0.34 0.35 0.30 0.29 0.20	-0.06 -0.06 -0.06 -0.07 -0.07 -0.07 -0.06 -0.06 -0.06 -0.06 -0.06 -0.06 -0.06 -0.06 -0.06 -0.06 -0.06 -0.06 -0.06 -0.06 -0.06 -0.06 -0.06 -0.06	0.32 0.31 0.31 0.30 0.30 0.30 0.30 0.31 0.34 0.35 0.36 0.35 0.35 0.35 0.35 0.35 0.35 0.35 0.35 0.35 0.30	0.27 0.26 0.26 0.25 0.25 0.25 0.25 0.26 0.29 0.30 0.31 0.30 0.30 0.30 0.29 0.28 0.26 0.25 0.25 0.25	-0.05 -0.05	0.10 0.09 0.09 0.08 0.06 0.05 0.04 0.03 0.06 0.09 0.11 0.13 0.13 0.14 0.13 0.14 0.09 0.09	0.09 0.08 0.07 0.06 0.05 0.04 0.02 0.04 0.07 0.09 0.11 0.11 0.12 0.12 0.10 0.07 0.09 0.01 0.07 0.09	-0.01 -0.01			
3-Apr 4-Apr 5-Apr 6-Apr 6-Apr 9-Apr 9-Apr 1-Apr 2-Apr 3-Apr 4-Apr 5-Apr 6-Apr 8-Apr 9-Apr 10-Apr 11-Apr 12-Apr 12-Apr 13-Apr 14-Apr 14-Apr	0.03 0.02 0.01 0.00 -0.01 -0.02 -0.02 -0.01 0.03 0.06 0.07 0.07 0.07 0.07 0.05 0.03 0.00 -0.02	0.00 0.00 0.00 0.00 1-0.01 -0.02 -0.03 -0.05 -0.04 0.00 0.05 0.05 0.05 0.05 0.04 0.00 0.03 0.00 0.00 0.03	0.03 0.03 0.03 0.03 0.03 0.03 0.02 0.02 0.02 0.03 0.03 0.03 0.03 0.03 0.03 0.03 0.03	0.51 0.52 0.52 0.51 0.51 0.51 0.51 0.54 0.58 0.58 0.58 0.57 0.56 0.55 0.54 0.53 0.53 0.53 0.53 0.53	0.44 0.44 0.44 0.44 0.44 0.44 0.46 0.50 0.51 0.50 0.50 0.48 0.47 0.46 0.46 0.46 0.50 0.50 0.50 0.50 0.50 0.50 0.49	0.07 0.07 0.07 0.07 0.08 0.08 0.08 0.07 0.07	0.63 0.64 0.64 0.64 0.65 0.65 0.67 0.67 0.67 0.66 0.65 0.64 0.64 0.64 0.64 0.64 0.64	0.53 0.54 0.54 0.54 0.54 0.55 0.56 0.57 0.57 0.57 0.56 0.55 0.54 0.54 0.54 0.54	0.10 0.10 0.10 0.10 0.10 0.10 0.10 0.10	0.50 0.50 0.50 0.50 0.50 0.50 0.51 0.52 0.54 0.53 0.54 0.54 0.55 0.54 0.55 0.50	0.43 0.43 0.43 0.43 0.43 0.44 0.46 0.47 0.48 0.47 0.46 0.45 0.44 0.43 0.43 0.43 0.43	0.07 0.07 0.07 0.07 0.07 0.07 0.07 0.07	0.44 0.44 0.44 0.44 0.45 0.48 0.48 0.48 0.48 0.48 0.49 0.45 0.40 0.44 0.44 0.44	0.38 0.38 0.38 0.38 0.38 0.38 0.38 0.40 0.42 0.42 0.41 0.41 0.40 0.39 0.38 0.38 0.38 0.38 0.38 0.38	0.06 0.06 0.06 0.06 0.06 0.06 0.06 0.06	0.35 0.35 0.35 0.35 0.35 0.35 0.35 0.37 0.40 0.41 0.41 0.40 0.39 0.38 0.37 0.39 0.38 0.37 0.40 0.40 0.40 0.40 0.39	0.29 0.28 0.28 0.28 0.28 0.29 0.31 0.34 0.35 0.35 0.35 0.36 0.32 0.30 0.29 0.28 0.27 0.28 0.27 0.28 0.29	-0.06 -0.06 -0.06 -0.07 -0.07 -0.07 -0.06 -0.06 -0.06 -0.06 -0.06 -0.06 -0.06 -0.06 -0.06 -0.06 -0.06 -0.06 -0.06 -0.06 -0.06 -0.06 -0.06 -0.06 -0.06	0.32 0.31 0.30 0.30 0.30 0.30 0.30 0.31 0.34 0.35 0.36 0.36 0.35 0.35 0.35 0.35 0.35 0.35 0.30	0.27 0.26 0.26 0.25 0.25 0.25 0.25 0.26 0.29 0.30 0.31 0.31 0.30 0.30 0.30 0.29 0.28 0.29	-0.05 -0.05	0.10 0.09 0.09 0.08 0.06 0.05 0.04 0.03 0.06 0.09 0.11 0.12 0.13 0.13 0.14 0.13 0.11 0.09 0.00	0.09 0.08 0.07 0.04 0.02 0.02 0.04 0.07 0.09 0.11 0.11 0.12 0.12 0.12 0.10 0.07	-0.01 -0.01			
3-Apr 4-Apr 5-Apr 6-Apr 7-Apr 8-Apr 9-Apr 10-Apr 11-Apr 12-Apr 13-Apr 14-Apr 15-Apr 16-Apr 17-Apr 18-Apr	0.03 0.02 0.01 0.00 -0.01 -0.02 -0.02 -0.01 0.03 0.06 0.07 0.07 0.07 0.07 0.05 0.05 0.03 0.06 0.05 0.03 0.00 -0.02 -0.02 -0.02 -0.02 -0.02 -0.02 -0.03 0.06 -0.07 0.07 0.07 0.07 0.07 0.09	0.00 0.00 0.00 0.00 1-0.01 0.02 1-0.03 0.05 1-0.04 0.00 0.03 0.05 0.05 0.04 0.04 0.04 0.03 0.00 1-0.03 1-0.04 0.03 1-0.04 0.03 1-0.04 0.03 1-0.04 0.03 1-0.04 0.03 1-0.04 0.03 1-0.04 0.03 1-0.05 1-0.05 1-0.05 1-0.05 1-0.05 1-0.05	0.03 0.03 0.03 0.03 0.03 0.03 0.02 0.02 0.02 0.03 0.03 0.03 0.03 0.03 0.03 0.03	0.51 0.52 0.52 0.51 0.51 0.51 0.54 0.58 0.58 0.57 0.56 0.55 0.54 0.53 0.53 0.53 0.53 0.53 0.53	0.44 0.44 0.44 0.44 0.44 0.44 0.46 0.50 0.51 0.50 0.49 0.48 0.47 0.46 0.46 0.46 0.46 0.46	0.07 0.07 0.07 0.07 0.08 0.08 0.08 0.07 0.07	0.63 0.64 0.64 0.64 0.65 0.66 0.67 0.67 0.66 0.67 0.66 0.64 0.64 0.64 0.64 0.64 0.64 0.64 0.65	0.53 0.54 0.54 0.54 0.54 0.55 0.57 0.57 0.57 0.57 0.56 0.55 0.54 0.54 0.54 0.54 0.54 0.55 0.55	0.10 0.10 0.10 0.10 0.10 0.10 0.10 0.10	0.50 0.50 0.50 0.50 0.50 0.50 0.51 0.52 0.54 0.54 0.53 0.52 0.51 0.50 0.50 0.50 0.50 0.50 0.51 0.52 0.54 0.55 0.54 0.55 0.55 0.56 0.50	0.43 0.43 0.43 0.43 0.43 0.44 0.46 0.47 0.48 0.47 0.46 0.45 0.44 0.43 0.43 0.43 0.44 0.43	0.07 0.07 0.07 0.07 0.07 0.07 0.07 0.07	0.44 0.44 0.44 0.44 0.44 0.45 0.48 0.48 0.48 0.48 0.47 0.46 0.45 0.45 0.44 0.44 0.44 0.44	0.38 0.38 0.38 0.38 0.38 0.38 0.40 0.42 0.42 0.41 0.41 0.40 0.39 0.38 0.38 0.38	0.06 0.06 0.06 0.06 0.06 0.06 0.06 0.06	0.35 0.35 0.35 0.35 0.35 0.35 0.37 0.40 0.41 0.40 0.39 0.37 0.38 0.37 0.38 0.37 0.39 0.39	0.29 0.28 0.28 0.28 0.28 0.29 0.31 0.34 0.35 0.34 0.35 0.30 0.29 0.29 0.20 0.30 0.29 0.30 0.29	-0.06 -0.06 -0.06 -0.07 -0.07 -0.06	0.32 0.31 0.30 0.30 0.30 0.30 0.30 0.31 0.34 0.35 0.36 0.35 0.35 0.35 0.35 0.35 0.35 0.35 0.35 0.35 0.30	0.27 0.26 0.26 0.25 0.25 0.25 0.26 0.29 0.30 0.31 0.31 0.30 0.30 0.29 0.28 0.29 0.28 0.29	-0.05 -0.05	0.10 0.09 0.09 0.08 0.06 0.05 0.04 0.03 0.06 0.09 0.11 0.12 0.13 0.14 0.13 0.14 0.13 0.14 0.09 0.06	0.09 0.08 0.07 0.06 0.05 0.04 0.02 0.04 0.07 0.09 0.11 0.12 0.12 0.12 0.10 0.07 0.05	-0.01 -0.01			
3-Apr 4-Apr 5-Apr 5-Apr 7-Apr 8-Apr 0-Apr 0-Apr 1-Apr 2-Apr 4-Apr 4-Apr 8-Apr 9-Apr 1-1-Apr 1-	0.03 0.02 0.01 0.00 -0.01 -0.02 -0.02 -0.01 0.03 0.06 0.07 0.07 0.07 0.07 0.05 0.03 0.00 0.03 0.00 0.03 0.00 0.03 0.00 0.	0.00 0.00 0.00 0.00 0.01 -0.01 -0.02 -0.03 -0.05 -0.05 -0.04 0.00 0.05 0.05 0.05 0.04 0.04 0.04	0.03 0.03 0.03 0.03 0.03 0.03 0.02 0.02	0.51 0.52 0.52 0.51 0.51 0.51 0.51 0.54 0.58 0.58 0.57 0.56 0.55 0.54 0.53 0.53 0.53 0.53 0.53 0.53 0.53 0.53	0.44 0.44 0.44 0.44 0.44 0.46 0.50 0.50 0.50 0.50 0.49 0.49 0.46 0.46 0.45 0.47 0.46 0.46 0.46 0.49 0.49 0.44	0.07 0.07 0.07 0.08 0.08 0.07 0.07 0.07	0.63 0.64 0.64 0.64 0.65 0.66 0.67 0.67 0.65 0.64 0.64 0.64 0.64 0.64 0.64 0.64 0.64 0.65	0.53 0.54 0.54 0.54 0.54 0.55 0.56 0.57 0.57 0.56 0.55 0.54 0.54 0.54 0.54 0.54 0.54 0.55 0.55	0.10 0.10 0.10 0.10 0.10 0.10 0.10 0.10	0.50 0.50 0.50 0.50 0.50 0.50 0.51 0.52 0.54 0.54 0.53 0.52 0.54 0.55 0.50	0.43 0.43 0.43 0.43 0.43 0.44 0.46 0.47 0.47 0.47 0.46 0.47 0.46 0.47 0.43 0.43 0.43 0.43 0.43 0.43 0.44 0.43 0.44 0.45 0.47 0.47 0.46 0.47 0.47 0.47 0.46 0.47 0.47 0.49	0.07 0.07 0.07 0.07 0.07 0.07 0.07 0.07	0.44 0.44 0.44 0.44 0.45 0.46 0.48 0.48 0.48 0.47 0.45 0.45 0.45 0.44 0.44 0.44 0.44 0.44 0.44	0.38 0.38 0.38 0.38 0.38 0.38 0.40 0.42 0.42 0.41 0.41 0.40 0.43 0.38 0.38 0.38 0.38 0.38 0.38 0.40 0.42 0.42 0.41 0.41 0.40	0.06 0.06 0.06 0.06 0.06 0.06 0.06 0.06	0.35 0.35 0.35 0.35 0.35 0.35 0.35 0.37 0.40 0.41 0.41 0.49 0.38 0.37 0.35 0.37 0.40 0.41 0.41 0.43 0.39 0.38 0.39	0.29 0.28 0.28 0.28 0.28 0.29 0.31 0.34 0.35 0.34 0.33 0.32 0.29 0.28 0.29 0.28 0.29 0.38 0.30 0.29 0.38 0.30 0.30 0.30 0.30 0.30 0.30 0.30	-0.06 -0.06 -0.06 -0.07 -0.07 -0.07 -0.06	0.32 0.31 0.30 0.30 0.30 0.30 0.31 0.34 0.35 0.36 0.35 0.35 0.35 0.31 0.32 0.30	0.27 0.26 0.26 0.25 0.25 0.25 0.26 0.30 0.31 0.31 0.31 0.30 0.30 0.30 0.29 0.28 0.26 0.25 0.25 0.27	-0.05 -0.05	0.10 0.09 0.09 0.08 0.06 0.05 0.04 0.03 0.06 0.09 0.11 0.12 0.13 0.14 0.13 0.14 0.13 0.10 0.09	0.09 0.08 0.07 0.06 0.05 0.04 0.02 0.02 0.04 0.07 0.11 0.11 0.12 0.12 0.12 0.10 0.05 0.09 0.01 0.09 0.01 0.09 0.01 0.09 0.01 0.09	-0.01 -0.01			
3-Apr 4-Apr 6-Apr 7-Apr 8-Apr 9-Apr 10-Apr 11-Apr 12-Apr 14-Apr 15-Apr 16-Apr 16-Apr 17-Apr	0.03 0.02 0.01 0.00 -0.01 -0.02 -0.02 -0.01 0.03 0.06 0.07 0.07 0.07 0.06 0.05 0.03 0.06 0.03 0.00 0.03 0.00 0.	0.00 0.00 0.00 0.00 0.00 0.00 0.00 0.0	0.03 0.03 0.03 0.03 0.03 0.03 0.03 0.02 0.02	0.51 0.52 0.52 0.51 0.51 0.51 0.51 0.54 0.58 0.58 0.57 0.56 0.55 0.55 0.53 0.53 0.53 0.53 0.53 0.53 0.53 0.53 0.53 0.53 0.53 0.53 0.55 0.55 0.55 0.55 0.56 0.57 0.57 0.57 0.57 0.58 0.59	0.44 0.44 0.44 0.44 0.44 0.44 0.46 0.50 0.50 0.50 0.49 0.48 0.47 0.46 0.45 0.49 0.45 0.45 0.45 0.45	0.07 0.07 0.07 0.08 0.08 0.08 0.07 0.07	0.63 0.64 0.64 0.64 0.65 0.66 0.67 0.67 0.67 0.65 0.64 0.64 0.64 0.64 0.64 0.64 0.65 0.66 0.67	0.53 0.54 0.54 0.54 0.54 0.55 0.56 0.57 0.57 0.57 0.56 0.55 0.54 0.54 0.54 0.54 0.54 0.55 0.56 0.57	0.10 0.10 0.10 0.10 0.10 0.10 0.10 0.10	0.50 0.50 0.50 0.50 0.50 0.50 0.50 0.51 0.52 0.54 0.54 0.53 0.52 0.54 0.55 0.50 0.50 0.50 0.51 0.52 0.54 0.55 0.54 0.55 0.50	0.43 0.43 0.43 0.43 0.43 0.44 0.46 0.47 0.48 0.47 0.46 0.47 0.46 0.47 0.46 0.43 0.43 0.43 0.43 0.43 0.44 0.45 0.46 0.47 0.47 0.46 0.47 0.47 0.49	0.07 0.07 0.07 0.07 0.07 0.07 0.07 0.07	0.44 0.44 0.44 0.44 0.45 0.46 0.48 0.48 0.48 0.49 0.45 0.45 0.45 0.47 0.46 0.45 0.47 0.46 0.45 0.49	0.38 0.38 0.38 0.38 0.38 0.38 0.40 0.42 0.42 0.41 0.40 0.39 0.38 0.38 0.39 0.38	0.06 0.06 0.06 0.06 0.06 0.06 0.06 0.06	0.35 0.35 0.35 0.35 0.35 0.35 0.37 0.40 0.41 0.41 0.40 0.39 0.38 0.37 0.34 0.34 0.34 0.34 0.34 0.35	0.29 0.28 0.28 0.28 0.28 0.29 0.31 0.34 0.35 0.35 0.34 0.32 0.30 0.29 0.28 0.27 0.28 0.29 0.36 0.37	-0.06 -0.06 -0.06 -0.07 -0.07 -0.07 -0.06	0.32 0.31 0.30 0.30 0.30 0.30 0.30 0.31 0.34 0.35 0.36 0.35 0.35 0.35 0.35 0.31 0.32 0.31 0.30	0.27 0.26 0.26 0.25 0.25 0.25 0.26 0.29 0.30 0.31 0.31 0.30 0.30 0.28 0.26 0.29 0.26 0.27 0.30 0.31	-0.05 -0.05	0.10 0.09 0.09 0.08 0.06 0.05 0.04 0.03 0.06 0.09 0.11 0.12 0.13 0.14 0.13 0.14 0.13 0.09 0.00 0.09 0.00	0.09 0.08 0.07 0.06 0.05 0.04 0.09 0.11 0.12 0.12 0.10 0.07 0.09 0.00 0.00 0.00 0.00 0.00 0.0	-0.01 -0.01			
3-Apr 4-Apr 5-Apr 5-Apr 6-Apr 7-Apr 8-Apr 10-Apr 11-Apr 12-Apr 13-Apr 14-Apr 15-Apr 16-Apr 17-Apr 18-Apr 19-Apr 20-Apr 21-Apr 22-Apr 22-Apr 22-Apr 22-Apr	0.03 0.02 0.01 0.00 -0.02 -0.02 -0.02 -0.03 0.06 0.07 0.07 0.07 0.07 0.05 0.03 0.00 -0.02 -0.02 -0.00 -0.02 -0.00	0.00 0.00 0.00 0.00 0.00 0.01 -0.01 -0.02 -0.05 -0.05 -0.05 -0.05 0.05 0.05 0.05	0.03 0.03 0.03 0.03 0.03 0.03 0.02 0.02 0.02 0.03 0.03 0.03 0.03 0.03 0.03 0.03 0.03 0.03 0.03 0.03	0.51 0.52 0.52 0.51 0.51 0.51 0.51 0.54 0.58 0.58 0.58 0.57 0.56 0.55 0.55 0.53 0.53 0.53 0.52 0.52 0.52 0.52 0.55	0.44 0.44 0.44 0.44 0.44 0.44 0.46 0.50 0.51 0.50 0.49 0.48 0.47 0.46 0.45 0.49 0.49 0.49 0.49 0.49 0.49 0.49 0.49 0.49 0.49 0.49 0.49 0.49 0.49 0.49 0.50 0.50 0.50 0.50 0.50 0.50 0.50 0.50 0.49 0.45	0.07 0.07 0.07 0.08 0.08 0.07 0.07 0.07	0.63 0.64 0.64 0.64 0.65 0.66 0.67 0.67 0.67 0.69 0.64 0.64 0.64 0.64 0.64 0.65 0.66 0.65 0.67 0.67 0.67 0.67 0.67 0.67 0.69	0.53 0.54 0.54 0.54 0.55 0.56 0.57 0.57 0.57 0.56 0.55 0.54 0.54 0.54 0.54 0.54 0.54 0.55 0.56 0.57	0.10 0.10 0.10 0.10 0.10 0.10 0.10 0.10	0.50 0.50 0.50 0.50 0.50 0.50 0.51 0.52 0.54 0.55 0.54 0.53 0.52 0.51 0.50 0.50 0.50 0.51 0.52 0.54 0.53 0.50	0.43 0.43 0.43 0.43 0.43 0.44 0.46 0.47 0.48 0.47 0.45 0.44 0.43 0.43 0.43 0.43 0.43 0.43 0.44 0.49 0.49	0.07 0.07 0.07 0.07 0.07 0.07 0.07 0.07	0.44 0.44 0.44 0.44 0.45 0.46 0.48 0.48 0.48 0.48 0.49 0.45 0.46 0.45 0.46 0.45 0.45 0.46 0.45 0.46 0.48 0.48 0.48 0.48 0.48 0.48 0.48 0.48 0.49	0.38 0.38 0.38 0.38 0.38 0.38 0.40 0.42 0.42 0.42 0.41 0.41 0.40 0.39 0.38 0.38 0.38 0.40 0.42 0.42 0.42 0.42 0.42 0.42 0.42 0.42 0.43 0.43 0.38 0.38 0.38 0.38 0.38 0.38 0.38 0.38 0.38 0.38 0.38 0.38 0.49 0.40 0.40 0.40 0.40 0.38	0.06 0.06 0.06 0.06 0.06 0.06 0.06 0.06	0.35 0.35 0.35 0.35 0.35 0.35 0.35 0.37 0.40 0.41 0.41 0.40 0.39 0.38 0.37 0.35 0.39 0.34 0.34 0.34 0.34 0.34 0.34 0.34 0.34 0.34 0.34 0.34 0.34 0.34 0.34 0.34 0.35	0.29 0.28 0.28 0.28 0.28 0.29 0.31 0.34 0.35 0.35 0.35 0.36 0.30 0.29 0.28 0.29 0.33 0.30 0.29 0.38 0.37 0.36 0.36 0.33 0.36 0.36 0.36	-0.06 -0.06 -0.06 -0.07 -0.07 -0.07 -0.06	0.32 0.31 0.30 0.30 0.30 0.30 0.30 0.31 0.34 0.35 0.36 0.35 0.35 0.35 0.35 0.31 0.30	0.27 0.26 0.25 0.25 0.25 0.25 0.26 0.29 0.30 0.31 0.30 0.30 0.30 0.29 0.28 0.26 0.25 0.27 0.30 0.31 0.30	-0.05 -0.05	0.10 0.09 0.08 0.06 0.05 0.04 0.03 0.06 0.09 0.11 0.13 0.13 0.14 0.13 0.10 0.06 0.09 0.09 0.11 0.12 0.13 0.14 0.13 0.14 0.13 0.14 0.15 0.05	0.09 0.08 0.07 0.06 0.05 0.04 0.02 0.09 0.11 0.11 0.11 0.12 0.12 0.10 0.07 0.05 0.03 0.05	-0.01 -0.01			

Table 3. Daily Mean Velocities (ft/sec) between Base and Project Description Model Scenarios and Their Difference (Hydrology 2 minus Hydrology 1) at All Channel Nodes during May

								Н	lydrol	logy	1) a	ιAΠ'	Cha	nnei	Noa	es a	urın	g wa	ay								
		Node 6			Node 9			Node 1	2		Node 4	)		Node 50	-100		Node 54	-100		Node 94	-100		Node 12	4		Node 14	18
Date	Hydr #1	Hydr #2	Difference	Hydr #1	Hydr #2	Difference	Hydr #1	Hydr #2	Difference	Hydr #1	Hydr #2	Difference	Hydr #1	Hydr #2	Differenc	Hydr #1	Hydr #2	Differenc e	Hydr #1	Hydr #2	Differenc e	Hydr #1	Hydr #2	Difference	Hydr #1	Hydr #2	Difference
1-May	0.35	0.21	0.14	0.26	0.15	0.11	0.21	0.13	0.08	0.06	0.05	0.01	0.08	0.07	0.01	0.16	-0.06	0.04	-0.05	-0.03	0.01	-0.06	-0.06	0.00	-0.03	-0.03	0.00
2-May	0.33	0.12	0.21	0.24	0.05	0.18	0.19	0.05	0.14	0.06	0.04	0.01	0.07	0.06	0.01	0.16	-0.06	0.07	-0.08	-0.04	0.01	-0.07	-0.06	0.00	-0.04	-0.04	0.00
3-May 4-May	0.33	0.12	0.21 0.21	0.24	0.05	0.19 0.19	0.18	0.04	0.14 0.14	0.05	0.04	0.01 0.01	0.07	0.06	0.01	0.16 0.16	-0.07 -0.07	0.07	-0.09 -0.09	-0.05 -0.05	0.01	-0.07 -0.07	-0.07 -0.07	0.00	-0.04 -0.05	-0.05 -0.05	0.00
5-May	0.33	0.12	0.21	0.24	0.05	0.19	0.18	0.04	0.14	0.03	0.04	0.01	0.07	0.05	0.01	0.16	-0.07	0.07	-0.09	-0.05	0.01	-0.07	-0.07	0.00	-0.05	-0.05	0.00
6-May	0.33	0.12	0.21	0.24	0.05	0.19	0.19	0.05	0.14	0.02	0.01	0.01	0.04	0.03	0.01	0.16	-0.07	0.07	-0.10	-0.06	0.01	-0.08	-0.07	0.00	-0.05	-0.06	0.00
7-May	0.34	0.13	0.21	0.24	0.06	0.18	0.19	0.05	0.14	0.01	0.00	0.01	0.03	0.02	0.01	0.17	-0.07	0.07	-0.10	-0.06	0.01	-0.08	-0.07	0.00	-0.06	-0.06	0.00
8-May	0.35	0.15	0.20	0.27	0.09	0.18	0.20	0.07	0.13	0.00	-0.01	0.01	0.01	0.00	0.01	0.16	-0.07	0.07	-0.09	-0.06	0.01	-0.07	-0.07	0.00	-0.06	-0.06	0.00
9-May	0.36	0.15	0.21	0.30	0.12	0.19	0.23	0.09	0.14	0.00	-0.01 0.00	0.01	0.01	0.00	0.01	0.16	-0.06	0.07	-0.06	-0.05	0.01	-0.06	-0.06	0.00	-0.04	-0.05	0.00
10-May 11-May	0.37	0.15	0.22	0.31	0.12	0.19 0.19	0.24	0.11	0.14	0.01	0.00	0.01	0.02	0.01	0.01	0.16	-0.05 -0.05	0.07	-0.04 -0.03	-0.03 -0.03	0.01	-0.06 -0.06	-0.05 -0.05	0.00	-0.03 -0.02	-0.03 -0.03	0.00
12-May	0.36	0.14	0.22	0.30	0.11	0.19	0.24	0.10	0.14	0.06	0.05	0.01	0.07	0.06	0.01	0.16	-0.05	0.08	-0.03	-0.03	0.01	-0.06	-0.05	0.00	-0.02	-0.03	0.00
13-May	0.36	0.14	0.22	0.29	0.10	0.19	0.23	0.09	0.14	0.07	0.06	0.01	0.08	0.07	0.01	0.16	-0.05	0.08	-0.04	-0.03	0.01	-0.05	-0.05	0.00	-0.02	-0.03	0.00
14-May	0.35	0.14	0.22	0.28	0.09	0.19	0.22	0.08	0.14	0.08	0.07	0.01	0.09	0.08	0.01	0.16	-0.05	0.08	-0.04	-0.03	0.01	-0.06	-0.05	0.00	-0.03	-0.03	0.00
15-May	0.33	0.12	0.21	0.26	0.07	0.18	0.22	0.08	0.14	0.09	0.07	0.01	0.10	0.09	0.01	0.16	-0.05	0.07	-0.04	-0.03	0.01	-0.06	-0.05	0.00	-0.03	-0.03	0.00
16-May 17-May	0.32	0.11	0.21	0.23	0.05	0.18	0.21	0.07	0.14	0.09	0.08	0.01	0.11	0.10	0.01	0.16	-0.06 -0.07	0.07	-0.05 -0.06	-0.03 -0.04	0.01	-0.06 -0.07	-0.06 -0.07	0.00	-0.03 -0.03	-0.03 -0.04	0.00
18-May	0.32	0.11	0.21	0.23	0.04	0.13	0.13	0.03	0.14	0.07	0.07	0.01	0.10	0.09	0.01	0.16	-0.07	0.07	-0.09	-0.05	0.01	-0.08	-0.07	0.00	-0.05	-0.05	0.00
19-May	0.32	0.12	0.20	0.23	0.05	0.18	0.18	0.04	0.14	0.05	0.04	0.01	0.08	0.07	0.01	0.16	-0.08	0.07	-0.10	-0.06	0.01	-0.08	-0.08	0.00	-0.05	-0.06	0.00
20-May	0.32	0.12	0.21	0.23	0.05	0.19	0.19	0.05	0.14	0.02	0.01	0.01	0.04	0.03	0.01	0.17	-0.08	0.06	-0.10	-0.06	0.01	-0.08	-0.08	0.00	-0.06	-0.06	0.00
21-May	0.33	0.13	0.20	0.24	0.06	0.18	0.19	0.06	0.13	0.00	-0.01	0.01	0.02	0.01	0.01	0.17	-0.08	0.07	-0.09	-0.06	0.01	-0.08	-0.08	0.00	-0.06	-0.06	0.00
22-May	0.35	0.15	0.20 0.21	0.28	0.10	0.18	0.21	0.07	0.13	0.00	-0.01	0.01	0.01	0.00	0.01	0.16	-0.07	0.06	-0.08 -0.06	-0.06 -0.05	0.01	-0.07 -0.06	-0.07 -0.06	0.00	-0.06 -0.04	-0.06 -0.05	0.00
23-May 24-May	0.37	0.15	0.21	0.30	0.12	0.19 0.19	0.23	0.10	0.14	0.00	-0.01 0.01	0.01	0.01	0.00	0.01	0.16	-0.06 -0.05	0.07	-0.05	-0.03	0.01	-0.05	-0.05	0.00	-0.04	-0.03	0.00
25-May	0.37	0.15	0.22	0.31	0.12	0.19	0.24	0.10	0.14	0.04	0.03	0.01	0.04	0.03	0.01	0.16	-0.05	0.08	-0.04	-0.03	0.01	-0.05	-0.05	0.00	-0.03	-0.03	0.00
26-May	0.37	0.15	0.23	0.30	0.11	0.19	0.23	0.09	0.14	0.05	0.04	0.01	0.06	0.05	0.01	0.16	-0.05	0.08	-0.05	-0.03	0.01	-0.05	-0.05	0.00	-0.03	-0.03	0.00
27-May	0.36	0.14	0.23	0.29	0.09	0.19	0.22	0.08	0.14	0.06	0.05	0.01	0.06	0.05	0.01	0.16	-0.05	0.08	-0.06	-0.03	0.01	-0.05	-0.05	0.00	-0.03	-0.03	0.00
28-May	0.36	0.13	0.22	0.28	0.08	0.19	0.21	0.07	0.14	0.06	0.05	0.01	0.07	0.06	0.01	0.16	-0.05	0.07	-0.05	-0.03	0.01	-0.05	-0.05	0.00	-0.03	-0.03	0.00
29-May 30-May	0.35	0.13	0.22	0.27	0.07	0.19 0.19	0.21	0.06	0.14	0.06	0.05	0.01	0.07	0.06	0.01	0.16	-0.05 -0.06	0.07	-0.06 -0.06	-0.04 -0.04	0.01	-0.06 -0.06	-0.05 -0.06	0.00	-0.03 -0.03	-0.04 -0.04	0.00
31-May	0.33	0.12	0.12	0.20	0.07	0.19	0.21	0.00	0.14	0.06	0.05	0.01	0.07	0.00	0.01	0.14	-0.06	0.07	-0.06	-0.04	0.01	-0.06	-0.06	0.00	-0.03	-0.04	0.00
Date		Node 31	0		Node 38	8		Node 41	12		Node 42	1		Node 422			Node 423	Differenc		Node 429	Differenc		Node 43	4			
Date	Hydr #1																										
	•	Hydr #2	Difference	Hydr #1	Hydr #2	Difference	Hydr #1	Hydr #2	Difference	Hydr #1	Hydr #2	Difference	Hydr #1	Hydr #2	Differenc e	Hydr #1	Hydr #2	e	Hydr #1	Hydr #2	e	Hydr #1	Hydr #2	Difference			
1-May	0.00	0.00	0.00	0.71	0.51	0.21	0.88	0.61	0.26	0.69	0.50	0.20	0.61	0.44	e 0.17	0.52	0.35	e -0.17	0.45	0.32	e -0.13	0.12	0.09	-0.03			
2-May	0.00	0.00	0.00	0.71	0.51 0.50	0.21 0.20	0.88	0.61	0.26 0.26	0.69	0.50 0.49	0.20 0.19	0.61 0.61	0.44 0.44	e 0.17 0.17	0.52 0.51	0.35	e -0.17 -0.17	0.45 0.44	0.32 0.31	e -0.13 -0.13	0.12 0.12	0.09	-0.03 -0.03			
2-May 3-May	0.00 -0.01 -0.01	0.00 -0.01 -0.01	0.00 0.00 0.00	0.71 0.70 0.70	0.51 0.50 0.50	0.21 0.20 0.20	0.88 0.87 0.87	0.61 0.61 0.62	0.26 0.26 0.26	0.69 0.69 0.68	0.50 0.49 0.49	0.20 0.19 0.19	0.61 0.61 0.60	0.44 0.44 0.44	e 0.17 0.17 0.17	0.52 0.51 0.50	0.35 0.34 0.34	e -0.17 -0.17 -0.17	0.45 0.44 0.44	0.32 0.31 0.31	e -0.13 -0.13 -0.13	0.12 0.12 0.12	0.09 0.09 0.09	-0.03 -0.03 -0.03			
2-May 3-May 4-May	0.00 -0.01 -0.01 -0.01	0.00 -0.01 -0.01 -0.01	0.00 0.00 0.00 0.00	0.71 0.70 0.70 0.70	0.51 0.50 0.50 0.50	0.21 0.20 0.20 0.20	0.88 0.87 0.87 0.88	0.61 0.61 0.62 0.62	0.26 0.26 0.26 0.26	0.69 0.69 0.68 0.68	0.50 0.49 0.49 0.49	0.20 0.19 0.19 0.19	0.61 0.61 0.60 0.60	0.44 0.44 0.44 0.44	e 0.17 0.17 0.17 0.17	0.52 0.51 0.50 0.50	0.35 0.34 0.34 0.33	e -0.17 -0.17 -0.17 -0.17	0.45 0.44 0.44 0.44	0.32 0.31 0.31 0.31	e -0.13 -0.13 -0.13	0.12 0.12 0.12 0.12	0.09 0.09 0.09 0.09	-0.03 -0.03 -0.03			
2-May 3-May	0.00 -0.01 -0.01	0.00 -0.01 -0.01	0.00 0.00 0.00	0.71 0.70 0.70	0.51 0.50 0.50	0.21 0.20 0.20	0.88 0.87 0.87	0.61 0.61 0.62	0.26 0.26 0.26	0.69 0.69 0.68	0.50 0.49 0.49	0.20 0.19 0.19	0.61 0.61 0.60	0.44 0.44 0.44	e 0.17 0.17 0.17	0.52 0.51 0.50	0.35 0.34 0.34	e -0.17 -0.17 -0.17	0.45 0.44 0.44	0.32 0.31 0.31	e -0.13 -0.13 -0.13	0.12 0.12 0.12	0.09 0.09 0.09	-0.03 -0.03 -0.03			
2-May 3-May 4-May 5-May 6-May 7-May	0.00 -0.01 -0.01 -0.01 -0.02 -0.04 -0.05	0.00 -0.01 -0.01 -0.01 -0.02 -0.04 -0.05	0.00 0.00 0.00 0.00 0.00 0.00	0.71 0.70 0.70 0.70 0.70 0.70 0.70	0.51 0.50 0.50 0.50 0.50 0.50 0.50	0.21 0.20 0.20 0.20 0.20 0.20 0.20	0.88 0.87 0.87 0.88 0.88 0.88	0.61 0.62 0.62 0.62 0.62 0.62 0.62	0.26 0.26 0.26 0.26 0.26 0.26 0.26	0.69 0.69 0.68 0.68 0.68 0.68	0.50 0.49 0.49 0.49 0.49 0.49 0.50	0.20 0.19 0.19 0.19 0.19 0.19 0.19	0.61 0.61 0.60 0.60 0.60	0.44 0.44 0.44 0.44 0.43 0.43	e 0.17 0.17 0.17 0.17 0.17 0.17	0.52 0.51 0.50 0.50 0.50 0.50 0.50	0.35 0.34 0.34 0.33 0.33 0.33 0.33	e -0.17 -0.17 -0.17 -0.17 -0.17 -0.17	0.45 0.44 0.44 0.44 0.43 0.43 0.42	0.32 0.31 0.31 0.31 0.30 0.29 0.29	e -0.13 -0.13 -0.13 -0.13 -0.13 -0.13	0.12 0.12 0.12 0.12 0.12 0.11 0.09 0.08	0.09 0.09 0.09 0.09 0.09 0.09 0.07	-0.03 -0.03 -0.03 -0.03 -0.03 -0.03 -0.03			
2-May 3-May 4-May 5-May 6-May 7-May 8-May	0.00 -0.01 -0.01 -0.01 -0.02 -0.04 -0.05 -0.06	0.00 -0.01 -0.01 -0.01 -0.02 -0.04 -0.05 -0.06	0.00 0.00 0.00 0.00 0.00 0.00 0.00 0.0	0.71 0.70 0.70 0.70 0.70 0.70 0.70 0.70	0.51 0.50 0.50 0.50 0.50 0.50 0.50 0.50	0.21 0.20 0.20 0.20 0.20 0.20 0.20 0.20	0.88 0.87 0.87 0.88 0.88 0.88 0.88	0.61 0.62 0.62 0.62 0.62 0.62 0.62 0.62	0.26 0.26 0.26 0.26 0.26 0.26 0.26 0.26	0.69 0.69 0.68 0.68 0.68 0.68 0.69	0.50 0.49 0.49 0.49 0.49 0.49 0.50 0.50	0.20 0.19 0.19 0.19 0.19 0.19 0.19	0.61 0.60 0.60 0.60 0.60 0.60 0.61	0.44 0.44 0.44 0.43 0.43 0.43 0.44	e 0.17 0.17 0.17 0.17 0.17 0.17 0.17	0.52 0.51 0.50 0.50 0.50 0.50 0.50 0.50	0.35 0.34 0.34 0.33 0.33 0.33 0.33	e -0.17 -0.17 -0.17 -0.17 -0.17 -0.17 -0.17	0.45 0.44 0.44 0.44 0.43 0.43 0.42	0.32 0.31 0.31 0.31 0.30 0.29 0.29 0.29	e -0.13 -0.13 -0.13 -0.13 -0.13 -0.13 -0.13	0.12 0.12 0.12 0.12 0.12 0.11 0.09 0.08 0.06	0.09 0.09 0.09 0.09 0.09 0.07 0.07 0.05	-0.03 -0.03 -0.03 -0.03 -0.03 -0.03 -0.03			
2-May 3-May 4-May 5-May 6-May 7-May 8-May 9-May	0.00 -0.01 -0.01 -0.02 -0.04 -0.05 -0.06	0.00 -0.01 -0.01 -0.02 -0.04 -0.05 -0.06	0.00 0.00 0.00 0.00 0.00 0.00 0.00 0.0	0.71 0.70 0.70 0.70 0.70 0.70 0.70 0.70	0.51 0.50 0.50 0.50 0.50 0.50 0.50 0.50 0.50 0.50	0.21 0.20 0.20 0.20 0.20 0.20 0.20 0.20	0.88 0.87 0.87 0.88 0.88 0.88 0.88 0.89	0.61 0.62 0.62 0.62 0.62 0.62 0.62 0.63 0.64	0.26 0.26 0.26 0.26 0.26 0.26 0.26 0.26	0.69 0.69 0.68 0.68 0.68 0.68 0.69 0.69	0.50 0.49 0.49 0.49 0.49 0.49 0.50 0.50	0.20 0.19 0.19 0.19 0.19 0.19 0.19 0.19 0.1	0.61 0.60 0.60 0.60 0.60 0.60 0.61 0.61	0.44 0.44 0.44 0.43 0.43 0.43 0.44 0.44	e 0.17 0.17 0.17 0.17 0.17 0.17 0.17 0.17	0.52 0.51 0.50 0.50 0.50 0.50 0.50 0.50 0.50 0.50	0.35 0.34 0.34 0.33 0.33 0.33 0.33 0.33	e -0.17 -0.17 -0.17 -0.17 -0.17 -0.17 -0.17 -0.17 -0.16	0.45 0.44 0.44 0.43 0.43 0.43 0.42 0.42	0.32 0.31 0.31 0.31 0.30 0.29 0.29 0.29 0.30	e -0.13 -0.13 -0.13 -0.13 -0.13 -0.13 -0.13 -0.13 -0.13	0.12 0.12 0.12 0.12 0.11 0.09 0.08 0.06 0.05	0.09 0.09 0.09 0.09 0.09 0.07 0.05 0.04	-0.03 -0.03 -0.03 -0.03 -0.03 -0.03 -0.03 -0.03			
2-May 3-May 4-May 5-May 6-May 7-May 8-May	-0.00 -0.01 -0.01 -0.02 -0.04 -0.05 -0.06 -0.06	0.00 -0.01 -0.01 -0.02 -0.04 -0.05 -0.06 -0.06	0.00 0.00 0.00 0.00 0.00 0.00 0.00 0.0	0.71 0.70 0.70 0.70 0.70 0.70 0.70 0.70	0.51 0.50 0.50 0.50 0.50 0.50 0.50 0.50 0.50 0.50 0.50	0.21 0.20 0.20 0.20 0.20 0.20 0.20 0.20	0.88 0.87 0.87 0.88 0.88 0.88 0.88 0.89 0.90	0.61 0.62 0.62 0.62 0.62 0.62 0.63 0.64	0.26 0.26 0.26 0.26 0.26 0.26 0.26 0.26	0.69 0.69 0.68 0.68 0.68 0.69 0.69 0.70	0.50 0.49 0.49 0.49 0.49 0.50 0.50 0.50 0.52	0.20 0.19 0.19 0.19 0.19 0.19 0.19 0.19 0.1	0.61 0.60 0.60 0.60 0.60 0.61 0.61 0.62	0.44 0.44 0.44 0.43 0.43 0.44 0.44 0.46	e 0.17 0.17 0.17 0.17 0.17 0.17 0.17 0.17	0.52 0.51 0.50 0.50 0.50 0.50 0.50 0.50 0.50 0.50 0.50	0.35 0.34 0.34 0.33 0.33 0.33 0.33 0.33 0.35	e -0.17 -0.17 -0.17 -0.17 -0.17 -0.17 -0.17 -0.16 -0.16	0.45 0.44 0.44 0.43 0.43 0.42 0.42 0.42 0.42	0.32 0.31 0.31 0.31 0.30 0.29 0.29 0.29 0.30 0.31	e -0.13 -0.13 -0.13 -0.13 -0.13 -0.13 -0.13 -0.13 -0.13 -0.13 -0.13	0.12 0.12 0.12 0.12 0.11 0.09 0.08 0.06 0.05 0.06	0.09 0.09 0.09 0.09 0.09 0.07 0.05 0.04 0.03	-0.03 -0.03 -0.03 -0.03 -0.03 -0.03 -0.03 -0.03 -0.02			
2-May 3-May 4-May 5-May 6-May 7-May 8-May 9-May 10-May	0.00 -0.01 -0.01 -0.02 -0.04 -0.05 -0.06	0.00 -0.01 -0.01 -0.02 -0.04 -0.05 -0.06	0.00 0.00 0.00 0.00 0.00 0.00 0.00 0.0	0.71 0.70 0.70 0.70 0.70 0.70 0.70 0.70	0.51 0.50 0.50 0.50 0.50 0.50 0.50 0.50 0.50 0.50	0.21 0.20 0.20 0.20 0.20 0.20 0.20 0.20	0.88 0.87 0.87 0.88 0.88 0.88 0.88 0.89	0.61 0.62 0.62 0.62 0.62 0.62 0.62 0.63 0.64	0.26 0.26 0.26 0.26 0.26 0.26 0.26 0.26	0.69 0.69 0.68 0.68 0.68 0.68 0.69 0.69	0.50 0.49 0.49 0.49 0.49 0.49 0.50 0.50	0.20 0.19 0.19 0.19 0.19 0.19 0.19 0.19 0.1	0.61 0.60 0.60 0.60 0.60 0.60 0.61 0.61	0.44 0.44 0.44 0.43 0.43 0.43 0.44 0.44	e 0.17 0.17 0.17 0.17 0.17 0.17 0.17 0.17	0.52 0.51 0.50 0.50 0.50 0.50 0.50 0.50 0.50 0.50	0.35 0.34 0.34 0.33 0.33 0.33 0.33 0.33	e -0.17 -0.17 -0.17 -0.17 -0.17 -0.17 -0.17 -0.17 -0.16	0.45 0.44 0.44 0.43 0.43 0.43 0.42 0.42	0.32 0.31 0.31 0.31 0.30 0.29 0.29 0.29 0.30	e -0.13 -0.13 -0.13 -0.13 -0.13 -0.13 -0.13 -0.13 -0.13	0.12 0.12 0.12 0.12 0.11 0.09 0.08 0.06 0.05	0.09 0.09 0.09 0.09 0.09 0.07 0.05 0.04	-0.03 -0.03 -0.03 -0.03 -0.03 -0.03 -0.03 -0.03			
2-May 3-May 4-May 5-May 6-May 7-May 8-May 9-May 10-May 11-May 12-May 13-May	0.00 -0.01 -0.01 -0.01 -0.02 -0.04 -0.05 -0.06 -0.06 -0.03 -0.01 0.01	0.00 -0.01 -0.01 -0.01 -0.02 -0.04 -0.05 -0.06 -0.04 -0.01	0.00 0.00 0.00 0.00 0.00 0.00 0.00 0.0	0.71 0.70 0.70 0.70 0.70 0.70 0.70 0.70	0.51 0.50	0.21 0.20 0.20 0.20 0.20 0.20 0.20 0.20 0.20 0.20 0.20 0.21 0.21	0.88 0.87 0.87 0.88 0.88 0.88 0.89 0.90 0.91 0.92 0.93	0.61 0.61 0.62 0.62 0.62 0.62 0.62 0.63 0.64 0.66 0.67	0.26 0.26 0.26 0.26 0.26 0.26 0.26 0.25 0.25 0.26 0.25	0.69 0.69 0.68 0.68 0.68 0.69 0.70 0.72 0.73 0.74	0.50 0.49 0.49 0.49 0.49 0.50 0.50 0.52 0.54 0.55 0.55	0.20 0.19 0.19 0.19 0.19 0.19 0.19 0.18 0.18 0.18 0.19	0.61 0.60 0.60 0.60 0.60 0.61 0.61 0.62 0.63 0.65 0.65	0.44 0.44 0.44 0.43 0.43 0.44 0.44 0.46 0.47 0.48 0.49	e 0.17 0.17 0.17 0.17 0.17 0.17 0.17 0.17	0.52 0.51 0.50 0.50 0.50 0.50 0.50 0.50 0.50 0.51 0.53 0.56 0.57	0.35 0.34 0.34 0.33 0.33 0.33 0.33 0.35 0.37 0.39 0.40	e -0.17 -0.17 -0.17 -0.17 -0.17 -0.17 -0.17 -0.17 -0.16 -0.16 -0.16 -0.17 -0.17	0.45 0.44 0.44 0.44 0.43 0.43 0.42 0.42 0.42 0.44 0.46 0.48	0.32 0.31 0.31 0.31 0.30 0.29 0.29 0.29 0.30 0.31 0.33 0.34 0.35	e -0.13 -0.13 -0.13 -0.13 -0.13 -0.13 -0.13 -0.13 -0.13 -0.13 -0.13 -0.13 -0.13 -0.13 -0.13	0.12 0.12 0.12 0.12 0.11 0.09 0.08 0.06 0.05 0.08	0.09 0.09 0.09 0.09 0.07 0.05 0.04 0.03 0.04 0.06 0.08	-0.03 -0.03 -0.03 -0.03 -0.03 -0.03 -0.03 -0.02 -0.02 -0.02 -0.02 -0.03 -0.03			
2-May 3-May 4-May 5-May 6-May 7-May 8-May 9-May 10-May 11-May 12-May 13-May	0.00 -0.01 -0.01 -0.01 -0.02 -0.04 -0.05 -0.06 -0.06 -0.03 -0.01 0.01	0.00 -0.01 -0.01 -0.02 -0.04 -0.05 -0.06 -0.06 -0.04 -0.01 0.01	0.00 0.00 0.00 0.00 0.00 0.00 0.00 0.0	0.71 0.70 0.70 0.70 0.70 0.70 0.70 0.70	0.51 0.50 0.50 0.50 0.50 0.50 0.50 0.50 0.50 0.50 0.55 0.55 0.55 0.57 0.57	0.21 0.20 0.20 0.20 0.20 0.20 0.20 0.20 0.20 0.20 0.21 0.21	0.88 0.87 0.87 0.88 0.88 0.88 0.89 0.90 0.91 0.92 0.93 0.92 0.91	0.61 0.62 0.62 0.62 0.62 0.63 0.64 0.66 0.67 0.67	0.26 0.26 0.26 0.26 0.26 0.26 0.26 0.25 0.26 0.25 0.26 0.25	0.69 0.69 0.68 0.68 0.68 0.69 0.70 0.72 0.73 0.74 0.73	0.50 0.49 0.49 0.49 0.49 0.50 0.50 0.52 0.52 0.55 0.55 0.55	0.20 0.19 0.19 0.19 0.19 0.19 0.19 0.18 0.18 0.18 0.18 0.19 0.19	0.61 0.60 0.60 0.60 0.60 0.61 0.61 0.62 0.63 0.65 0.65 0.65	0.44 0.44 0.44 0.43 0.43 0.44 0.44 0.46 0.47 0.48 0.49 0.48	e 0.17 0.17 0.17 0.17 0.17 0.17 0.17 0.16 0.16 0.16 0.16 0.16	0.52 0.51 0.50 0.50 0.50 0.50 0.50 0.50 0.50 0.51 0.53 0.56 0.57 0.57	0.35 0.34 0.34 0.33 0.33 0.33 0.33 0.35 0.37 0.39 0.40 0.40	e -0.17 -0.17 -0.17 -0.17 -0.17 -0.17 -0.17 -0.16 -0.16 -0.16 -0.17 -0.17 -0.17 -0.16	0.45 0.44 0.44 0.43 0.43 0.42 0.42 0.42 0.44 0.48 0.48	0.32 0.31 0.31 0.30 0.29 0.29 0.29 0.30 0.31 0.33 0.34 0.35	e -0.13 -0.13 -0.13 -0.13 -0.13 -0.13 -0.13 -0.13 -0.13 -0.13 -0.13 -0.13 -0.13 -0.13 -0.13 -0.13	0.12 0.12 0.12 0.12 0.11 0.09 0.08 0.06 0.05 0.06 0.08 0.10 0.12 0.13	0.09 0.09 0.09 0.09 0.07 0.05 0.04 0.03 0.04 0.06 0.08	-0.03 -0.03 -0.03 -0.03 -0.03 -0.03 -0.03 -0.02 -0.02 -0.02 -0.02 -0.03 -0.03 -0.03			
2-May 3-May 4-May 5-May 6-May 7-May 8-May 9-May 10-May 11-May 12-May 13-May 14-May 15-May	0.00 -0.01 -0.01 -0.02 -0.04 -0.05 -0.06 -0.06 -0.03 -0.01 0.02 0.02	0.00 -0.01 -0.01 -0.02 -0.04 -0.05 -0.06 -0.06 -0.04 -0.01 0.01	0.00 0.00 0.00 0.00 0.00 0.00 0.00 0.0	0.71 0.70 0.70 0.70 0.70 0.70 0.70 0.70	0.51 0.50 0.50 0.50 0.50 0.50 0.50 0.50 0.50 0.50 0.52 0.55 0.57 0.57 0.57	0.21 0.20 0.20 0.20 0.20 0.20 0.20 0.20	0.88 0.87 0.87 0.88 0.88 0.88 0.89 0.90 0.91 0.92 0.93 0.92 0.93	0.61 0.62 0.62 0.62 0.62 0.63 0.64 0.66 0.67 0.67 0.66 0.65	0.26 0.26 0.26 0.26 0.26 0.26 0.26 0.25 0.25 0.25 0.25 0.25	0.69 0.69 0.68 0.68 0.68 0.69 0.70 0.72 0.73 0.74 0.73	0.50 0.49 0.49 0.49 0.49 0.50 0.50 0.52 0.54 0.55 0.55 0.55	0.20 0.19 0.19 0.19 0.19 0.19 0.19 0.18 0.18 0.18 0.19 0.19	0.61 0.60 0.60 0.60 0.60 0.61 0.61 0.62 0.63 0.65 0.65 0.65	0.44 0.44 0.44 0.43 0.43 0.44 0.44 0.46 0.47 0.48 0.48 0.48	e 0.17 0.17 0.17 0.17 0.17 0.17 0.17 0.16 0.16 0.16 0.16 0.17	0.52 0.51 0.50 0.50 0.50 0.50 0.50 0.50 0.51 0.53 0.55 0.57 0.57 0.56 0.55	0.35 0.34 0.34 0.33 0.33 0.33 0.33 0.35 0.37 0.39 0.40 0.40 0.40	e -0.17 -0.17 -0.17 -0.17 -0.17 -0.17 -0.17 -0.16 -0.16 -0.16 -0.16 -0.16 -0.16 -0.16 -0.16 -0.16 -0.16 -0.16 -0.16 -0.16 -0.16 -0.16 -0.16 -0.16 -0.16	0.45 0.44 0.44 0.43 0.43 0.42 0.42 0.42 0.44 0.46 0.48 0.48 0.48	0.32 0.31 0.31 0.30 0.29 0.29 0.29 0.30 0.31 0.33 0.35 0.35	e -0.13 -0.13 -0.13 -0.13 -0.13 -0.13 -0.13 -0.13 -0.13 -0.13 -0.12 -0.13 -0.1	0.12 0.12 0.12 0.12 0.11 0.09 0.08 0.06 0.05 0.06 0.08 0.10 0.12 0.13 0.14	0.09 0.09 0.09 0.09 0.07 0.05 0.04 0.03 0.04 0.06 0.10 0.11	-0.03 -0.03 -0.03 -0.03 -0.03 -0.03 -0.03 -0.02 -0.02 -0.02 -0.02 -0.03 -0.03 -0.03			
2-May 3-May 4-May 5-May 6-May 7-May 8-May 10-May 11-May 12-May 13-May 14-May 15-May 16-May	0.00 -0.01 -0.01 -0.01 -0.02 -0.04 -0.05 -0.06 -0.06 -0.03 -0.01 0.01 0.02 0.02	0.00 -0.01 -0.01 -0.02 -0.04 -0.06 -0.04 -0.01 0.01 0.02 0.02	0.00 0.00 0.00 0.00 0.00 0.00 0.00 0.0	0.71 0.70 0.70 0.70 0.70 0.70 0.70 0.70	0.51 0.50 0.50 0.50 0.50 0.50 0.50 0.50 0.50 0.50 0.55 0.57 0.57 0.57 0.57 0.57 0.56	0.21 0.20 0.20 0.20 0.20 0.20 0.20 0.20 0.20 0.21 0.21 0.21 0.21 0.21	0.88 0.87 0.87 0.88 0.88 0.88 0.89 0.90 0.91 0.92 0.93 0.92 0.91 0.90 0.90	0.61 0.62 0.62 0.62 0.62 0.63 0.64 0.66 0.67 0.67 0.67 0.66 0.65 0.64	0.26 0.26 0.26 0.26 0.26 0.26 0.26 0.26	0.69 0.69 0.68 0.68 0.68 0.69 0.70 0.72 0.73 0.74 0.73 0.73	0.50 0.49 0.49 0.49 0.49 0.50 0.50 0.52 0.54 0.55 0.55 0.55	0.20 0.19 0.19 0.19 0.19 0.19 0.19 0.18 0.18 0.18 0.19 0.19	0.61 0.60 0.60 0.60 0.60 0.61 0.61 0.62 0.63 0.65 0.65 0.65	0.44 0.44 0.44 0.43 0.43 0.44 0.46 0.47 0.48 0.49 0.48 0.48 0.48	e 0.17 0.17 0.17 0.17 0.17 0.17 0.17 0.16 0.16 0.16 0.16 0.16 0.17 0.17	0.52 0.51 0.50 0.50 0.50 0.50 0.50 0.50 0.51 0.53 0.56 0.57 0.57 0.56 0.55	0.35 0.34 0.34 0.33 0.33 0.33 0.33 0.35 0.37 0.39 0.40 0.40 0.40 0.39	e -0.17 -0.17 -0.17 -0.17 -0.17 -0.17 -0.17 -0.16 -0.16 -0.16 -0.17 -0.17 -0.16 -0.16 -0.16 -0.16 -0.16 -0.16 -0.16 -0.16 -0.16 -0.16	0.45 0.44 0.44 0.43 0.43 0.42 0.42 0.42 0.44 0.46 0.48 0.48 0.48	0.32 0.31 0.31 0.30 0.29 0.29 0.29 0.30 0.31 0.33 0.34 0.35 0.35	e -0.13 -0.13 -0.13 -0.13 -0.13 -0.13 -0.13 -0.13 -0.13 -0.13 -0.13 -0.13 -0.13 -0.13 -0.13 -0.13 -0.13	0.12 0.12 0.12 0.12 0.11 0.09 0.08 0.06 0.05 0.06 0.08 0.10 0.12 0.11 0.09 0.01	0.09 0.09 0.09 0.09 0.07 0.05 0.04 0.03 0.04 0.06 0.08 0.11	-0.03 -0.03 -0.03 -0.03 -0.03 -0.03 -0.03 -0.02 -0.02 -0.02 -0.03 -0.03 -0.03 -0.03			
2-May 3-May 4-May 5-May 6-May 7-May 8-May 10-May 11-May 12-May 13-May 14-May 15-May 17-May	0.00 -0.01 -0.01 -0.01 -0.02 -0.04 -0.05 -0.06 -0.03 -0.01 0.01 0.02 0.02	0.00 -0.01 -0.01 -0.01 -0.02 -0.04 -0.05 -0.06 -0.06 -0.01 0.01 0.01 0.02 0.02	0.00 0.00 0.00 0.00 0.00 0.00 0.00 0.0	0.71 0.70 0.70 0.70 0.70 0.70 0.70 0.70 0.70 0.71 0.75 0.77 0.78 0.78 0.77 0.76 0.76	0.51 0.50 0.50 0.50 0.50 0.50 0.50 0.50 0.50 0.52 0.55 0.57 0.57 0.57 0.57 0.57 0.56 0.56	0.21 0.20 0.20 0.20 0.20 0.20 0.20 0.20	0.88 0.87 0.87 0.88 0.88 0.88 0.89 0.90 0.91 0.92 0.93 0.92 0.91 0.90 0.90	0.61 0.62 0.62 0.62 0.62 0.63 0.64 0.66 0.67 0.67 0.66 0.65 0.64 0.64	0.26 0.26 0.26 0.26 0.26 0.26 0.26 0.25 0.26 0.25 0.25 0.25 0.25	0.69 0.69 0.68 0.68 0.68 0.69 0.70 0.72 0.73 0.74 0.73 0.73 0.73	0.50 0.49 0.49 0.49 0.49 0.50 0.50 0.52 0.54 0.55 0.55 0.55 0.55	0.20 0.19 0.19 0.19 0.19 0.19 0.19 0.18 0.18 0.18 0.19 0.19 0.19	0.61 0.60 0.60 0.60 0.60 0.61 0.62 0.63 0.65 0.65 0.65 0.65 0.64 0.64	0.44 0.44 0.44 0.43 0.43 0.44 0.46 0.47 0.48 0.49 0.48 0.48 0.48 0.48 0.49	e 0.17 0.17 0.17 0.17 0.17 0.17 0.17 0.16 0.16 0.16 0.16 0.16 0.17 0.17 0.17 0.17	0.52 0.51 0.50 0.50 0.50 0.50 0.50 0.50 0.51 0.53 0.56 0.57 0.57 0.56 0.55 0.55	0.35 0.34 0.34 0.33 0.33 0.33 0.33 0.35 0.37 0.40 0.40 0.40 0.40 0.39 0.38 0.37	e -0.17 -0.17 -0.17 -0.17 -0.17 -0.17 -0.17 -0.16 -0.16 -0.16 -0.17 -0.17 -0.17 -0.16 -0.16 -0.16 -0.16 -0.16 -0.16 -0.16 -0.16 -0.16 -0.16 -0.16 -0.16	0.45 0.44 0.44 0.43 0.43 0.42 0.42 0.42 0.44 0.46 0.48 0.48 0.48 0.48 0.48	0.32 0.31 0.31 0.30 0.29 0.29 0.29 0.30 0.31 0.33 0.34 0.35 0.35 0.35	e -0.13	0.12 0.12 0.12 0.12 0.11 0.09 0.08 0.06 0.05 0.06 0.08 0.10 0.12 0.13	0.09 0.09 0.09 0.09 0.07 0.05 0.04 0.06 0.08 0.10 0.11 0.12	-0.03 -0.03 -0.03 -0.03 -0.03 -0.03 -0.02 -0.02 -0.02 -0.02 -0.03 -0.03 -0.03 -0.03			
2-May 3-May 4-May 5-May 6-May 7-May 8-May 9-May 10-May 11-May 12-May 13-May 14-May 15-May	0.00 -0.01 -0.01 -0.01 -0.02 -0.04 -0.05 -0.06 -0.06 -0.03 -0.01 0.01 0.02 0.02	0.00 -0.01 -0.01 -0.02 -0.04 -0.06 -0.04 -0.01 0.01 0.02 0.02	0.00 0.00 0.00 0.00 0.00 0.00 0.00 0.0	0.71 0.70 0.70 0.70 0.70 0.70 0.70 0.70	0.51 0.50 0.50 0.50 0.50 0.50 0.50 0.50 0.50 0.50 0.55 0.57 0.57 0.57 0.57 0.57 0.56	0.21 0.20 0.20 0.20 0.20 0.20 0.20 0.20 0.20 0.21 0.21 0.21 0.21 0.21	0.88 0.87 0.87 0.88 0.88 0.88 0.89 0.90 0.91 0.92 0.93 0.92 0.91 0.90 0.90	0.61 0.62 0.62 0.62 0.62 0.63 0.64 0.66 0.67 0.67 0.67 0.66 0.65 0.64	0.26 0.26 0.26 0.26 0.26 0.26 0.26 0.26	0.69 0.69 0.68 0.68 0.68 0.69 0.70 0.72 0.73 0.74 0.73 0.73	0.50 0.49 0.49 0.49 0.49 0.50 0.50 0.52 0.54 0.55 0.55 0.55	0.20 0.19 0.19 0.19 0.19 0.19 0.19 0.18 0.18 0.18 0.19 0.19	0.61 0.60 0.60 0.60 0.60 0.61 0.61 0.62 0.63 0.65 0.65 0.65	0.44 0.44 0.44 0.43 0.43 0.44 0.46 0.47 0.48 0.49 0.48 0.48 0.48	e 0.17 0.17 0.17 0.17 0.17 0.17 0.17 0.16 0.16 0.16 0.16 0.16 0.17 0.17	0.52 0.51 0.50 0.50 0.50 0.50 0.50 0.50 0.51 0.53 0.56 0.57 0.57 0.56 0.55	0.35 0.34 0.34 0.33 0.33 0.33 0.33 0.35 0.37 0.39 0.40 0.40 0.40 0.39	e -0.17 -0.17 -0.17 -0.17 -0.17 -0.17 -0.17 -0.16 -0.16 -0.16 -0.17 -0.17 -0.16 -0.16 -0.16 -0.16 -0.16 -0.16 -0.16 -0.16 -0.16 -0.16	0.45 0.44 0.44 0.43 0.43 0.42 0.42 0.42 0.44 0.46 0.48 0.48 0.48	0.32 0.31 0.31 0.30 0.29 0.29 0.29 0.30 0.31 0.33 0.34 0.35 0.35	e -0.13 -0.13 -0.13 -0.13 -0.13 -0.13 -0.13 -0.13 -0.13 -0.13 -0.13 -0.13 -0.13 -0.13 -0.13 -0.13 -0.13	0.12 0.12 0.12 0.12 0.11 0.09 0.08 0.06 0.05 0.06 0.08 0.10 0.12 0.11 0.09 0.01	0.09 0.09 0.09 0.09 0.07 0.05 0.04 0.03 0.04 0.06 0.08 0.11	-0.03 -0.03 -0.03 -0.03 -0.03 -0.03 -0.03 -0.02 -0.02 -0.02 -0.03 -0.03 -0.03 -0.03			
2-May 3-May 4-May 5-May 6-May 9-May 10-May 11-May 12-May 13-May 14-May 15-May 17-May 18-May 19-May 1	0.00 -0.01 -0.01 -0.01 -0.02 -0.04 -0.05 -0.06 -0.06 -0.03 -0.01 0.02 0.02 0.02 0.02 0.03 -0.02	0.00 -0.01 -0.01 -0.01 -0.04 -0.05 -0.06 -0.06 -0.04 -0.01 0.01 0.02 0.02 0.02 0.02	0.00 0.00 0.00 0.00 0.00 0.00 0.00 0.0	0.71 0.70 0.70 0.70 0.70 0.70 0.70 0.70	0.51 0.50 0.50 0.50 0.50 0.50 0.50 0.50 0.50 0.52 0.55 0.57 0.57 0.57 0.57 0.56 0.56 0.56 0.59 0.50	0.21 0.20 0.20 0.20 0.20 0.20 0.20 0.20	0.88 0.87 0.87 0.88 0.88 0.89 0.90 0.91 0.92 0.93 0.92 0.91 0.90 0.90 0.90	0.61 0.62 0.62 0.62 0.62 0.62 0.63 0.64 0.66 0.67 0.67 0.66 0.65 0.64 0.64	0.26 0.26 0.26 0.26 0.26 0.26 0.26 0.25 0.26 0.25 0.25 0.25 0.25 0.25 0.25	0.69 0.68 0.68 0.68 0.68 0.69 0.72 0.73 0.74 0.73 0.73 0.73 0.72 0.71	0.50 0.49 0.49 0.49 0.49 0.50 0.50 0.52 0.55 0.55 0.55 0.55 0.55 0.55 0.55 0.55	0.20 0.19 0.19 0.19 0.19 0.19 0.19 0.19 0.1	0.61 0.60 0.60 0.60 0.60 0.61 0.61 0.62 0.63 0.65 0.65 0.65 0.65 0.64 0.64 0.63 0.62	0.44 0.44 0.44 0.43 0.43 0.44 0.44 0.46 0.47 0.48 0.49 0.48 0.49 0.48 0.49 0.48 0.49 0.48	e 0.17 0.17 0.17 0.17 0.17 0.16 0.16 0.16 0.17 0.17 0.17 0.17 0.17 0.17 0.17 0.17	0.52 0.51 0.50 0.50 0.50 0.50 0.50 0.50 0.50 0.51 0.53 0.56 0.57 0.57 0.56 0.55 0.56 0.57 0.56 0.59 0.50	0.35 0.34 0.34 0.33 0.33 0.33 0.33 0.35 0.37 0.39 0.40 0.40 0.40 0.39 0.38 0.37	e -0.17 -0.17 -0.17 -0.17 -0.17 -0.17 -0.17 -0.16 -0.16 -0.16 -0.17 -0.16 -0.17	0.45 0.44 0.44 0.44 0.43 0.42 0.42 0.42 0.42 0.44 0.48 0.48 0.48 0.48 0.48 0.48 0.48 0.48	0.32 0.31 0.31 0.31 0.30 0.29 0.29 0.29 0.30 0.31 0.33 0.34 0.35 0.35 0.35 0.35 0.35 0.35	e -0.13	0.12 0.12 0.12 0.12 0.11 0.09 0.08 0.06 0.05 0.06 0.08 0.10 0.12 0.13 0.14 0.15 0.15 0.15	0.09 0.09 0.09 0.09 0.07 0.05 0.04 0.03 0.04 0.06 0.08 0.10 0.11 0.12 0.13 0.13 0.14	-0.03 -0.03 -0.03 -0.03 -0.03 -0.03 -0.03 -0.02 -0.02 -0.02 -0.03 -0.03 -0.03 -0.03 -0.03 -0.03 -0.03			
2-May 3-May 4-May 5-May 5-May 7-May 8-May 10-May 11-May 12-May 13-May 14-May 15-May 16-May 17-May 18-May 19-May 20-May 21-May	0.00 -0.01 -0.01 -0.01 -0.02 -0.04 -0.05 -0.06 -0.03 -0.01 -0.02 -0.02 -0.02 -0.02 -0.02 -0.03 -0.02 -0.05 -0.05 -0.05 -0.05 -0.06 -0.05 -0.05 -0.06 -0.05 -	0.00 -0.01 -0.01 -0.02 -0.04 -0.05 -0.06 -0.04 -0.01 0.01 0.02 0.02 0.02 0.02 -0.05	0.00 0.00 0.00 0.00 0.00 0.00 0.00 0.0	0.71 0.70 0.70 0.70 0.70 0.70 0.70 0.70 0.70 0.71 0.75 0.77 0.73	0.51 0.50 0.50 0.50 0.50 0.50 0.50 0.50 0.50 0.50 0.52 0.55 0.57 0.57 0.57 0.57 0.57 0.56 0.56 0.50	0.21 0.20 0.20 0.20 0.20 0.20 0.20 0.20	0.88 0.87 0.87 0.88 0.88 0.89 0.90 0.91 0.92 0.93 0.92 0.91 0.90 0.00 0.00 0.00 0.00 0.00 0.00 0.00 0.00 0.00 0.00 0.00	0.61 0.62 0.62 0.62 0.62 0.62 0.63 0.64 0.66 0.67 0.67 0.66 0.65 0.65 0.64 0.64	0.26 0.26 0.26 0.26 0.26 0.26 0.26 0.26	0.69 0.69 0.68 0.68 0.68 0.69 0.70 0.72 0.73 0.73 0.73 0.73 0.72 0.71 0.70	0.50 0.49 0.49 0.49 0.49 0.50 0.50 0.52 0.54 0.55 0.55 0.55 0.54 0.54 0.53 0.52 0.54	0.20 0.19 0.19 0.19 0.19 0.19 0.19 0.19 0.1	0.61 0.60 0.60 0.60 0.60 0.61 0.61 0.62 0.63 0.65	0.44 0.44 0.44 0.43 0.43 0.43 0.44 0.46 0.47 0.48 0.48 0.48 0.48 0.49 0.48 0.49 0.48 0.49	e 0.17 0.17 0.17 0.17 0.16 0.16 0.16 0.17 0.17 0.17 0.17 0.17 0.17 0.17 0.17	0.52 0.51 0.50 0.50 0.50 0.50 0.50 0.50 0.51 0.53 0.57 0.57 0.57 0.57 0.55 0.54 0.53 0.51 0.53	0.35 0.34 0.34 0.33 0.33 0.33 0.35 0.37 0.39 0.40 0.40 0.39 0.37 0.35 0.35	e -0.17 -0.17 -0.17 -0.17 -0.17 -0.17 -0.17 -0.16 -0.16 -0.16 -0.16 -0.16 -0.16 -0.16 -0.16 -0.16 -0.16 -0.16 -0.17 -0.17 -0.16 -0.17 -0.17 -0.17 -0.16 -0.17 -0.17 -0.17	0.45 0.44 0.44 0.43 0.43 0.42 0.42 0.42 0.44 0.46 0.48 0.48 0.48 0.48 0.48 0.48 0.48	0.32 0.31 0.31 0.30 0.29 0.29 0.29 0.30 0.31 0.33 0.34 0.35 0.35 0.35 0.35 0.35 0.35 0.35 0.35 0.35 0.35 0.30	e -0.13	0.12 0.12 0.12 0.12 0.11 0.09 0.08 0.06 0.05 0.06 0.08 0.10 0.12 0.13 0.14 0.15 0.15 0.15 0.10 0.08	0.09 0.09 0.09 0.09 0.07 0.05 0.04 0.03 0.04 0.06 0.10 0.11 0.12 0.13 0.12 0.10 0.07	-0.03 -0.03 -0.03 -0.03 -0.03 -0.03 -0.03 -0.02 -0.02 -0.02 -0.03 -0.03 -0.03 -0.03 -0.03 -0.03 -0.03 -0.03 -0.03			
2-May 3-May 4-May 5-May 7-May 8-May 10-May 11-May 12-May 13-May 14-May 15-May 17-May 18-May 19-May 20-May 21-May	0.00 -0.01 -0.01 -0.01 -0.02 -0.04 -0.05 -0.06 -0.03 -0.01 0.02 0.02 0.02 0.02 0.03 -0.05 -0.06 -0.06 -0.06 -0.06 -0.06 -0.06 -0.06 -0.05 -0.06 -0.01 -0.01 -0.01 -0.02 -0.02 -0.02 -0.03 -0.02 -0.03 -0.02 -0.03 -0.04 -0.05 -0.05 -0.06 -0.05 -0.06 -0.05 -0.06 -0.05 -0.06 -0.05 -0.06 -0.05 -0.06 -0.05 -0.06 -0.05 -0.06 -0.06 -0.05 -0.06 -0.05 -0.06	0.00 -0.01 -0.01 -0.01 -0.02 -0.04 -0.06 -0.06 -0.01 0.01 0.02 0.02 0.02 0.02 -0.02 -0.02 -0.05 -0.06	0.00 0.00 0.00 0.00 0.00 0.00 0.00 0.0	0.71 0.70 0.70 0.70 0.70 0.70 0.70 0.70	0.51 0.50 0.50 0.50 0.50 0.50 0.50 0.50 0.50 0.52 0.55 0.57 0.57 0.57 0.57 0.56 0.56 0.56 0.53 0.53	0.21 0.20 0.20 0.20 0.20 0.20 0.20 0.20	0.88 0.87 0.88 0.88 0.88 0.89 0.91 0.92 0.91 0.92 0.91 0.90 0.90 0.90 0.90 0.90 0.91 0.90	0.61 0.62 0.62 0.62 0.62 0.62 0.63 0.64 0.66 0.67 0.67 0.66 0.65 0.64 0.64 0.64 0.65 0.65	0.26 0.26 0.26 0.26 0.26 0.26 0.26 0.26	0.69 0.69 0.68 0.68 0.68 0.69 0.72 0.73 0.74 0.73 0.73 0.73 0.73 0.70 0.70 0.70	0.50 0.49 0.49 0.49 0.49 0.50 0.50 0.52 0.54 0.55 0.55 0.55 0.54 0.53 0.52 0.51 0.51 0.52 0.52	0.20 0.19 0.19 0.19 0.19 0.19 0.19 0.19 0.1	0.61 0.60 0.60 0.60 0.60 0.61 0.61 0.62 0.63 0.65 0.65 0.65 0.65 0.64 0.64 0.64 0.62 0.62 0.62 0.63	0.44 0.44 0.44 0.43 0.43 0.44 0.46 0.47 0.48 0.49 0.48 0.49 0.48 0.49 0.48 0.49 0.48 0.49 0.46 0.47	e 0.17 0.17 0.17 0.17 0.16 0.16 0.16 0.17 0.17 0.17 0.17 0.17 0.17 0.17 0.17	0.52 0.51 0.50 0.50 0.50 0.50 0.50 0.50 0.51 0.53 0.56 0.57 0.56 0.57 0.56 0.55 0.55 0.55 0.55 0.55 0.55 0.55 0.55 0.55 0.50	0.35 0.34 0.34 0.33 0.33 0.33 0.35 0.37 0.39 0.40 0.40 0.40 0.39 0.38 0.35 0.35 0.35 0.35	e -0.17 -0.17 -0.17 -0.17 -0.17 -0.17 -0.16 -0.16 -0.16 -0.16 -0.16 -0.16 -0.16 -0.16 -0.16 -0.16 -0.16 -0.16 -0.16 -0.16 -0.17 -0.17 -0.17 -0.17 -0.17 -0.17 -0.17 -0.17 -0.17 -0.17 -0.17 -0.17 -0.17 -0.17 -0.17 -0.17	0.45 0.44 0.44 0.43 0.43 0.42 0.42 0.42 0.44 0.46 0.48 0.48 0.48 0.48 0.48 0.48 0.49 0.40 0.40 0.40 0.40 0.41 0.41 0.42 0.42 0.42 0.42 0.42 0.43 0.44 0.45 0.46 0.47 0.48 0.48 0.48 0.48 0.48 0.48 0.48 0.48 0.48 0.49	0.32 0.31 0.31 0.31 0.30 0.29 0.29 0.29 0.30 0.31 0.33 0.34 0.35 0.35 0.35 0.35 0.35 0.35 0.30 0.32	e -0.13 -0.1	0.12 0.12 0.12 0.12 0.11 0.09 0.08 0.06 0.06 0.08 0.10 0.13 0.14 0.15 0.15 0.15 0.15 0.16	0.09 0.09 0.09 0.09 0.09 0.07 0.05 0.04 0.03 0.04 0.06 0.08 0.10 0.11 0.12 0.13 0.12 0.10 0.05	-0.03 -0.03 -0.03 -0.03 -0.03 -0.03 -0.03 -0.02 -0.02 -0.02 -0.03 -0.03 -0.03 -0.03 -0.03 -0.03 -0.03 -0.03 -0.03 -0.03 -0.03 -0.03 -0.03 -0.03 -0.03 -0.03			
2-May 3-May 4-May 5-May 6-May 7-May 8-May 10-May 11-May 12-May 13-May 14-May 15-May 16-May 17-May 19-May 20-May 21-May 20-May 21-May 22-May	0.00 -0.01 -0.01 -0.01 -0.02 -0.04 -0.05 -0.06 -0.03 -0.01 0.01 0.02 0.02 0.02 0.03 0.02 -0.05 -0.05 -0.05	0.00 -0.01 -0.01 -0.02 -0.04 -0.06 -0.06 -0.01 0.01 0.02 0.02 0.02 0.02 -0.05 -0.06 -0.06	0.00 0.00 0.00 0.00 0.00 0.00 0.00 0.0	0.71 0.70 0.70 0.70 0.70 0.70 0.70 0.70 0.71 0.75 0.77 0.78 0.78 0.77 0.76 0.74 0.73 0.73 0.73 0.73	0.51 0.50 0.50 0.50 0.50 0.50 0.50 0.50 0.50 0.50 0.55 0.57 0.57 0.57 0.57 0.56 0.56 0.56 0.56 0.50	0.21 0.20 0.20 0.20 0.20 0.20 0.20 0.20	0.88 0.87 0.87 0.88 0.88 0.88 0.89 0.90 0.91 0.92 0.93 0.92 0.90 0.00 0.00 0.00 0.00 0.00 0.00 0.00 0.00 0.00 0.00 0.00	0.61 0.62 0.62 0.62 0.62 0.63 0.64 0.66 0.67 0.67 0.66 0.65 0.64 0.64 0.65 0.65 0.65	0.26 0.26 0.26 0.26 0.26 0.26 0.26 0.26	0.69 0.69 0.68 0.68 0.68 0.69 0.70 0.72 0.73 0.74 0.73 0.73 0.73 0.72 0.71 0.70 0.70 0.71	0.50 0.49 0.49 0.49 0.49 0.50 0.52 0.54 0.55 0.55 0.55 0.54 0.53 0.52 0.51 0.52 0.51	0.20 0.19 0.19 0.19 0.19 0.19 0.19 0.18 0.18 0.18 0.19 0.19 0.19 0.19 0.19 0.19 0.19 0.19	0.61 0.60 0.60 0.60 0.60 0.61 0.61 0.62 0.63 0.65 0.65 0.65 0.65 0.64 0.64 0.63 0.62 0.63 0.63	0.44 0.44 0.44 0.43 0.43 0.44 0.46 0.47 0.48 0.49 0.48 0.47 0.46 0.45 0.46 0.47 0.46 0.47 0.48	e 0.17 0.17 0.17 0.17 0.16 0.16 0.16 0.17 0.17 0.17 0.17 0.17 0.17 0.17 0.17	0.52 0.51 0.50 0.50 0.50 0.50 0.50 0.50 0.51 0.53 0.56 0.57 0.57 0.57 0.55 0.54 0.53 0.51 0.51 0.53	0.35 0.34 0.34 0.33 0.33 0.33 0.33 0.35 0.37 0.39 0.40 0.40 0.40 0.39 0.38 0.37 0.39 0.39 0.39 0.39 0.39 0.39 0.39 0.39	e -0.17 -0.17 -0.17 -0.17 -0.17 -0.17 -0.17 -0.16 -0.16 -0.16 -0.16 -0.16 -0.16 -0.16 -0.16 -0.17 -0.17 -0.17 -0.17 -0.17 -0.17 -0.17 -0.17 -0.17 -0.17 -0.17 -0.17 -0.17 -0.17 -0.17 -0.17	0.45 0.44 0.44 0.43 0.43 0.42 0.42 0.42 0.44 0.48 0.48 0.48 0.48 0.48 0.48 0.48 0.48 0.44 0.44 0.45	0.32 0.31 0.31 0.30 0.29 0.29 0.30 0.31 0.33 0.34 0.35 0.35 0.35 0.35 0.35 0.35 0.35 0.35 0.31 0.32 0.34 0.35	e -0.13 -0.1	0.12 0.12 0.12 0.12 0.11 0.09 0.08 0.06 0.08 0.10 0.12 0.13 0.14 0.15 0.15 0.15 0.15 0.16 0.06	0.09 0.09 0.09 0.09 0.09 0.07 0.05 0.04 0.03 0.04 0.08 0.10 0.11 0.12 0.13 0.13 0.10 0.07	-0.03 -0.03 -0.03 -0.03 -0.03 -0.03 -0.03 -0.02 -0.02 -0.02 -0.03			
2-May 3-May 4-May 5-May 6-May 7-May 8-May 9-May 10-May 11-May 12-May 13-May 15-May 15-May 16-May 17-May 19-May 20-May 21-May 22-May 22-May 23-May 24-May	0.00 -0.01 -0.01 -0.01 -0.02 -0.04 -0.05 -0.06 -0.03 -0.01 0.02 0.02 0.02 0.02 0.03 -0.05 -0.06 -0.06 -0.06 -0.06 -0.06 -0.06 -0.06 -0.05 -0.06 -0.01 -0.01 -0.01 -0.02 -0.02 -0.02 -0.03 -0.02 -0.03 -0.02 -0.03 -0.04 -0.05 -0.05 -0.06 -0.05 -0.06 -0.05 -0.06 -0.05 -0.06 -0.05 -0.06 -0.05 -0.06 -0.05 -0.06 -0.05 -0.06 -0.06 -0.05 -0.06 -0.05 -0.06	0.00 -0.01 -0.01 -0.01 -0.02 -0.04 -0.06 -0.06 -0.01 0.01 0.02 0.02 0.02 0.02 -0.02 -0.02 -0.05 -0.06	0.00 0.00 0.00 0.00 0.00 0.00 0.00 0.0	0.71 0.70 0.70 0.70 0.70 0.70 0.70 0.70	0.51 0.50 0.50 0.50 0.50 0.50 0.50 0.50 0.50 0.52 0.55 0.57 0.57 0.57 0.57 0.56 0.56 0.56 0.53 0.53	0.21 0.20 0.20 0.20 0.20 0.20 0.20 0.20	0.88 0.87 0.88 0.88 0.88 0.89 0.91 0.92 0.91 0.92 0.91 0.90 0.90 0.90 0.90 0.90 0.91 0.90	0.61 0.62 0.62 0.62 0.62 0.62 0.63 0.64 0.66 0.67 0.67 0.66 0.65 0.64 0.64 0.64 0.65 0.65	0.26 0.26 0.26 0.26 0.26 0.26 0.26 0.26	0.69 0.69 0.68 0.68 0.68 0.69 0.72 0.73 0.74 0.73 0.73 0.73 0.73 0.70 0.70 0.70	0.50 0.49 0.49 0.49 0.49 0.50 0.50 0.52 0.54 0.55 0.55 0.55 0.54 0.53 0.52 0.51 0.51 0.52 0.52	0.20 0.19 0.19 0.19 0.19 0.19 0.19 0.19 0.1	0.61 0.60 0.60 0.60 0.60 0.61 0.61 0.62 0.63 0.65 0.65 0.65 0.65 0.64 0.64 0.64 0.62 0.62 0.62 0.63	0.44 0.44 0.44 0.43 0.43 0.44 0.46 0.47 0.48 0.49 0.48 0.49 0.48 0.49 0.48 0.49 0.48 0.49 0.46 0.47	e 0.17 0.17 0.17 0.17 0.16 0.16 0.16 0.17 0.17 0.17 0.17 0.17 0.17 0.17 0.17	0.52 0.51 0.50 0.50 0.50 0.50 0.50 0.50 0.51 0.53 0.56 0.57 0.56 0.57 0.56 0.55 0.55 0.55 0.55 0.55 0.55 0.55 0.55 0.55 0.50	0.35 0.34 0.34 0.33 0.33 0.33 0.35 0.37 0.39 0.40 0.40 0.40 0.39 0.38 0.35 0.35 0.35 0.35	e -0.17 -0.17 -0.17 -0.17 -0.17 -0.17 -0.16 -0.16 -0.16 -0.16 -0.16 -0.16 -0.16 -0.16 -0.16 -0.16 -0.16 -0.16 -0.16 -0.16 -0.17 -0.17 -0.17 -0.17 -0.17 -0.17 -0.17 -0.17 -0.17 -0.17 -0.17 -0.17 -0.17 -0.17 -0.17 -0.17	0.45 0.44 0.44 0.43 0.43 0.42 0.42 0.42 0.44 0.46 0.48 0.48 0.48 0.48 0.48 0.48 0.49 0.40 0.40 0.40 0.40 0.41 0.41 0.42 0.42 0.42 0.42 0.42 0.43 0.44 0.45 0.46 0.47 0.48 0.48 0.48 0.48 0.48 0.48 0.48 0.48 0.48 0.49	0.32 0.31 0.31 0.31 0.30 0.29 0.29 0.29 0.30 0.31 0.33 0.34 0.35 0.35 0.35 0.35 0.35 0.35 0.30 0.32	e -0.13 -0.1	0.12 0.12 0.12 0.12 0.11 0.09 0.08 0.06 0.06 0.08 0.10 0.13 0.14 0.15 0.15 0.15 0.15 0.16	0.09 0.09 0.09 0.09 0.09 0.07 0.05 0.04 0.03 0.04 0.06 0.08 0.10 0.11 0.12 0.13 0.12 0.10 0.05	-0.03 -0.03 -0.03 -0.03 -0.03 -0.03 -0.03 -0.02 -0.02 -0.02 -0.03 -0.03 -0.03 -0.03 -0.03 -0.03 -0.03 -0.03 -0.03 -0.03 -0.03 -0.03 -0.03 -0.03 -0.03 -0.03			
2-May 3-May 4-May 5-May 6-May 7-May 8-May 10-May 11-May 12-May 13-May 14-May 15-May 16-May 17-May 18-May 19-May 20-May 21-May 22-May 23-May 24-May 25-May	0.00 -0.01 -0.01 -0.01 -0.02 -0.04 -0.05 -0.06 -0.06 -0.01 0.01 0.02 0.02 0.02 0.02 0.03 -0.05 -0.05 -0.05 -0.05	0.00 -0.01 -0.01 -0.01 -0.02 -0.04 -0.05 -0.06 -0.06 -0.01 0.01 0.02 0.02 0.02 0.02 0.02 0.02	0.00 0.00 0.00 0.00 0.00 0.00 0.00 0.0	0.71 0.70 0.70 0.70 0.70 0.70 0.70 0.70 0.70 0.71 0.75 0.75 0.77 0.77 0.77 0.77 0.73 0.73 0.73 0.73 0.73 0.75 0.75 0.75 0.77	0.51 0.50 0.50 0.50 0.50 0.50 0.50 0.50 0.50 0.50 0.52 0.57 0.57 0.57 0.57 0.57 0.56 0.56 0.58 0.53 0.53 0.53 0.53 0.53	0.21 0.20 0.20 0.20 0.20 0.20 0.20 0.20	0.88 0.87 0.87 0.88 0.88 0.88 0.90 0.91 0.92 0.91 0.90 0.00 0.00 0.00 0.00 0.00 0.00 0.00 0.00 0.00 0.00 0.00	0.61 0.62 0.62 0.62 0.62 0.63 0.64 0.66 0.67 0.67 0.66 0.65 0.64 0.65 0.65 0.65 0.65	0.26 0.26 0.26 0.26 0.26 0.26 0.26 0.26	0.69 0.69 0.68 0.68 0.68 0.69 0.70 0.72 0.73 0.74 0.73 0.73 0.73 0.72 0.71 0.70 0.70 0.70	0.50 0.49 0.49 0.49 0.49 0.50 0.50 0.52 0.54 0.55 0.55 0.55 0.55 0.54 0.53 0.52 0.54 0.53 0.52 0.54 0.53 0.55	0.20 0.19 0.19 0.19 0.19 0.19 0.19 0.18 0.18 0.18 0.19 0.19 0.19 0.19 0.19 0.19 0.19 0.19	0.61 0.60 0.60 0.60 0.60 0.61 0.61 0.62 0.63 0.65	0.44 0.44 0.43 0.43 0.44 0.44 0.46 0.47 0.48 0.49 0.48 0.48 0.48 0.49 0.48 0.49 0.48 0.49 0.49 0.48 0.49 0.46 0.47 0.46 0.47 0.46 0.47 0.46 0.47 0.48 0.49	e 0.17 0.17 0.17 0.16 0.16 0.16 0.17 0.17 0.17 0.17 0.17 0.17 0.17 0.17	0.52 0.51 0.50 0.50 0.50 0.50 0.50 0.50 0.51 0.53 0.56 0.57 0.57 0.56 0.53 0.54 0.53 0.51 0.53 0.55 0.55 0.50	0.35 0.34 0.34 0.33 0.33 0.33 0.35 0.37 0.39 0.40 0.40 0.40 0.39 0.38 0.37 0.35 0.34 0.35	e -0.17 -0.17 -0.17 -0.17 -0.17 -0.16 -0.16 -0.16 -0.16 -0.16 -0.16 -0.16 -0.16 -0.16 -0.16 -0.16 -0.16 -0.16 -0.17 -0.17 -0.17 -0.17 -0.17 -0.17 -0.17 -0.17 -0.17 -0.17 -0.17 -0.17 -0.17 -0.16	0.45 0.44 0.44 0.43 0.43 0.42 0.42 0.42 0.46 0.48 0.48 0.48 0.48 0.48 0.48 0.49 0.44 0.44 0.45 0.45 0.46 0.47	0.32 0.31 0.31 0.31 0.30 0.29 0.29 0.30 0.31 0.35 0.35 0.35 0.35 0.35 0.35 0.35 0.35 0.35 0.34	e -0.13 -0.1	0.12 0.12 0.12 0.12 0.11 0.09 0.08 0.06 0.05 0.06 0.08 0.10 0.13 0.14 0.15 0.15 0.15 0.10 0.08	0.09 0.09 0.09 0.09 0.07 0.05 0.04 0.03 0.04 0.06 0.08 0.10 0.11 0.12 0.13 0.13 0.12 0.10 0.07	-0.03 -0.03			
2-May 3-May 4-May 5-May 6-May 7-May 8-May 10-May 11-May 12-May 14-May 15-May 15-May 16-May 17-May 19-May 21	0.00 -0.01 -0.01 -0.01 -0.02 -0.04 -0.06 -0.06 -0.03 -0.01 0.02 0.02 0.02 0.03 0.02 -0.05 -0.06 -0.06 -0.03	0.00 -0.01 -0.01 -0.01 -0.02 -0.06 -0.06 -0.06 -0.00 -0.01 -0.02 -0.02 -0.02 -0.02 -0.02 -0.02 -0.02 -0.05 -0.05 -0.05 -0.05 -0.05 -0.05 -0.05 -0.05 -0.05 -0.05 -0.05 -0.05 -0.05 -0.05	0.00 0.00 0.00 0.00 0.00 0.00 0.00 0.0	0.71 0.70 0.70 0.70 0.70 0.70 0.70 0.70 0.70 0.71 0.75 0.78 0.77 0.77 0.76 0.77 0.76 0.73 0.73 0.73 0.73 0.73 0.75 0.79	0.51 0.50 0.50 0.50 0.50 0.50 0.50 0.50 0.50 0.52 0.57 0.57 0.57 0.57 0.57 0.56 0.54 0.53 0.53 0.53 0.53 0.53 0.53	0.21 0.20 0.20 0.20 0.20 0.20 0.20 0.20	0.88 0.87 0.87 0.87 0.88 0.88 0.88 0.89 0.90 0.91 0.92 0.93 0.92 0.91 0.90 0.00 0.00 0.00 0.00 0.00 0.00 0.00 0.00 0.00 0.00 0.00	0.61 0.62 0.62 0.62 0.62 0.63 0.64 0.66 0.67 0.67 0.66 0.65 0.64 0.64 0.65 0.65 0.65 0.66 0.65	0.26 0.26 0.26 0.26 0.26 0.26 0.26 0.26	0.69 0.69 0.68 0.68 0.68 0.69 0.70 0.72 0.73 0.74 0.73 0.73 0.73 0.72 0.70 0.70 0.70 0.70 0.70 0.70 0.70	0.50 0.49 0.49 0.49 0.49 0.50 0.50 0.52 0.54 0.55 0.55 0.55 0.51 0.51 0.51 0.52 0.53	0.20 0.19 0.19 0.19 0.19 0.19 0.18 0.18 0.18 0.19 0.19 0.19 0.19 0.19 0.19 0.19	0.61 0.60 0.60 0.60 0.60 0.61 0.62 0.63 0.65 0.65 0.65 0.64 0.64 0.62 0.62 0.62 0.63 0.65 0.65 0.65	0.44 0.44 0.44 0.43 0.43 0.43 0.44 0.46 0.47 0.48 0.49 0.48 0.49 0.49 0.46 0.45 0.45 0.45 0.45 0.45 0.45 0.45 0.45 0.45 0.46 0.47 0.46 0.47 0.48 0.49	e 0.17 0.17 0.17 0.17 0.17 0.16 0.16 0.17 0.17 0.17 0.17 0.17 0.17 0.17 0.17	0.52 0.51 0.50 0.50 0.50 0.50 0.50 0.50 0.51 0.53 0.56 0.57 0.57 0.56 0.55 0.55 0.54 0.53 0.51 0.51 0.53 0.50	0.35 0.34 0.34 0.33 0.33 0.33 0.35 0.37 0.40 0.40 0.40 0.39 0.38 0.35 0.37 0.39	e -0.17 -0.17 -0.17 -0.17 -0.16 -0.16 -0.16 -0.16 -0.16 -0.16 -0.16 -0.16 -0.17 -0.17 -0.17 -0.17 -0.17 -0.17 -0.17 -0.17 -0.17 -0.17 -0.17 -0.17 -0.17 -0.17 -0.17 -0.17 -0.16 -0.16 -0.16 -0.16 -0.16 -0.16 -0.16 -0.16 -0.16 -0.16 -0.16 -0.16 -0.16 -0.16 -0.16 -0.17 -0.17 -0.17 -0.17 -0.17 -0.17 -0.17 -0.17 -0.17 -0.17 -0.16 -0.16 -0.16 -0.16 -0.16 -0.16 -0.16 -0.16 -0.16 -0.16 -0.16 -0.16 -0.16 -0.16 -0.17 -0.17 -0.17 -0.17 -0.17 -0.17 -0.17 -0.17 -0.17 -0.16 -0.17 -0.17 -0.17 -0.17 -0.17 -0.17 -0.17 -0.17 -0.17 -0.17 -0.17 -0.17 -0.17 -0.17 -0.16 -0.16 -0.16 -0.16 -0.16 -0.16 -0.16 -0.16 -0.16 -0.16 -0.16 -0.16 -0.16 -0.16 -0.16 -0.16 -0.16 -0.16 -0.16 -0.17 -0.1	0.45 0.44 0.44 0.43 0.43 0.42 0.42 0.42 0.46 0.48 0.48 0.48 0.48 0.48 0.48 0.49 0.40 0.40 0.40 0.41 0.42 0.42 0.44 0.44 0.44 0.45 0.48 0.48 0.48 0.48 0.48 0.48 0.49	0.32 0.31 0.31 0.30 0.29 0.29 0.30 0.31 0.33 0.34 0.35 0.35 0.35 0.35 0.35 0.35 0.35 0.35 0.35 0.35 0.35 0.36 0.36 0.37 0.39 0.39 0.39 0.39 0.39 0.39 0.39 0.30 0.31 0.31 0.30 0.31 0.31 0.31 0.32 0.33 0.34 0.35	e -0.13 -0.1	0.12 0.12 0.12 0.12 0.11 0.09 0.08 0.06 0.05 0.06 0.10 0.12 0.13 0.14 0.15 0.15 0.13 0.10 0.06	0.09 0.09 0.09 0.09 0.09 0.07 0.05 0.04 0.06 0.08 0.10 0.11 0.12 0.13 0.12 0.10 0.07	-0.03 -0.03 -0.03 -0.03 -0.03 -0.03 -0.03 -0.02 -0.02 -0.02 -0.03			
2-May 3-May 5-May 6-May 7-May 10-May 11-May 12-May 13-May 15-May 15-May 12-May 13-May	0.00 -0.01 -0.01 -0.02 -0.04 -0.05 -0.06 -0.06 -0.06 -0.02 -0.02 -0.02 -0.03 -0.02 -0.05 -0.05 -0.05 -0.06 -0.05 -	0.00 -0.01 -0.01 -0.01 -0.02 -0.04 -0.04 -0.01 -0.02 -0.02 -0.02 -0.02 -0.02 -0.02 -0.02 -0.05 -0.06 -0.05 -0.06 -0.05 -0.06 -0.05 -0.06 -0.05 -0.06 -0.05 -0.06 -0.05 -0.06 -0.05 -0.06 -0.05 -0.06 -0.05 -0.06 -0.05 -0.06	0.00 0.00 0.00 0.00 0.00 0.00 0.00 0.0	0.71 0.70 0.70 0.70 0.70 0.70 0.70 0.70	0.51 0.50 0.50 0.50 0.50 0.50 0.50 0.50 0.50 0.50 0.55 0.57 0.57 0.57 0.57 0.56 0.56 0.53 0.53 0.53 0.53 0.53 0.53 0.53 0.59	0.21 0.20 0.20 0.20 0.20 0.20 0.20 0.20	0.88 0.87 0.87 0.88 0.88 0.89 0.90 0.91 0.92 0.92 0.93 0.90 0.90 0.90 0.90 0.90 0.90 0.90	0.61 0.61 0.62 0.62 0.62 0.63 0.64 0.67 0.66 0.67 0.66 0.65 0.65 0.64 0.64 0.64 0.65 0.65 0.67 0.71 0.71	0.26 0.26 0.26 0.26 0.26 0.26 0.26 0.26	0.69 0.69 0.68 0.68 0.68 0.69 0.70 0.72 0.73 0.73 0.73 0.73 0.72 0.71 0.70 0.71 0.70 0.71 0.70 0.71 0.70 0.71 0.70 0.71 0.70 0.71 0.70	0.50 0.49 0.49 0.49 0.49 0.50 0.50 0.50 0.52 0.55 0.55 0.54 0.52 0.51 0.52 0.52 0.53 0.52 0.53	0.20 0.19 0.19 0.19 0.19 0.19 0.19 0.18 0.18 0.19 0.19 0.19 0.19 0.19 0.19 0.19 0.19	0.61 0.61 0.60 0.60 0.60 0.61 0.61 0.63 0.65 0.65 0.65 0.62 0.62 0.62 0.62 0.63	0.44 0.44 0.44 0.43 0.43 0.44 0.45 0.47 0.48 0.49 0.48 0.48 0.48 0.49 0.51	e 0.17 0.17 0.17 0.17 0.16 0.16 0.16 0.17 0.17 0.17 0.17 0.17 0.17 0.17 0.17	0.52 0.51 0.50	0.35 0.34 0.34 0.33 0.33 0.33 0.33 0.35 0.37 0.39 0.40 0.40 0.40 0.39 0.34 0.35 0.34 0.36 0.36 0.37	e -0.17 -0.17 -0.17 -0.17 -0.17 -0.16 -0.16 -0.16 -0.16 -0.16 -0.16 -0.16 -0.16 -0.16 -0.16 -0.16 -0.16 -0.16 -0.16 -0.16 -0.16 -0.16 -0.17 -0.17 -0.17 -0.17 -0.17 -0.17 -0.17 -0.17 -0.17 -0.17 -0.17 -0.17 -0.17 -0.17 -0.16 -0.16 -0.16 -0.16 -0.16 -0.16 -0.17 -0.1	0.45 0.44 0.44 0.43 0.42 0.42 0.42 0.42 0.44 0.46 0.48 0.48 0.48 0.48 0.45 0.45 0.45 0.45 0.45 0.45 0.45 0.45	0.32 0.31 0.31 0.30 0.29 0.29 0.30 0.31 0.33 0.35 0.35 0.35 0.35 0.32 0.31 0.30 0.31 0.30 0.35 0.35 0.35 0.35 0.36 0.37 0.30 0.31	e -0.13 -0.1	0.12 0.12 0.12 0.12 0.12 0.12 0.12 0.12	0.09 0.09 0.09 0.09 0.09 0.07 0.05 0.04 0.03 0.04 0.08 0.10 0.13 0.12 0.13 0.12 0.10 0.05 0.07 0.09 0.09 0.09 0.09 0.09 0.09 0.09	-0.03 -0.03 -0.03 -0.03 -0.03 -0.03 -0.02 -0.02 -0.03			
2-May 3-May 4-May 5-May 6-May 8-May 8-May 11-May 11-May 12-May 13-May 14-May 12-May 12	0.00 -0.01 -0.01 -0.01 -0.02 -0.05 -0.06 -0.03 -0.01 -0.02 -0.02 -0.02 -0.02 -0.03 -0.01 -0.02 -0.02 -0.03 -0.01 -0.02 -0.02 -0.03 -0.04 -0.02 -0.03 -0.04 -0.03 -0.04 -0.05 -	0.00 -0.01 -0.01 -0.02 -0.04 -0.05 -0.06 -0.06 -0.01 -0.01 -0.02 -0.02 -0.05 -0.06 -0.06 -0.06 -0.06 -0.06 -0.06 -0.06 -0.06 -0.07 -0.09 -	0.00 0.00 0.00 0.00 0.00 0.00 0.00 0.0	0.71 0.70 0.70 0.70 0.70 0.70 0.70 0.70	0.51 0.50 0.50 0.50 0.50 0.50 0.50 0.50 0.50 0.50 0.50 0.52 0.57 0.57 0.57 0.57 0.57 0.56 0.54 0.53 0.53 0.53 0.53 0.53 0.53 0.59	0.21 0.20 0.20 0.20 0.20 0.20 0.20 0.20	0.88 0.87 0.87 0.87 0.88 0.88 0.88 0.99 0.91 0.92 0.92 0.90 0.90 0.90 0.90 0.90 0.90	0.61 0.62 0.62 0.62 0.62 0.62 0.63 0.64 0.66 0.67 0.67 0.66 0.64 0.64 0.64 0.64 0.65 0.69 0.70 0.71 0.71	0.26 0.26 0.26 0.26 0.26 0.26 0.26 0.26	0.69 0.69 0.68 0.68 0.68 0.69 0.69 0.70 0.72 0.73 0.73 0.73 0.72 0.71 0.70	0.50 0.49 0.49 0.49 0.50 0.50 0.52 0.54 0.55 0.55 0.55 0.54 0.53 0.52 0.54 0.55 0.55 0.55 0.55 0.55 0.55 0.55	0.20 0.19 0.19 0.19 0.19 0.19 0.18 0.18 0.18 0.19 0.19 0.19 0.19 0.19 0.19 0.19 0.19	0.61 0.60 0.60 0.60 0.60 0.61 0.61 0.62 0.63 0.65 0.65 0.65 0.65 0.64 0.64 0.62 0.62 0.63 0.66 0.66 0.66 0.66 0.66 0.66 0.66	0.44 0.44 0.44 0.43 0.43 0.44 0.46 0.47 0.48 0.48 0.48 0.48 0.49 0.48 0.49 0.48 0.49 0.51	e 0.17 0.17 0.17 0.17 0.17 0.16 0.16 0.16 0.17 0.17 0.17 0.17 0.17 0.17 0.17 0.17	0.52 0.51 0.50 0.50 0.50 0.50 0.50 0.50 0.51 0.53 0.55 0.57 0.57 0.57 0.53 0.59 0.50 0.50 0.50 0.50 0.50 0.50 0.50	0.35 0.34 0.33 0.33 0.33 0.33 0.35 0.37 0.39 0.35 0.37 0.40 0.40 0.40 0.40 0.40 0.40 0.40 0.4	e 0.17 -0.17 -0.17 -0.17 -0.17 -0.17 -0.16 -0.16 -0.16 -0.16 -0.16 -0.16 -0.16 -0.16 -0.16 -0.16 -0.16 -0.16 -0.16 -0.16 -0.16 -0.16 -0.17	0.45 0.44 0.44 0.43 0.42 0.42 0.44 0.45 0.48 0.48 0.48 0.48 0.48 0.48 0.49 0.49 0.40 0.40 0.40 0.40 0.40 0.40	0.32 0.31 0.31 0.30 0.29 0.29 0.29 0.30 0.31 0.33 0.35 0.35 0.35 0.35 0.35 0.35 0.34 0.32 0.34 0.32 0.34 0.32 0.34 0.34 0.35	e	Nyd 12 0.12 0.12 0.12 0.12 0.11 0.09 0.08 0.06 0.05 0.06 0.05 0.10 0.12 0.13 0.15 0.15 0.15 0.10 0.00 0.00 0.00 0.00	0.09 0.09 0.09 0.09 0.07 0.05 0.04 0.06 0.10 0.11 0.12 0.13 0.13 0.12 0.07 0.05 0.04 0.06 0.10 0.12 0.12 0.12 0.07 0.07 0.09 0.09 0.09 0.09 0.09 0.09	-0.03 -0.03 -0.03 -0.03 -0.03 -0.03 -0.03 -0.02 -0.02 -0.03			
2-May 4-May 4-May 4-May 4-May 4-May 6-May 7-May 10-May 11-May 11-May 11-May 11-May 12-May 12-	0.00 -0.01 -0.01 -0.01 -0.02 -0.04 -0.05 -0.06 -0.06 -0.02 -0.02 -0.02 -0.03 -0.02 -0.05 -0.05 -0.05 -0.06 -0.05 -	0.00 -0.01 -0.01 -0.01 -0.02 -0.04 -0.04 -0.01 -0.02 -0.02 -0.02 -0.02 -0.02 -0.02 -0.02 -0.05 -0.06 -0.05 -0.06 -0.05 -0.06 -0.05 -0.06 -0.05 -0.06 -0.05 -0.06 -0.05 -0.06 -0.05 -0.06 -0.05 -0.06 -0.05 -0.06 -0.05 -0.06	0.00 0.00 0.00 0.00 0.00 0.00 0.00 0.0	0.71 0.70 0.70 0.70 0.70 0.70 0.70 0.70	0.51 0.50 0.50 0.50 0.50 0.50 0.50 0.50 0.50 0.50 0.55 0.57 0.57 0.57 0.57 0.56 0.56 0.53 0.53 0.53 0.53 0.53 0.53 0.53 0.59	0.21 0.20 0.20 0.20 0.20 0.20 0.20 0.20	0.88 0.87 0.87 0.88 0.88 0.89 0.90 0.91 0.92 0.92 0.93 0.90 0.90 0.90 0.90 0.90 0.90 0.90	0.61 0.61 0.62 0.62 0.62 0.63 0.64 0.67 0.66 0.67 0.66 0.65 0.65 0.64 0.64 0.64 0.65 0.65 0.67 0.71 0.71	0.26 0.26 0.26 0.26 0.26 0.26 0.26 0.26	0.69 0.69 0.68 0.68 0.68 0.69 0.70 0.72 0.73 0.73 0.73 0.73 0.72 0.71 0.70 0.71 0.70 0.71 0.70 0.71 0.70 0.71 0.70 0.71 0.70 0.71 0.70	0.50 0.49 0.49 0.49 0.49 0.50 0.50 0.50 0.52 0.55 0.55 0.54 0.52 0.51 0.52 0.52 0.53 0.52 0.53	0.20 0.19 0.19 0.19 0.19 0.19 0.19 0.18 0.18 0.19 0.19 0.19 0.19 0.19 0.19 0.19 0.19	0.61 0.61 0.60 0.60 0.60 0.61 0.61 0.63 0.65 0.65 0.65 0.62 0.62 0.62 0.62 0.63	0.44 0.44 0.44 0.43 0.43 0.44 0.45 0.47 0.48 0.49 0.48 0.48 0.48 0.49 0.51	e 0.17 0.17 0.17 0.17 0.16 0.16 0.16 0.17 0.17 0.17 0.17 0.17 0.17 0.17 0.17	0.52 0.51 0.50	0.35 0.34 0.34 0.33 0.33 0.33 0.33 0.35 0.37 0.39 0.40 0.40 0.40 0.39 0.34 0.35 0.34 0.36 0.36 0.37	e -0.17 -0.17 -0.17 -0.17 -0.17 -0.16 -0.16 -0.16 -0.16 -0.16 -0.16 -0.16 -0.16 -0.16 -0.16 -0.16 -0.16 -0.16 -0.16 -0.16 -0.16 -0.16 -0.17 -0.17 -0.17 -0.17 -0.17 -0.17 -0.17 -0.17 -0.17 -0.17 -0.17 -0.17 -0.17 -0.17 -0.16 -0.16 -0.16 -0.16 -0.16 -0.16 -0.17 -0.1	0.45 0.44 0.44 0.43 0.42 0.42 0.42 0.42 0.44 0.46 0.48 0.48 0.48 0.48 0.45 0.45 0.45 0.45 0.45 0.45 0.45 0.45	0.32 0.31 0.31 0.30 0.29 0.29 0.30 0.31 0.33 0.35 0.35 0.35 0.35 0.32 0.31 0.30 0.31 0.30 0.35 0.35 0.35 0.35 0.36 0.37 0.30 0.31	e -0.13 -0.1	0.12 0.12 0.12 0.12 0.12 0.12 0.12 0.12	0.09 0.09 0.09 0.09 0.09 0.07 0.05 0.04 0.03 0.04 0.08 0.10 0.13 0.12 0.13 0.12 0.10 0.05 0.07 0.09 0.09 0.09 0.09 0.09 0.09 0.09	-0.03 -0.03 -0.03 -0.03 -0.03 -0.03 -0.02 -0.02 -0.03			

Table 4. Daily Mean Flows (cfs) Between Base and Project Description Model Scenarios and Their Difference (Hydrology 2 minus Hydrology 1) at All Channel Nodes During April

									,	BJ		• •			odes	Duii		him									
Date		Node 6			Node 9			Node 12			Node 49			Node 50			Node 54			Node 94			Node 124			Node 14	
1-Apr	Hydr #1 2984	Hydr #2 662	Difference 2323	Hydr #1 2235	Hydr #2 333	Difference 1902	Hydr #1 2165	Hydr #2 299	Difference 1866	Hydr #1 5024	Hydr #2 3052	Difference -1972	Hydr #1 5393	Hydr #2 3321	Difference -2072	Hydr #1 629	Hydr #2 269	Difference -360	Hydr#1 -404	Hydr #2 -678	Difference -274	Hydr #1 -2329	-2137	Difference 192	Hydr #1 -334	Hydr #2 -447	Difference -113
2-Apr	3064	865	2199	2407	497	1910	2378	460	1918	4282	2379	-1903	4567	2564	-2072	637	326	-311	-563	-727	-274	-2329	-2137	276	-428	-447	-61
3-Apr	3067	973	2094	2411	594	1817	2382	561	1820	3729	1928	-1800	4023	2126	-1897	637	354	-283	-512	-651	-139	-2534	-2259	275	-413	-464	-51
4-Apr	3067	974	2093	2414	600	1814	2382	565	1818	3132	1345	-1787	3489	1605	-1884	634	347	-287	-441	-590	-149	-2578	-2306	271	-385	-442	-57
5-Apr	3069	976	2093	2419	610	1809	2387	573	1814	2498	706	-1793	2901	1014	-1886	632	342	-290	-394	-549	-156	-2583	-2319	264	-369	-429	-60
6-Apr	3071	977	2093	2420	610	1810	2388	573	1815	1556	-251	-1807	1766	-130	-1896	634	342	-291	-448	-605	-157	-2640	-2378	262	-405	-466	-62
7-Apr 8-Apr	3073 3077	981 982	2092 2095	2422 2430	608 615	1814 1814	2391 2393	573 574	1818 1819	736 -73	-1081 -1900	-1817 -1827	579 -568	-1323 -2483	-1902 -1915	636 633	349 343	-287 -290	-454 -479	-609 -637	-156 -158	-2672 -2692	-2407 -2430	265 262	-415 -447	-475 -509	-60 -61
9-Apr	3083	1000	2093	2444	644	1799	2402	596	1806	-525	-2334	-1809	-1182	-3077	-1913	631	336	-295	-396	-554	-158	-2486	-2430	257	-447	-495	-61
10-Apr	3086	1023	2063	2460	706	1754	2430	675	1755	-39	-1789	-1750	-721	-2567	-1846	627	329	-298	-169	-328	-159	-2098	-1854	245	-297	-356	-60
11-Apr	3083	1023	2060	2466	719	1747	2457	716	1742	2533	803	-1729	1734	-85	-1819	623	325	-298	76	-87	-163	-1875	-1650	225	-101	-165	-64
12-Apr	3075	1010	2066	2455	700	1755	2460	706	1754	5115	3338	-1777	4676	2811	-1864	622	326	-296	109	-53	-162	-1896	-1657	238	-64	-127	-64
13-Apr	3069	998	2071	2440	674	1766	2435	671	1764	6353	4545	-1808	6307	4403	-1904	622	328	-294	97	-62	-160	-1840	-1598	241	-71	-134	-63
14-Apr	3062	977	2085	2427	648	1779	2419	638	1781	6723	4898	-1826	6940	5019	-1921	623	334	-289	9	-145	-154	-1894	-1640	253	-116	-177	-61
15-Apr 16-Apr	3059 3059	963 961	2096 2097	2414 2404	608 582	1806 1822	2419 2395	625 585	1794 1809	6665 6353	4830 4516	-1835 -1837	7056 6797	5127 4868	-1929 -1929	627 630	342 348	-285 -282	-69 -196	-222 -347	-154 -151	-2087 -2354	-1820 -2080	267 274	-159 -229	-220 -288	-60 -58
17-Apr	3060	964	2097	2404	583	1822	2377	555	1822	6025	4191	-1834	6481	4553	-1929	631	348	-283	-304	-454	-151	-2534	-2080	274	-225	-344	-56 -57
18-Apr	3062	965	2097	2405	584	1822	2370	544	1827	5006	3189	-1818	5592	3675	-1917	632	347	-284	-457	-609	-152	-2705	-2431	271	-393	-450	-57
19-Apr	3065	968	2097	2411	588	1822	2372	545	1828	3233	1432	-1801	4016	2111	-1905	633	348	-285	-517	-672	-155	-2864	-2594	270	-448	-508	-59
20-Apr	3069	972	2097	2417	596	1821	2381	553	1828	1173	-629	-1802	1627	-261	-1887	632	346	-286	-522	-678	-156	-2918	-2651	268	-461	-521	-60
21-Apr	3074	977	2097	2426	602	1824	2391	561	1830	-111	-1941	-1830	-376	-2291	-1915	631	346	-285	-517	-672	-155	-2939	-2670	269	-468	-528	-59
22-Apr	3081	985	2097	2438	613	1825	2396	566	1829	-816	-2643	-1827	-1493	-3408	-1915	630	346	-284	-502	-657	-155	-2843	-2577	266	-485	-545	-60
23-Apr 24-Apr	3089 3091	1017 1030	2072 2061	2459 2475	673 722	1786 1753	2416 2453	622 705	1794 1748	-829 670	-2625 -1069	-1796 -1738	-1537 -66	-3421 -1904	-1884 -1838	626 623	336 330	-290 -293	-353 -19	-506 -177	-153 -158	-2459 -1967	-2200 -1730	259 237	-426 -187	-485 -248	-59 -61
25-Apr	3086	1030	2061	2473	721	1752	2472	705	1748	3694	1951	-1743	2944	1114	-1830	624	328	-295	150	-177	-162	-1786	-1750	227	-41	-105	-64
26-Apr	3078	1012	2066	2455	702	1753	2463	710	1753	5824	4035	-1789	5550	3672	-1877	627	327	-300	162	-1	-164	-1710	-1477	233	-21	-85	-65
27-Apr	3072	1003	2069	2437	679	1759	2435	678	1757	6482	4669	-1813	6593	4686	-1907	630	329	-301	74	-89	-163	-1681	-1447	234	-72	-136	-64
28-Apr	3067	898	2169	2427	597	1830	2416	589	1827	6339	4493	-1846	6656	4713	-1943	631	314	-318	-47	-216	-169	-1767	-1525	242	-141	-207	-67
29-Apr	1712	748	964	1456	470	986	1501	466	1035	5488	3877	-1611	5849	4156	-1692	434	283	-151	-203	-329	-126	-1890	-1679	211	-214	-268	-54
30-Apr	670	616	53	398	361	37	404	366	37	4128	3417	-711	4406	3661	-745	259	246	-13	-228	-253	25	-1934	-1801	133	-220	-231	-11
		Node 310	)		Node 388	3		Node 412			Node 421			Node 422			Node 423			Node 429			Node 434	4			
Date	Hydr #1	Node 310 Hydr #2	) Difference	Hydr #1	Node 388 Hydr #2	3 Difference	Hydr #1	Node 412 Hydr #2	Difference	Hydr #1	Node 421 Hydr #2	Difference	Hydr #1	Node 422 Hydr #2	Difference	Hydr #1		Difference	Hydr #1		Difference	Hydr #1	Node 434 Hydr #2	4 Difference			
Date 1-Apr	Hydr #1 152		Difference -423	Hydr #1 879			6492		Difference -772	Hydr #1 3956		Difference -425	Hydr #1 3968			2178		Difference -315	2247	Hydr #2 1932	Difference -315	6978	Hydr #2 5912				
1-Apr 2-Apr	152 2	Hydr #2 -271 -393	Difference -423 -396	879 873	Hydr #2 773 738	Difference -105 -134	6492 6498	Hydr #2 5720 5505	-772 -993	3956 3923	Hydr #2 3531 3364	-425 -559	3968 3925	Hydr #2 3543 3367	Difference -424 -558	2178 2124	Hydr #2 1862 1733	Difference -315 -390	2247 2170	Hydr #2 1932 1780	-315 -390	6978 6140	Hydr #2 5912 4945	Difference -1066 -1195			
1-Apr 2-Apr 3-Apr	152 2 -90	-271 -393 -459	-423 -396 -369	879 873 872	773 738 731	Difference -105 -134 -141	6492 6498 6501	Hydr #2 5720 5505 5481	-772 -993 -1020	3956 3923 3907	Hydr #2 3531 3364 3312	-425 -559 -595	3968 3925 3902	Hydr #2 3543 3367 3307	Difference -424 -558 -595	2178 2124 2094	Hydr #2 1862 1733 1686	-315 -390 -407	2247 2170 2123	Hydr #2 1932 1780 1716	-315 -390 -407	6978 6140 5499	Hydr #2 5912 4945 4289	Difference -1066 -1195 -1210			
1-Apr 2-Apr 3-Apr 4-Apr	152 2 -90 -198	-271 -393 -459 -565	-423 -396 -369 -367	879 873 872 877	773 738 731 736	-105 -134 -141 -141	6492 6498 6501 6548	5720 5505 5481 5528	-772 -993 -1020 -1020	3956 3923 3907 3920	Hydr #2 3531 3364 3312 3325	-425 -559 -595 -595	3968 3925 3902 3910	Hydr #2 3543 3367 3307 3315	-424 -558 -595 -595	2178 2124 2094 2085	1862 1733 1686 1676	-315 -390 -407 -408	2247 2170 2123 2101	1932 1780 1716 1693	-315 -390 -407 -408	6978 6140 5499 4954	5912 4945 4289 3753	-1066 -1195 -1210 -1201			
1-Apr 2-Apr 3-Apr 4-Apr 5-Apr	152 2 -90 -198 -327	-271 -393 -459 -565 -695	-423 -396 -369 -367 -368	879 873 872	773 738 731 736 736	-105 -134 -141 -141 -142	6492 6498 6501 6548 6556	Hydr #2 5720 5505 5481 5528 5535	-772 -993 -1020 -1020 -1021	3956 3923 3907 3920 3921	Hydr #2 3531 3364 3312 3325 3324	-425 -559 -595 -595 -597	3968 3925 3902 3910 3907	Hydr #2 3543 3367 3307	-424 -558 -595 -595 -597	2178 2124 2094 2085 2078	1862 1733 1686 1676 1667	-315 -390 -407 -408 -411	2247 2170 2123 2101 2072	1932 1780 1716 1693 1662	-315 -390 -407 -408 -410	6978 6140 5499 4954 4389	5912 4945 4289 3753 3187	Difference -1066 -1195 -1210 -1201 -1202			
1-Apr 2-Apr 3-Apr 4-Apr	152 2 -90 -198	-271 -393 -459 -565	-423 -396 -369 -367	879 873 872 877	773 738 731 736	-105 -134 -141 -141	6492 6498 6501 6548	5720 5505 5481 5528	-772 -993 -1020 -1020	3956 3923 3907 3920	Hydr #2 3531 3364 3312 3325	-425 -559 -595 -595	3968 3925 3902 3910	Hydr #2 3543 3367 3307 3315 3310	-424 -558 -595 -595	2178 2124 2094 2085	1862 1733 1686 1676	-315 -390 -407 -408	2247 2170 2123 2101	1932 1780 1716 1693	-315 -390 -407 -408	6978 6140 5499 4954	5912 4945 4289 3753	-1066 -1195 -1210 -1201			
1-Apr 2-Apr 3-Apr 4-Apr 5-Apr 6-Apr	152 2 -90 -198 -327 -495	-271 -393 -459 -565 -695 -866	-423 -396 -369 -367 -368 -371	879 873 872 877 877 874	773 738 731 736 736 731	Difference -105 -134 -141 -141 -142 -142	6492 6498 6501 6548 6556 6559	Hydr #2 5720 5505 5481 5528 5535 5535	-772 -993 -1020 -1020 -1021 -1023	3956 3923 3907 3920 3921 3918	Hydr #2 3531 3364 3312 3325 3324 3319	-425 -559 -595 -595 -597 -600	3968 3925 3902 3910 3907 3902	Hydr #2 3543 3367 3307 3315 3310 3302	-424 -558 -595 -595 -597 -600	2178 2124 2094 2085 2078 2070	Hydr #2 1862 1733 1686 1676 1667 1657	-315 -390 -407 -408 -411 -413	2247 2170 2123 2101 2072 2031	Hydr #2 1932 1780 1716 1693 1662 1618	-315 -390 -407 -408 -410 -413	6978 6140 5499 4954 4389 3469	Hydr #2 5912 4945 4289 3753 3187 2263	Difference -1066 -1195 -1210 -1201 -1202 -1206			
1-Apr 2-Apr 3-Apr 4-Apr 5-Apr 6-Apr 7-Apr 8-Apr 9-Apr	152 2 -90 -198 -327 -495 -621 -759 -824	Hydr #2 -271 -393 -459 -565 -695 -866 -992 -1131 -1192	-423 -396 -369 -367 -368 -371 -371 -371 -368	879 873 872 877 877 874 869 870 869	Hydr #2 773 738 731 736 736 731 727 727	Difference -105 -134 -141 -141 -142 -142 -142 -143 -142	6492 6498 6501 6548 6556 6559 6556 6600 6649	5720 5505 5481 5528 5535 5535 5529 5569 5631	-772 -993 -1020 -1020 -1021 -1023 -1028 -1031 -1018	3956 3923 3907 3920 3921 3918 3918 3953 3978	Hydr #2 3531 3364 3312 3325 3324 3319 3316 3350 3383	-425 -559 -595 -595 -597 -600 -601 -603 -595	3968 3925 3902 3910 3907 3902 3899 3934 3959	Hydr #2 3543 3367 3307 3315 3310 3302 3298 3331 3365	-424 -558 -595 -595 -597 -600 -602 -603 -594	2178 2124 2094 2085 2078 2070 2072 2088 2106	Hydr #2 1862 1733 1686 1676 1667 1657 1656 1667 1690	-315 -390 -407 -408 -411 -413 -416 -421 -416	2247 2170 2123 2101 2072 2031 2000 1998 2004	Hydr #2 1932 1780 1716 1693 1662 1618 1583 1578 1591	-315 -390 -407 -408 -410 -413 -417 -420 -413	6978 6140 5499 4954 4389 3469 2400 1415 597	Hydr #2 5912 4945 4289 3753 3187 2263 1189 194 -612	Difference -1066 -1195 -1210 -1201 -1202 -1206 -1211 -1221 -1209			
1-Apr 2-Apr 3-Apr 4-Apr 5-Apr 6-Apr 7-Apr 8-Apr 9-Apr 10-Apr	152 2 -90 -198 -327 -495 -621 -759 -824 -621	Hydr #2 -271 -393 -459 -565 -695 -866 -992 -1131 -1192 -975	-423 -396 -369 -367 -368 -371 -371 -371 -368 -354	879 873 872 877 877 874 869 870 869 912	Hydr #2 773 738 731 736 736 731 727 727 727 779	Difference -105 -134 -141 -141 -142 -142 -142 -143 -142 -133	6492 6498 6501 6548 6556 6559 6556 6600 6649 6775	5720 5505 5481 5528 5535 5535 5529 5569 5631 5768	-772 -993 -1020 -1020 -1021 -1023 -1028 -1031 -1018 -1007	3956 3923 3907 3920 3921 3918 3918 3953 3978 4106	Hydr #2 3531 3364 3312 3325 3324 3319 3316 3350 3383 3545	-425 -559 -595 -595 -597 -600 -601 -603 -595 -562	3968 3925 3902 3910 3907 3902 3899 3934 3959 4084	Hydr #2 3543 3367 3307 3315 3310 3302 3298 3331 3365 3522	Difference -424 -558 -595 -595 -597 -600 -602 -603 -594 -562	2178 2124 2094 2085 2078 2070 2072 2088 2106 2223	Hydr #2 1862 1733 1686 1676 1667 1657 1656 1667 1690 1833	-315 -390 -407 -408 -411 -413 -416 -421 -416 -391	2247 2170 2123 2101 2072 2031 2000 1998 2004 2091	Hydr #2 1932 1780 1716 1693 1662 1618 1583 1578 1591	-315 -390 -407 -408 -410 -413 -417 -420 -413 -393	6978 6140 5499 4954 4389 3469 2400 1415 597 394	Hydr #2 5912 4945 4289 3753 3187 2263 1189 194 -612 -773	Difference -1066 -1195 -1210 -1201 -1202 -1206 -1211 -1221 -1209 -1167			
1-Apr 2-Apr 3-Apr 4-Apr 5-Apr 6-Apr 7-Apr 8-Apr 9-Apr 10-Apr 11-Apr	152 2 -90 -198 -327 -495 -621 -759 -824 -621 -37	Hydr #2 -271 -393 -459 -565 -695 -866 -992 -1131 -1192 -975 -384	Difference -423 -396 -369 -367 -368 -371 -371 -371 -368 -354 -346	879 873 872 877 877 874 869 870 869 912 989	Hydr #2 773 738 731 736 736 731 727 727 727 779 855	Difference -105 -134 -141 -141 -142 -142 -142 -143 -143 -133 -134	6492 6498 6501 6548 6556 6559 6556 6600 6649 6775	Hydr #2 5720 5505 5481 5528 5535 5535 5535 5529 5669 5631 5768 5860	-772 -993 -1020 -1020 -1021 -1023 -1028 -1031 -1018 -1007 -1011	3956 3923 3907 3920 3921 3918 3918 3953 3978 4106 4262	Hydr #2 3531 3364 3312 3325 3324 3319 3316 3350 3383 3545 3696	-425 -559 -595 -595 -597 -600 -601 -603 -595 -562 -566	3968 3925 3902 3910 3907 3902 3899 3934 3959 4084 4251	Hydr #2 3543 3367 3307 3315 3310 3302 3298 3331 3365 3522 3688	Difference -424 -558 -595 -595 -597 -600 -602 -603 -594 -562 -563	2178 2124 2094 2085 2078 2070 2072 2088 2106 2223 2424	Hydr #2  1862  1733  1686  1676  1667  1657  1656  1667  1690  1833  2031	Difference -315 -390 -407 -408 -411 -413 -416 -421 -416 -391 -394	2247 2170 2123 2101 2072 2031 2000 1998 2004 2091 2316	Hydr #2 1932 1780 1716 1693 1662 1618 1583 1578 1591 1697 1928	-315 -390 -407 -408 -410 -413 -417 -420 -413 -393 -389	6978 6140 5499 4954 4389 3469 2400 1415 597 394 2265	Hydr #2 5912 4945 4289 3753 3187 2263 1189 194 -612 -773 1111	Difference -1066 -1195 -1210 -1201 -1202 -1206 -1211 -1221 -1209 -1167 -1154			
1-Apr 2-Apr 3-Apr 4-Apr 5-Apr 6-Apr 7-Apr 8-Apr 9-Apr 10-Apr 11-Apr 12-Apr	152 2 -90 -198 -327 -495 -621 -759 -824 -621 -37 416	Hydr #2 -271 -393 -459 -565 -695 -866 -992 -1131 -1192 -975 -384 -56	-423 -396 -369 -367 -368 -371 -371 -371 -368 -354 -346 -360	879 873 872 877 877 874 869 870 869 912 989	Hydr #2 773 738 731 736 736 731 727 727 727 779 855 861	Difference -105 -134 -141 -141 -142 -142 -142 -142 -143 -142 -133 -134 -135	6492 6498 6501 6548 6556 6559 6556 6600 6649 6775 6872 6893	Hydr #2 5720 5505 5481 5528 5535 5535 5529 5569 5631 5768 5860 5885	-772 -993 -1020 -1020 -1021 -1023 -1028 -1031 -1018 -1007 -1011 -1008	3956 3923 3907 3920 3921 3918 3918 3953 3978 4106 4262 4288	Hydr #2 3531 3364 3312 3325 3324 3319 3316 3350 3383 3545 3696 3714	-425 -559 -595 -595 -597 -600 -601 -603 -595 -562 -566 -574	3968 3925 3902 3910 3907 3902 3899 3934 3959 4084 4251 4288	Hydr #2 3543 3367 3307 3315 3310 3302 3298 3331 3365 3522 3688 3714	Difference -424 -558 -595 -595 -597 -600 -602 -603 -594 -562 -563 -573	2178 2124 2094 2085 2078 2070 2072 2088 2106 2223 2424 2496	Hydr #2 1862 1733 1686 1676 1667 1657 1656 1667 1690 1833 2031 2094	Difference -315 -390 -407 -408 -411 -413 -416 -421 -416 -391 -394 -403	2247 2170 2123 2101 2072 2031 2000 1998 2004 2091 2316 2448	Hydr #2 1932 1780 1716 1693 1662 1618 1583 1578 1591 1697 1928 2047	-315 -390 -407 -408 -410 -413 -417 -420 -413 -393 -389 -401	6978 6140 5499 4954 4389 3469 2400 1415 597 394 2265 4975	Hydr #2 5912 4945 4289 3753 3187 2263 1189 194 -612 -773 1111 3796	Difference -1066 -1195 -1210 -1201 -1202 -1206 -1211 -1221 -1209 -1167 -1154 -1179			
1-Apr 2-Apr 3-Apr 4-Apr 5-Apr 6-Apr 7-Apr 8-Apr 9-Apr 10-Apr 11-Apr	152 2 -90 -198 -327 -495 -621 -759 -824 -621 -37	Hydr #2 -271 -393 -459 -565 -695 -866 -992 -1131 -1192 -975 -384	Difference -423 -396 -369 -367 -368 -371 -371 -371 -368 -354 -346	879 873 872 877 877 874 869 870 869 912 989	Hydr #2 773 738 731 736 736 731 727 727 727 779 855	Difference -105 -134 -141 -141 -142 -142 -142 -143 -143 -133 -134	6492 6498 6501 6548 6556 6559 6556 6600 6649 6775	Hydr #2 5720 5505 5481 5528 5535 5535 5535 5529 5669 5631 5768 5860	-772 -993 -1020 -1020 -1021 -1023 -1028 -1031 -1018 -1007 -1011	3956 3923 3907 3920 3921 3918 3918 3953 3978 4106 4262	Hydr #2 3531 3364 3312 3325 3324 3319 3316 3350 3383 3545 3696	-425 -559 -595 -595 -597 -600 -601 -603 -595 -562 -566	3968 3925 3902 3910 3907 3902 3899 3934 3959 4084 4251	Hydr #2 3543 3367 3307 3315 3310 3302 3298 3331 3365 3522 3688	Difference -424 -558 -595 -595 -597 -600 -602 -603 -594 -562 -563	2178 2124 2094 2085 2078 2070 2072 2088 2106 2223 2424	Hydr #2  1862  1733  1686  1676  1667  1657  1656  1667  1690  1833  2031	Difference -315 -390 -407 -408 -411 -413 -416 -421 -416 -391 -394	2247 2170 2123 2101 2072 2031 2000 1998 2004 2091 2316	Hydr #2 1932 1780 1716 1693 1662 1618 1583 1578 1591 1697 1928	-315 -390 -407 -408 -410 -413 -417 -420 -413 -393 -389	6978 6140 5499 4954 4389 3469 2400 1415 597 394 2265	Hydr #2 5912 4945 4289 3753 3187 2263 1189 194 -612 -773 1111	Difference -1066 -1195 -1210 -1201 -1202 -1206 -1211 -1221 -1209 -1167 -1154			
1-Apr 2-Apr 3-Apr 4-Apr 5-Apr 6-Apr 7-Apr 8-Apr 9-Apr 10-Apr 11-Apr 12-Apr 13-Apr	152 2 -90 -198 -327 -495 -621 -759 -824 -621 -37 416 586	Hydr #2 -271 -393 -459 -565 -695 -866 -992 -1131 -1192 -975 -384 -56 -218	Difference -423 -396 -369 -367 -368 -371 -371 -371 -368 -354 -346 -360 -368	879 873 872 877 877 874 869 870 869 912 989 996	Hydr #2 773 738 731 736 736 731 727 727 727 729 855 861 853	Difference -105 -134 -141 -141 -142 -142 -142 -143 -142 -133 -134 -135 -136	6492 6498 6501 6548 6556 6559 6556 6600 6649 6775 6872 6893	Hydr #2 5720 5505 5481 5528 5535 5529 5669 5631 5768 5860 5885 5883	-772 -993 -1020 -1020 -1021 -1023 -1028 -1031 -1018 -1007 -1011 -1008 -989	3956 3923 3907 3920 3921 3918 3918 3953 3978 4106 4262 4288 4262	Hydr #2 3531 3364 3312 3325 3324 3319 3316 3350 3383 3545 3696 3714 3681	-425 -559 -595 -595 -597 -600 -601 -603 -595 -562 -566 -574 -581	3968 3925 3902 3910 3907 3902 3899 3934 3959 4084 4251 4288 4267	Hydr #2 3543 3367 3307 3315 3310 3302 3298 3331 3365 3522 3688 3714 3685	Difference -424 -558 -595 -595 -597 -600 -602 -603 -594 -562 -563 -573 -581	2178 2124 2094 2085 2070 2072 2088 2106 2223 2424 2496 2486	Hydr #2 1862 1733 1686 1676 1667 1657 1656 1667 1690 1833 2031 2094	Difference -315 -390 -407 -408 -411 -413 -416 -421 -416 -391 -394 -403	2247 2170 2123 2101 2072 2031 2000 1998 2004 2091 2316 2448 2487	Hydr #2 1932 1780 1716 1693 1662 1618 1583 1578 1591 1697 1928 2047	-315 -390 -407 -408 -410 -413 -417 -420 -413 -393 -389 -401 -405	6978 6140 5499 4954 4389 3469 2400 1415 597 394 2265 4975 6662	Hydr #2 5912 4945 4289 3753 3187 2263 1189 194 -612 -773 1111 3796 5463	Difference -1066 -1195 -1210 -1201 -1202 -1206 -1211 -1221 -1209 -1167 -1154 -1179 -1199			
1-Apr 2-Apr 3-Apr 3-Apr 5-Apr 6-Apr 7-Apr 8-Apr 9-Apr 10-Apr 11-Apr 12-Apr 13-Apr 15-Apr 15-Apr	152 2 -90 -198 -327 -495 -621 -759 -824 -621 -37 416 586 579 508 387	Hydr #2 -271 -393 -459 -565 -695 -866 -992 -1131 -1192 -975 -384 -56 -218 -205 -131 -9	Difference -423 -396 -369 -367 -368 -371 -371 -368 -354 -360 -368 -377 -378	879 873 872 877 877 874 869 870 869 912 989 996 989 971 953	Hydr #2 773 738 731 736 736 731 727 727 727 779 855 861 853 834 815 796	Difference -105 -134 -141 -141 -142 -142 -143 -144 -133 -144 -133 -134 -135 -136 -137 -138	6492 6498 6501 6548 6556 6559 6556 6600 6649 6775 6872 6897 6749 6655	Hydr #2 5720 5505 5481 5528 5535 5535 5535 5535 5691 5661 5768 5860 5885 5883 5752 5644 5598	-772 -993 -1020 -1020 -1021 -1023 -1028 -1031 -1018 -1007 -1011 -1008 -989 -997 -1011 -1018	3956 3923 3907 3920 3921 3918 3918 3953 3978 4106 4262 4288 4262 4207 4147	Hydr #2 3531 3364 3312 3325 3324 3319 3316 3350 3383 3545 3696 3714 3681 3691 3691 3559	-425 -559 -595 -595 -597 -600 -601 -603 -595 -562 -566 -574 -581 -586	3968 3925 3902 3910 3907 3902 3899 3934 3959 4084 4251 4288 4267 4213 4153	Hydr #2 3543 3367 3307 3307 3310 3302 3298 3331 3365 3522 3688 3714 3685 3626 3564 3496	Difference -424 -558 -595 -597 -600 -602 -603 -594 -563 -573 -581 -587	2178 2124 2094 2085 2070 2072 2088 2106 2223 2424 2496 2486 2424 2346 2260	Hydr #2 1862 1733 1686 1676 1667 1657 1656 1667 1690 1833 2031 2094 2081 2019	Difference -315 -390 -407 -408 -411 -413 -416 -421 -416 -391 -403 -405 -405 -402	2247 2170 2123 2101 2072 2031 2000 1998 2004 2091 2316 2448 2487 2448 2385 2335	Hydr #2 1932 1780 1716 1693 1662 1618 1583 1578 1591 1998 2047 2082 2043 1981	-315 -390 -407 -408 -410 -413 -417 -420 -413 -393 -389 -401 -405 -404 -402	6978 6140 5499 4954 4389 2400 1415 597 394 2265 4975 2766 7766 7838	Hydr #2 5912 4945 4289 3753 3187 2263 1189 194 -612 -773 1111 3796 5463 6260 6559	Difference -1066 -1195 -1210 -1201 -1202 -1206 -1221 -1221 -1229 -1167 -1154 -1179 -1199 -1207 -1208			
1-Apr 2-Apr 3-Apr 4-Apr 5-Apr 6-Apr 7-Apr 8-Apr 9-Apr 10-Apr 11-Apr 12-Apr 13-Apr 14-Apr 15-Apr 16-Apr	152 2 -90 -198 -327 -495 -621 -759 -824 -621 -37 416 586 579 508 387 262	Hydr #2 -271 -393 -459 -565 -695 -866 -896 -1131 -1192 -975 -384 -56 -218 -205 -311 -9 -116	Difference -423 -396 -369 -367 -368 -371 -371 -371 -368 -354 -346 -360 -368 -373 -377 -378	879 873 872 877 877 874 869 870 869 912 989 996 989 971 953 953 934	Hydr #2 773 738 731 736 736 731 727 727 727 727 779 855 861 853 834 815 796	Difference -105 -134 -141 -141 -142 -142 -143 -143 -142 -133 -134 -135 -136 -137 -138 -138 -141	6492 6498 6501 6548 6556 6556 6600 6649 6775 6872 6893 6872 6749 6655 6616	Hydr #2 5720 5505 5481 5528 5535 5535 5535 5569 5631 5768 5880 5883 5752 5644 5598	-772 -993 -1020 -1020 -1021 -1023 -1028 -1031 -1018 -1007 -1011 -1008 -989 -997 -1011 -1018 -1020	3956 3923 3907 3920 3921 3918 3918 3953 3978 4106 4262 4288 4262 4207 4147 4074 3998	Hydr #2 3531 3364 3312 3325 3324 3319 3316 3350 3383 3545 3696 3714 3681 3621 3559 3485	-425 -559 -595 -597 -600 -601 -603 -595 -562 -562 -564 -581 -586 -587 -588	3968 3925 3902 3910 3907 3902 3899 3934 3959 4084 4251 4288 4267 4213 4086 4014	Hydr #2 3543 3367 3307 3315 3310 3302 3298 3331 3365 3522 3688 3714 3685 3626 3564 3496	Difference -424 -558 -595 -597 -600 -602 -603 -594 -562 -563 -573 -581 -587 -589 -590 -591	2178 2124 2094 2085 2070 2072 2088 2106 2223 2424 2496 2486 2424 2346 2260 2176	Hydr #2 1862 1733 1686 1676 1667 1657 1656 1667 1690 1833 2031 2094 2081 2019 1945 1860 1779	Difference -315 -390 -407 -408 -411 -413 -416 -391 -394 -403 -405 -405 -400 -397	2247 2170 2123 2101 2072 2031 2000 1998 2004 2091 2316 2448 2487 2448 2385 2335 2266	Hydr #2 1932 1780 1716 1693 1662 1618 1578 1591 1697 1928 2047 2082 2043 1981 1933	-315 -390 -407 -408 -410 -413 -417 -420 -413 -393 -389 -401 -405 -405 -404 -402 -399	6978 6140 5499 4954 4389 3469 2400 1415 597 394 2265 4975 6662 7466 7765 7838	Hydr #2 5912 4945 4945 4929 3753 3187 2263 1194 -612 -773 1111 3796 5463 6260 6559	Difference -1066 -1195 -1210 -1201 -1202 -1206 -1211 -1221 -1209 -1167 -1154 -1179 -1205 -1207 -1208			
1-Apr 2-Apr 3-Apr 4-Apr 5-Apr 6-Apr 7-Apr 8-Apr 10-Apr 11-Apr 12-Apr 13-Apr 14-Apr 15-Apr 17-Apr 18-Apr	152 2 -90 -198 -327 -495 -621 -759 -824 -621 -37 416 586 579 508 387 262 62	Hydr #2 -271 -393 -459 -565 -695 -866 -992 -1131 -1192 -975 -384 56 218 205 131 9 -116	Difference -423 -396 -369 -367 -368 -371 -371 -371 -364 -346 -360 -368 -373 -377 -378 -379 -378	879 873 872 877 877 874 869 912 989 996 989 971 953 934 909 898	Hydr #2 773 738 731 736 736 737 727 727 727 729 855 861 853 834 815 796 755	Difference -105 -134 -141 -141 -141 -142 -142 -142 -143 -142 -133 -134 -135 -136 -137 -138 -138 -134 -141 -143	6492 6498 6501 6556 6559 6556 6660 6649 6775 6872 6897 6749 6655 6616	Hydr #2 5720 5505 5481 5528 5535 5529 5569 5631 5768 5860 5885 5860 5885 5752 5644 5598	-772 -993 -1020 -1021 -1023 -1028 -1031 -1018 -1007 -1011 -1008 -989 -997 -1011 -1012 -1020 -1022	3956 3923 3907 3920 3921 3918 3918 3953 3978 4106 4262 4288 4262 4207 4147 4074 3998 3946	Hydr #2 3531 3364 3312 3325 3324 3319 3316 3350 3383 3545 3696 3714 3681 3621 3559 3485 3407	-425 -559 -595 -597 -600 -601 -603 -595 -562 -566 -574 -581 -586 -587 -588 -591 -596	3968 3925 3902 3910 3907 3902 3899 3934 3959 4084 4251 4288 4267 4213 4153 4086 4014 3949	Hydr #2 3543 3367 3307 3307 3315 3310 3302 298 3331 3365 3522 3688 3714 3685 3626 3564 3496 3423	Difference -424 -558 -595 -595 -597 -600 -602 -603 -594 -562 -563 -573 -581 -587 -588 -590 -5991 -595	2178 2124 2094 2085 2078 2070 2072 2088 2106 2223 2424 2496 2486 2424 2346 2260 2176 2085	Hydr #2 1862 1733 1686 1676 1667 1657 1656 1667 12094 1833 1830 1945 1845 1866 1867 1945	Difference -315 -390 -407 -408 -411 -413 -416 -421 -416 -391 -394 -403 -405 -402 -400 -400 -397 -399	2247 2170 2123 2101 2072 2031 2000 1998 2004 2091 2316 2448 2487 2448 2385 2335 2266 2172	Hydr #2 1932 1780 1716 1693 1662 1618 1583 1578 1591 1697 1928 2047 2082 2043 1981 1933 1867	-315 -390 -407 -408 -410 -413 -417 -420 -413 -393 -389 -401 -405 -404 -402	6978 6140 5499 4954 4389 3469 2400 1415 597 394 2265 4975 6662 7466 7765 7838 7741	Hydr #2 5912 4945 4945 4945 3753 3187 2263 1189 -612 -773 1111 3796 5463 6260 6559 6630 66529 5782	Difference -1066 -1195 -1210 -1201 -1201 -1202 -1206 -1211 -1221 -1209 -1167 -1154 -1179 -1199 -1205 -1207 -1208 -1212 -1208			
1-Apr 2-Apr 3-Apr 4-Apr 5-Apr 6-Apr 7-Apr 8-Apr 9-Apr 11-Apr 12-Apr 12-Apr 14-Apr 15-Apr 16-Apr 17-Apr 18-Apr	152 2 -90 -198 -327 -495 -621 -759 -824 -621 -37 416 586 579 508 387 262 -268	Hydr #2 -271 -393 -459 -565 -695 -866 -992 -1131 -1192 -975 -384 -56 218 205 131 -9 -116 -313 -636	Difference -423 -396 -369 -367 -368 -371 -371 -371 -371 -374 -368 -354 -346 -368 -373 -377 -378 -379 -375 -368	879 873 872 877 874 869 870 869 912 989 996 998 971 953 934 909 898 897	Hydr #2 773 738 731 736 736 737 727 727 727 727 727 759 855 861 853 834 815 796 769 755	Difference -105 -134 -141 -141 -142 -142 -143 -144 -133 -134 -135 -136 -137 -138 -138 -144 -144	6492 6498 6501 65548 6556 6559 6556 6600 6649 6775 6872 6872 6749 6655 6616 6607	Hydr #2 5720 5505 5481 5528 5535 5535 5529 5631 5768 5885 5883 5752 5644 5598 5586 5586	-772 -993 -1020 -1020 -1021 -1023 -1028 -1031 -1018 -1007 -1011 -1008 -989 -997 -1011 -1018 -1002 -1022 -1023	3956 3923 3907 3920 3921 3918 3918 3958 4106 4262 4282 4262 4207 4147 4074 3998 3946 3926	Hydr #2 3531 3364 3312 3325 3324 3319 3316 3350 3383 3545 3696 3714 3681 3691 3559 3485 3407 3350 3327	-425 -559 -595 -595 -597 -600 -601 -603 -595 -566 -574 -581 -586 -587 -588 -591 -599	3968 3925 3902 3910 3907 3902 3899 3934 3959 4084 4251 4287 4213 4153 4086 4014 3949 3913	Hydr #2 3543 3367 3315 3310 3302 3298 3331 3365 3522 3688 3714 3685 3626 3564 3496 3423 3354	Difference -424 -558 -595 -595 -595 -597 -600 -602 -603 -594 -562 -563 -573 -581 -587 -588 -590 -591 -595	2178 2124 2094 2085 2070 2072 2085 2106 2223 2424 2496 2486 2424 2346 2260 2176 2085 2085	Hydr #2 1862 1733 1686 1676 1667 1657 1656 1667 1690 1893 2031 2094 2081 2019 1945 1860 1779 1686	315 -390 -407 -408 -411 -413 -416 -421 -416 -391 -394 -403 -405 -400 -397 -3997 -399 -404	2247 2170 2123 2101 2072 2031 2000 1998 2004 2091 2316 2448 2487 2448 2385 2335 2266 2172	Hydr #2 1932 1780 1716 1693 1662 1618 1583 1578 1591 1692 2047 2082 2043 1981 1993 1867 1773	-315 -390 -407 -408 -410 -413 -417 -420 -413 -393 -389 -401 -405 -405 -404 -402 -399 -400 -403	6978 6140 5499 4954 4389 3469 2400 1415 597 394 2265 4975 6662 7466 7765 7838 7741 6988 5540	Hydr #2 5912 4945 4289 3753 3187 2263 1189 194 -612 -773 1111 3796 5463 6250 6559 6630 6559 6630 6559 4336	Difference -1066 -1195 -1210 -1201 -1201 -1202 -1206 -1211 -1221 -1229 -1167 -1154 -1179 -1199 -1205 -1207 -1208 -1212 -1208 -1212 -1208 -1212			
1-Apr 2-Apr 3-Apr 4-Apr 5-Apr 6-Apr 7-Apr 8-Apr 10-Apr 11-Apr 12-Apr 13-Apr 14-Apr 15-Apr 16-Apr 17-Apr 18-Apr 19-Apr	152 2 -90 -198 -327 -495 -621 -759 -824 -621 -37 416 586 579 508 387 262 62	Hydr #2 -271 -393 -459 -565 -695 -866 -992 -1131 -1192 -975 -384 56 218 205 131 9 -116	Difference -423 -396 -369 -367 -368 -371 -371 -371 -364 -346 -360 -368 -373 -377 -378 -379 -378	879 873 872 877 877 874 869 912 989 996 989 971 953 934 909 898	Hydr #2 773 738 731 736 736 737 727 727 727 729 855 861 853 834 815 796 755	Difference -105 -134 -141 -141 -141 -142 -142 -142 -143 -142 -133 -134 -135 -136 -137 -138 -138 -134 -141 -143	6492 6498 6501 6556 6559 6556 6660 6649 6775 6872 6897 6749 6655 6616	Hydr #2 5720 5505 5481 5528 5535 5529 5569 5631 5768 5860 5885 5860 5885 5752 5644 5598	-772 -993 -1020 -1021 -1023 -1028 -1031 -1018 -1007 -1011 -1008 -989 -997 -1011 -1012 -1020 -1022	3956 3923 3907 3920 3921 3918 3918 3953 3978 4106 4262 4288 4262 4207 4147 4074 3998 3946	Hydr #2 3531 3364 3312 3325 3324 3319 3316 3350 3383 3545 3696 3714 3681 3621 3559 3485 3407	-425 -559 -595 -597 -600 -601 -603 -595 -562 -566 -574 -581 -586 -587 -588 -591 -596	3968 3925 3902 3910 3907 3902 3899 3934 3959 4084 4251 4288 4267 4213 4153 4086 4014 3949	Hydr #2 3543 3367 3307 3307 3315 3310 3302 298 3331 3365 3522 3688 3714 3685 3626 3564 3496 3423	Difference -424 -558 -595 -595 -597 -600 -602 -603 -594 -562 -563 -573 -581 -587 -588 -590 -5991 -595	2178 2124 2094 2085 2078 2070 2072 2088 2106 2223 2424 2496 2486 2424 2346 2260 2176 2085	Hydr #2 1862 1733 1686 1676 1667 1657 1656 1667 12094 1833 1830 1945 1845 1866 1867 1945	Difference -315 -390 -407 -408 -411 -413 -416 -421 -416 -391 -394 -403 -405 -402 -400 -400 -397 -399	2247 2170 2123 2101 2072 2031 2000 1998 2004 2091 2316 2448 2487 2448 2385 2335 2266 2172	Hydr #2 1932 1780 1716 1693 1662 1618 1583 1578 1591 1697 1928 2047 2082 2043 1981 1933 1867	-315 -390 -407 -408 -410 -413 -417 -420 -413 -393 -389 -401 -405 -404 -402	6978 6140 5499 4954 4389 3469 2400 1415 597 394 2265 4975 6662 7466 7765 7838 7741	Hydr #2 5912 4945 4945 4945 3753 3187 2263 1189 -612 -773 1111 3796 5463 6260 6559 6630 66529 5782	Difference -1066 -1195 -1210 -1201 -1201 -1202 -1206 -1211 -1221 -1209 -1167 -1154 -1179 -1199 -1205 -1207 -1208 -1212 -1208			
1-Apr 2-Apr 3-Apr 4-Apr 5-Apr 6-Apr 7-Apr 8-Apr 9-Apr 11-Apr 12-Apr 12-Apr 14-Apr 15-Apr 16-Apr 17-Apr 18-Apr	152 2 -90 -198 -327 -495 -621 -759 -824 -621 -37 416 586 579 387 262 62 62 62 62 62 62 62 62 62 62 62 62	Hydr #2 -271 -393 -459 -565 -695 -866 -992 -1131 -1192 -975 -384 -56 -218 -205 -131 -9 -116 -313 -636 -1021	Difference -423 -396 -369 -369 -367 -368 -371 -371 -368 -354 -346 -360 -368 -377 -378 -377 -378 -379 -375 -368 -371	879 873 872 877 877 874 869 912 989 989 971 989 971 989 971 953 989 971 989 971 989 989	Hydr #2 773 738 731 736 736 736 737 727 727 727 727 727 729 855 861 853 834 815 796 769 755 753	Difference -105 -134 -141 -141 -141 -142 -142 -142 -143 -142 -133 -134 -135 -136 -137 -138 -141 -144	6492 6498 6501 6548 6556 6559 6556 6600 6649 6775 6893 6872 6749 6655 6616 6607 6610	Hydr #2 5720 5505 5481 5528 5535 5535 5529 5669 5681 5768 5860 5883 5752 5644 5598 5586 5586 5586 5586 5586	-772 -993 -1020 -1020 -1021 -1023 -1028 -1031 -1011 -1007 -1011 -1008 -989 -997 -1011 -1018 -1020 -1022 -1023 -1023	3956 3923 3907 3920 3921 3918 3918 3953 3978 4106 4262 4262 4262 4262 4207 4074 3998 3946 3926	Hydr #2 3531 3364 3312 3325 3324 3319 3316 3350 3383 3545 3696 3714 3681 3651 3559 3485 3407 3350 3327	-425 -559 -595 -595 -597 -600 -601 -603 -595 -562 -566 -574 -581 -586 -587 -596 -596 -596	3968 3925 3902 3910 3907 3907 3909 3899 4084 4288 4267 4213 4086 4014 3949 3913 3905	Hydr #2 3543 3367 3310 3310 3302 3298 3331 3365 3522 3688 3714 3685 3626 3564 3496 3423 3354 3314 3304	Difference -424 -558 -595 -595 -595 -600 -602 -603 -594 -562 -563 -573 -581 -587 -588 -590 -591 -595 -599 -602	2178 2124 2094 2085 2078 2070 2072 2088 2106 2223 2424 2496 2486 2424 2496 2486 2424 2560 2176 2085 2004 2004	Hydr #2 1862 1862 1863 1686 1676 1667 1657 1656 1667 1893 2031 2094 2081 2019 1945 1860 1779 1686 1620 1603	315 -390 -407 -408 -411 -413 -416 -421 -416 -391 -394 -405 -405 -400 -397 -399 -399 -404 -407	2247 2170 2123 2101 2072 2031 2000 1998 2004 2091 2316 2448 2487 2448 2487 2485 2385 2366 2172 2077	Hydr #2 1932 1716 1693 1662 1618 1583 1578 1591 1697 1928 2047 2082 2043 1981 1933 1867 1773 1674 1569	-315 -390 -407 -408 -410 -411 -417 -420 -413 -393 -389 -401 -405 -405 -404 -402 -399 -400 -400 -406	6978 6140 5499 4954 4389 3469 2400 1415 597 394 2265 4975 6662 7765 7838 7741 6988 5540	Hydr #2 5912 4945 4289 3753 3187 2263 1189 194 -612 -773 1111 3796 5463 6260 6559 5782 4336 2249	Difference -1066 -1066 -1195 -1210 -1220 -1206 -1211 -1221 -1229 -1167 -1154 -1179 -1195 -1207 -1208 -1212 -1206 -1211 -1206 -1206 -1206 -1206 -1206 -1206 -1206 -1206 -1206 -1206 -1206 -1206 -1206 -1206 -1206 -1206 -1206			
1-Apr 2-Apr 3-Apr 4-Apr 5-Apr 6-Apr 7-Apr 8-Apr 10-Apr 11-Apr 12-Apr 13-Apr 14-Apr 15-Apr 15-Apr 17-Apr 18-Apr 19-Apr 20-Apr 21-Apr	152 2 -90 -198 -327 -495 -621 -759 -824 -621 -37 416 586 579 508 387 262 62 -62 -62 -62 -62 -62 -62 -62 -62	Hydr #2 -271 -393 -459 -565 -695 -866 -992 -1131 -1192 -975 -384 -56 -218 -205 -131 -9 -116 -313 -636 -1021 -1211	Difference -423 -396 -369 -367 -367 -368 -371 -371 -371 -368 -354 -346 -360 -368 -373 -377 -378 -379 -378 -379 -375 -368	879 873 872 877 877 877 878 869 870 869 912 989 996 989 971 953 934 909 898 897 898	Hydr #2 773 738 731 736 736 731 727 727 727 727 727 729 855 861 853 834 815 796 755 753 749	Difference -105 -134 -141 -141 -141 -142 -142 -143 -142 -133 -134 -135 -136 -137 -138 -138 -141 -143 -144 -144 -144	6492 6498 6501 6556 6556 6559 6556 6600 6649 6775 6872 6749 6655 6616 6607 6610 6610 6628	Hydr #2 5720 5505 5481 5528 5535 5535 5535 5529 5631 5768 5860 5885 5883 5752 5644 5598 5586 5588 5588	-772 -993 -1020 -1020 -1021 -1023 -1028 -1031 -1011 -1008 -989 -997 -1011 -1012 -1020 -1022 -1023 -1025 -1031	3956 3923 3907 3920 3921 3918 3918 3953 3978 4106 4262 4288 4262 4207 4147 4074 3998 3946 3926 3939	Hydr #2 3531 3364 3312 3325 3324 3319 3316 3350 3383 3545 3696 3714 3681 3681 3681 3681 3697 3350 3485 3407 3350 3327 3337	-425 -559 -595 -595 -597 -600 -601 -603 -595 -562 -566 -574 -586 -587 -586 -591 -596 -599 -601 -602	3968 3925 3902 3910 3907 3902 3899 4084 4251 4288 4267 4213 4153 4086 4014 3949 3913 3905 3917	Hydr #2 3543 3367 3310 3310 3302 3298 3331 3365 3522 3688 3714 3685 3626 3564 3493 3314 3314 3314	Difference -424 -558 -595 -595 -597 -600 -602 -603 -594 -562 -563 -573 -581 -587 -588 -590 -591 -595 -599 -602	2178 2124 2094 2085 2078 2070 2072 2088 2106 2223 2424 2496 2486 2424 2346 2260 2176 2085 2024 2010 2020	Hydr #2 1862 1733 1686 1676 1667 1657 1656 1667 1690 1833 2031 2094 2081 2019 1945 1860 1779 1686 1620 1603	315 -390 -407 -408 -411 -413 -416 -421 -416 -391 -394 -403 -405 -405 -400 -397 -399 -404 -407 -411	2247 2170 2123 2101 2072 2031 2000 1998 2004 2091 2316 2448 2487 2448 2385 2266 2172 2077 1996	Hydr #2 1932 1780 1716 1693 1662 1618 1583 1578 1591 1697 1928 2047 2082 2043 1981 1933 1867 1773 1674	-315 -390 -407 -408 -410 -413 -417 -420 -413 -393 -389 -401 -405 -404 -402 -399 -400 -406 -412	6978 6140 5499 4954 4389 3469 2400 1415 597 394 2265 7466 7765 7838 7741 6988 5540 3442 1584	Hydr #2 5912 4945 4289 3753 3187 2263 1189 194 -612 -773 1111 3796 5463 6260 6559 6630 6529 5782 4336 2249 374	Difference -1066 -1195 -1210 -1210 -1201 -1202 -1206 -1211 -1221 -1221 -1229 -1167 -1154 -1179 -1199 -1205 -1207 -1208 -1212 -1206 -1203 -1192 -1203 -1193			
1-Apr 2-Apr 3-Apr 4-Apr 5-Apr 6-Apr 7-Apr 8-Apr 10-Apr 11-Apr 12-Apr 13-Apr 14-Apr 15-Apr 16-Apr 17-Apr 18-Apr 19-Apr 20-Apr 21-Apr 22-Apr 22-Apr 22-Apr 24-Apr	152 2 -90 -198 -327 -495 -621 -759 -824 -621 -37 416 586 579 508 387 262 62 -268 -650 -837 -930 -864 -445	Hydr #2 -271 -393 -459 -565 -695 -866 -992 -1131 -1192 -975 -384 -366 -313 -313 -616 -313 -6102 -1211 -1304 -1204 -794	Difference -423 -396 -369 -367 -367 -371 -371 -371 -368 -354 -346 -360 -368 -373 -377 -378 -379 -375 -368 -371 -371 -378 -379 -379 -379 -379 -379 -379 -379 -379	879 873 872 877 877 877 874 869 912 989 996 989 971 953 934 909 898 897 898 897 898 887 881 887	Hydr #2 773 738 731 736 731 736 731 727 727 727 727 727 759 855 861 853 834 815 796 769 755 753 749 744 739 748	Difference -105 -134 -141 -141 -141 -142 -142 -143 -142 -133 -134 -135 -136 -137 -138 -138 -141 -143 -144 -144 -144 -143 -139 -133	6492 6498 6591 6556 6556 6556 6600 6649 6775 6872 6893 66749 6655 6610 6610 6610 6610 6628 6628 6628	Hydr #2 5720 5505 5481 5528 5535 5535 5535 5529 5631 5768 5860 5885 5880 5865 5865 5586 5586 55	-772 -993 -1020 -1020 -1021 -1023 -1028 -1031 -1018 -1007 -1011 -1008 -989 -997 -1011 -1018 -1022 -1023 -1023 -1025 -1023 -1029 -1003 -1029 -1008	3956 3923 3920 3920 3921 3918 3953 3978 4106 4262 4282 4262 4207 4147 4074 4074 3946 3926 3939 3939 3964 4036 4259	Hydr #2 3531 3364 3312 3325 3324 3319 3316 3350 3383 3545 3696 3714 3681 3621 3559 3485 3407 3350 3327 3350 3327 3350 3327 3363 3463	-425 -555 -595 -595 -597 -600 -601 -603 -595 -562 -564 -581 -588 -591 -596 -599 -601 -602 -601 -583	3968 3925 3902 3910 3907 3907 3909 3899 3934 4084 4251 4288 4267 4213 4153 4004 3914 3949 3913 3905 3917 3942 4015	Hydr #2 3543 3367 3307 3315 3310 3302 3298 3331 3365 3522 3688 3714 3685 3626 3564 3496 3423 3354 3314 3334 3343 3342 3435	Difference -424 -558 -595 -595 -597 -600 -602 -603 -594 -562 -563 -573 -581 -587 -588 -590 -591 -595 -599 -603 -601 -5862	2178 2124 2094 2085 2078 2070 2072 2088 2106 2223 2424 2496 2424 2346 2260 2176 2085 2024 2010 2020 2032 2032 2032 2032 2032 2032	Hydr #2 1862 1733 1686 1676 1657 1656 1667 1690 1833 2031 2094 2081 2019 1945 1860 1779 1686 1620 1603 1609 1618	315 -390 -407 -408 -411 -413 -416 -421 -416 -391 -394 -403 -405 -405 -400 -397 -399 -404 -407 -411 -414 -404	2247 2170 2123 2101 2072 2031 2000 1998 2004 2091 2316 2448 2487 2448 2385 2385 2172 2077 1976 1928 1928	Hydr #2 1932 1780 1716 1693 1662 1618 1583 1578 1591 1697 1928 2047 2082 2043 1981 1933 1867 1773 1674 1569 1516 1517	-315 -390 -407 -408 -410 -413 -417 -420 -413 -393 -389 -401 -405 -404 -402 -399 -400 -403 -406 -412 -411 -404	6978 6140 5499 4954 4389 3469 2400 1415 597 394 2265 4975 6675 6675 7838 7741 6988 5540 479 3442 1584 479	Hydr #2 5912 4945 4289 3753 3187 2263 1189 194 -612 -773 1111 3796 5463 6260 6559 6630 6559 5782 4336 2249 374 -735 -135	Difference -1066 -1195 -1210 -1201 -1201 -1206 -1211 -1221 -1221 -1221 -1225 -1154 -1179 -1199 -1106 -1207 -1208 -1212 -1208 -1212 -1206 -1203 -1192 -1211 -1214 -1194			
1-Apr 2-Apr 3-Apr 4-Apr 5-Apr 6-Apr 7-Apr 8-Apr 10-Apr 11-Apr 12-Apr 13-Apr 14-Apr 16-Apr 17-Apr 18-Apr 20-	152 2 90 -90 -198 -327 -495 -621 -759 -824 -621 -37 -416 -586 -579 -508 -62 -62 -62 -62 -62 -62 -62 -62 -62 -62	Hydr #2 -271 -393 -459 -565 -866 -992 -1131 -1192 -975 -384 -56 -218 -205 -131 -9 -116 -313 -636 -1021 -1211 -1304 -1230 -794 -187	Difference -423 -396 -369 -369 -367 -368 -371 -371 -368 -354 -346 -360 -368 -373 -377 -378 -379 -375 -368 -371 -374 -367 -348	879 873 872 877 877 877 869 870 989 912 989 971 989 971 953 934 909 898 897 898 897 898 897 898 897	Hydr #2 773 738 731 736 736 736 737 727 727 727 729 855 861 853 834 815 796 769 755 753 749 744 739 748 834 871	Difference -105 -134 -141 -141 -142 -142 -143 -144 -135 -136 -137 -138 -138 -141 -144 -144 -144 -143 -139 -133 -134	6492 6498 6591 6556 6556 6556 6606 6675 6775 872 6789 6872 6795 6616 6601 6619 6628 6636 6636 6737 6792	Hydr #2 5720 5505 5481 5528 5535 5535 5535 5539 5631 5768 5883 5758 5883 5759 5644 5598 5596 5603 5596 5603 5596 5608	-772 -993 -1020 -1020 -1020 -1021 -1023 -1028 -1031 -1007 -1011 -1008 -989 -997 -1011 -1018 -1022 -1023 -1025 -1021 -1029 -1008 -1008 -1008 -1008	3956 3923 3907 3920 3921 3918 3918 3953 4106 4262 4207 4074 3998 3946 3926 3926 3939 3964 4036 4059 4059 4059 4059 4059 4059 4059 4059	Hydr #2 3531 3364 3312 3325 3324 3319 3316 3350 3383 3545 3696 3714 3681 3659 3485 3407 3350 3327 3350 3327 3363 3456 3637 363 3456	-425 -559 -595 -597 -600 -601 -603 -595 -562 -566 -574 -588 -591 -599 -601 -602 -601 -580 -563 -574	3968 3925 3902 3910 3907 3902 3899 3934 4084 4251 4288 4267 4213 4113 4086 4014 3949 3913 3905 3917 3942 4015 4239 4375	Hydr #2 3543 3367 3307 3315 3310 3302 3298 3331 3365 3522 3688 3714 3685 3626 3496 3423 3334 3314 3304 3314 3342 3435 3627 3802	Difference -424 -558 -595 -595 -597 -600 -602 -603 -594 -562 -563 -573 -581 -587 -588 -590 -591 -599 -603 -601 -580 -580 -562	2178 2124 2094 2085 2078 2070 2072 2088 2070 2072 2080 2223 2424 2496 2486 2246 2246 225 2005 2005 2002 2002 2002 2002 2002	Hydr #2 1862 1733 1686 1676 1667 1657 1656 1667 1690 1833 2031 2094 2081 2019 1945 1860 1779 1686 1620 1603 1609 1618 1699 1944 2136	315 -390 -407 -408 -411 -413 -416 -421 -416 -391 -394 -405 -405 -402 -400 -397 -399 -404 -407 -411 -414 -404 -393 -410	2247 2170 2123 2101 2072 2031 2000 1998 2091 2316 2448 2487 2448 2385 2385 2366 2172 2077 1976 1928 1928 1928 1928	Hydr #2 1932 1780 1716 1693 1662 1618 1583 1578 1591 1697 1928 2047 2082 2043 1981 1933 1867 1773 1674 1569 1516 1517 1578	-315 -390 -407 -408 -410 -413 -417 -420 -413 -393 -389 -401 -405 -405 -400 -402 -399 -400 -403 -406 -411 -404 -404 -405 -405 -405	6978 6140 5499 4954 4389 2400 1415 597 394 2265 7466 7765 7838 7741 6988 5540 3442 133 479 -33 3443	Hydr #2 5912 4945 4289 3753 3187 2263 1189 194 -612 -773 1111 3796 5463 6260 6559 6630 6529 5782 4336 2249 374 -735 -1232 -414	Difference -1066 -1195 -1210 -1201 -1201 -1206 -1211 -1221 -1209 -1167 -1154 -1179 -1199 -1205 -1207 -1208 -1212 -1203 -1192 -1204 -1199 -11174 -11199 -11174 -11199 -11174 -11199 -11174 -11199 -11174 -11199 -11174 -11199 -11174			
1-Apr 2-Apr 3-Apr 4-Apr 5-Apr 6-Apr 7-Apr 10-Apr 11-Apr 13-Apr 13-Apr 14-Apr 17-Apr 19-Apr 19-Apr 20-Apr 21-Apr 21-Apr 22-Apr 23-Apr 24-Apr 23-Apr 24-Apr 23-Apr 24-Apr 23-Apr 24-Apr 23-Apr 24-Apr 23-Apr 24-Apr 23-Apr 24-Apr 23-Apr 24-Apr 23-Apr 24-Apr 23-Apr 24-Apr 23-Apr 24-Apr 23-Apr 24-Apr 23-Apr 24-Apr 23-Apr 24-Apr 23-Apr 24-Apr 24-Apr 25-Apr 26-Apr 26-Apr 26-Apr 26-Apr 27-Apr 27-Apr 28	152 2 -90 -198 -327 -429 -621 -759 -824 -621 -37 416 586 579 508 387 262 62 -620 -650 -837 -930 -864 -445 161	Hydr #2 -271 -393 -459 -565 -695 -866 -992 -1131 -1192 -975 -384 -56 218 -205 -131 -116 -313 -636 -1021 -1211 -1304 -1230 -794 -187	Difference -423 -396 -369 -369 -367 -368 -371 -371 -368 -354 -346 -360 -368 -377 -378 -377 -378 -377 -378 -379 -375 -367 -344 -349 -348 -349	879 873 877 877 877 877 874 869 870 989 996 989 971 953 934 998 887 881 887 887	Hydr #2 773 738 731 736 731 736 731 727 727 727 727 727 727 759 855 861 853 834 815 796 755 753 749 744 739 748 834 871	Difference -105 -134 -141 -141 -141 -142 -142 -142 -143 -143 -143 -135 -136 -137 -138 -134 -144 -144 -144 -144 -143 -139 -133 -137 -138 -138	6492 6498 6590 6550 6556 6600 6649 6775 6893 6872 6655 6610 6610 6610 6610 6628 6628 6628 6628 6639 6629 6629 6639 6639 6639 6639 6639	Hydr #2 5720 5505 5481 5528 5535 5535 5535 5536 5631 5768 5860 5885 5885 5885 5885 5586 5586 55	-772 -993 -1020 -1020 -1021 -1023 -1028 -1031 -1018 -1007 -1011 -1008 -989 -1011 -1018 -1020 -1022 -1023 -1025 -1031 -1029 -1008 -1008 -1008 -1008	3956 3923 3907 3920 3921 3918 3918 3958 4106 4262 4288 4262 4207 4147 4074 3946 3926 3939 3964 4036 4259 4376	Hydr #2 3531 3364 3312 3325 3324 3319 3316 3350 3383 3545 3696 3714 3681 3621 3559 3485 3407 3350 3327 3350 3327 3369 3327 3369 3327 3369 3379	-425 -595 -595 -597 -600 -601 -603 -595 -562 -562 -574 -581 -586 -587 -588 -596 -601 -602 -601 -602 -601 -580 -563 -578	3968 3925 3902 3910 3907 3902 3899 3934 4084 4251 4213 4153 4086 4014 3949 3913 3905 3917 3942 4015 4239 4375 4239 4375 4381	Hydr #2 3543 3367 3307 3315 3310 3302 3298 3331 3365 3522 3522 3522 3522 3524 3544 3314 3343 3314 3343 3314 3343 3314 3343 33677 3802 3801	Difference -424 -558 -595 -595 -595 -597 -600 -602 -603 -573 -581 -587 -588 -590 -692 -603 -601 -580 -562 -573 -580	2178 2124 2094 2085 2070 2072 2088 2106 2223 2424 2496 2486 2260 2085 2024 2010 2020 2032 2010 2020 2032 2032 2032	Hydr #2 1862 1733 1686 1676 1657 1656 1667 1659 1833 2031 2094 2081 2019 1945 1860 1679 1686 1620 1679 1699 1944 2136	Difference -315 -390 -407 -408 -411 -413 -416 -421 -416 -391 -403 -405 -402 -400 -397 -399 -404 -407 -411 -414 -404 -393 -410 -416	2247 2170 2123 2101 2072 2031 2000 1998 2004 2091 2316 2448 2487 2448 2385 2266 2172 2077 1976 1928 1928 1928 1928 2499 2460 2595	Hydr #2 1932 1780 1716 1693 1662 1618 1583 1578 1591 1697 1928 2047 2082 2043 1981 1933 1867 1773 1674 1578 1516 1517 1578 1803 2055 2179	-315 -390 -407 -408 -410 -413 -417 -420 -413 -393 -389 -401 -405 -404 -402 -399 -400 -412 -411 -404 -395 -405 -404	6978 6140 5499 4954 4389 2400 1415 597 394 2265 4975 6662 7466 7765 7838 7741 6988 5540 3442 1584 479 -33 759	Hydr #2 5912 4945 4289 3753 3187 2263 1189 -612 -773 1111 3796 5463 6250 6559 6530 6559 5782 4336 4374 -735 -1232 -414 4264	Difference -1066 -1066 -1195 -1210 -1220 -1220 -12206 -1221 -1229 -1154 -1179 -1199 -1207 -1208 -1207 -1208 -1211 -1206 -1203 -1192 -1211 -1214 -1199 -1174 -1179 -1174 -1179 -1203			
1-Apr 2-Apr 3-Apr 4-Apr 5-Apr 6-Apr 7-Apr 9-Apr 11-Apr 12-Apr 13-Apr 15-Apr 16-Apr 18-Apr 19-Apr 21-Apr 22-Apr 22-Apr 22-Apr 22-Apr 21-Apr 22-Apr 21-Apr 22-Apr 21-Apr 22-Apr 22-Apr 23-Apr 24-Apr 25-Apr 26-Apr 27-Apr 26-Apr 27-Apr	152 2 90 -198 -327 -495 -621 -759 -824 -621 -37 416 -586 -579 -268 -650 -650 -650 -650 -650 -650 -650 -650	Hydr #2 -271 -393 -459 -565 -695 -866 -992 -1131 -1192 -975 -384 -56 -116 -313 -636 -1021 -1211 -1304 -1304 -187 -159 -222	Difference -423 -396 -369 -367 -368 -371 -371 -371 -368 -354 -346 -360 -368 -373 -377 -378 -379 -375 -368 -371 -374 -374 -374 -349 -348 -358 -363	879 873 872 877 877 877 874 869 912 989 996 989 971 953 989 977 898 887 887 881 887 881 967	Hydr #2 773 738 731 736 731 736 731 727 727 727 727 727 759 855 861 853 834 815 796 769 755 753 749 744 739 748 834 871 862 842	Difference -105 -134 -141 -141 -141 -142 -142 -143 -143 -135 -136 -137 -138 -134 -141 -144 -144 -143 -133 -134 -144 -14	6492 6498 65901 6548 6556 6556 6600 6649 6775 6872 6893 6872 6616 6601 6610 6619 6628 6628 6636 6636 6636 6639 6659 6699 6659 6699 669	Hydr #2 5720 5505 5481 5528 5535 5535 5535 5529 5631 5768 5860 5885 5883 5752 5644 5598 5586 5588 5598 5598 5598 5598 5598	-772 -993 -1020 -1020 -1021 -1023 -1028 -1031 -1018 -1007 -1011 -1018 -1029 -1021 -1013 -1029 -1023 -1023 -1025 -1023 -1025 -1023 -1025 -1031 -1029 -1008 -1015 -1015 -1010	3956 3923 3907 3920 3921 3918 3918 3918 3953 4106 4262 4207 4147 4074 3994 3946 3926 3939 3939 3964 4259 4279 4379 4376 4376	Hydr #2 3531 3364 3312 3325 3324 3319 3316 3350 3383 3545 3696 3714 3681 3621 3559 3485 3407 3350 3327 3350 3327 3350 3327 3363 3469 3697 3805	-425 -559 -595 -595 -597 -600 -601 -603 -595 -562 -566 -574 -581 -588 -599 -601 -602 -601 -583 -595 -599 -601 -583 -595 -599 -601 -603 -603 -603 -603 -603 -603 -603 -603	3968 3925 3902 3910 3907 3902 3899 3934 3959 4084 4257 4218 4086 4014 3949 3913 3905 3905 4086 4014 4288 4267 4213 4086 4014 4394 4375 4385 4385 4385 4385 4385 4385 4385 438	Hydr #2 3543 3367 3307 3315 3310 3302 3298 3331 3365 3522 3688 3714 3685 3626 3564 3496 3423 3354 3314 3314 3343 3314 3342 3435 3677 3800 3801 3740	Difference -424 -558 -595 -595 -597 -600 -602 -603 -594 -562 -563 -573 -581 -588 -590 -591 -595 -599 -603 -601 -586 -562 -573 -581	2178 2124 2094 2085 2078 2070 2072 2088 2106 2223 2424 2496 2486 2424 2346 2260 2176 2020 2020 2032 2032 2032 2032 2032 203	Hydr #2 1862 1733 1686 1676 1657 1656 1667 1690 1833 2031 2094 2081 2019 1945 1860 1679 1686 1620 1603 1609 1618 1699 1944 2136 2201 2176	315 -390 -407 -408 -411 -413 -416 -421 -416 -391 -394 -403 -405 -405 -402 -400 -397 -399 -404 -407 -411 -414 -414 -393 -410 -416 -416 -416 -416 -416 -416 -416 -416	2247 2170 2123 2101 2072 2031 2000 1998 2004 2091 2316 2448 2487 2448 2385 2335 2266 2172 2077 1976 1928 1928 1928 1928 1928 1939 2459 2595 2615	Hydr #2 1932 1780 1716 1693 1662 1618 1583 1578 1591 1692 2047 2082 2043 1981 1933 1867 1773 1674 1559 1516 1517 1578 1803 2055 2179 2198	-315 -390 -407 -408 -410 -413 -417 -420 -413 -393 -389 -401 -405 -404 -402 -399 -400 -403 -406 -412 -411 -404 -395 -405 -415 -417	6978 6140 5499 4954 4389 2400 1415 597 394 2265 7765 7838 7741 6988 5540 3442 1584 479 33 759 3443 5564 7203	Hydr #2 5912 4945 4289 3753 3187 2263 1189 194 -612 -773 1111 3796 5463 6260 6559 6630 6559 5782 4336 2249 374 -735 -1232 -414 2264 4761 5988	Difference -1066 -1195 -1210 -1201 -1201 -1202 -1206 -1211 -1221 -1229 -1167 -1154 -1179 -1199 -1205 -1207 -1208 -1212 -1206 -1203 -1192 -1211 -1214 -1179 -1199 -1174 -1179 -1203 -1211 -1214 -1179 -1203 -1215			
1-Apr 2-Apr 3-Apr 3-Apr 5-Apr 5-Apr 5-Apr 8-Apr 9-Apr 10-Apr 12-Apr 13-Apr 15-Apr 16-Apr 16-Apr 19-Apr 20-Apr 21-A	152 2 -90 -198 -327 -429 -621 -759 -824 -621 -37 416 586 579 508 387 262 62 -620 -650 -837 -930 -864 -445 161	Hydr #2 -271 -393 -459 -565 -695 -866 -992 -1131 -1192 -975 -384 -56 218 -205 -131 -116 -313 -636 -1021 -1211 -1304 -1230 -794 -187	Difference -423 -396 -369 -369 -367 -368 -371 -371 -368 -354 -346 -360 -368 -377 -378 -377 -378 -377 -378 -379 -375 -367 -344 -349 -348 -349	879 873 877 877 877 877 874 869 870 989 996 989 971 953 934 998 887 881 887 887	Hydr #2 773 738 731 736 731 736 731 727 727 727 727 727 727 759 855 861 853 834 815 796 755 753 749 744 739 748 834 871	Difference -105 -134 -141 -141 -141 -142 -142 -142 -143 -143 -143 -135 -136 -137 -138 -134 -144 -144 -144 -144 -143 -139 -133 -137 -138 -138	6492 6498 6590 6550 6556 6600 6649 6775 6893 6872 6655 6610 6610 6610 6610 6628 6628 6628 6628 6639 6629 6629 6639 6639 6639 6639 6639	Hydr #2 5720 5505 5481 5528 5535 5535 5535 5536 5631 5768 5860 5885 5885 5885 5885 5586 5586 55	-772 -993 -1020 -1020 -1021 -1023 -1028 -1031 -1018 -1007 -1011 -1008 -989 -1011 -1018 -1020 -1022 -1023 -1025 -1031 -1029 -1008 -1008 -1008 -1008	3956 3923 3907 3920 3921 3918 3918 3958 4106 4262 4288 4262 4207 4147 4074 3946 3926 3939 3964 4036 4259 4376	Hydr #2 3531 3364 3312 3325 3324 3319 3316 3350 3383 3545 3696 3714 3681 3621 3559 3485 3407 3350 3327 3350 3327 3369 3327 3369 3327 3369 3379	-425 -595 -595 -597 -600 -601 -603 -595 -562 -562 -574 -581 -586 -587 -588 -596 -601 -602 -601 -602 -601 -580 -563 -578	3968 3925 3902 3910 3907 3902 3899 3934 4084 4251 4213 4153 4086 4014 3949 3913 3905 3917 3942 4015 4239 4375 4239 4375 4381	Hydr #2 3543 3367 3307 3315 3310 3302 3298 3331 3365 3522 3522 3522 3522 3524 3544 3314 3343 3314 3343 3314 3343 3314 3343 33677 3802 3801	Difference -424 -558 -595 -595 -595 -597 -600 -602 -603 -573 -581 -587 -588 -590 -692 -603 -601 -580 -562 -573 -580	2178 2124 2094 2085 2070 2072 2088 2106 2223 2424 2496 2486 2260 2085 2024 2010 2020 2032 2010 2020 2032 2032 2032	Hydr #2 1862 1733 1686 1676 1657 1656 1667 1659 1833 2031 2094 2081 2019 1945 1860 1679 1686 1620 1679 1699 1944 2136	Difference -315 -390 -407 -408 -411 -413 -416 -421 -416 -391 -403 -405 -402 -400 -397 -399 -404 -407 -411 -414 -404 -393 -410 -416	2247 2170 2123 2101 2072 2031 2000 1998 2004 2091 2316 2448 2487 2448 2385 2266 2172 2077 1976 1928 1928 1928 1928 2499 2460 2595	Hydr #2 1932 1780 1716 1693 1662 1618 1583 1578 1591 1697 1928 2047 2082 2043 1981 1933 1867 1773 1674 1578 1516 1517 1578 1803 2055 2179	-315 -390 -407 -408 -410 -413 -417 -420 -413 -393 -389 -401 -405 -404 -402 -399 -400 -412 -411 -404 -395 -405 -404	6978 6140 5499 4954 4389 2400 1415 597 394 2265 4975 6662 7466 7765 7838 7741 6988 5540 3442 1584 479 -33 759	Hydr #2 5912 4945 4289 3753 3187 2263 1189 -612 -773 1111 3796 5463 6250 6559 6530 6559 5782 4336 4374 -735 -1232 -414 4264	Difference -1066 -1066 -1195 -1210 -1220 -1220 -12206 -1221 -1229 -1154 -1179 -1199 -1207 -1208 -1207 -1208 -1211 -1206 -1203 -1192 -1211 -1214 -1199 -1174 -1179 -1174 -1179 -1203			

Table 5. Daily Mean Flows (cfs) Between Base and Project Description Model Scenarios and Their Difference (Hydrology 2 minus Hydrology 1) at All Channel Nodes During May

									Hyui	OIUS	y <b>⊥</b> ,	at All	Cha		Tiouc	5 Խս	ımg	way									
Date		Node (	5		Node 9	)		Node 1			Node 4	9		Node 5			Node 5	4		Node 9	4		Node 12	4		Node 1	48
Date	Hydr #1	Hydr #2	Difference	Hydr #1	Hydr #2	Difference	Hydr #1	Hydr #2	Difference	Hydr #1	Hydr #2	Difference	Hydr #1	Hydr #2	Difference	Hydr #1	Hydr #2	Difference	Hydr #1	Hydr #2	Difference	Hydr #1	Hydr #2	Difference	Hydr #1	Hydr #2	Difference
1-May	629	374	-255	335	170	-165	317	157	-159	2967	2234	-733	3114	2348	-766	263	189	-74	-591	-626	-35	-2220	-2084	136	-396	-411	-15
2-May 3-May	610 608	201 195	-409 -414	306 303	24 14	-282 -289	269 255	-11 -34	-280 -289	2354 2148	1494 1295	-860 -853	2419 2290	1519 1395	-899 -896	264 263	138 138	-126 -125	-819 -913	-888 -969	-69 -56	-2442 -2562	-2309 -2422	133 140	-509 -572	-539 -595	-29 -23
4-May	610	197	-414	306	15	-291	253	-38	-291	1801	955	-845	2161	1268	-893	263	140	-123	-962	-1022	-61	-2662	-2522	140	-618	-643	-25
5-May	613	201	-412	309	17	-292	256	-35	-292	812	-4	-817	1326	469	-858	264	143	-120	-987	-1049	-62	-2736	-2599	137	-648	-674	-26
6-May 7-May	617 622	203 215	-415 -406	309 313	16 25	-293 -287	259 262	-31 -23	-290 -285	-599 -1619	-1432 -2457	-833 -838	-398 -1938	-1263 -2809	-865 -872	268 275	151 157	-117 -118	-1010 -1013	-1074 -1076	-64 -64	-2788 -2786	-2656 -2656	132 131	-673 -694	-701 -722	-28 -28
8-May	645	251	-394	350	76	-274	287	8	-280	-2187	-3036	-848	-2798	-3677	-880	267	152	-115	-948	-1012	-64	-2618	-2490	128	-685	-713	-28
9-May	665	261	-404	403	118	-285	352	67	-284	-2122	-2946	-824	-2821	-3681	-860	261	142	-119	-759	-824	-64	-2314	-2192	122	-576	-604	-28
10-May 11-May	668	259 250	-409 -410	413	129 124	-284 -283	386 394	103 110	-284 -283	-926 1273	-1728 462	-802 -811	-1852 313	-2702 -538	-850 -851	262 260	136 132	-126 -128	-583 -496	-651 -565	-68 -69	-2062 -2025	-1949 -1913	113 112	-417 -348	-447 -378	-30 -30
12-May	649	237	-412	390	107	-283	379	96	-283	2889	2056	-833	2267	1395	-872	260	131	-129	-492	-561	-69	-2025	-1888	117	-344	-373	-30
13-May	644	231	-413	371	89	-283	351	68	-283	3736	2884	-852	3466	2572	-894	261	130	-131	-535	-603	-69	-2004	-1882	122	-369	-398	-29
14-May 15-May	634 606	224 195	-409 -411	358 329	73 47	-285 -283	331 318	48 32	-284 -286	4228 4357	3356 3476	-872 -881	4270 4650	3356 3727	-914 -924	264 264	134 135	-131 -129	-577 -612	-646 -679	-69 -67	-2048 -2193	-1920 -2056	128 137	-395 -419	-425 -449	-30 -29
16-May	599	184	-411	293	6	-287	291	4	-287	4337	3476	-888	4747	3817	-924 -930	266	140	-129	-664	-729	-65	-2193	-2036	142	-419	-449	-29
17-May	599	184	-415	284	-8	-292	245	-45	-290	4027	3145	-882	4475	3550	-925	267	143	-124	-822	-882	-60	-2639	-2494	144	-528	-553	-26
18-May 19-May	603	188	-415	287	-6 1	-293	230	-63	-293	3043	2184	-859	3680	2773	-907	268	145	-123	-986	-1048	-62	-2819	-2674	146	-641	-666	-26
19-May 20-May	608 616	195 200	-413 -415	295 301	7	-294 -294	237 248	-56 -41	-293 -290	977 -1088	156 -1912	-821 -824	1739 -919	871 -1775	-868 -856	268 273	149 158	-119 -115	-1053 -1071	-1116 -1134	-63 -63	-2950 -2973	-2812 -2841	139 131	-701 -721	-727 -749	-27 -28
21-May	625	224	-401	314	30	-284	261	-22	-283	-1969	-2802	-833	-2416	-3281	-866	277	160	-117	-1021	-1085	-64	-2868	-2741	126	-712	-741	-29
22-May	656	260	-396	369	93	-276	303	23	-281	-2176	-3006	-830	-2819	-3681	-862	266	152	-114	-926	-991	-64	-2589	-2468	122	-677	-705	-28
23-May 24-May	671 669	266 261	-405 -408	411 415	125 132	-286 -283	366 391	80 108	-285 -283	-1732 -372	-2539 -1151	-807 -779	-2398 -1193	-3243 -2017	-845 -825	262 262	143 135	-119 -127	-735 -579	-799 -648	-64 -69	-2218 -1922	-2104 -1819	113 102	-546 -394	-574 -423	-28 -30
25-May	662	251	-410	408	125	-283	393	110	-283	1482	697	-784	693	-129	-822	259	130	-128	-516	-586	-71	-1842	-1741	100	-343	-373	-30
26-May	650	239	-411	392	107	-285	378	93	-285	2602	1801	-802	2121	1282	-838	257	129	-128	-541	-610	-69	-1835	-1731	104	-357	-386	-29
27-May 28-May	639 635	226 220	-413 -415	373 361	87 74	-286 -287	354 333	68 45	-287 -288	2904 3058	2085 2224	-819 -833	2667 2976	1810 2103	-858 -874	256 255	128 127	-128 -128	-618 -554	-687 -625	-69 -71	-1896 -1932	-1788 -1822	108 110	-403 -372	-432 -402	-29 -30
29-May	628	216	-413	348	58	-290	314	24	-290	2781	1945	-836	2771	1895	-876	256	131	-126	-692	-759	-67	-2105	-1988	117	-447	-475	-29
30-May	611	201	-410	337	46	-290	309	17	-291	2823	1984	-839	2892	2011	-880	258	133	-125	-711	-776	-65	-2245	-2121	123	-455	-483	-28
31-May	497	262	-235	249	71	-177	242	57	-186	2529	2053	-475	2691	2179	-512	231	158	-74	-709	-765	-56	-2230	-2198	32	-458	-483	-25
Date		N - 1 - 0			N - 1 - 00		_	No. do. de	2		No. do. 40				20			22			20				_		
Date	Don't se	Node 3:		I harde sta	Node 38		114-44	Node 41		11	Node 42		11444	Node 4		11	Node 42		Unida da	Node 4		11	Node 43				
	Hydr #1	Hydr #2	Difference	Hydr #1	Hydr #2	Difference	Hydr #1	Hydr #2	Difference	Hydr #1	Hydr #2	Difference	Hydr #1	Hydr #2	Difference	Hydr #1	Hydr #2	Difference	Hydr #1	Hydr #2	Difference	Hydr #1	Hydr #2	Difference			
1-May 2-May	Hydr #1 -434 -579			Hydr#1 1252 1234			Hydr #1 9151 9140			Hydr #1 5491 5449			Hydr #1 5495 5451			Hydr #1 3187 3118			Hydr #1 3216 3149			Hydr #1 7582 7286					
1-May 2-May 3-May	-434 -579 -634	-415 -593 -647	Difference 19 -14 -13	1252 1234 1232	Hydr #2 859 848 844	-393 -386 -388	9151 9140 9185	Hydr #2 6413 6435 6478	Difference -2737 -2705 -2706	5491 5449 5447	Hydr #2 3887 3880 3871	Difference -1604 -1569 -1575	5495 5451 5444	Hydr #2 3887 3882 3870	Difference -1608 -1569 -1574	3187 3118 3085	Hydr #2 2106 2056 2021	Difference -1081 -1061 -1064	3216 3149 3119	Hydr #2 2128 2084 2053	-1087 -1065 -1066	7582 7286 7258	Hydr #2 5325 5049 5017	Difference -2257 -2237 -2241			
1-May 2-May 3-May 4-May	-434 -579 -634 -694	-415 -593 -647 -705	19 -14 -13 -11	1252 1234 1232 1239	Hydr #2 859 848 844 850	-393 -386 -388 -389	9151 9140 9185 9240	Hydr #2 6413 6435 6478 6532	-2737 -2705 -2706 -2708	5491 5449 5447 5462	Hydr #2 3887 3880 3871 3883	-1604 -1569 -1575 -1580	5495 5451 5444 5453	Hydr #2 3887 3882 3870 3873	-1608 -1569 -1574 -1579	3187 3118 3085 3067	Hydr #2 2106 2056 2021 1997	-1081 -1061 -1064 -1070	3216 3149 3119 3100	Hydr #2 2128 2084 2053 2030	-1087 -1065 -1066 -1069	7582 7286 7258 7089	Hydr #2 5325 5049 5017 4851	-2257 -2237 -2241 -2238			
1-May 2-May 3-May	-434 -579 -634	-415 -593 -647	Difference 19 -14 -13	1252 1234 1232	Hydr #2 859 848 844	-393 -386 -388	9151 9140 9185	Hydr #2 6413 6435 6478	Difference -2737 -2705 -2706	5491 5449 5447	Hydr #2 3887 3880 3871	Difference -1604 -1569 -1575	5495 5451 5444	Hydr #2 3887 3882 3870	Difference -1608 -1569 -1574	3187 3118 3085	Hydr #2 2106 2056 2021	Difference -1081 -1061 -1064	3216 3149 3119	Hydr #2 2128 2084 2053	-1087 -1065 -1066	7582 7286 7258	Hydr #2 5325 5049 5017	Difference -2257 -2237 -2241			
1-May 2-May 3-May 4-May 5-May 6-May 7-May	-434 -579 -634 -694 -889 -1150 -1327	-415 -593 -647 -705 -894 -1158 -1335	19 -14 -13 -11 -5 -9 -8	1252 1234 1232 1239 1240 1237 1240	859 848 844 850 851 849 851	-393 -386 -388 -389 -389 -389 -389	9151 9140 9185 9240 9252 9259 9311	Hydr #2 6413 6435 6478 6532 6541 6540 6585	2737 -2705 -2706 -2708 -2711 -2719 -2726	5491 5449 5447 5462 5466 5472 5506	Hydr #2 3887 3880 3871 3883 3881 3884 3920	-1604 -1569 -1575 -1580 -1585 -1588 -1586	5495 5451 5444 5453 5450 5452 5483	3887 3882 3870 3873 3865 3863 3898	-1608 -1569 -1574 -1579 -1585 -1589 -1586	3187 3118 3085 3067 3045 3036 3051	Hydr #2 2106 2056 2021 1997 1970 1956 1964	-1081 -1061 -1064 -1070 -1075 -1080 -1088	3216 3149 3119 3100 3054 2992 2973	Hydr #2 2128 2084 2053 2030 1981 1911 1886	-1087 -1065 -1066 -1069 -1073 -1081 -1086	7582 7286 7258 7089 6300 4832 3424	5325 5049 5017 4851 4084 2611 1196	-2257 -2237 -2241 -2238 -2215 -2221 -2228			
1-May 2-May 3-May 4-May 5-May 6-May 7-May 8-May	-434 -579 -634 -694 -889 -1150 -1327 -1415	-415 -593 -647 -705 -894 -1158 -1335 -1426	19 -14 -13 -11 -5 -9 -8 -11	1252 1234 1232 1239 1240 1237 1240 1236	859 848 844 850 851 849 851 849	-393 -386 -388 -389 -389 -389 -389 -389	9151 9140 9185 9240 9252 9259 9311 9338	Hydr #2 6413 6435 6478 6532 6541 6540 6585 6626	2737 -2705 -2706 -2708 -2711 -2719 -2726 -2711	5491 5449 5447 5462 5466 5472 5506 5522	Hydr #2 3887 3880 3871 3883 3881 3884 3920 3944	1604 -1569 -1575 -1580 -1585 -1588 -1586 -1577	5495 5451 5444 5453 5450 5452 5483 5498	3887 3882 3870 3873 3865 3863 3898 3922	1608 -1569 -1574 -1579 -1585 -1589 -1586 -1576	3187 3118 3085 3067 3045 3036 3051 3061	Hydr #2 2106 2056 2021 1997 1970 1956 1964 1971	-1081 -1061 -1064 -1070 -1075 -1080 -1088 -1089	3216 3149 3119 3100 3054 2992 2973 2957	Hydr #2  2128  2084  2053  2030  1981  1911  1886  1875	-1087 -1065 -1066 -1069 -1073 -1081 -1086 -1082	7582 7286 7258 7089 6300 4832 3424 2352	5325 5049 5017 4851 4084 2611 1196 134	-2257 -2237 -2241 -2238 -2215 -2221 -2228 -2218			
1-May 2-May 3-May 4-May 5-May 6-May 7-May 8-May 9-May	-434 -579 -634 -694 -889 -1150 -1327	-415 -593 -647 -705 -894 -1158 -1335	19 -14 -13 -11 -5 -9 -8 -11 -16	1252 1234 1232 1239 1240 1237 1240	859 848 844 850 851 849 851	-393 -386 -388 -389 -389 -389 -389	9151 9140 9185 9240 9252 9259 9311	Hydr #2 6413 6435 6478 6532 6541 6540 6585	2737 -2705 -2706 -2708 -2711 -2719 -2726	5491 5449 5447 5462 5466 5472 5506	Hydr #2 3887 3880 3871 3883 3881 3884 3920	-1604 -1569 -1575 -1580 -1585 -1588 -1586	5495 5451 5444 5453 5450 5452 5483	3887 3882 3870 3873 3865 3863 3898	-1608 -1569 -1574 -1579 -1585 -1589 -1586	3187 3118 3085 3067 3045 3036 3051	Hydr #2 2106 2056 2021 1997 1970 1956 1964 1971 2066	-1081 -1061 -1064 -1070 -1075 -1080 -1088	3216 3149 3119 3100 3054 2992 2973	Hydr #2 2128 2084 2053 2030 1981 1911 1886	-1087 -1065 -1066 -1069 -1073 -1081 -1086	7582 7286 7258 7089 6300 4832 3424	5325 5049 5017 4851 4084 2611 1196 134 -456	-2257 -2237 -2241 -2238 -2215 -2221 -2228			
1-May 2-May 3-May 4-May 5-May 6-May 7-May 8-May 9-May 10-May	-434 -579 -634 -694 -889 -1150 -1327 -1415 -1314 -994 -608	Hydr #2  -415  -593  -647  -705  -894  -1158  -1335  -1426  -1329  -1013  -615	19 -14 -13 -11 -5 -9 -8 -11 -16 -19 -7	1252 1234 1232 1239 1240 1237 1240 1236 1253 1313	859 848 844 850 851 849 851 849 877 947	393 -386 -388 -389 -389 -389 -389 -389 -388 -376 -366 -381	9151 9140 9185 9240 9252 9259 9311 9338 9450 9536	Hydr #2 6413 6435 6478 6532 6541 6540 6585 6626 6772 6867 6954	2737 -2705 -2706 -2708 -2711 -2719 -2726 -2711 -2669 -2671	5491 5449 5447 5462 5466 5472 5506 5522 5587 5699 5812	Hydr #2 3887 3880 3871 3883 3881 3884 3920 3944 4068 4223 4315	1604 -1604 -1569 -1575 -1580 -1585 -1588 -1586 -1577 -1519 -1476 -1497	5495 5451 5444 5453 5450 5452 5483 5498 5561 5673 5797	3887 3882 3870 3873 3865 3863 3898 3922 4042 4203 4304	1608 -1608 -1569 -1574 -1579 -1585 -1589 -1586 -1576 -1519 -1470 -1493	3187 3118 3085 3067 3045 3036 3051 3061 3122 3257 3421	Hydr #2 2106 2056 2021 1997 1970 1956 1964 1971 2066 2241 2372	-1081 -1061 -1064 -1070 -1075 -1080 -1088 -1089 -1056 -1017 -1049	3216 3149 3119 3100 3054 2992 2973 2957 2987 3112 3306	Hydr #2 2128 2084 2053 2030 1981 1911 1886 1875 1936 2099 2265	1087 -1087 -1065 -1066 -1069 -1073 -1081 -1086 -1082 -1050 -1014 -1041	7582 7286 7258 7089 6300 4832 3424 2352 1701 2243 4221	Hydr #2 5325 5049 5017 4851 4084 2611 1196 134 -456 118 2067	2257 -2257 -2237 -2241 -2238 -2215 -2221 -2228 -2218 -2157 -2125 -2155			
1-May 2-May 3-May 4-May 5-May 6-May 7-May 8-May 9-May 10-May 11-May 12-May	-434 -579 -634 -694 -889 -1150 -1327 -1415 -1314 -994 -608 -368	Hydr #2  -415 -593 -647 -705 -894 -1158 -1335 -1426 -1329 -1013 -615 -374	19 -14 -13 -11 -5 -9 -8 -11 -16 -19 -7	1252 1234 1232 1239 1240 1237 1240 1236 1253 1313 1353	859 848 844 850 851 849 851 849 877 947 972	393 -386 -388 -389 -389 -389 -389 -388 -376 -366 -381 -390	9151 9140 9185 9240 9252 9259 9311 9338 9450 9536 9625	Hydr #2 6413 6435 6478 6532 6541 6540 6585 6626 6772 6867 6954 7007	2775 -2706 -2708 -2711 -2726 -2711 -2726 -2711 -2678 -2669 -2671 -2657	5491 5449 5447 5462 5466 5472 5506 5522 5587 5699 5812 5850	Hydr #2 3887 3880 3871 3883 3881 3884 3920 3944 4068 4223 4315 4339	1604 -1569 -1575 -1580 -1585 -1588 -1586 -1577 -1519 -1476 -1497 -1511	5495 5451 5444 5453 5450 5452 5483 5498 5561 5673 5797 5845	3887 3882 3870 3873 3865 3863 3898 3922 4042 4203 4304 4335	1608 -1569 -1574 -1579 -1585 -1589 -1586 -1576 -1519 -1470 -1493 -1511	3187 3118 3085 3067 3045 3036 3051 3061 3122 3257 3421 3483	2106 2056 2021 1997 1970 1956 1964 1971 2066 2241 2372 2423	Difference -1081 -1061 -1064 -1070 -1075 -1080 -1088 -1089 -1056 -1017 -1049 -1059	3216 3149 3119 3100 3054 2992 2973 2957 2987 3112 3306 3420	Hydr #2 2128 2084 2053 2030 1981 1911 1886 1875 1936 2099 2265 2362	1087 -1065 -1066 -1069 -1073 -1081 -1082 -1092 -1050 -1014 -1041 -1058	7582 7286 7258 7089 6300 4832 3424 2352 1701 2243 4221 6190	Hydr #2 5325 5049 5017 4851 4084 2611 1196 134 -456 118 2067 3985	Difference -2257 -2237 -2241 -2238 -2215 -2221 -2228 -2218 -2157 -2125 -2155 -2205			
1-May 2-May 3-May 4-May 5-May 6-May 7-May 8-May 9-May 10-May 11-May 12-May 13-May	-434 -579 -634 -694 -889 -1150 -1327 -1415 -1314 -994 -608	Hydr #2  -415  -593  -647  -705  -894  -1158  -1335  -1426  -1329  -1013  -615	19 -14 -13 -11 -5 -9 -8 -11 -16 -19 -7	1252 1234 1232 1239 1240 1237 1240 1236 1253 1313	859 848 844 850 851 849 851 849 877 947	393 -386 -388 -389 -389 -389 -389 -389 -388 -376 -366 -381	9151 9140 9185 9240 9252 9259 9311 9338 9450 9536	Hydr #2 6413 6435 6478 6532 6541 6540 6585 6626 6772 6867 6954	2737 -2705 -2706 -2708 -2711 -2719 -2726 -2711 -2669 -2671	5491 5449 5447 5462 5466 5472 5506 5522 5587 5699 5812	Hydr #2 3887 3880 3871 3883 3881 3884 3920 3944 4068 4223 4315	1604 -1604 -1569 -1575 -1580 -1585 -1588 -1586 -1577 -1519 -1476 -1497	5495 5451 5444 5453 5450 5452 5483 5498 5561 5673 5797	3887 3882 3870 3873 3865 3863 3898 3922 4042 4203 4304	1608 -1608 -1569 -1574 -1579 -1585 -1589 -1586 -1576 -1519 -1470 -1493	3187 3118 3085 3067 3045 3036 3051 3061 3122 3257 3421	Hydr #2 2106 2056 2021 1997 1970 1956 1964 1971 2066 2241 2372	-1081 -1061 -1064 -1070 -1075 -1080 -1088 -1089 -1056 -1017 -1049	3216 3149 3119 3100 3054 2992 2973 2957 2987 3112 3306	Hydr #2 2128 2084 2053 2030 1981 1911 1886 1875 1936 2099 2265	1087 -1087 -1065 -1066 -1069 -1073 -1081 -1086 -1082 -1050 -1014 -1041	7582 7286 7258 7089 6300 4832 3424 2352 1701 2243 4221	Hydr #2 5325 5049 5017 4851 4084 2611 1196 134 -456 118 2067	2257 -2257 -2237 -2241 -2238 -2215 -2221 -2228 -2218 -2157 -2125 -2155			
1-May 2-May 3-May 4-May 5-May 6-May 7-May 8-May 9-May 10-May 11-May 12-May 13-May 15-May	-434 -579 -634 -694 -889 -1150 -1327 -1415 -1314 -994 -608 -368 -274 -233 -233	Hydr #2 -415 -593 -647 -705 -894 -1158 -1335 -1426 -1329 -1013 -615 -374 -283 -248	Difference  19 -14 -13 -11 -5 -9 -8 -11 -16 -19 -7 -5 -9 -15 -19	1252 1234 1232 1239 1240 1237 1240 1236 1253 1313 1353 1369 1367 1366 1352	Hydr #2 859 848 844 850 851 849 851 849 877 947 972 979 973 971 961	393 -386 -388 -389 -389 -389 -389 -389 -386 -366 -381 -390 -395 -394 -391	9151 9140 9185 9240 9252 9259 9311 9338 9450 9536 9625 96616 9581 9513	Hydr #2 6413 6435 6478 6532 6541 6540 6586 6626 6772 6867 6954 7007 6974 6923 6827	Difference -2737 -2705 -2706 -2708 -2711 -2719 -2726 -2711 -2678 -2669 -2671 -2657 -2642 -2657 -2686	5491 5449 5447 5462 5466 5472 5506 5522 5587 5699 5812 5831 5822 5789	Hydr #2 3887 3880 3871 3883 3881 3884 3924 4068 4223 4315 4339 4303 4277 4233	Difference -1604 -1569 -1575 -1580 -1585 -1588 -1586 -1577 -1519 -1476 -1497 -1511 -1529 -1545 -1556	5495 5451 5444 5453 5450 5452 5482 5483 5561 5673 5797 5845 5831 5823 5793	Hydr #2  3887  3887  3870  3873  3865  3863  3898  3922  4042  4203  4304  4335  4302  4277  4234	Difference -1608 -1569 -1574 -1579 -1585 -1589 -1586 -1576 -1519 -1470 -1493 -1511 -1530 -1547	3187 3118 3085 3067 3045 3036 3051 3061 3122 3257 3421 3483 3461 3428 3371	Hydr #2 2106 2056 2021 1997 1970 1956 1964 1971 2066 2241 2372 2423 2403 2403 2376 2324	Difference -1081 -1061 -1064 -1070 -1075 -1080 -1088 -1089 -1056 -1017 -1049 -1059 -1058 -1052 -1047	3216 3149 3119 3100 3054 2992 2973 2957 2987 3112 3306 3420 3446 3442 3407	Hydr #2 2128 2084 2053 2030 1981 1911 1885 1875 1936 2099 2265 2362 2386 2387 2353	Difference -1087 -1065 -1066 -1069 -1073 -1081 -1086 -1082 -1050 -1014 -1041 -1058 -1060 -1055 -1054	7582 7286 7258 7089 6300 4832 3424 2352 1701 2243 4221 6190 7507 8431 8964	Hydr #2 5325 5049 5017 4851 4084 2611 1196 134 -456 118 2067 3985 5278 6195 6727	Difference  -2257 -2237 -2241 -2228 -2215 -2221 -2228 -2115 -2115 -2125 -2125 -2229 -2236 -2237			
1-May 2-May 3-May 4-May 5-May 5-May 9-May 10-May 11-May 12-May 13-May 14-May 15-May 16-May	-434 -579 -634 -694 -889 -1150 -1327 -1415 -1314 -994 -608 -368 -274 -233 -233 -261	Hydr #2 -415 -593 -647 -705 -894 -1158 -1335 -1426 -1329 -1013 -615 -374 -283 -248 -252	Difference  19 -14 -13 -11 -5 -9 -8 -11 -16 -19 -7 -5 -9 -15 -9 -15 -19 -23	1252 1234 1232 1239 1240 1237 1240 1236 1253 1313 1353 1369 1367 1366 1352	Hydr #2 859 848 844 850 851 849 877 947 972 979 973 971 961	393 -386 -388 -389 -389 -389 -389 -389 -389 -389	9151 9140 9185 9240 9252 9259 9311 9338 9450 9536 9625 9665 9616 9581 9513	Hydr #2 6413 6435 6478 6532 6541 65540 6585 6626 6772 6867 7007 6974 6923 6827 6815	Difference -2737 -2705 -2706 -2708 -2711 -2719 -2726 -2711 -2669 -2671 -2657 -2642 -2657 -2686 -2703	5491 5449 5447 5462 5466 5472 5506 5522 5587 5699 5812 5850 5831 5822 5789 5749	Hydr #2 3887 3880 3871 3883 3881 3884 4902 3944 4068 4223 4315 4339 4303 4277 4233 4189	Difference -1604 -1569 -1575 -1580 -1585 -1588 -1586 -1577 -1519 -1476 -1497 -1511 -1529 -1545 -1556	5495 5451 5444 5453 5450 5452 5483 5498 5561 5673 5797 5845 5831 5823 5793 5760	Hydr #2  3887  3882  3870  3873  3865  3863  3898  3922  4042  4203  4304  4335  4302  4277  4234  4195	Difference -1608 -1569 -1574 -1579 -1585 -1589 -1586 -1576 -1519 -1470 -1493 -1511 -1530 -1547 -1559 -1565	3187 3118 3085 3067 3045 3036 3051 3061 3122 3257 3421 3483 3461 3428 3371 3313	Hydr #2 2106 2056 2021 1997 1970 1956 1964 1971 2066 2241 2372 2423 2403 2376 2324 2270	Difference -1081 -1061 -1064 -1070 -1075 -1080 -1088 -1089 -1056 -1017 -1049 -1059 -1058 -1052 -1047 -1043	3216 3149 3119 3100 3054 2992 2973 2957 2987 3112 3306 3420 3446 3442 3497 3389	Hydr #2 2128 2084 2053 2030 1981 1981 1886 1875 1936 2099 2265 2362 2386 2387 2353	Difference -1087 -1065 -1066 -1069 -1073 -1081 -1086 -1082 -1050 -1014 -1041 -1058 -1060 -1055 -1054 -1050	7582 7286 7258 7089 6300 4832 3424 2352 1701 2243 4221 6190 7507 8431 8964 9373	Hydr #2 5325 5049 5017 4851 4084 2611 1196 134 -456 118 2067 3985 5278 6195 6727 7135	Difference -2257 -2237 -2241 -2238 -2215 -2211 -2228 -2218 -2157 -2125 -2125 -2229 -2236 -2237 -2238			
1-May 2-May 3-May 4-May 5-May 6-May 7-May 8-May 10-May 11-May 12-May 13-May 14-May 15-May 16-May 17-May	-434 -579 -634 -694 -889 -1150 -1327 -1415 -1314 -994 -608 -368 -274 -233 -231 -261 -373	Hydr #2 -415 -593 -647 -705 -844 -1158 -1335 -1426 -1013 -615 -374 -283 -248 -252 -395	Difference  19 -14 -13 -11 -5 -9 -8 -11 -16 -19 -7 -5 -9 -15 -19 -23 -22	1252 1234 1232 1239 1240 1237 1240 1236 1253 1313 1353 1369 1367 1366 1352 1337	859 848 844 850 851 849 851 849 877 947 972 979 973 971 961 950 921	393 -386 -388 -389 -389 -389 -388 -376 -366 -381 -390 -395 -387 -387	9151 9140 9185 9240 9252 9259 9311 9338 9450 9536 9665 9616 9581 9513 9517	Hydr #2 6413 6435 6478 6532 6541 6540 6585 6626 6772 6867 6954 7007 7007 6974 6923 6827 6827 6848	Difference -2737 -2705 -2706 -2708 -2711 -2719 -2726 -2711 -2719 -2767 -2667 -2657 -2686 -2703 -2709	5491 5449 5447 5462 5462 5462 5506 5522 5587 5699 5812 5850 5831 5822 5789 5749	Hydr #2 3887 3880 3871 3883 3881 3884 3920 3944 4068 4223 4315 4339 4303 4277 4233 4128	Difference -1604 -1569 -1575 -1580 -1585 -1588 -1586 -1577 -1519 -1477 -1511 -1529 -1545 -1556	5495 5451 5444 5453 5450 5452 5483 5498 5561 5673 5797 5845 5831 5823 5796 5711	Hydr #2 3887 3882 3870 3873 3865 3863 3892 4042 4203 4304 4303 4302 4277 4234 4195 4142	0ifference -1608 -1569 -1574 -1575 -1585 -1589 -1586 -1576 -1519 -1470 -1493 -1511 -1530 -1547 -1559 -1559	3187 3118 3085 3067 3045 3036 3051 3061 3122 3257 3421 3483 3461 3428 3371 3313 3238	Hydr #2 2106 2056 2021 1997 1970 1956 1964 1971 2066 2241 2372 2423 2403 2376 2324 2324 2319	0lfference -1081 -1061 -1064 -1075 -1080 -1089 -1056 -1017 -1049 -1059 -1052 -1047 -1043 -1040	3216 3149 3119 3100 3054 2992 2973 2957 2987 3112 3306 3420 3446 3442 3407 3389 3337	Hydr #2 2128 2084 2053 2030 1931 1911 1886 1875 2099 2265 2386 2387 2353 2339 2292	Difference -1087 -1065 -1066 -1069 -1073 -1081 -1082 -1050 -1014 -1058 -1069 -1055 -1054 -1054 -1054	7582 7286 7258 7089 6300 4832 3424 2352 1701 2243 4221 6190 7507 8431 8964 9373 9465	Hydr #2 5325 5049 5017 4851 4084 2611 1196 134 2067 3985 5278 6195 6727 7225	0lfference -2257 -2237 -2241 -2228 -2215 -2221 -2228 -2157 -2155 -2205 -2205 -2236 -2237 -2238 -2237			
1-May 2-May 3-May 4-May 5-May 5-May 9-May 10-May 11-May 12-May 13-May 14-May 15-May 16-May	-434 -579 -634 -694 -889 -1150 -1327 -1415 -1314 -994 -608 -368 -274 -233 -233 -261	Hydr #2 -415 -593 -647 -705 -894 -1158 -1335 -1426 -1329 -1013 -615 -374 -283 -248 -252	Difference  19 -14 -13 -11 -5 -9 -8 -11 -16 -19 -7 -5 -9 -15 -9 -15 -19 -23	1252 1234 1232 1239 1240 1237 1240 1236 1253 1313 1353 1369 1367 1366 1352	Hydr #2 859 848 844 850 851 849 877 947 972 979 973 971 961	393 -386 -388 -389 -389 -389 -389 -389 -389 -389	9151 9140 9185 9240 9252 9259 9311 9338 9450 9536 9625 9665 9616 9581 9513	Hydr #2 6413 6435 6478 6532 6541 65540 6585 6626 6772 6867 7007 6974 6923 6827 6815	Difference -2737 -2705 -2706 -2708 -2711 -2719 -2726 -2711 -2669 -2671 -2657 -2642 -2657 -2686 -2703	5491 5449 5447 5462 5466 5472 5506 5522 5587 5699 5812 5850 5831 5822 5789 5749	Hydr #2 3887 3880 3871 3883 3881 3884 4902 3944 4068 4223 4315 4339 4303 4277 4233 4189	Difference -1604 -1569 -1575 -1580 -1585 -1588 -1586 -1577 -1519 -1476 -1497 -1511 -1529 -1545 -1556	5495 5451 5444 5453 5450 5452 5483 5498 5561 5673 5797 5845 5831 5823 5793 5760	Hydr #2  3887  3882  3870  3873  3865  3863  3898  3922  4042  4203  4304  4335  4302  4277  4234  4195	Difference -1608 -1569 -1574 -1579 -1585 -1589 -1586 -1576 -1519 -1470 -1493 -1511 -1530 -1547 -1559 -1565	3187 3118 3085 3067 3045 3036 3051 3061 3122 3257 3421 3483 3461 3428 3371 3313	Hydr #2 2106 2056 2021 1997 1970 1956 1964 1971 2066 2241 2372 2423 2403 2376 2324 2270	Difference -1081 -1061 -1064 -1070 -1075 -1080 -1088 -1089 -1056 -1017 -1049 -1059 -1058 -1052 -1047 -1043	3216 3149 3119 3100 3054 2992 2973 2957 2987 3112 3306 3420 3446 3442 3497 3389	Hydr #2 2128 2084 2053 2030 1981 1981 1886 1875 1936 2099 2265 2362 2386 2387 2353	Difference -1087 -1065 -1066 -1069 -1073 -1081 -1086 -1082 -1050 -1014 -1041 -1058 -1060 -1055 -1054 -1050	7582 7286 7258 7089 6300 4832 3424 2352 1701 2243 4221 6190 7507 8431 8964 9373	Hydr #2 5325 5049 5017 4851 4084 2611 1196 134 -456 118 2067 3985 5278 6195 6727 7135	Difference -2257 -2237 -2241 -2238 -2215 -2211 -2228 -2218 -2157 -2125 -2125 -2229 -2236 -2237 -2238			
1-May 2-May 3-May 4-May 5-May 6-May 7-May 9-May 10-May 11-May 12-May 13-May 15-May 15-May 15-May 15-May 16-May 17-May 18-	-434 -579 -634 -694 -889 -1150 -1327 -1415 -1314 -994 -608 -274 -233 -233 -261 -373 -556 -937 -1302	Hydr #2  -415 -593 -647 -705 -894 -1158 -1329 -1426 -1329 -1013 -615 -374 -248 -252 -283 -395 -574 -3136	Difference  19 -14 -13 -11 -5 -9 -8 -11 -16 -19 -7 -5 -9 -15 -19 -23 -22 -18 -6 -4	1252 1234 1232 1239 1240 1237 1240 1237 1240 1253 1313 1353 1369 1367 1366 1352 1337 1312 1298 1301	Hydr #2 859 848 844 850 851 849 877 947 972 979 973 971 961 950 921 903 906	Difference -393 -386 -388 -389 -389 -389 -389 -389 -388 -376 -366 -361 -391 -395 -395 -395 -395 -395	9151 9140 9185 9240 9252 9259 9311 9336 9450 9536 9665 9616 9581 9513 9517 9557 9566 96966 96966	Hydr #2 6413 6435 6437 6447 6532 6541 6540 6585 6626 6772 6867 6954 7007 6923 6827 6815 6848 6857 6996	Difference -2737 -2705 -2706 -2708 -2711 -2719 -2726 -2711 -2678 -2669 -2671 -2657 -2642 -2657 -2686 -2703 -2709 -2712 -2712	5491 5449 5447 5466 5472 5506 5522 5587 5699 5812 5820 5749 5697 5648 5658 5703	Hydr #2  3887  3880  3871  3883  3881  3884  49920  3944  4068  4223  4315  4339  4327  4233  4189  4068  4075  4128  4068  4075  4128	0ifference -1604 -1569 -1575 -1580 -1585 -1586 -1577 -1519 -1476 -1497 -1511 -1529 -1556 -1560 -1580 -1580 -1580 -1580 -1583	5495 5451 5444 5453 5450 5452 5483 5498 5561 5673 5797 5845 5831 5823 5793 5760 5711 5646 5646	Hydr #2 3887 3882 3870 3873 3873 3865 3863 3898 3922 4042 4203 4304 4304 4335 4302 4277 4234 4195 4142 4068 4057 4098	Difference -1608 -15699 -1574 -1579 -1589 -1589 -1589 -1586 -1519 -1470 -1470 -1493 -1511 -1530 -1547 -1559 -1565 -1579 -1584 -1579 -1584	3187 3118 3085 3067 3045 3036 3051 3061 3122 3257 3421 3483 3461 3428 3371 3313 3238 3143 3108	Hydr #2 2106 2056 2021 1997 1970 1956 1964 1971 2066 2241 2372 2423 2403 2376 2324 2270 2199 2093 2041	0ifference -1081 -1061 -1064 -1070 -1075 -1080 -1088 -1089 -1056 -1017 -1049 -1059 -1052 -1052 -1043 -1043 -1040 -1050 -1050	3216 3149 3119 3100 3054 2992 2973 2957 3112 3306 3420 3446 3442 3407 3389 3337 3231 3138	Hydr #2 2128 2084 2053 2030 1981 1991 1991 1886 1875 1936 2099 2265 2362 2387 2353 2339 2292 2180 2072 1997	Difference -1087 -1065 -1066 -1066 -1069 -1073 -1081 -1086 -1050 -1014 -1041 -1055 -1060 -1055 -1054 -1051 -1050 -1056	7582 7286 7258 7089 6300 4832 3424 2352 1701 2243 4221 6190 7507 8431 8964 9373 9465 8707 6890 4635	Hydr #2 5325 5049 5017 4851 4084 2611 1196 134 -456 118 2067 3985 5278 6195 6727 7135 7225 6474 4671 2406	Difference -2257 -2227 -2241 -2238 -2215 -2221 -2228 -2115 -2125 -2125 -2125 -2125 -2229 -2236 -2237 -2238 -2240 -2233 -2219 -2229			
1-May 2-May 3-May 4-May 5-May 6-May 7-May 8-May 10-May 11-May 12-May 13-May 15-May 15-May 15-May 19-May 29-May 21-	-434 -579 -634 -694 -889 -1150 -1327 -1415 -1314 -994 -608 -274 -233 -261 -373 -556 -937 -1302 -1431	Hydr #2  -415 -593 -647 -705 -894 -1158 -1335 -1426 -1329 -1013 -615 -374 -283 -248 -252 -283 -395 -574 -943 -1343	Difference  19 -14 -13 -11 -5 -9 -8 -11 -16 -19 -7 -5 -9 -15 -19 -23 -22 -18 -6 -4 -2	1252 1234 1232 1239 1240 1237 1240 1236 1253 1313 1353 1369 1367 1366 1352 1337 1312 1298 1301 1301	Hydr #2 859 848 844 850 851 849 851 849 877 947 972 979 973 971 961 950 903 906	0ifference -393 -386 -388 -389 -389 -389 -389 -389 -389 -389	9151 9140 9185 9240 9252 9259 9311 9338 9450 9536 9665 9616 9581 9513 9517 9557 9569 9626 9691	Hydr #2 6413 6435 6478 6547 6540 6585 6626 6772 6867 7007 6974 6923 6827 6815 6848 6857 6912 6969	Difference -2737 -2705 -2706 -2708 -2719 -2719 -2726 -2711 -2678 -2667 -2657 -2657 -2657 -2657 -2721 -2721 -2723 -2725 -2725 -2722 -2727	5491 5449 5447 5462 5466 5472 5506 5522 5587 5693 5812 5850 5831 5822 5789 5749 5697 5648 5658 5703 5732	Hydr #2 3887 3880 3871 3883 3881 3884 3920 3944 4068 4223 4315 4339 4303 4277 4233 4189 4128 4068 4075 4122 4155	0ifference -1604 -1569 -1575 -1580 -1580 -1588 -1586 -1587 -1519 -1476 -1497 -1511 -1529 -1545 -1560 -1569 -1580 -1583 -1583 -1583 -1583	5495 5451 5451 5452 5452 5483 5498 5561 5677 5845 5821 5793 5760 5711 5646 5641 5681 5708	Hydr #2 3887 3882 3870 3873 3865 3863 3898 3922 4042 4203 4304 4335 4302 4277 4234 4195 4142 4068 4057 4098 4131	Difference -1608 -1569 -1579 -1579 -1585 -1586 -1579 -1588 -1519 -1470 -1493 -1511 -1530 -1547 -1555 -1570 -1570 -1584 -1584 -1581	3187 3118 3085 3067 3045 3036 3051 3061 3122 3257 3421 3483 3461 3428 3371 3313 3238 3143 3108 3138 3174	Hydr #2 2106 2056 2021 1997 1970 1956 1964 1971 2066 2241 2372 2423 2403 2376 2324 2270 2199 2093 2041 2054	0ifference -1081 -1061 -1064 -1070 -1070 -1075 -1088 -1089 -1089 -1099 -1056 -1017 -1049 -1059 -1058 -1052 -1047 -1043 -1043 -1040 -1050 -1067 -1089	3216 3149 3119 3100 3054 2992 2973 2957 3112 3306 3420 3446 3442 3407 3389 3337 3231 3138 3082 3084	Hydr #2 2128 2084 2053 2030 1981 1911 1886 2099 2265 2362 2386 2387 2353 2339 2292 2180 2072	Difference -1087 -1065 -1066 -1069 -1073 -1081 -1081 -1082 -1050 -1014 -1058 -1060 -1055 -1054 -1050 -1064 -1055 -1054 -1051 -1065 -1065 -1065	7582 7286 7286 7089 6300 4832 3424 2352 1701 2243 4221 6190 7507 8431 8964 9373 9465 8707 6890 8903	Hydr #2 5325 5049 5017 4851 4084 2611 1196 -456 118 2067 3985 5278 6195 6727 7135 7225 6474 4671 2406 935	Difference -2257 -2237 -2241 -2238 -2215 -2228 -2215 -2228 -2157 -2125 -2125 -2205 -2226 -2236 -2237 -2238 -2249 -2238 -2249 -2239 -2239 -2239 -2239 -2239 -2239 -2239 -2239 -2239 -2239 -2239 -2239 -2239 -2239 -2239 -2239			
1-May 2-May 3-May 4-May 5-May 6-May 7-May 9-May 10-May 11-May 12-May 13-May 15-May 15-May 15-May 15-May 16-May 17-May 18-	-434 -579 -634 -694 -889 -1150 -1327 -1415 -1314 -994 -608 -274 -233 -233 -261 -373 -556 -937 -1302	Hydr #2  -415 -593 -647 -705 -894 -1158 -1329 -1426 -1329 -1013 -615 -374 -248 -252 -283 -395 -574 -3136	Difference  19 -14 -13 -11 -5 -9 -8 -11 -16 -19 -7 -5 -9 -15 -19 -23 -22 -18 -6 -4	1252 1234 1232 1239 1240 1237 1240 1237 1240 1253 1313 1353 1369 1367 1366 1352 1337 1312 1298 1301	Hydr #2 859 848 844 850 851 849 877 947 972 979 973 971 961 950 921 903 906	Difference -393 -386 -388 -389 -389 -389 -389 -389 -388 -376 -366 -361 -391 -395 -395 -395 -395 -395	9151 9140 9185 9240 9252 9259 9311 9336 9450 9536 9665 9616 9581 9513 9517 9557 9566 96966 96966	Hydr #2 6413 6435 6437 6447 6532 6541 6540 6585 6626 6772 6867 6954 7007 6923 6827 6815 6848 6857 6996	Difference -2737 -2705 -2706 -2708 -2711 -2719 -2726 -2711 -2678 -2669 -2671 -2657 -2642 -2657 -2686 -2703 -2709 -2712 -2712	5491 5449 5447 5466 5472 5506 5522 5587 5699 5812 5820 5749 5697 5648 5658 5703	Hydr #2  3887  3880  3871  3883  3881  3884  49920  3944  4068  4223  4315  4339  4327  4233  4189  4068  4075  4128  4068  4075  4128	0ifference -1604 -1569 -1575 -1580 -1585 -1586 -1577 -1519 -1476 -1497 -1511 -1529 -1556 -1560 -1580 -1580 -1580 -1580 -1583	5495 5451 5444 5453 5450 5452 5483 5498 5561 5673 5797 5845 5831 5823 5793 5760 5711 5646 5646	Hydr #2 3887 3882 3870 3873 3873 3865 3863 3898 3922 4042 4203 4304 4304 4335 4302 4277 4234 4195 4142 4068 4057 4098	Difference -1608 -15699 -1574 -1579 -1589 -1589 -1589 -1586 -1519 -1470 -1470 -1493 -1511 -1530 -1547 -1559 -1565 -1579 -1584 -1579 -1584	3187 3118 3085 3067 3045 3036 3051 3061 3122 3257 3421 3483 3461 3428 3371 3313 3238 3143 3108	Hydr #2 2106 2056 2021 1997 1970 1956 1964 1971 2066 2241 2372 2423 2403 2376 2324 2270 2199 2093 2041	0ifference -1081 -1061 -1064 -1070 -1075 -1080 -1088 -1089 -1056 -1017 -1049 -1059 -1052 -1052 -1043 -1043 -1040 -1050 -1050	3216 3149 3119 3100 3054 2992 2973 2957 3112 3306 3420 3446 3442 3407 3389 3337 3231 3138	Hydr #2 2128 2084 2053 2030 1981 1991 1991 1886 1875 1936 2099 2265 2362 2387 2353 2339 2292 2180 2072 1997	Difference -1087 -1065 -1066 -1066 -1069 -1073 -1081 -1086 -1050 -1014 -1041 -1055 -1060 -1055 -1054 -1051 -1050 -1056	7582 7286 7258 7089 6300 4832 3424 2352 1701 2243 4221 6190 7507 8431 8964 9373 9465 8707 6890 4635	Hydr #2 5325 5049 5017 4851 4084 2611 1196 134 -456 118 2067 3985 5278 6195 6727 7135 7225 6474 4671 2406	Difference -2257 -2227 -2241 -2238 -2215 -2221 -2228 -2115 -2125 -2125 -2125 -2125 -2229 -2236 -2237 -2238 -2240 -2233 -2219 -2229			
1-May 2-May 3-May 5-May 5-May 5-May 10-May 10-May 11-May 12-May 13-May 15-May 15-May 15-May 15-May 12-May 1	-434 -579 -634 -694 -889 -1150 -1327 -1415 -1314 -994 -608 -274 -233 -261 -373 -556 -937 -1342 -1431 -1433 -1431 -1433 -1256	Hydr #2 -415 -593 -647 -705 -894 -1158 -1335 -1329 -1013 -615 -374 -283 -248 -252 -283 -395 -574 -1436 -1433 -1433 -1433 -1433 -1260	Difference  19 -14 -13 -11 -5 -9 -8 -11 -16 -19 -7 -5 -9 -15 -19 -22 -18 -6 -4 -2 0 -4 -6	1252 1234 1232 1240 1236 1240 1236 1233 1313 1353 1367 1366 1352 137 1312 1298 1301 1304 1301	Hydr #2 859 848 844 850 851 849 851 849 877 947 972 979 973 971 961 903 906 909 909	Difference -393 -386 -388 -389 -389 -389 -389 -389 -389 -386 -376 -366 -381 -390 -395 -391 -391 -395 -391 -391 -395 -394 -389 -394 -389	9151 9140 9185 9240 9252 9259 9311 9338 9450 9625 9665 9616 9581 9513 9517 9526 9626 9691 9710	Hydr #2 6413 6435 6478 6532 6541 65545 6526 6585 6626 67 6954 7007 6974 6923 6827 6815 6848 6857 6912 69693 7091 77368	Difference -2737 -2705 -2706 -2708 -2708 -2711 -2719 -2726 -2711 -2673 -2669 -2667 -2657 -2642 -2657 -2686 -2703 -2709 -2712 -2705 -2712 -2705 -2678 -2678 -2705 -2678	5491 5449 5447 5462 5466 5472 5506 5522 5587 5890 5812 5850 5831 5822 5789 5749 5698 5749 5698 5738 5732 5732 5732 5732 5732 5732 5732 5733 5733	Hydr #2  3887  3880  3871  3883  3881  3881  3994  4002  4015  4129  4128  4068  4075  4125  4225  4315  4225  4354  4455  4225  4368	Difference -1604 -1569 -1575 -1580 -1585 -1588 -1588 -1586 -1479 -1476 -1497 -1519 -1529 -1546 -1560 -1560 -1580 -1580 -1583 -1581 -1551 -1558 -1447	5495 5495 5451 5454 5453 5450 5452 5483 5498 5561 5673 5797 5845 5831 5823 5793 5760 5711 5646 5641 5686 5708 5708 5709 5708	3887 3882 3870 3870 3873 3865 3863 3922 4042 4203 4304 4335 4302 4277 4234 4195 4168 4068 4057 4098 4131 4202 4341 4506	Difference -1608 -1569 -1579 -1579 -1585 -1589 -1589 -1586 -1576 -1519 -1470 -1493 -1551 -1559 -1559 -1559 -1559 -1557 -1577 -1577 -1577 -1444	3187 3118 3085 3067 3045 3036 3051 3122 3257 3421 3483 3461 3128 3371 3313 3238 3143 3108 3138 3174 3246 3364 3364	Hydr #2 2106 2056 2021 1997 1970 1956 1964 1971 2064 2271 2372 2423 2403 2376 2324 2270 2199 2093 2041 2054 2074 2142 2292 2507	0ifference -1081 -1061 -1064 -1070 -1075 -1080 -1089 -1056 -1017 -1049 -1059 -1058 -1057 -1047 -1043 -1040 -1067 -1084 -1104 -1075 -1084 -1104 -1072 -1072	3216 3149 3119 3100 3054 2992 2973 2957 2987 3112 3306 3420 3446 3442 3407 3389 3337 3231 3138 3084 3135 3323 3084	Hydr #2 2128 2084 2053 2030 1981 1991 1886 1875 1936 2099 2265 2386 2387 2353 2339 2292 2180 2072 1997 1986 2038 2038	Difference -1087 -1065 -1066 -10669 -1069 -1073 -1081 -1082 -1050 -1014 -1041 -1041 -1058 -1060 -1055 -1054 -1050 -1065 -1065 -1065 -1065 -1065 -1065 -1065 -1065 -1065 -1065	7582 7286 7286 7286 7089 6300 4832 3424 2352 4221 4221 6190 7507 8431 9373 9465 8707 6890 43181 2517 2423	Hydr #2 5325 5049 5017 4851 4084 2611 1196 134 -456 118 2067 3985 5278 6195 6727 7135 7225 6474 4671 2406 935 281 223	Difference -2257 -2227 -2221 -2228 -2215 -2221 -2228 -2155 -2125 -2125 -2125 -2125 -2229 -2236 -2237 -2238 -2240 -2237 -2238 -2240 -2237 -2238 -2240 -2237 -2238 -2240 -2237 -2238 -2240 -2237 -2238 -2240 -2237 -2239 -229 -229 -229 -229 -229 -229 -22			
1-May 2-May 3-May 4-May 5-May 5-May 6-May 7-May 8-May 10-May 11-May 12-May 13-May 13-May 15-May 15-May 15-May 12-May 12-May 12-May 12-May 13-May 13-M	-434 -579 -634 -694 -889 -1150 -1327 -1415 -1314 -608 -368 -274 -233 -233 -261 -373 -556 -937 -1302 -1433 -1256 -999	Hydr #2  -415 -593 -647 -705 -894 -1158 -1335 -1426 -1329 -1013 -615 -374 -283 -248 -252 -283 -395 -574 -943 -1306 -1433 -1433 -1260 -932 -599	Difference  19 -14 -13 -13 -11 -5 -9 -8 -11 -16 -19 -7 -5 -9 -15 -19 -23 -22 -18 -6 -4 -2 0 -4 -6 0	1252 1234 1232 1239 1240 1237 1240 1236 1253 1313 1353 1367 1366 1352 1337 1312 1298 1301 1304 1304 1305 1330	Hydr #2 859 848 844 850 851 849 851 849 977 947 972 973 971 961 950 906 909 906 911 942 1006	Difference -393 -386 -388 -389 -389 -389 -389 -388 -376 -366 -381 -390 -395 -394 -391 -387 -391 -387 -391 -388 -376 -388 -376 -388 -376 -388 -376 -388 -376 -388 -376 -388 -376 -388 -376 -388 -376 -388 -388 -376 -388 -388 -376 -388 -388 -388 -388 -388 -388 -389 -389	9151 9140 9185 9240 9252 9259 9311 9338 9450 9625 9661 9581 9517 9557 9569 9626 9691 9710 9796	Hydr #2 6413 6435 6478 6532 6541 6540 6585 6626 6772 6867 6954 7007 6974 6923 6827 6815 6848 6857 6912 6969 6983 7091 7245	Difference -2737 -2705 -2706 -2708 -2708 -2719 -2726 -2711 -2678 -2667 -2667 -2671 -2657 -2642 -2657 -2712 -2712 -2712 -2715 -2712 -2715 -2722 -2727 -2727 -2725 -2678	5491 5449 5447 5462 5466 5472 5506 5522 5887 5812 5825 5749 5697 5648 5703 5732 5783 5683 5783 5683 5783 5683	Hydr #2  3887  3880  3871  3883  3881  3920  3944  4068  4223  4313  4303  4227  4233  4189  4068  4075  4122  4155  4267  4590	Difference -1604 -1569 -1575 -1580 -1588 -1588 -1586 -1586 -1497 -1419 -1556 -1560 -1560 -1580 -1583 -1581 -1577 -1513 -1544 -	5495 5451 5444 5453 5450 5452 5483 5498 5561 5673 5797 5845 5831 5823 5793 5760 5711 5646 5646 5708 5708 5708 5708 5708 5708 5708 5708	Hydr #2  3887  3882  3870  3873  3865  3863  3898  39922  4042  4204  4304  4330  4302  4277  4234  4195  41142  4068  4057  4098  4131  4202  4341  4506  4582	Difference -1608 -15699 -1579 -1589 -1589 -1586 -1519 -1493 -1511 -1530 -1547 -1559 -1565 -1579 -1584 -1577 -1584 -1587 -1487 -1447 -1445	3187 3118 3085 3067 3045 3036 3051 3061 3122 3257 3421 348 3371 3313 3228 3133 3108 3138 3138 3146 3364 3364 3364 3364	Hydr #2 2106 2056 2021 1997 1970 1956 1964 1971 2066 2241 2372 2423 2403 2376 2324 2270 2199 2093 2041 2054 2074 2142 2292 2507	Difference -1081 -1061 -1064 -1070 -1070 -1075 -1080 -1088 -1056 -1017 -1049 -1059 -1059 -1052 -1043 -1043 -1044 -1100 -1064 -1100 -1104 -1072 -1084	3216 3149 3119 3100 3054 2997 2957 2987 3306 3420 3446 3442 3407 3389 3337 3231 3138 3082 3082 3083 3295	Hydr #2 2128 2084 2084 2030 2030 1981 1911 1886 1875 1936 2099 2265 2386 2387 2353 2339 2292 2180 2072 1997 1986 2038 2165 2382	Difference -1087 -1065 -1066 -1069 -1073 -1081 -1086 -1086 -1069 -1073 -1081 -1084 -1041 -1053 -1060 -1055 -1055 -1055 -1055 -1055 -1059 -1051 -1065 -1055 -1085 -1098 -1097 -1069	7582 7286 7286 7286 6300 4832 3424 2352 1701 2243 4221 6190 7507 8431 8964 8937 9465 8707 6890 4635 3181 2517 2423 3410 5256	Hydr #2 5325 5049 5017 4851 4084 2611 1196 134 -455 118 2067 3985 5278 6195 6727 7135 6474 4671 2406 935 281 223 1233 3058	Difference -2257 -2237 -22241 -2228 -2215 -2221 -2228 -2215 -2155 -2155 -2205 -2229 -2236 -2237 -2238 -2249 -2245 -2219 -2219 -2219 -2219 -2219 -2219			
1-May 2-May 3-May 4-May 5-May 6-May 6-May 6-May 10-May 11-May 11-	-434 -579 -634 -694 -889 -1150 -1327 -1415 -1314 -994 -608 -274 -233 -261 -373 -556 -937 -1342 -1431 -1433 -1431 -1433 -1256	Hydr #2 -415 -593 -647 -705 -894 -1158 -1335 -1329 -1013 -615 -374 -283 -248 -252 -283 -395 -574 -1436 -1433 -1433 -1433 -1433 -1260	Difference  19 -14 -13 -11 -5 -9 -8 -11 -16 -19 -7 -5 -9 -15 -19 -22 -18 -6 -4 -2 0 -4 -6	1252 1234 1232 1240 1236 1240 1236 1233 1313 1353 1367 1366 1352 137 1312 1298 1301 1304 1301	Hydr #2 859 848 844 850 851 849 851 849 877 947 972 979 973 971 961 903 906 909 909	Difference -393 -386 -388 -389 -389 -389 -389 -389 -389 -386 -376 -366 -381 -390 -395 -391 -391 -395 -391 -391 -395 -394 -389 -394 -389	9151 9140 9185 9240 9252 9259 9311 9338 9450 9625 9665 9616 9581 9513 9517 9526 9626 9691 9710	Hydr #2 6413 6435 6478 6532 6541 65545 6526 6585 6626 67 6954 7007 6974 6923 6827 6815 6848 6857 6912 69693 7091 77368	Difference -2737 -2705 -2706 -2708 -2708 -2711 -2719 -2726 -2711 -2673 -2669 -2667 -2657 -2642 -2657 -2686 -2703 -2709 -2712 -2705 -2712 -2705 -2678 -2678 -2705 -2678	5491 5449 5447 5462 5466 5472 5506 5522 5587 5890 5812 5850 5831 5822 5789 5749 5698 5749 5698 5738 5732 5732 5732 5732 5732 5732 5732 5733 5733	Hydr #2  3887  3880  3871  3883  3881  3881  3994  4002  4015  4129  4128  4068  4075  4125  4225  4315  4225  4354  4455  4225  4368	Difference -1604 -1569 -1575 -1580 -1585 -1588 -1588 -1586 -1479 -1476 -1497 -1519 -1529 -1546 -1560 -1560 -1580 -1580 -1583 -1581 -1551 -1558 -1447	5495 5495 5451 5454 5453 5450 5452 5483 5498 5561 5673 5797 5845 5831 5823 5793 5760 5711 5646 5641 5686 5708 5708 5709 5708	3887 3882 3870 3870 3873 3865 3863 3922 4042 4203 4304 4335 4302 4277 4234 4195 4168 4068 4057 4098 4131 4202 4341 4506	Difference -1608 -1569 -1579 -1579 -1585 -1589 -1589 -1586 -1576 -1519 -1470 -1493 -1551 -1559 -1559 -1559 -1559 -1557 -1577 -1577 -1557 -1447	3187 3118 3085 3067 3045 3036 3051 3122 3257 3421 3483 3461 3128 3371 3313 3238 3143 3108 3138 3174 3246 3364 3364	Hydr #2 2106 2056 2021 1997 1970 1956 1964 1971 2064 2271 2372 2423 2403 2376 2324 2270 2199 2093 2041 2054 2074 2142 2292 2507	0ifference -1081 -1061 -1064 -1070 -1075 -1080 -1089 -1056 -1017 -1049 -1059 -1058 -1057 -1047 -1043 -1040 -1067 -1084 -1104 -1075 -1084 -1104 -1072 -1072	3216 3149 3119 3100 3054 2992 2973 2957 2987 3112 3306 3420 3446 3442 3407 3389 3337 3231 3138 3084 3135 3323 3084	Hydr #2 2128 2084 2053 2030 1981 1991 1886 1875 1936 2099 2265 2386 2387 2353 2339 2292 2180 2072 1997 1986 2038 2038	Difference -1087 -1065 -1066 -10669 -1069 -1073 -1081 -1082 -1050 -1014 -1041 -1041 -1058 -1060 -1055 -1054 -1050 -1065 -1065 -1065 -1065 -1065 -1065 -1065 -1065 -1065 -1065	7582 7286 7286 7286 7089 6300 4832 3424 2352 4221 4221 6190 7507 8431 9373 9465 8707 6890 43181 2517 2423	Hydr #2 5325 5049 5017 4851 4084 2611 1196 134 -456 118 2067 3985 5278 6195 6727 7135 7225 6474 4671 2406 935 281 223	Difference -2257 -2227 -2221 -2228 -2215 -2221 -2228 -2155 -2125 -2125 -2125 -2125 -2229 -2236 -2237 -2238 -2240 -2237 -2238 -2240 -2237 -2238 -2240 -2237 -2238 -2240 -2237 -2238 -2240 -2237 -2238 -2240 -2237 -2239 -229 -229 -229 -229 -229 -229 -22			
1-May 2-May 3-May 4-May 5-May 5-May 6-May 7-May 8-May 10-May 11-May 12-May 13-May 13-May 13-May 12-May 12-May 12-May 12-May 13-May 12-May 12-M	-434 -579 -634 -694 -889 -1150 -1327 -1415 -1314 -994 -608 -274 -233 -261 -373 -556 -937 -1431 -1431 -1433 -1256 -926 -599 -433 -415 -407	Hydr #2  -415 -593 -647 -705 -894 -1158 -1335 -1426 -1323 -1013 -615 -374 -283 -248 -252 -283 -395 -574 -1343 -1433 -1433 -1433 -1433 -1433 -1433 -1433 -1433 -1433 -1433 -1433 -1433 -1433 -1433 -1443 -15	Difference  19 -14 -13 -13 -11 -5 -9 -8 -8 -11 -16 -19 -7 -5 -9 -15 -19 -22 -18 -6 -4 -2 -0 -4 -6 0 -2 -6 -8	1252 1234 1232 1240 1240 1236 1253 1313 1353 1367 1367 1366 1352 1337 1312 1298 1301 1304 1301 1305 1304 1406 1424 1424	Hydr #2 859 848 844 850 851 849 877 947 972 979 973 971 961 960 906 911 1026 1023 1019	Difference -393 -386 -388 -389 -389 -389 -389 -389 -389 -389	9151 9140 9185 9240 9252 9259 9311 9338 9450 9536 9616 9581 9513 9517 9557 9569 9626 9691 9706 9796 9922 10042 10117	Hydr #2 6413 6435 6478 6532 6541 6540 6585 6626 6772 6954 7007 6974 6923 68215 6848 6857 6912 6969 6983 7091 7245 7368 7432 7453	Difference -2737 -2705 -2706 -2708 -2711 -2719 -2719 -2726 -2667 -2667 -2667 -2667 -2667 -2667 -2667 -2715 -	5491 5449 5447 5462 5466 5472 5506 5522 5587 5699 5812 5822 5789 5749 5648 5658 5703 5732 5783 563 5703 5732 5783 563 5773 663 663 663 663 663 663 663 663 663	Hydr #2  3887  3880  3871  3883  3881  3920  3944  4068  4223  4315  4339  4315  4339  4277  4237  4277  4215  4225  4155  4225  4155  4225  4155  4225  4155  4254  45524  45524  45524	Difference -1604 -1569 -1575 -1580 -1585 -1588 -1588 -1586 -1577 -1519 -1479 -1497 -1497 -1511 -1529 -1556 -1560 -1569 -1580 -1569 -1581 -1577 -1515 -1555 -1556 -1569 -1580 -1580 -1581 -1577 -1449 -1449 -1449 -1449 -1449	5495 5451 5444 5443 5453 5450 5452 5483 5561 5673 5797 5845 5823 5796 5711 5646 5641 5680 5708 5708 5708 5708 5708 5708 5708 57	Hydr #2 3887 3882 3870 3882 3873 3873 3865 3898 3922 4203 4304 4203 4304 4155 4058 4057 4234 4155 4058 4057 4234 4155 4558 4542 4558	Difference -1608 -1569 -1579 -1574 -1579 -1589 -1589 -1589 -1376 -1519 -1470 -1493 -1511 -1530 -1559 -1559 -1577 -1559 -1577 -1577 -1444 -1444 -1444 -1444 -1444	3187 3118 3085 3067 3045 3036 3051 3061 3122 3257 3423 3483 3461 3428 3371 3313 3138 3138 3174 3264 3364 3364 3364 3364 3365 3724 3704	Hydr #2 2106 2056 2056 2021 1997 1970 1976 1964 1971 2066 2372 2423 2403 2403 2270 2199 2093 2041 2054 2074 2142 2292 2507 2647 2657	Difference -1081 -1061 -1064 -1070 -1075 -1080 -1088 -1089 -1055 -1017 -1049 -1058 -1052 -1047 -1047 -1040 -1067 -1084 -1017 -1049 -1052 -1047 -1047 -1040 -1050	3216 3149 3119 3100 3054 2992 2973 2957 3112 3306 3442 3446 3442 3407 3389 3337 3231 3138 3082 3084 3135 3492 3673 3696 3666	Hydr #2 2128 2084 2053 2030 1981 1991 1886 1875 1936 22965 2362 2387 2353 2339 2292 2180 2072 1986 2038 2189 2072 21997 1986 2038 2180 2072 2952 2626 2629 2636	Difference -1087 -1065 -1066 -1069 -1073 -1081 -1086 -1082 -1050 -1014 -1041 -1041 -1053 -1066 -1055 -1055 -1054 -1051 -1066 -1051 -1066 -1051 -1067 -1069	7582 7286 7286 7288 6300 4832 424 2352 1701 2243 4221 6190 7507 6890 4635 3181 2517 2423 3410 5256 6763 7526	Hydr #2  5325  5049  5017  4851  4084  2611  1196  134  -456  1134  2067  3985  5278  6195  6727  7135  7225  6474  4671  2406  935  281  223  3058  4524  5259	Difference -2257 -2237 -2241 -2238 -2215 -2221 -2228 -2218 -2125 -2125 -2125 -2125 -2125 -2229 -2236 -2237 -2238 -2240 -2231 -2219 -2219 -2219 -2219 -2229 -2239 -2239 -2245 -2239 -2245 -2239 -2245 -2239 -2245 -2239 -2255 -2258			
1-May 2-May 3-May 4-May 5-May 5-May 5-May 7-May 8-May 10-May 11-May 12-May 12-May 13-May 14-May 15-May 16-May 12-May 12-M	-434 -579 -634 -694 -889 -1150 -1327 -1415 -1314 -994 -608 -274 -233 -261 -373 -556 -937 -1302 -1413 -1256 -999 -433 -999 -433 -999	Hydr #2 -415 -593 -647 -705 -894 -1158 -1335 -1426 -1329 -1013 -615 -374 -283 -248 -252 -283 -395 -574 -943 -1306 -1433 -1433 -1260 -932 -599 -435	Difference  19 -14 -13 -13 -11 -5 -9 -8 -11 -16 -19 -7 -5 -9 -15 -19 -22 -18 -6 -4 -2 0 0 -4 -6 0 -2 -6	1252 1234 1232 1239 1240 1237 1240 1237 1253 1313 1353 1369 1367 1366 1352 1312 1298 1301 1304 1301 1305 1305 1402 1436 1422 1436	Hydr #2 859 848 844 850 851 849 851 849 877 972 979 973 971 961 950 906 906 1026 1026	Difference -393 -386 -388 -389 -389 -389 -389 -389 -389 -386 -366 -381 -390 -395 -391 -387 -391 -395 -394 -393 -395 -394 -389 -396 -391 -391 -391 -391 -391 -391 -391 -391	9151 9140 9185 9240 9252 9259 9311 9338 9450 9625 9665 9616 9581 9513 9517 9557 9669 9691 9710 9796 9922 10042 10117	Hydr #2 6413 6435 6478 6532 6541 6580 6585 6626 6772 6867 7007 6974 6923 6827 6926 6826 6926 6927 6917 6912 6928 6837 7991 7245 7368 7439	Difference -2737 -2705 -2706 -2708 -2708 -2711 -2719 -2726 -2667 -2667 -2667 -2668 -2703 -2712 -2712 -2712 -2713 -2678 -2687 -2687 -2687 -2687 -2687 -2688 -2703 -2709 -2712 -2715 -	5491 5449 5447 5462 5466 5472 5506 5522 5587 5699 5812 5825 5789 5749 5697 5648 5658 5703 57783 5683 5783 5693 6039 6034	Hydr #2  3887  3880  3881  3881  3920  3944  4068  4223  4315  4339  4277  4233  41128  4068  4075  4122  4155  4259  4590  4572  4545	Difference -1604 -1569 -1575 -1580 -1585 -1588 -1588 -1586 -1577 -1519 -1476 -1497 -1511 -1529 -1545 -1560 -1560 -1580 -1580 -1581 -1577 -1518 -1577 -1499 -1449 -1449 -1449 -1442	5495 5451 5444 5453 5450 5452 5483 5498 5561 5673 5797 5845 5823 5793 5760 5711 5646 5641 5680 5779 5845 5880 5779 5646 6646 6646 6646 6646 6646 6646 664	Hydr #2 3887 3882 3870 3882 3873 3865 3863 3863 3899 3922 4042 4203 4304 4304 4195 4142 4273 4098 4057 4098 4057 4098 4341 4202 4341 4356 4556 4556 4556	Difference -1608 -1569 -1574 -1579 -1389 -1389 -1386 -1519 -1470 -1493 -15130 -1493 -15147 -1530 -1555 -1570 -1497 -1497 -14445 -1445 -1445 -1445	3187 3118 3085 3067 3045 3036 3051 3061 3122 3257 3421 3483 3461 3428 3371 3313 3238 3131 3108 3138 3174 3246 3364 3364 3364 3365 3685 3724	Hydr #2 2106 2056 2021 1997 1970 1956 1964 1971 2066 2241 2372 2423 2403 2376 2324 2270 2199 2093 2041 2054 2074 2074 2074 2074 2074 2074 2074 207	0ifference -1081 -1061 -1064 -1070 -1070 -1088 -1089 -1056 -1017 -1049 -1058 -1052 -1047 -1043 -1054 -1067 -1084 -1100 -1067 -1084 -1100 -1072 -1084 -1100 -1072 -1084 -1100 -1072 -1084 -1104 -1072 -1089 -1072 -1089 -1099 -1075	3216 3149 3119 3100 3054 2997 2957 2957 3112 3306 3420 3446 3442 3407 3389 3337 3231 3138 3084 3135 3235 3084 3135 3499 3592 3673 3686	Hydr #2 2128 2084 2053 2030 1981 1911 1886 1875 2099 2265 2362 2387 2353 2339 2292 2180 2072 1997 1986 2038 2165 2382 2562 2562 2629	0ifference -1087 -1065 -1066 -10669 -1069 -1073 -1081 -1088 -1050 -1041 -1041 -1055 -1050 -1055 -1054 -1050 -1055 -1068 -1051 -1068 -1051 -1068 -1051 -1068 -1051 -1068 -1097 -1069 -1027 -1030 -1044 -1050	7582 7286 7258 7089 6300 4832 3424 2352 1701 2243 4221 6190 7507 8431 8964 9373 9465 8707 6890 4635 3131 2517 2423 3410 5256 6763	Hydr #2 5325 5049 5017 4851 4084 2611 1196 134 -456 118 2067 3985 5278 6195 6727 7135 7225 6474 4671 2406 935 281 223 1233 3058 4524	Difference -2257 -2237 -2241 -2228 -2215 -2221 -2228 -2215 -2157 -2125 -2155 -225 -2229 -2236 -2237 -2238 -2219 -2240 -2233 -2119 -2245 -2219 -2245 -2219 -2245 -2219 -2219 -2245 -2219 -2219 -2245 -2219 -2219 -22265			

Table 6. DSM2 Results for Mean Daily Proportion Positive Flows, Mean Daily Flow, and Mean Daily Velocity at Each Channel Node for April. Differences are calculated as Hydrology 2 or 2<sup>1</sup> minus Hydrology 1

			Proport	tion Positive Da	ily Flow			Ave	rage Daily Flow	v (cfs)			Mear	n Daily Velocity	y (ft/s)	
Channel Nodes		Baseline	Proposed	Difference between Baseline and Proposed	Proposed (DCC Open)	Difference between Baseline and Proposed (Open)	Baseline	Proposed	Difference between Baseline and Proposed	Proposed (DCC Open)	Difference between Baseline and Proposed (Open)	Baseline	Proposed	Difference between Baseline and Proposed	Proposed (DCC Open)	Difference Between Proposed and Proposed DCC Open
6	San Joaquin	0.99	0.89	-0.10	0.89	-0.01	2943	951	-1993	951	0.0	1.16	0.38	-0.78	0.38	0.00
9	San Joaquin	0.98	0.63	-0.35	0.63	0.00	2325	608	-1717	607	-0.4	1.33	0.36	-0.97	0.36	0.00
12	South Delta	0.98	0.58	-0.39	0.58	0.00	2303	585	-1718	585	-0.4	1.11	0.32	-0.79	0.32	0.00
49	Central Delta	0.53	0.53	0.00	0.53	0.00	3344	1576	-1768	2124	547.4	0.07	0.05	-0.02	0.05	0.01
50	Central Delta	0.53	0.52	0.00	0.53	0.00	3331	1473	-1858	2050	576.3	0.08	0.06	-0.02	0.07	0.01
54	San Joaquin	1.00	0.97	-0.03	0.96	0.00	610	330	-280	331	0.4	0.35	0.19	-0.16	0.19	0.00
94	South Delta	0.52	0.52	0.00	0.52	0.00	-251	-406	-155	-404	2.0	0.00	-0.02	-0.02	-0.02	0.00
124	South Delta	0.46	0.46	0.00	0.47	0.00	-2302	-2053	249	-2209	-155.2	-0.06	-0.06	0.01	-0.06	0.00
148	South Delta	0.52	0.52	0.00	0.52	0.00	-285	-345	-60	-348	-2.3	-0.01	-0.02	-0.01	-0.02	0.00
310	Central Delta	0.52	0.52	-0.01	0.52	0.00	-110	-461	-351	-261	199.3	0.03	0.00	-0.02	0.02	0.01
388	North Delta	0.65	0.62	-0.03	0.61	-0.02	943	787	-156	683	-103.9	0.55	0.47	-0.08	0.41	-0.06
412	North Delta	0.94	0.85	-0.09	0.84	-0.01	6856	5726	-1130	5727	0.5	0.66	0.56	-0.11	0.56	0.00
421	North Delta	0.71	0.66	-0.05	0.69	0.02	4163	3515	-648	3825	310.7	0.53	0.45	-0.08	0.49	0.04
422	North Delta	0.70	0.66	-0.04	0.61	-0.05	4157	3509	-648	2636	-872.8	0.47	0.40	-0.07	0.30	-0.10
423	North Delta	0.62	0.59	-0.02	0.57	-0.02	2303	1854	-449	1376	-478.1	0.38	0.31	-0.07	0.24	-0.08
429	North Delta	0.59	0.57	-0.02	0.56	-0.01	2284	1836	-448	1359	-476.8	0.34	0.28	-0.06	0.22	-0.06
434	North Delta	0.53	0.53	0.00	0.53	0.00	4689	3418	-1271	2839	-579.0	0.09	0.07	-0.01	0.07	-0.01

Table 7. DSM2 Results for Mean Daily Proportion Positive Flows, Mean Daily Flow, and Mean Daily Velocity at Each Channel Node for May. Differences are calculated as Hydrology 2 or 2<sup>1</sup> minus Hydrology 1

			Proport	ion Positive Da	aily Flow			Ave	rage Daily Flow	v (cfs)			Mear	Daily Velocity	y (ft/s)	
Channel Nodes		Baseline	Proposed	Difference between Baseline and Proposed	Proposed (DCC Open)	Difference between Baseline and Proposed (Open)	Baseline	Proposed	Difference between Baseline and Proposed	Proposed (DCC Open)	Difference between Baseline and Proposed (Open)	Baseline	Proposed	Difference between Baseline and Proposed	Proposed (DCC Open)	Difference Between Proposed and Proposed DCC Open
6	San Joaquin	0.72	0.57	-0.15	0.57	0	627	228	-399	228	0	0.34	0.14	-0.21	0.14	0.00
9	San Joaquin	0.59	0.55	-0.04	0.55	0	343	64	-279	64	0	0.26	0.08	-0.18	0.08	0.00
12	South Delta	0.56	0.53	-0.03	0.53	0	308	30	-279	30	0	0.21	0.07	-0.14	0.07	0.00
49	Central Delta	0.52	0.52	0	0.53	0.01	1365	545	-820	1292	747	0.04	0.03	-0.01	0.04	0.01
50	Central Delta	0.52	0.52	0	0.52	0	1231	372	-859	1157	785	0.06	0.05	-0.01	0.06	0.01
54	San Joaquin	0.9	0.78	-0.12	0.77	-0.01	263	142	-120	142	0	0.16	0.09	-0.07	0.09	0.00
94	South Delta	0.51	0.5	-0.01	0.5	0	-758	-822	-64	-819	3	-0.07	-0.07	-0.01	-0.07	0.00
124	South Delta	0.46	0.46	0	0.46	0	-2352	-2230	122	-2435	-204	-0.06	-0.06	0.00	-0.07	-0.01
148	South Delta	0.51	0.51	0	0.51	0	-512	-539	-28	-543	-3	-0.04	-0.04	0.00	-0.04	0.00
310	Central Delta	0.51	0.51	0	0.52	0.01	-734	-745	-11	-476	269	-0.02	-0.02	0.00	0.00	0.02
388	North Delta	0.73	0.65	-0.08	0.62	-0.03	1311	929	-383	791	-138	0.74	0.54	-0.20	0.47	-0.07
412	North Delta	1	0.95	-0.05	0.95	0	9525	6911	-2614	6911	0	0.91	0.66	-0.25	0.66	0.00
421	North Delta	0.86	0.72	-0.14	0.75	0.03	5686	4187	-1499	4596	409	0.71	0.53	-0.18	0.58	0.05
422	North Delta	0.84	0.71	-0.13	0.63	-0.08	5677	4178	-1499	3078	-1100	0.63	0.47	-0.16	0.35	-0.12
423	North Delta	0.68	0.62	-0.06	0.59	-0.03	3281	2247	-1034	1604	-643	0.54	0.37	-0.16	0.27	-0.10
429	North Delta	0.63	0.59	-0.04	0.57	-0.02	3253	2219	-1035	1575	-644	0.46	0.33	-0.13	0.25	-0.08
434	North Delta	0.53	0.53	0	0.53	0	5980	3805	-2175	3021	-784	0.10	0.08	-0.02	0.07	-0.01

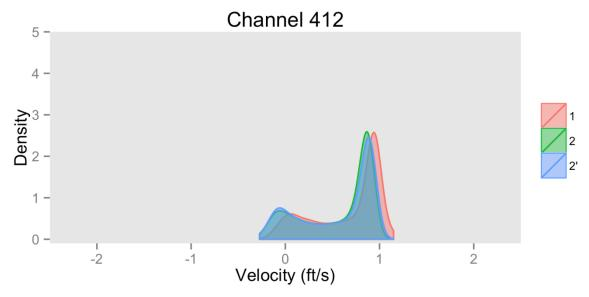


Figure 2. Density plot of velocity (ft/s) observed at DSM2 Channel Node 412 under three scenarios during the April modeled period (Sacramento River near Sherwood Harbor, North Delta)

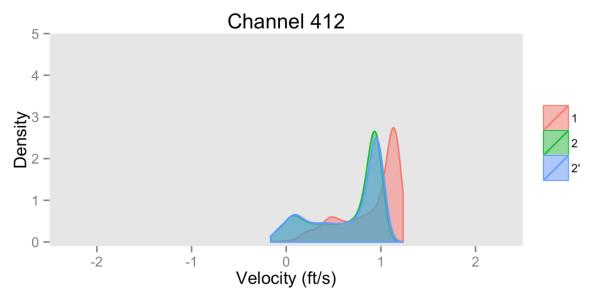


Figure 3. Density plot of velocity (ft/s) observed at DSM2 Channel Node 412 under three scenarios during the May modeled period (Sacramento River near Sherwood Harbor, North Delta)

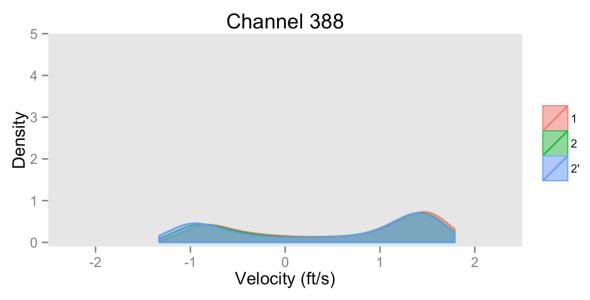


Figure 4. Density plot of velocity (ft/s) observed for DSM2 Channel 388, Sutter Slough and Sacramento River junction, in April

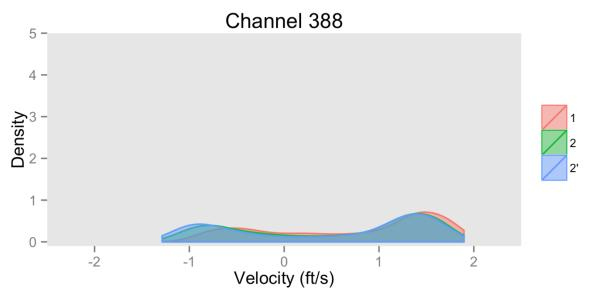


Figure 5. Density plot of velocity (ft/s) observed for DSM2 Channel 388, Sutter Slough and Sacramento River junction, in May

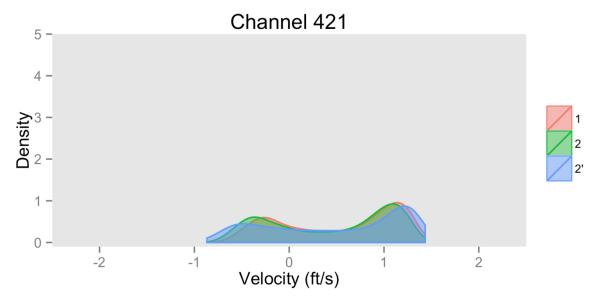


Figure 6. Density plot of velocity (ft/s) observed for DSM2 Channel 421, upstream of the DCC channel junction, in April

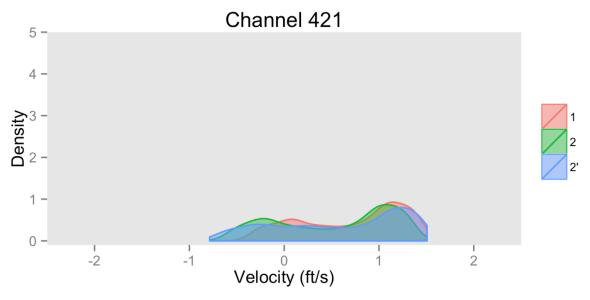


Figure 7. Density plot of velocity (ft/s) observed for DSM2 Channel 421, upstream of the DCC channel junction, in May

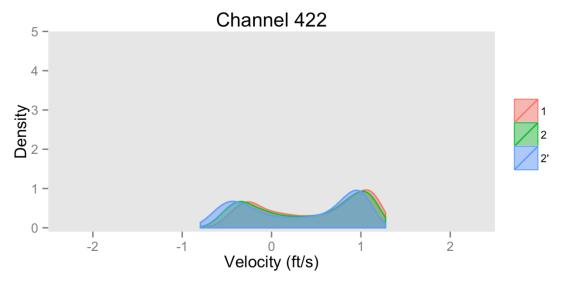


Figure 8. Density plot of velocity (ft/s) observed for DSM2 Channel 422, Sacramento River between Delta Cross Channel and Georgiana Slough in April

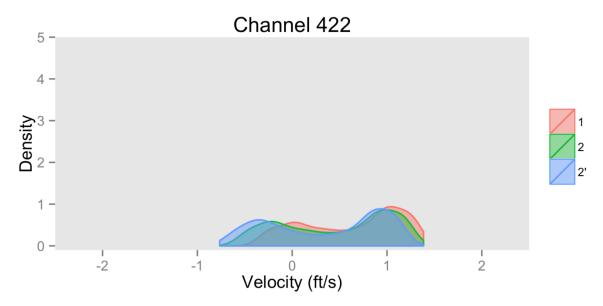


Figure 9. Density plot of velocity (ft/s) observed for DSM2 Channel 422, Sacramento River between Delta Cross Channel and Georgiana Slough in May

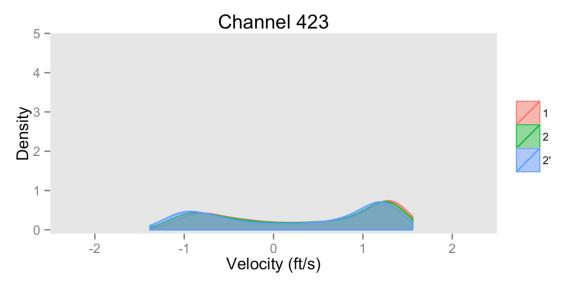


Figure 10. Density plot of velocity (ft/s) observed for DSM2 Channel 423, Sacramento River downstream of the Delta Cross Channel and Georgiana Slough in April

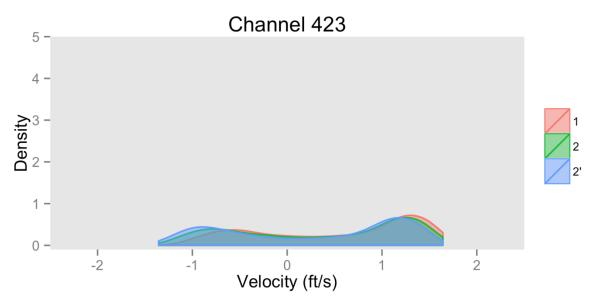


Figure 11. Density plot of velocity (ft/s) observed for DSM2 Channel 423, Sacramento River downstream of the Delta Cross Channel and Georgiana Slough in May

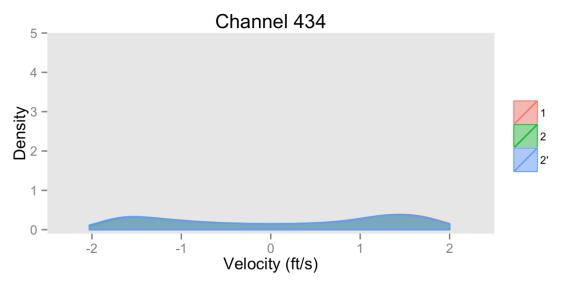


Figure 12. Density plot of velocity (ft/s) observed for DSM2 Channel 424, Sacramento River between Decker Island and Sherman Island in April

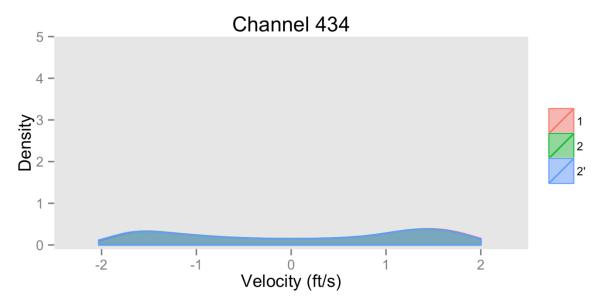


Figure 13. Density plot of velocity (ft/s) observed for DSM2 Channel 424, Sacramento River between Decker Island and Sherman Island in May

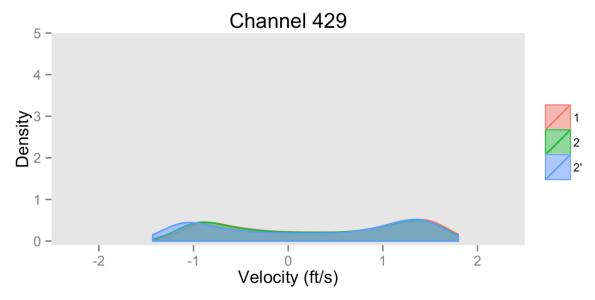


Figure 14. Density plot of velocity (ft/s) observed at DSM2 Channel Node 412 under three scenarios during the April modeled period (Sacramento River near Cache Slough, North Delta)

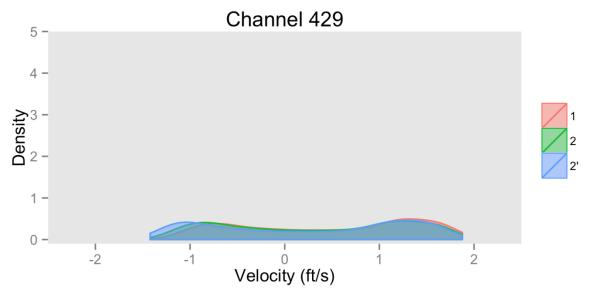


Figure 15. Density plot of velocity (ft/s) observed at DSM2 Channel Node 412 under three scenarios during the May modeled period (Sacramento River near Cache Slough, North Delta)

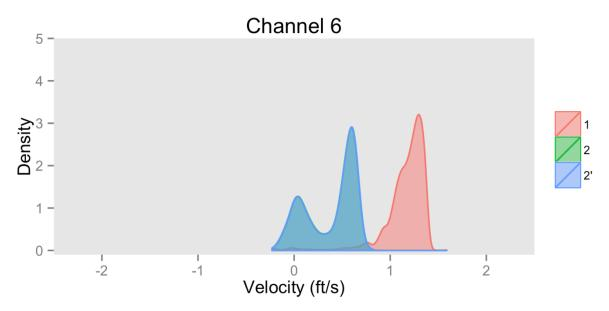


Figure 16. Density plot of velocity (ft/s) observed at DSM2 Channel Node 6 under three scenarios during the April modeled period (Upstream of Head of Old River on San Joaquin, San Joaquin)

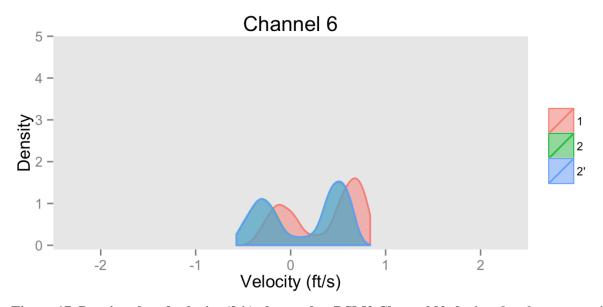


Figure 17. Density plot of velocity (ft/s) observed at DSM2 Channel Node 6 under three scenarios during the May modeled period (Upstream of Head of Old River on San Joaquin, San Joaquin)

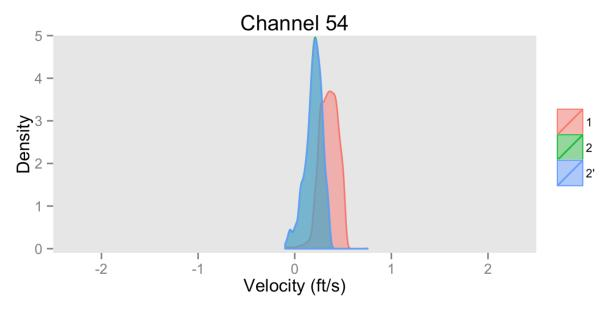


Figure 18. Density plot of velocity (ft/s) observed at DSM2 Channel Node 54 under three scenarios during the April modeled period Downstream of Head of Old River on Old River, San Joaquin)

•

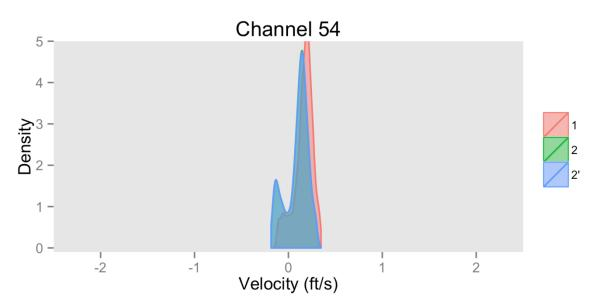


Figure 19. Density plot of velocity (ft/s) observed at DSM2 Channel Node 54 under three scenarios during the May modeled period (Downstream of Head of Old River on Old River, San Joaquin)

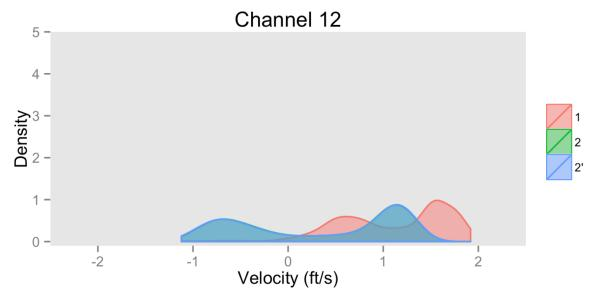


Figure 20. Density plot of velocity (ft/s) observed at DSM2 Channel Node 12 under three scenarios during the April modeled period (Upstream of Stockton Deepwater Shipping Channel , South Delta)

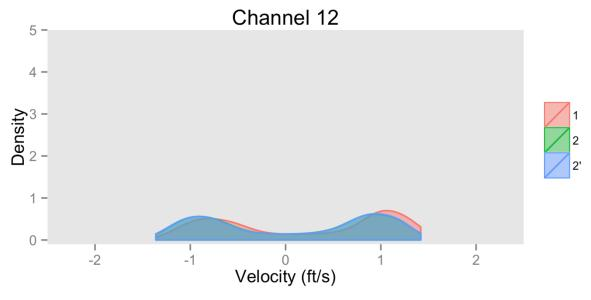


Figure 21. Density plot of velocity (ft/s) observed at DSM2 Channel Node 12 under three scenarios during the May modeled period (Upstream of Stockton Deepwater Shipping Channel , South Delta)

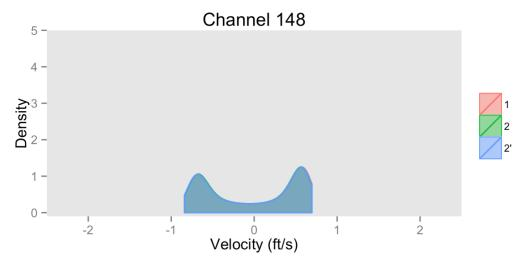


Figure 22. Density plot of velocity (ft/s) observed for DSM2 Channel 148, Middle River north of Railroad cut, in April

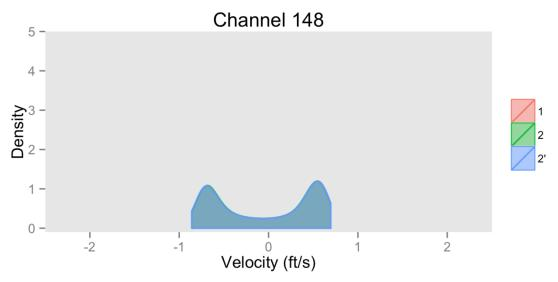


Figure 23. Density plot of velocity (ft/s) observed for DSM2 Channel 148, Middle River north of Railroad cut, in May

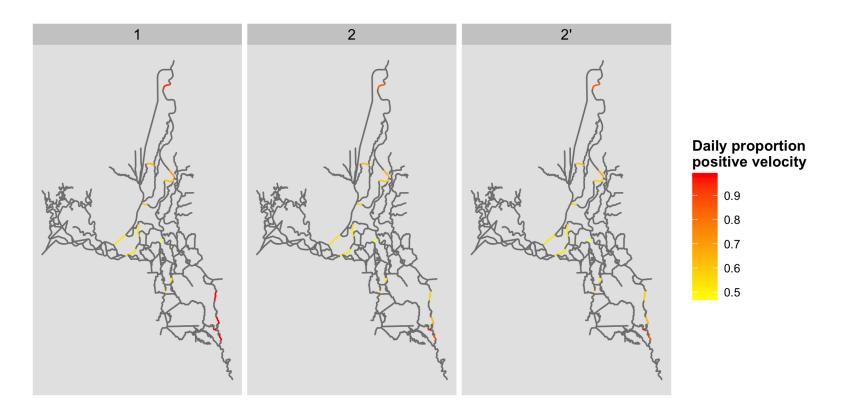


Figure 24. Maps of the Delta with Key Channels Color-Coded for Daily Proportion Positive Velocity, May 2015

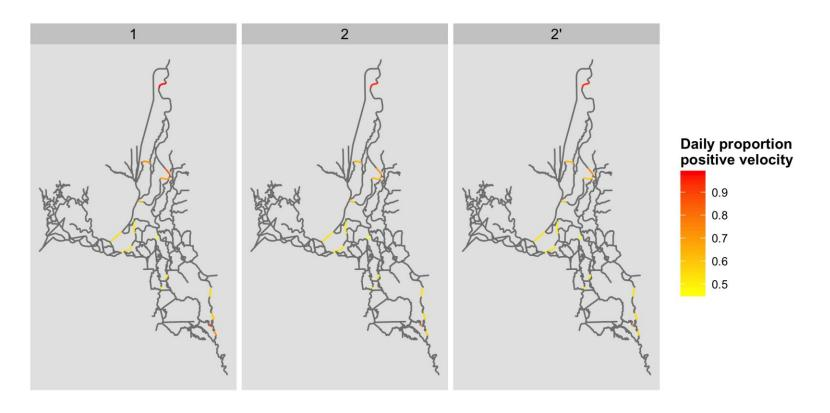


Figure 25. Maps of the Delta with Key Channels Color-Coded for Daily Proportion Positive Velocity, April 2015

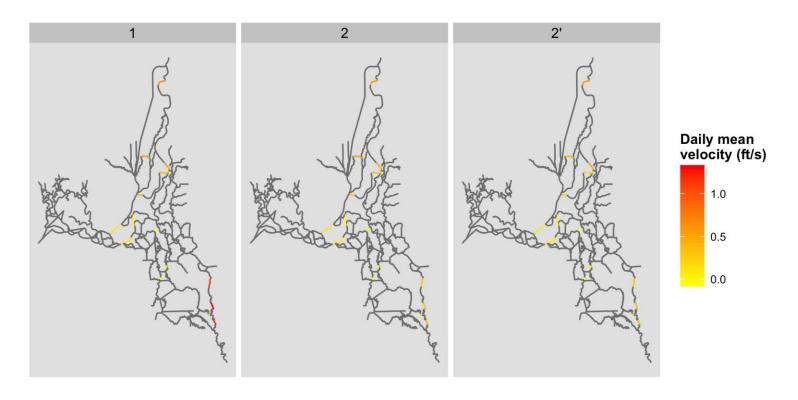


Figure 26. Maps of the Delta with Key Channels Color-Coded for Daily Mean Velocity Generated from DSM2, May 2015

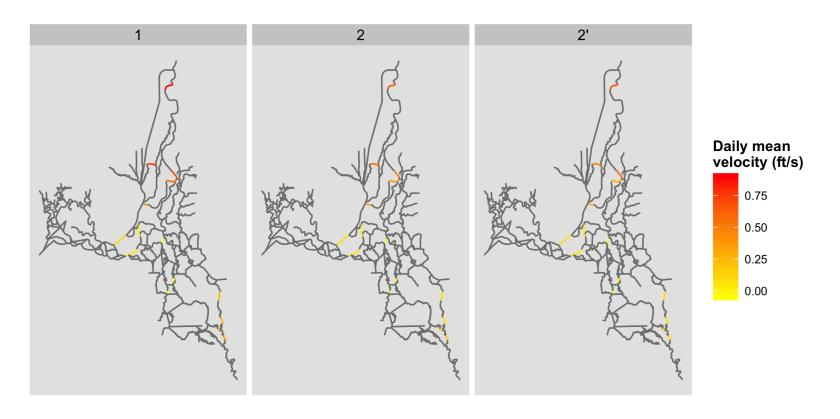


Figure 27. Maps of the Delta with Key Channels Color-Coded for Daily Mean Velocity Generated from DSM2, April 2015

# **Particle Tracking Model**

For the purposes of the biological review, particle "entrainment" was assessed for the three scenarios: Baseline, Project Description with closed DCC gates, Project Description with open DCC gates (Table 1). Although the DSM2 particle tracking model does not currently incorporate a behavioral component, particles are considered dependable proxies for the relative effect of hydrological conditions on early-stage smelt larval movement because larvae are weak swimmers and are only minimally capable of selectively maintaining a position in the water column [*i.e.*, they tend to behave a lot like neutrally buoyant particles; see Kimmerer (2008). Six injection locations and seven flux locations were assessed (Figure 28). Daily entrainment flux fate at the CVP/SWP projects at the end of the model period (May 31) was considered and graphed for cumulative daily flux (Figure 29). Combined entrainment at the Projects was highest in both scenarios for particles inserted at Station 815 (near Prisoners Point on the San Joaquin River). The flux of particles past Chipps Island from all injection points are shown in Figures 30 and 31 for both the modeled Baseline and Project Description scenarios.

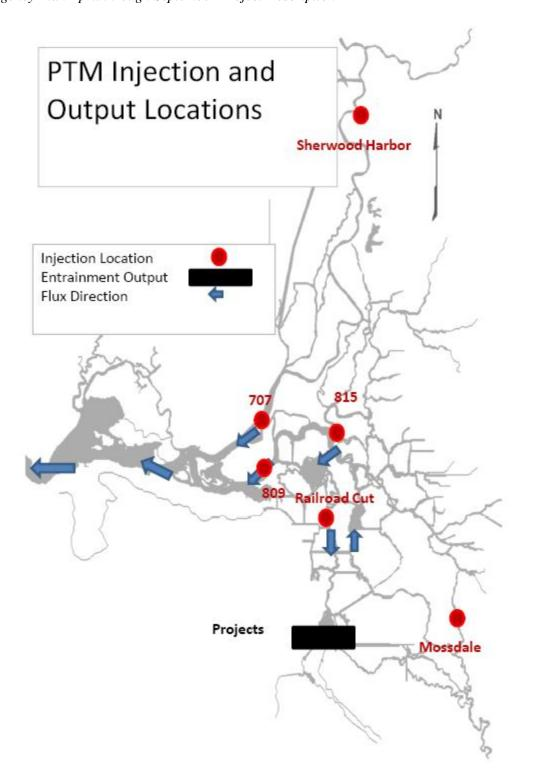


Figure 28. PTM Model injection and output locations. Six injection points are evaluated

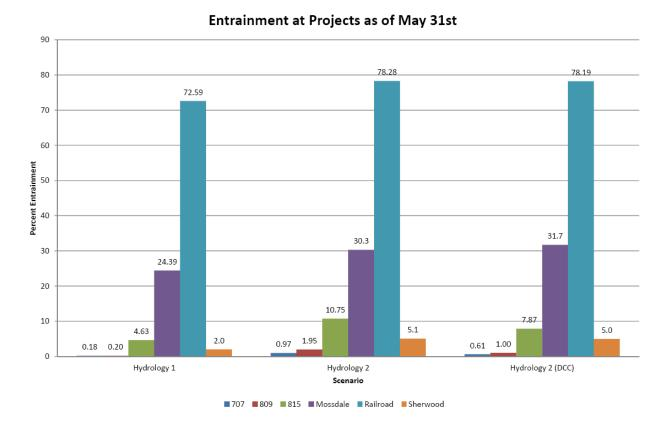


Figure 29. Entrainment at Projects from multiple injection locations under the Project Description (Hydrology 2) and Unmodified (Hydrology 1) model scenarios

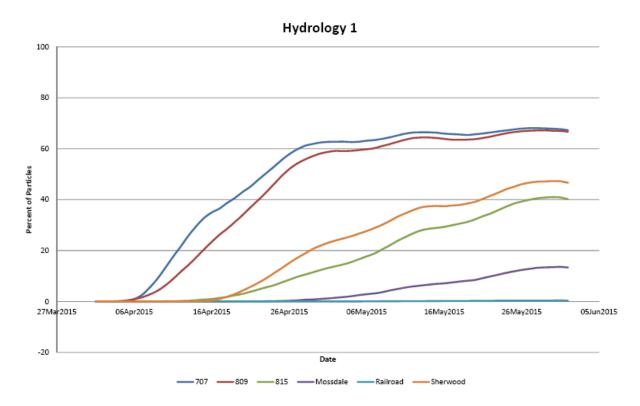


Figure 30. Flux Fate Past Chipps Island under the modeled Baseline scenario (Hydrology 1) for multiple injection locations

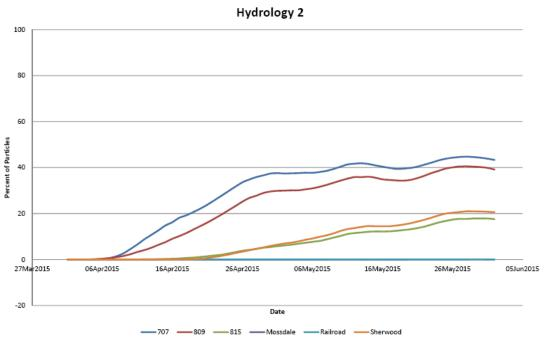


Figure 31. Flux Fate Past Chipps Island under the modeled Project Description scenario (Hydrology 2) for multiple injection locations

# **Status of the Species and Effects of Project Description**

## Status of Winter Run Chinook Salmon

A small number of winter-run Chinook Salmon (*Oncorhynchus tshawytscha*) (n=3,015; 90% CI= 2,741-3,290) returned to spawn in the upper Sacramento River in 2014. Of these 3,105 winter-run Chinook, 388 were collected at the Keswick trap for broodstock at Livingston Stone National Fish Hatchery. Assuming that 3-year old fish make up the majority of each spawning cohort, returning adults in 2014 were produced by a much smaller spawning escapement in 2011 (*i.e.*, 827 adult spawners). The effects of limited cold water storage and loss of temperature control out of Keswick Dam from mid-August through the fall of 2014 led to substantial egg and fry mortality. The mortality associated with this loss of temperature control was estimated to have affected up to 95% of the brood year 2014 eggs and fry (Doug Killam, CFDW, pers comm.). The average egg to fry mortality for brood year 2007-2012 was estimated to be 69% based on female escapement, fecundity, and the RBDD juvenile production index (Reclamation 2015).

As of March 11, 2015, approximately 408,704 juvenile winter-run Chinook Salmon were estimated to have migrated past the Red Bluff Diversion Dam (RBDD, Figures 32-33). The rotary screw traps at RBDD were operated for just 8 of 31 days during December 2014<sup>2</sup>, a period when the Sacramento River flows and turbidity levels were at their highest. Very few naturalorigin juvenile winter-run Chinook Salmon are hypothesized to remain upstream of the Delta and these are anticipated to migrate into the Delta and lower Sacramento River by the end of April based upon historical RBDD passage data (Tables 8-9). Monitoring data throughout the Sacramento River suggest that the majority of salmonids, including natural-origin juvenile winter-run Chinook Salmon are currently residing in the Lower Sacramento River and Delta (Figure 34, Tables 10-11). Detections of winter-run sized juveniles in the Chipps Island trawl monitoring have been low, but trending upwards, indicating that while few have migrated out of the Delta at this time, outmigration to the ocean is increasing (Figure 35). During April, the seaward migration of juvenile winter-run Chinook Salmon is likely to be completed due to changes in photoperiod and temperature, which stimulate smoltification and migratory behavior in these rearing fishes. Historical patterns indicate that the majority of out-migration typically occurs in March and is not complete until early spring (del Rosario et al. 2013). Discussions by the Delta Operations for Salmonids and Sturgeon (DOSS) team have estimated on March 17 that for the natural origin winter-run juveniles greater than 85% were rearing in the Delta, less than 15% had exited the Delta, and "few remaining stragglers" had yet to enter the Delta. A low level of salvage of winter-run sized juveniles has occurred during the winter, with a cumulative loss of 102 natural-origin winter-run sized juvenile Chinook as of March 20, 2015. This may be due to several factors, acting individually or in concert, including low population numbers, low exports, and low survival.

The entire production population of hatchery-origin winter-run Chinook Salmon were released into the upper Sacramento River in Redding from February 4-6, 2015. This segment of the

 $<sup>^2\</sup> Biweekly\ reports\ from\ RBDD\ are\ available\ at:\ http://www.fws.gov/redbluff/RBDD\%20JSM\%20Biweekly/2014/rbdd\_jsmp\_2014.html$ 

winter-run population, which was released concurrently with a storm pulse, began entering the North Delta within a week after release based on monitoring data, coded wire tag recoveries, and acoustic tag detections. Detection of acoustic tags and recoveries of CWT tags have in occurred at the Sacramento I-80 receiver, in the Knights Landing rotary screw traps (RSTs), the Sacramento regional beach seines, and the Sacramento trawls occurring near Sherwood Harbor on the Sacramento River. Discussions by the DOSS team have estimated passage into the Delta to be approximately 70-85% for the hatchery winter-run Chinook salmon. A subset of this release group from LSNFH was tagged with JSAT acoustic telemetry tags (n=500) and provided another means to track the downstream migration of the hatchery-origin winter-run juveniles, in addition to the standard river, Delta, and salvage fish monitoring efforts already in place. As of March 16, 2015, approximately 27.8% of the acoustic tagged hatchery winter-run were observed to have entered the Delta at the I-80/50 bridge in Sacramento, based on at least 2 detections of each tag by the array on the bridge abutments. If only single detections are used (which could include some false positives), the percentage of the tagged hatchery fish reaching the North Delta is 39.2%. It is worth noting that the Tisdale Weir did overtop immediately following the release of these fish and adipose fin-clipped juvenile salmonids (indicative of hatchery fish which includes both winter-run Chinook Salmon released from LSNFH and late-fall Chinook salmon concurrently released from the Coleman National Fish Hatchery [CNFH]) were rescued from the downstream apron of the weir. This observation suggests that some proportion of the hatchery release groups from both the LSNFH and CNFH releases entered the Sutter Basin and took that route downstream. As of March 20, 2015, the total observed loss of hatchery winter-run, confirmed by CWT, at the salvage facilities is 8.40. The DOSS estimates for the hatchery winterrun Chinook and the detected passage of the telemetry tagged differ considerably, which could result from, in part, detections probabilities being reduced due to high turbidity and flows, differential migration rates or holding patterns.

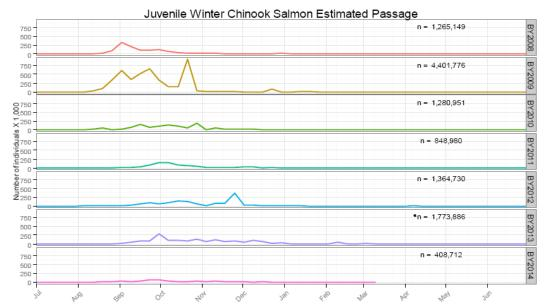


Figure 32. Weekly Estimated Passage of Juvenile Winter-run Chinook Salmon at Red Bluff Diversion Dam (RK 391) by Brood-Year (BY)<sup>3</sup>

-

<sup>&</sup>lt;sup>3</sup> Fish sampled using rotary-screw traps for the period of July1, 2008 to present. Winter-run passage value interpolated using a monthly mean for the period October 1, 2013-October 17, 2013 due to government shutdown. Figure supplied by USFWS on March 11, 2015.

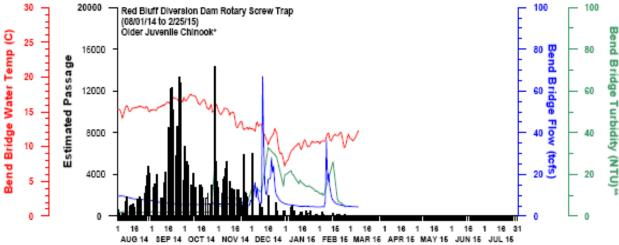


Figure 33. Red Bluff Diversion Dam Passage of Juvenile Older Chinook Salmon and Associated Environmental Data<sup>4</sup>

Table 8. Estimated Passage of Juvenile Winter Chinook Salmon at Red Bluff Diversion Dam (RK391) by Passage Quartile and Brood Year (BY)<sup>5</sup>

	Winter run Chinook Brood										
	2007	2008	2009	2010	2011	2012	2013				
First	1/9/08	2/20/09	1/25/10	1/5/11	1/24/12	12/21/12	2/14/14				
25%	1/25/08	3/1/09	3/3/10	3/16/11	3/22/12	3/18/13	3/5/14				
50%	3/15/08	3/12/09	3/13/10	4/4/11	4/7/12	3/26/13	3/9/14				
75%	3/25/08	3/26/09	3/31/10	4/15/11	4/11/12	4/4/13	3/14/14				
Last	4/28/08	5/19/09	4/28/10	4/22/11	4/27/12	4/15/13	4/11/14				

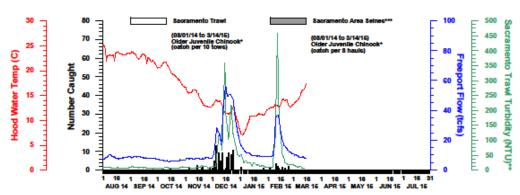


Figure 34. Sacramento Trawl and Sacramento Area Beach Seines Older Juvenile Chinook Salmon Catch Data and Associated Environmental Data<sup>6</sup>

<sup>&</sup>lt;sup>4</sup> Figure supplied by DWR on March 8, 2015

<sup>&</sup>lt;sup>6</sup> Figure supplied by DWR on March 18, 2015.

Table 9. Weekly Catch of Juvenile Winter-run Chinook Salmon at Tisdale and Knights Landing Rotary Screw Traps for WY15 through March 13, 2015

				Tis	sdale							Knight	ts Landing			
		W	ild Juveni	les		Ad (	Ad Clipped			Wild Juveniles				Ad Clipped		
	Fall	Spring	Winter	Late fall	Steelhead	Salmon	Steelhead	Weekly Total	Fall	Spring	Winter	Late fall	Steelhead	Salmon	Steelhead	Weekly Total
10/4/2014 - 10/10/2014	0	0	0	0	0	0	0	0	0	0	1	0	0	0	0	1
10/11/2014 - 10/17/2014	0	0	0	0	0	0	0	0	0	0	0	0	0	0	0	0
10/18/2014 - 10/24/2014	0	0	0	0	0	0	0	0	0	1	0	0	0	0	0	1
10/25/2014 - 10/31/2014	0	2	117	2	0	0	0	121	0	1	95	4	0	0	0	100
11/1/2014 - 11/7/2014	0	1	2	0	0	0	0	3	0	0	2	0	0	0	0	2
11/8/2014 - 11/14/2014	0	0	1	0	0	0	1	2	0	0	2	0	0	0	0	2
11/15/2014 - 11/21/2014	0	0	3	1	0	0	0	4	0	0	3	0	0	0	0	3
11/22/2014 - 11/28/2014	0	0	3	0	0	0	0	3	0	0	2	0	0	0	0	2
11/29/2014 - 12/5/2014	0	0	7	0	0	2	0	9	0	0	2	0	0	0	0	2
12/6/2014 - 12/12/2014	10	14	10	2	0	5	0	41	17	50	32	8	0	24	0	131
12/13/2014 - 12/19/2014	169	9	0	2	0	2	0	182	148	88	5	1	0	4	0	246
12/20/2014 - 12/26/2014	654	35	24	5	1	6	0	725	411	112	14	4	0	8	0	549
12/27/2014 - 1/2/2015	154	22	1	1	0	0	0	178	13	6	0	1	0	0	0	20
1/3/2015 - 1/9/2015	91	61	6	0	2	0	0	160	15	13	0	2	0	2	0	32
1/10/2015 - 1/16/2015	52	16	4	0	0	1	6	79	25	13	0	1	0	0	7	46
1/17/2015 - 1/23/2015	30	7	3	0	0	0	4	44	12	6	0	0	0	0	5	23
1/24/2015 - 1/30/2015	9	0	2	0	0	0	4	15	3	1	0	0	0	1	0	5
1/31/2015 - 2/6/2015	2	1	1	0	0	0	0	4	1	0	0	0	0	0	0	1
2/7/2015 - 2/13/2015	4795	43	3	0	0	193	18	5052	6118	79	22	0	3	332	80	6634
2/14/2015 - 2/20/2015	251	11	4	0	0	40	0	306	674	21	7	0	2	102	25	831
2/21/2015 - 2/27/2015	18	0	1	0	0	5	0	24	7	0	3	0	0	5	0	15
2/28/2015 - 3/6/2015	2	0	3	0	0	4	0	9	0	0	0	0	0	0	0	0
3/7/2015 - 3/13/2015	0	1	1	0	0	0	0	2	2	0	0	0	0	1	0	3
Species Total	6237	223	196	13	3	0 258	33	6963	7446	391	190	21	5	479	117	8649

Table 10. Lower Sacramento River and Delta beach seine and trawling recoveries of salmonids during WY 2015<sup>7</sup>

		7	Vild juveni	iles		Ad	clipped	
Beach Seine Region	Fall	LateFall	Spring	Winter	Steelhead	Chinook	Steelhead	Regional Total
Bay East	0	0	0	0	0	0	0	0
Bay West	0	0	0	0	0	0	0	0
Central Delta	36		10	1	0	0	1	48
Lower Sacramento	745	3	236	45	0	7	1	1037
North Delta	865	3	243	18	0	9	2	1140
Sacramento	216	2	55	8	2	10	0	293
South Delta					0	0	0	0
San Joaquin	2	0	0	0	0	0	0	2
Trawl								
Sacramento	116	5	17	11	0	17	0	166
Chipps				7	0	12	4	23
Jersey Point	371	1	5	2	0	0	4	383
Prisoners Pt	149	1	5	1	0	8	14	178
Species Total	2500	15	571	93	2	63	26	3270

<sup>7</sup> Trawl and beach seine data updated through March 16, 2015. Provided by USFWS Delta Juvenile Fish Monitoring Program.

34

Table 11. Salmonid	presence in beach s	seines through dif	ferent regions of the	Delta during WY 2015

_	Lower		Central			
Week	Sacramento	North Delta	Delta	San Joaquin	Sacramento	<b>Grand Total</b>
10/15/2014 - 10/21/2014	1					1
11/12/2014 - 11/18/2014		2				2
11/19/2014 - 11/25/2014		2				2
11/26/2014 - 12/2/2014	4				1	5
12/3/2014 - 12/9/2014	26	19			11	56
12/10/2014 - 12/16/2014	18	29			5	52
12/17/2014 - 12/23/2014	75	143			30	248
12/24/2014 - 12/30/2014	72	271	1		40	384
12/31/2014 - 1/6/2015	374	12			23	409
1/7/2015 - 1/13/2015	13	39	10		35	97
1/14/2015 - 1/20/2015	40	34	3		8	85
1/21/2015 - 1/27/2015	33	9				42
1/28/2015 - 2/3/2015	12	23			6	41
2/4/2015 - 2/10/2015	42	90	2		13	147
2/11/2015 - 2/17/2015	94	104			11	209
2/18/2015 - 2/24/2015	88	57	1	1	17	164
2/25/2015 - 3/3/2015	33	99	15		56	203
3/4/2015 - 3/10/2015	109	205	15		35	364
3/11/2015 - 3/13/2015	2			1		3
Grand Total	1036	1138	47	2	291	2415

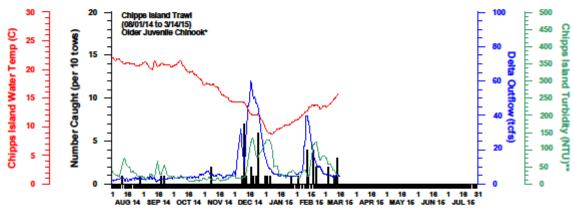


Figure 35. Chipps Island Trawl older juvenile Chinook Salmon catch data and associated environmental data<sup>8</sup>

# **Effects of Project Description on Winter-Run Chinook Salmon**

The predicted distribution of winter-run Chinook Salmon during the Project Description period and a summary of potential effects is presented in Table 12, followed by more details per action type and location.

-

<sup>&</sup>lt;sup>8</sup> Figure supplied by DWR March 17, 2015.

Table 12. Presence of Winter-run Chinook Salmon During the Project Description Period and Exposure to Potential Effects

Winter-run Chinook	<i>Li</i> .p.	osure to I otential Line	South/Central Delta						
Salmon Life Stage	Life Stage Present	Tributary Habitat Effect	Entrainment Effect	Facility Loss Effect					
Egg/Alevin	This life stag	e will be present in the September		May through					
Sacramento R	Yes	Yes <sup>9</sup>	N/A	N/A					
Juvenile		ill be present in the D Sacramento during A	<b>U</b> 1						
Sacramento R	Yes	Reduced Survival	N/A	N/A					
Delta	Yes	N/A	Yes	Uncertain					
Adults	This life stage will be present in the Sacramento River and Delta during April through July								
Sacramento R	Yes	No Change	N/A	N/A					
Delta	Yes	N/A	N/A	N/A					

#### **Sacramento River Actions**

Temperature operations remain under discussion by the Sacramento River Temperature Task Group (SRTTG). The recent 90% temperature forecasts provided to the SRTTG in January and February both suggest that a temperature compliance point of 56°F at the Clear Creek CDEC gaging station cannot be maintained through the winter-run Chinook Salmon egg incubation and fry rearing period. These forecasts suggest temperatures below 56°F would no longer be attainable in mid-August to early September, which would suggest no potential impact on spawning adults. These forecasts suggest similar impacts as described during the late summer of WY 2014 (Figure 36). Impacts to egg and alevin stages are more difficult to predict due to uncertainties with actual spawn timing, redd locations, and observed hydrological and temperature profiles. A temperature management plan for the upper Sacramento River continues to be developed and an appropriate biological review will be provided upon its completion. Forecasted Sacramento River flows during the Project Description do not include large weekly fluctuations, and will incorporate ramping rates, which minimize stranding and isolation of winter-run Chinook Salmon juveniles.

\_

<sup>&</sup>lt;sup>9</sup> Temperature management and effects will be evaluated by the SRTTG.

Attachment 2. Biological Review for Endangered Species Act Compliance with the WY 2015 Drought Contingency Plan April through September Project Description

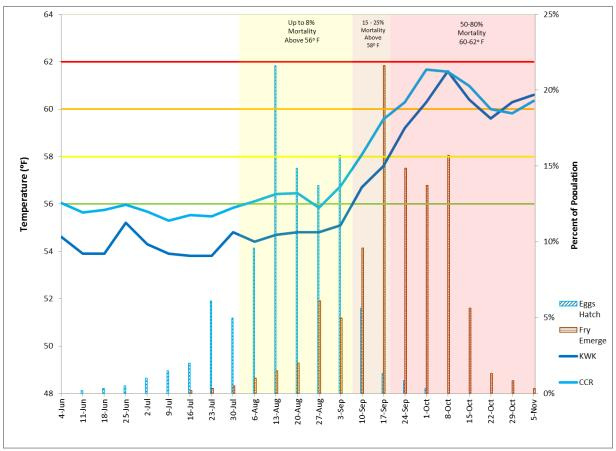


Figure 36. Water Temperatures at Keswick Dam (KWK) and Clear Creek Confluence (CCR, WY14 temperature compliance point) and Winter-run Chinook Salmon Early Life Stages between May 1 and November 6, 2014 10

## **Net Delta Outflow Index and Water Quality Modifications**

The Project Description during the remainder of WY 2015 is intended to preserve storage in Shasta Reservoir and increase the cold water pool available for management of temperatures for winter-run Chinook Salmon as late into the summer as feasible. Under the Project Description, the Net Delta Outflow Index (NDOI) will be modified from a minimum monthly daily average of 7,100 cfs to no less than 4,000 cfs during the months of April through June, and no less than 3,000 cfs during the month of July. This reduction in NDOI will lead to reduced Keswick releases during these months, which may affect out migrating winter-run Chinook Salmon during the remainder of spring 2015. DOSS estimated on March 17, 2015 that <5% of natural winterrun and <15% of hatchery winter-run remain in the riverine habitat affected by these releases upstream of the Delta. Approximately 85% of each of these groups is projected to be within the Delta and subject to effects resulting from any modified operations. These effects have been described previously (NMFS 2014a, USBR 2014a, USBR 2014b), but are reviewed here again since the distribution and proportion of winter-run Chinook Salmon in the Delta and Sacramento River have changed since these prior assessments. The changes in hydrodynamics in the modeled scenarios are representative of a range of conditions possible during April and May, and do not reflect the influence of potential Delta drought barriers that may be installed in the Delta.

-

 $<sup>^{\</sup>rm 10}$  Figure supplied by CDFW on January 20, 2015.

Although the NMFS BiOp (2009) does not contain outflow standards, the BiOp assumed that D-1641 standards would be met, which would afford protection to listed species and their designated critical habitats. The reduction in outflow as part of the Project Description may impact juvenile salmonids migrating through the North Delta between the Sherwood Harbor and the Sutter and Steamboat slough reach, where Sacramento River flows meet the tidally-dominated western Delta. The Project Description's reduction in Delta outflow to as low as 4000 cfs may reduce survival of out migrating winter-run Chinook Salmon, migrating through the North Delta through increased predation mediated by hydrodynamic and habitat mechanisms. Once out migrating fish reach the tidally-dominated western Delta (i.e., Sutter and Steamboat slough area downstream towards Chipps Island) or San Joaquin River under the minimum outflows identified in the Project Description, they are likely to encounter daily proportion of positive velocities and mean velocity that are similar to outflow conditions observed in the Baseline modeling (see, *e.g.*, Figures 10-15). There is a moderate level of uncertainty in these conclusions.

The Project Description's reduced outflow increases tidal excursion upstream (reduced daily proportion of positive velocities) into the waterways in the North Delta region primarily in April. In April, there is a reduction in the proportion of positive daily flows passing Georgiana Slough and/or an open Delta Cross Channel compared to May in both the Baseline and Project Description DSM2 modeling (Tables 6-7). Increased reverse flows and slower mean velocities result in longer travel times for migrating fish, which has been shown to reduce outmigration survival (Singer et al. 2013, Perry 2010, and Romine et al. 2013). Georgiana Slough flows become less positive as tidal excursion causes reversal in this channel when outflow is reduced. Reducing outflow also causes a decrease in the daily proportion of positive velocities through the Sacramento River downstream of Sutter and Steamboat sloughs confluence with the Sacramento River. These increased tidal excursions may increase juvenile entrainment into Georgiana Slough and, if open, the Delta Cross Channel. When the DCC gates are open, the daily mean channel velocity becomes even less positive in these reaches (Tables 6-7, Figures 8-9). When the DCC gates are open, the daily proportion of positive velocities further decreases in the Sacramento River upstream of the DCC gates and more noticeable between the DCC gate and Georgiana Slough. When the DCC is open, there is a reduction in the daily proportion of positive flows through Georgiana Slough. There is a low level of uncertainty in this conclusion.

At low outflow, channel margin habitat becomes exposed above the surface of the water and is unavailable to juvenile salmonids present. This lack of cover may reduce juvenile survival. It is hypothesized that lower outflows may intensify the density of littoral predators into a smaller, shallower area and/or decrease the quantity of cover available to outmigrating salmonids to avoid predators. There is a high level of uncertainty in this conclusion. Decreased daily mean velocities may result in increased residence time of juvenile winter-run Chinook Salmon, which is hypothesized to result in an increased size at ocean entry if they are rearing in areas with suitable environmental metrics and food resources. There is a high level of uncertainty in this conclusion.

#### **Delta Cross Channel Gates**

Under the Project Description, modified Delta Cross Channel Gates operations may occur based on water quality and fish presence. At this time, it is believed that an open DCC Gate has a low potential for entraining a substantial proportion of the juvenile winter-run Chinook Salmon population through this junction and into the Central Delta. This is because a majority of the natural (>95%) and hatchery (>70-85%) juvenile winter-run population is believed to already be in the Delta; many of those may have already passed this location and are currently residing downstream of the DCC gate location or have exited the system altogether and have emigrated to the marine environment. The remaining fraction of the natural and hatchery winter-run juvenile population that may still occur above the DCC location will be vulnerable to entrainment into an open DCC gate configuration as they emigrate downriver past the DCC gate location. Because outmigration of both natural and hatchery winter-run juveniles past Chipps Island is expected to be largely complete by mid-April, the Project Description's Modification of the DCC gate operations will affect winter-run in the North Delta compared to the Baseline scenario, but only for a short time. It is uncertain whether the increase in the likelihood of entrainment into the Central Delta will result in any change to facility loss of winter-run, both because the duration of the effect is expected to be short, and because the limited exports in the Project Description scenarios may not result in greater entrainment into the South Delta and facility loss (see discussion in "Exports" section).

If the DCC gates were open Sacramento River water will flow through the DCC and into the Mokelumne River system. This may result in some level of straying of upstream migrating adult Winter-run Chinook Salmon into the Mokelumne River system. It is expected that this may delay these adults on their upstream spawning migration. Adult winter-run Chinook Salmon which have entered the Mokelumne River system should be able to re-enter the Sacramento mainstem through the open DCC gates and continue their upstream movements. A delay in reaching the spawning grounds and an increase in energy expenditure may result. This could result in lower survival of juveniles produced from straying individuals, if temperatures in the upper river become unsuitable for egg and fry survival.

## **Exports**

The Project Description scenario is expected to result in minimal additional entrainment of juvenile winter-run Chinook. Exports, barring a precipitation event substantial enough to produce natural and abandoned flows resulting in an NDOI greater than 5500cfs and closure of the DCC gates, if open, will be limited to combined 1500 cfs. The PTM for the Baseline and Project Description scenarios with Sherwood Harbor as the injection location (Figure 29) indicates that ~3% more particles are entrained at the export facilities in the modified scenarios (5% for Project Description (DCC Closed), 5.1% for Project Description (DCC open)) compared to the baseline (2%). The exposure to the increased risk of facility loss will occur in early April, after which the majority of juvenile winter-run Chinook are located further west and are exiting the Delta past Chipps Island. Considering that the majority of natural origin and hatchery winter-run are currently still rearing in the Delta and salvage of fish at the CVP/SWP fish collection facilities has occurred this season, concern for the entrainment risk at the projected export ranges would be a moderate risk of entrainment in early April, and low (for Winter-run) from mid-April onward.

## **Summary of Effects on Winter Run Chinook Salmon**

The proposed operational modifications to the D-1641 flow and operational criteria may reduce through-Delta survival of migrating juvenile winter-run Chinook Salmon by the reducing the transit rate for these migrating salmonids, which may increase the predation potential. The timing of Delta exit appears to be fairly consistent over time and while less than 15% have been projected to have migrated out of the Delta, the remaining portion should exit during April and possibly into May (del Rosario 2013). While salvage of listed juvenile Chinook is projected to remain moderate due in part to the migratory behavior being displayed by winter-run Chinook Salmon juvenile and the low levels of exports, if exports increased during the Project Description in April and May, a measure to reduce the risks associated with entrainment loss would occur by shifting exports from the SWP to the CVP.

# **Status of Spring-Run Chinook Salmon**

The 2014 spawning run of spring-run Chinook Salmon returning to the upper Sacramento River Basin was lower in four of seven locations compared to the 2013 escapement, with markedly lower escapement observed in Clear Creek, Butte Creek, and Feather River Hatchery (Table 13).

Table 13. Spring-run Chinook Escapement in 2013 and 2014

14510	Table 13. Spring-run Chinook Escapement in 2013 and 2014										
Tributary	2013	2014	Percent Change	Source							
Battle Creek	608	429	-29	Laurie Earley, USFWS							
Clear Creek	659	95	-86								
Antelope Creek	0	7	-	Matt Johnson, DFW							
Mill Creek	644	679	+5.4								
Deer Creek	708	830	+17								
Butte Creek	16783	4815	-71	Clint Garman, DFW							
Feather River Hatchery	4294	2825	-34	Penny Crenshaw, DWR							

Spawning of spring-run Chinook salmon in the Sacramento River Basin occurs approximately from mid-August through mid-October, peaking in September. In 2014, this peak in spawning activity corresponded with the high Sacramento River temperatures downstream of Keswick Dam resulting in an elevated potential for high egg and alevin mortality. It is believed that spring-run Chinook salmon eggs in the Sacramento River underwent significant, and potentially complete mortality due to high water temperature downstream of Keswick Dam starting in mid-August when water temperatures downstream of Keswick Dam exceeded 56°Fahrenheit (F) (see water temperatures in August through October in Figure 36) in WY 2014. Spring-run Chinook

Salmon eggs spawned in the tributaries to the Sacramento River may also have experienced warmer temperatures in 2014 due to low flows through late October, as well as scouring or sedimentation during rain events from late October through December.

Juvenile spring-run Chinook salmon begin emigration from Clear Creek soon after emergence, with passage near the mouth peaking in November through December and continuing to around May. Recent year passage indices are shown in Table 14. For BY 2014, extremely few juvenile Spring-run Chinook Salmon were observed migrating downstream past RBDD (Figure 37) during high winter flows, when spring-run Chinook Salmon originating from the upper Sacramento River, Clear Creek, and other northern tributaries are typically observed to outmigrate. As of March 11, 2015<sup>11</sup>, only 35,435 BY 2014 spring-run Chinook Salmon were estimated to have passed Red Bluff Diversion Dam, and these low RBDD passage estimates are a concern. A second pulse of juvenile spring-run Chinook Salmon typically migrate past RBDD in the springtime (Poytress et al. 2014). However, this second pulse appears to positively bias estimates of spring-run Chinook passage due to the presence of millions of unmarked fall-run Chinook salmon hatchery fish released from the Coleman National Fish Hatchery on Battle Creek. These hatchery production fish typically overlap with the spring-run Chinook salmon category based on the length-at-date run assignments (Poytress et al. 2014).

Table 14. Passage Indices of Juvenile Spring-run Chinook Salmon with 90% and 95% Confidence Intervals for Brood Years (BY) 2003-2013 Captured by the Upper Rotary Screw Trap at River Mile (RM) 8.4 in Clear Creek, Shasta County, California, by the U.S. Fish and Wildlife Service. The Adjusted Passage Index (Proportionate to Juveniles per Redd) Includes Redds Below the Trap, yet Above the Separation Weir. For BY 2013, Confidence Intervals and Adjusted Index Have Not Been Calculated Yet

			Deen Curet				
Brood year	95% LCI	90% LCI	Passage index	90% UCI	95% UCI	Adjusted index	Juveniles per redd
2003	88,817	90,113	108,338	130,960	137,672	110,422	2,083
2004	87,439	90,417	107,054	131,700	136,701	110,028	2,974
2005	87,516	89,516	104,197	122,580	128,418	106,201	2,004
2006	111,749	113,659	127,197	144,692	148,539	149,318	1,843
2007	92,728	94,472	110,224	130,585	135,069	114,914	2,345
2008	88,834	89,653	96,166	102,920	104,402	121,622	1,414
2009	62,213	63,214	68,296	74,319	75,384	74,084	1,158
2010	15,228	15,618	17,359	19,416	19,910	19,288	1,929
2011	49,247	49,893	53,896	58,238	59,007	57,265	3,369
2012	16,124	16,363	17,891	19,695	20,020	19,447	778
2013			227,912				1,767

\_

 $<sup>^{11}</sup>$  Fish were sampled using rotary-screw traps for the period July 1, 2008 to present. Figure supplied by USFWS on March 11, 2015.

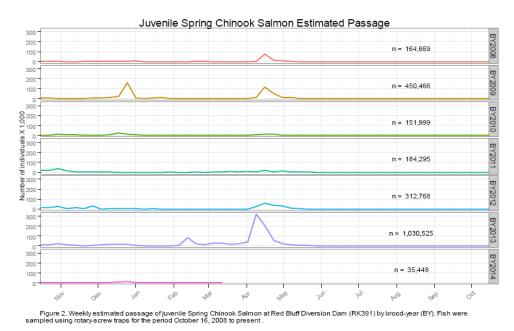


Figure 37. Weekly Estimated Passage of Juvenile Spring Run Chinook Salmon at Red Bluff Diversion Dam (RK 391) by brood year (BY)<sup>12</sup>

In fall 2014, yearling spring-run Chinook Salmon from Mill and Deer creeks experienced flow and temperature conditions typically associated with the outmigration of this life history expression from these tributaries. Although not currently monitored with RSTs, these tributaries have experienced flows (Figures 38-39) exceeding "First Alert" thresholds identified in the NMFS BiOp Action IV.1.2. Recent analyses of multiple years of RST data have determined that 99% of outmigrating yearlings are captured at flows greater than 95 cfs (Kevin Reece, DWR, pers. comm.).

Spring-run young-of-the-year (YOY) sized Chinook Salmon juveniles have been observed at the Tisdale Weir and Knights Landing RSTs since early December 2014 (Table 9). Likewise, juvenile YOY spring-run Chinook have been observed in the catch from multiple Delta beach seine regions, and in the standard trawling and special drought monitoring trawling surveys, including those in the Central Delta (Tables 10-11). Monitoring data suggest that the majority of surviving BY 2014 natural origin YOY juveniles are currently residing in the Delta, downstream of Knights Landing. No yearling spring-run Chinook Salmon have been caught in 2014 Delta monitoring, however, yearling spring-run observations are expected to be rare because of their relatively large size and strong swimming ability (associated with gear avoidance), and relatively low densities relative to YOY. The majority of YOY, yearling, and surrogate (hatchery late fall) spring-run are currently rearing in the Delta. This estimate is based on the best professional judgment of the biologists participating on the DOSS work team. No natural or hatchery origin spring-run Chinook Salmon have been salvaged at the fish collection facilities as of March 15, 2015.

-

<sup>&</sup>lt;sup>12</sup> Fish were sampled using rotary-screw traps for the period July 1, 2008 to present. Figure supplied by USFWS on March 11, 2015.

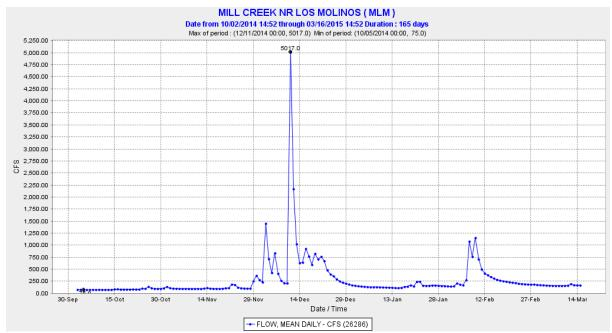


Figure 38. Mill Creek Mean Daily Flow (cubic feet per second) Measured near Los Molinos (MLM)

During WY2015<sup>13</sup>

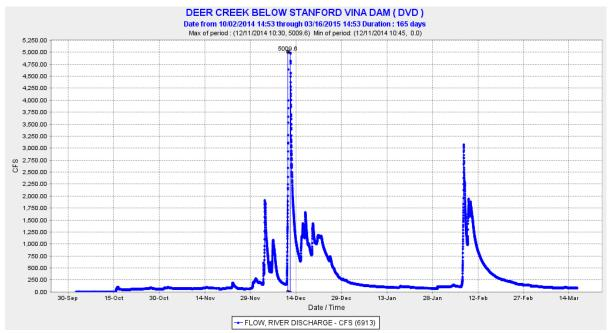


Figure 39. Deer Creek Discharge (cubic feet per second) Measured Downstream of Stanford Vina Dam (DVD) During WY2015<sup>14</sup>

<sup>&</sup>lt;sup>13</sup> Downloaded from CDEC on March 16, 2015.

<sup>&</sup>lt;sup>14</sup> Downloaded from CDEC on March 11, 2015.

Adult spring-run Chinook salmon will be entering the upper Sacramento River and Clear Creek during spring and continue into the summer of 2015, then holding until they start spawning in mid-August, with peak spawning occurring in September and completing by mid-October. Spring-run Chinook salmon spawning in Clear Creek occurs primarily upstream of a barrier weir installed at river mile 7 that separates spring-run and fall-run Chinook salmon spawning based on timing of entry into the tributary and protects spring-run Chinook salmon eggs from super-imposition by fall-run Chinook salmon spawners later in the year. Table 15 shows spring-run Chinook Salmon spawning distribution in Clear Creek. Distribution has shifted upstream somewhat through the years after removal of McCormick-Seltzer diversion dam (approximately RM 6.2) in 2000 and with repeated gravel additions.

Spring-run Chinook Salmon may spawn in the Sacramento River between RBDD and Keswick Dam in very low densities with only a total of 449 redds documented from 2001 to 2014 (average 37/year; range= 0-105; no data available for 2009 or 2011; CDFW unpublished data). Most spring-run Chinook Salmon redds (93 percent) have been documented upstream of Jelly's Ferry Bridge (river mile [RM] 265.9).

Table 15. Distribution of Spring run Chinook Salmon Redds in Clear Creek, 2003–2013. River miles (RM) Begin at the Confluence at RM 0, and End at Whiskeytown Dam at RM 18.3. Both RM 7 (0.6 miles) and RM 18 (0.3 miles) are Incomplete Miles. RM 7 was Not Available for Spring run Spawning in 2003-2005, and 2011 When the Weir Was Located at the Lower Site

Year	RM 7	RM 8	RM 9	RM 10	RM 11	RM 12	RM 13	RM 14	RM 15	RM 16	RM 17	RM 18	Total
2003	NA	4	5	9	2	3	0	15	3	4	5	3	53
2004	NA	9	1	9	2	0	2	4	3	3	4	0	37
2005	NA	4	2	11	4	0	1	4	10	3	11	2	52
2006	4	11	8	12	13	7	0	4	8	10	5	0	82
2007	0	6	1	5	0	2	1	1	7	15	11	0	49
2008	8	18	3	11	4	6	0	11	5	13	6	1	86
2009	3	8	2	15	4	1	4	6	4	4	13	0	64
2010	1	1	0	3	0	0	0	1	1	2	1	0	10
2011	NA	1	0	5	0	2	1	5	0	2	0	0	16
2012	1	2	1	7	2	1	2	5	2	2	0	0	25
2013	5	11	2	30	5	11	6	11	10	25	23	3	142
2014	1	6	3	12	1	6	2	6	4	4	10	0	55

## Effects of Project Description on Spring-run Chinook Salmon

The predicted distribution of spring-run Chinook Salmon during the Project Description period and a summary of potential effects is presented in Table 16, followed by more details per action type and location.

Table 16. Presence of Spring run Chinook Salmon During the Project Description Period and **Exposure to Potential Effects** Tributary Habitat

Spring-run Chinook Salmon Life Stage	Life Stage Present	Tributary Habitat Effect	South/Central Delta Entrainment Effect	Facility Loss Effect
Egg	This life stag	e will be present in the	e Sacramento River	r in September
Sacramento R	Yes	Yes	N/A	N/A
Clear Creek	Yes	Yes	N/A	N/A
Juvenile	This life stage	will be present in the S April and		and Delta during
Sacramento R	Yes	Reduced Survival	N/A	N/A
Clear Creek	Yes	No Modification in Project	N/A	N/A
Delta	Yes	N/A	Increased	Uncertain
Adults	This life stage	will be present in the S April through		and Delta during
Sacramento R	Yes	No Change	N/A	N/A
Delta	Yes	N/A	No Change	No Change

#### **Sacramento River Actions**

Temperature operations as part of the Project Description remain under discussion by the SRTTG. The 90% temperature forecasts provided to the SRTTG in January and February both forecast a temperature compliance point of 56°F at the Clear Creek CDEC gaging station cannot be maintained during September when peak spring-run Chinook salmon spawning and egg incubation occurs. Impacts to egg and alevin stages are more difficult to predict due to uncertainties with actual spawn timing, redd locations, and observed hydrological and temperature profiles. A temperature management plan for the upper Sacramento River, including Clear Creek, continues to be developed and an appropriate biological review will be provided upon its completion. Forecasted Sacramento River flows during the Project Description include

reduced releases from Shasta during September, which may cause some spring-run Chinook redd dewatering. Chinook redd dewatering at multiple locations was documented during Fall 2014 when Keswick flows were reduced below 5,000 cfs.

## **Net Delta Outflow Index and Water Quality Modifications**

Drought operational actions impacting Sacramento River outflow proposed during the remainder of WY2015 are intended to preserve storage in Shasta Reservoir and increase the potential coldwater pool available for management of temperatures for both winter-run and spring-run Chinook Salmon. Similar to winter-run Chinook Salmon, the reduction in Keswick releases to meet modified spring D-1641 NDOI standards may affect outmigrating spring-run Chinook Salmon during the remainder of spring 2015. As of March 17, 2015, DOSS estimates that the majority (80-95%) of natural-origin YOY Spring-run Chinook Salmon are rearing in the Delta, with approximately 5-20% remaining upstream of the Delta and <5% have exited the Delta. In contrast, the entire cohort of yearling spring-run Chinook Salmon are either in, or have existed the Delta (approximately 50% each), with the exception of a few possible stragglers upstream of the Delta.

Effects to individuals remaining upstream would be similar to those described above for Winterrun Chinook Salmon upstream of the Delta. To review, reductions in Delta outflow to as low as 4,000 cfs during April and May may reduce migratory survival of any YOY spring-run Chinook Salmon migrating through the Sacramento River until reaching the tidally dominated North Delta through increased predation mediated by hydrodynamic and habitat mechanisms. Increased tidal excursions are likely to increase entrainment of any downstream migrating YOY into Georgiana Slough and, if open, the Delta Cross Channel. The reduced velocities in the lower Sacramento River due to reduced inflow is evident in the DSM2 modeling and increased tidal excursion occurs in this modeling causing less positive velocities until tides reduce the force of incoming riverine flows and mute any difference observed in the modeling from the Baseline and Project Description scenarios (Figures 2-11). The possible reductions in outflow through multiple distributaries in the North Delta may increase straying and travel time of adult spring-run Chinook Salmon in this region during April and May.

Rearing juvenile spring-run Chinook Salmon within the Delta are not expected to be affected by the Project Description's modifications to NDOI and Delta water quality standard during April and May. Flows are tidally dominated in the North Delta and Central Delta areas where rearing occurs (Figures 4-15). There is low certainty in our understanding of the juvenile salmonid biological processes affected by flow in the Delta. South Delta conditions in the Project Description scenario are similar to the Baseline scenario during April and May (Figures 22 and 23). There is moderate certainty in our understanding of how hydrodynamics and suitable habitats for rearing juvenile salmonids are affected in the Delta by the Project Description .

#### **Clear Creek Actions**

Temperature management on Clear Creek attempts to achieve a temperature compliance schedule to reduce thermal stress to over-summering steelhead and to spring-run Chinook Salmon during their holding, spawning, and incubation periods. Under the 90% Operation Forecast, monthly average flows in August and September are estimated to be 85 cfs and 150 cfs, respectively, and with those lower flows, there is a potential for temperature criteria to be

exceeded during these months. Adult spring-run Chinook Salmon holding when temperatures exceed 60°F may experience higher pre-spawn mortality, and those surviving may have reduced egg viability. If temperatures exceed 56°F after September 15, there will be greater mortality of incubating eggs and pre-emergent fry. There is low uncertainty in this conclusion. The temperature management for Clear Creek will be coordinated through the Sacramento River Temperature Task Group under the SWRCB 90-5 requirements and as outlined in RPA Action I.1.5.

#### **Delta Cross Channel Gates**

Under the Project Description, modified Delta Cross Channel Gates operations may occur based on water quality and fish presence as described in the Project Description. Effects to spring-run Chinook Salmon are generally similar to those discussed above for winter-run Chinook whereby an open DCC Gate has a low potential for entraining juvenile spring-run Chinook Salmon through this junction and into the Central Delta due to most juvenile (about 85-95% YOY and 95% yearling) spring-Run Chinook Salmon having already passed this location earlier this year. There is a low potential for adult straying associated with some Sacramento River water flowing through the DCC and into the Mokelumne. Additionally, there is a low potential for temporary adult migration delays and associated lower egg viability due to physiological stress from increasing energy expenditures or increasing exposure to high water temperatures.

## **Exports**

The Project Description scenario is expected to result in minimal additional entrainment of juvenile spring-run Chinook Salmon. Exports, barring a precipitation event substantial enough to produce natural and abandoned flows resulting in an NDOI greater than 5500cfs, and closure of the DCC gates, if open, will be limited to combined 1500 cfs. These low export levels are not expected to appreciably affect survival of juvenile spring-run Chinook Salmon emigrating through the Delta. The PTM run with Sherwood Harbor as the injection location (Figure 29) indicates that ~3% more particles are entrained at the export facilities in the modified scenarios (5% for Project Description (DCC Closed), 5.1% for Project Description (DCC open)) compared to the baseline (2%). Since export levels are the same between the Project Description and Baseline scenarios, the change in the risk of loss at the export facilities is likely unchanged between scenarios for fish in the interior delta, but, due to the expected increase in entrainment of fish into the central/south Delta, more fish might reach the interior Delta under the actions in the Project Description (even if, though to a lesser extent, if the DCC is closed). Therefore, the cumulative effect of exports due to the Project Description is uncertain, since that effect will depend on distribution of outmigrating spring-run Chinook salmon. The majority of natural origin Spring run Chinook Salmon are currently rearing in the Delta, yet as of March 15, 2015, no Spring run Chinook Salmon juveniles have been salvaged at the pumping plants. This is likely due to the very low juvenile productivity. The entrainment risk at the minimum export levels described in the Project Description is similar to the Baseline scenario, and remains low-tomoderate through April and May based on their current distribution and rarity.

# **Summary of Effects on Spring-run Chinook Salmon**

The extreme drought conditions are causing increased stress to spring-run Chinook Salmon populations, with or without water project operations, in the form of low flows reducing rearing and migratory habitats, higher water temperatures affecting survival, and likely higher than

normal predation rates. Water management over the first portion of WY 2015 has focused on maintaining a level of reservoir storage which is generally higher than what would have been in place at this time without the planning that has gone into attempting to reduce adverse effects on resources. The current drought operations plan strives to continue to save some water resources for the future in the hopes of minimizing long-term adverse effects of the drought.

Cumulatively, the Project Description modification to the D-1641 flow and operational criteria may reduce through-Delta survival of juvenile migrating spring-run Chinook Salmon and may modify their designated critical habitat during April and May. Changes in Sacramento River outflow during April and May can possibly delay adult spring-run Chinook salmon migration. Drought conditions and current reservoir storage levels have forecasted to impact the ability to maintain suitable water temperatures in the Upper Sacramento River and Clear Creek. Temperature effects on Clear Creek and in the Upper Sacramento may lead to possible higher pre-spawn mortality of adult Spring-run Chinook Salmon and reduced egg viability if temperatures exceed 60°F during August and early September, as well as greater mortality of incubating eggs and pre-emergent fry if temperatures exceed 56°F after September 15.

## **Status of Green Sturgeon**

Information on green sturgeon is extremely limited. Adult green sturgeon will migrate into the upper Sacramento River through the Delta in March and April. Last year, a review of telemetric data found 26 tagged green sturgeon entered the San Francisco Bay with only half migrating upstream of RBDD (M. Thomas, UC Davis, pers. comm.). Already in 2015, one acoustically-tagged adult was recorded migrating past Sacramento this winter and based on typical migration rates, has likely reached Red Bluff (M. Thomas, UC Davis, pers. comm.).

Adult green sturgeon have been observed to overwinter in the Sacramento River, and a number of tagged 2014 adults appeared to still be present in the upper Sacramento River as of January, 2015 (R. Chase, Reclamation, pers. comm.), but it is unknown if they remained in this area during the past two months (M. Thomas, UC Davis, pers. comm.). Also, adult green sturgeon exit through the Lower Sacramento River during the summer and fall following their spawning, then return to SF Bay throughout this period also. Green sturgeon exit the San Francisco Bay late in the summer through the winter.

Spawning typically occurs from April through July. Spawning in the upper Sacramento River was documented during 2014 and associated larval green sturgeons were observed at RBDD during the summer of 2014 (n=316). This was greater than the long-term average of 186 fishes, but less than the highest number observed (i.e., >3,500 in 2011; Figure 40). At RBDD, two juvenile green sturgeon were also observed in the fall of 2014, but no additional fish have been recorded as of March 12, 2015 (Bill Poytress, USFWS, pers. comm.). At GCID, ten juvenile green sturgeon (TL=110-285) were observed from September through October 2014 and no additional fish have been recorded as of March 9, 2015. Based on Israel and Klimley (2009), BY 2014 juvenile green sturgeon have likely migrated downstream from their natal spawning areas and are overwintering in the Lower Sacramento River and Delta.

Green sturgeon observations are extremely rare in the Delta, primarily related to the use of monitoring gear types that are not designed to sample the benthic habitats where green sturgeon

are most likely to be found if they are present. Although the lower Sacramento and Delta fish monitoring surveys do not target benthic environments, they have captured juvenile green sturgeon in the past, but none have been observed in these surveys in recent years including during 2011 when high numbers were observed migrating downstream past RBDD. One dead green sturgeon (FL= 670mm) was removed from the SWP Fish Facility on February 9, 2015. In 2011, over a thousand juvenile green sturgeons were enumerated at RBDD and none were observed in Delta or Bay fish monitoring. While this absence in the monitoring may suggest no impact from Delta Cross Channel operations or outflow operations, it may also suggest the recruitment of juveniles may be limited before the species reaches one year old due to habitat, predation, or multiple stressors; which is a phenomenon that has been observed in other North American sturgeon species. More monitoring needs to be conducted in order to reduce this uncertainty.

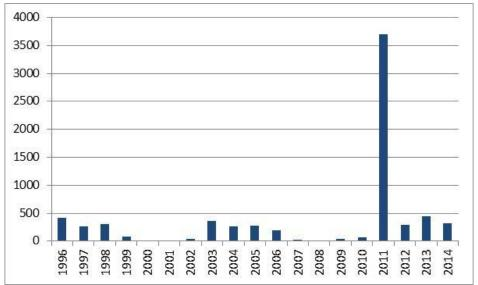


Figure 40. Larval Green sturgeon counted at Red Bluff Diversion Dam rotary screw traps<sup>15</sup>

# **Effects of Project Description on Green sturgeon**

The predicted distribution of Green Sturgeon during the Project Description and a summary of potential effects are presented in Table 17, followed by more details per action type and location.

#### **Sacramento River Outflow**

The Project Description's reduction in upper Sacramento River CVP reservoir releases to meet modified spring and summer NDOI and Wilkin Slough standards may affect spawning green sturgeon. Although little is known about spawning habitat, these habitats do not seem limited. Adult green sturgeon spawn in specific locations presumably based on turbulent velocities, cold water temperatures, coarse substrate, presence of conspecifics, and large riverbank expansion bars likely to provide nursery habitats for larval and juveniles. The Project Description's

<sup>&</sup>lt;sup>15</sup> The annual average catch is 426 fish. In 2011, an egg was observed directly upstream of the rotary traps; thus, the large number of fish in 2011 represents a unique sampling of a spawning event (Josh Gruber, USFWS, pers comm.). If 2011 data is removed, the annual average of juvenile green sturgeon counted is 183 fishes.

reservoir release operation, described in the 90% Forecast, is unlikely to influence habitat characteristics for larval or juvenile green sturgeon. There is low certainty in our understanding of how hydrodynamics is affected in these regions by the Project Description and suitable

Green sturgeon Life Stage	Life Stage Present	Tributary Habitat Effect	South/ Central Delta Entrainment Effect	Facility Loss Effect
Egg	This life stag	e will be presen	t in the Sacrament	o River in April-June.

habitats for rearing and spawning.

Table 17. Presence of Green Sturgeon During the Project Description Period and Exposure to Potential Effects

Sacramento	Yes	No Change	N/A	N/A						
Juvenile	This life stage will be present in the Sacramento River and Delta April-September.									
Sacramento R	Yes	No Change	N/A	N/A						
Delta	Yes	N/A	No Change	No Change						
Subadults	This life stage may be present in the Delta April- September.									
Delta	Limited	N/A	No Change	No Change						
Adults	This life stage will be present in the Sacramento River and Delta April-September.									
River	Yes	No Change	N/A	N/A						
Delta	Yes	N/A	No Change	No Change						

## **Net Delta Outflow Index and Water Quality Modifications**

Juveniles and sub-adult green sturgeon rearing and utilizing the Delta are not expected to be affected by the Project Description's modifications to NDOI and Delta water quality standard from April through September. Over the course of juvenile green sturgeon rearing in the Delta (1 to 3 years), the fish are exposed to a wide variety of flows, depending on where they happen to be at a particular moment. In most of the Delta where green sturgeon are expected to be rearing, flows are tidally dominated. The 90% Operational Forecast characterizes Delta flow conditions in the Central Delta (OMR flows); North Delta (NDOI flows); and South Delta (exports) where tidal conditions occur. There is low certainty in our understanding of the juvenile and sub-adult green sturgeon biological processes affected by flow in the Delta. Delta conditions in the Project Description scenario are similar to the Baseline scenario during April and May, and the 90% without a modeled 90% Forecast of the Baseline summer hydrology, it is difficult to determine the summertime impacts of the actions in the Project Description. The minimal exports during the summertime between June and September may be assumed to be less than any other hydrology, which would cause more negative summertime flows in the South and Central Delta regions due to pumping greater than the minimum health and safety diversion. This suggests the actions in the Project Description would cause a reduced risk to entrainment into these regions and the CVP/SWP fish collection facilities. There is moderate certainty in our understanding of how hydrodynamics is affected in the Delta by the Project Description and suitable habitats for foraging juvenile and sub-adult green sturgeon.

Adult green sturgeon will be potentially present in the Delta throughout the Project Description as they migrate into and out of the Sacramento River and possibly forage in the Delta during the summer. The reductions in outflow through multiple distributaries in the North Delta in the Project Description may increase straying and travel time of green sturgeon in this region during April through September. During these months, a substantial portion of adult green sturgeon will

migrate through the North Delta. Foraging green sturgeon utilize Sacramento and interior migratory routes through the Delta, and also Steamboat slough during the summer. Since these areas are normatively used by green sturgeon, the impact of increased travel time is unlikely to negatively impact adult green sturgeon.

#### **Delta Cross Channel**

The Project Description's Modification of the DCC gate operations will have a similar, but lesser, potential effect on green sturgeon, as it potentially has on salmonids in the North Delta compared to the Baseline scenario. To review, opening the DCC gates provides an alternate outmigration route through the Central Delta for juvenile, subadult, and adult green sturgeon that may pass this location during April through September. The possible effect is less since green sturgeon utilize Sacramento and interior migratory routes through the Delta, and also Sutter and Steamboat sloughs often foraging and spend summer in the Western, Interior and Central Delta regardless of the DCC gates being open. Modeling of the Baseline and Project Description scenarios show South and Central Delta condition in May to be similar with no change in this regions' proportion positive daily flow, but some negative and positive impacts on average daily flows and velocities through these regions. Thus, while the likelihood of entrainment into the Central Delta during April and May may increase, these routes are not clearly less suitable or expose green sturgeon to greater risks at the minimum level of diversions described in the Project Description. The effect of entrainment into the Central Delta is unknown since it is hypothesized that hydrodynamic and habitat characteristics in this region are similar to those in the North Delta under the Project Description's hydrodynamic scenario.

# **Summary of Effects on Green sturgeon**

Cumulatively, the Project Description's modifications in flow and water quality criteria should not reduce riverine or through-Delta survival of juvenile green sturgeon. The Project Description's changes in Sacramento River outflow during April and May can possibly delay juvenile, sub-adult, and adult green sturgeon migration. Modification to D-1641 Municipal and Industrial and Agricultural water quality standards in the Delta from April to September will not likely affect green sturgeon.

# **Status of Central Valley Steelhead**

#### **Sacramento River**

Adult steelhead abundance is not estimated in the mainstem of the Sacramento River or any other waterways of the Central Valley. Much of the spawning is believed to occur in the tributaries of the Central Valley rather than in the mainstem rivers. Observed levels of catches of juvenile outmigrating *O. mykiss* at Red Bluff Diversion Dam have been low in 2014-2015 in comparison with recent past years. Peaks in juvenile downstream passage generally occur in the August/September time period; however, there was no peak emigration observed this past year. Fish emigrating during the peaks are primarily YOY *O. mykiss*. For a representation of smolt production from the upstream river and tributaries, the data need to be segregated by size. Larger fish pass mostly later in the fall and winter after the peaks in passage shown in Figure 41. A slight peak occurred in March of 2014. This peak was not present in the earlier years and may indicate a smolt emigration during one of the few significant rain events in 2014.

For WY2015 (as of March 9, 2015), 10 unmarked (two on 10/15/2014; five from 1/7/2015 and 1/27/2015; and three from 3/3/15-3/5/15) and 1,109 marked steelhead (from 1/7/2015 to 2/21/2015) were captured at the GCID RST. Marked fish likely originated from a Coleman Hatchery release of 688,000 brood year 2014 steelhead (100% marked with adipose clip only) in the Sacramento River at Bend Bridge (fish released in two groups: 144,700 on January 2, 2015, and 543,300 on January 5-9, 2015). For WY2015 (as of 3/8/15), three unmarked (two captured from 1/5/2015 and 1/8/2015, and one on 12/22/2014) and 33 marked steelhead (one on 11/8/14, 32 from 1/12/15-2/13/15) were observed at the Tisdale Weir RST; and five unmarked (2/10/15-2/14/15) and 117 clipped (2/8/15-2/19/15) steelhead were captured at Knights Landing RST. A low to moderate level of salvage of natural- and hatchery-origin, respectively, juvenile steelhead has occurred this winter, with a cumulative loss of 95 natural-origin and 1,754 hatchery-origin juvenile steelhead as of March 15, 2015.

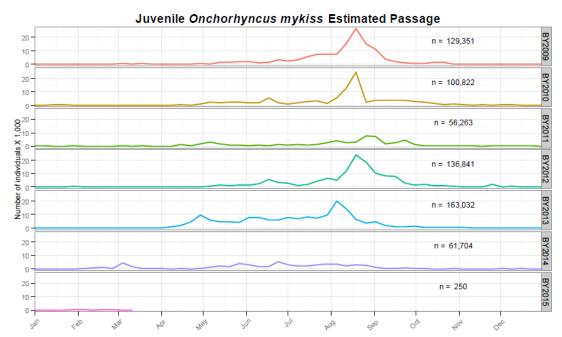


Figure 41. Weekly Estimated Passage of Juvenile Rainbow/steelhead trout at Red Bluff Diversion Dam (RK391) by Brood Year. Fish were Sampled Using Rotary-screw Traps for the Period January 1, 2009 to March 2015

#### **Clear Creek**

As of March 12, 2015, steelhead spawning surveys are underway on Clear Creek. Surveys are carried out from early December through the end of March. The preliminary steelhead redd index count for 2015 is 188 redds. Table 18 shows the redd index results through 2014. The redd index values include some mix of resident and anadromous *O. mykiss*.

The rotary screw traps on Clear Creek capture primarily YOY *O. mykiss* (not displayed here). Steelhead emigrating from Clear Creek are further monitored as they pass Red Bluff Diversion Dam in combination with other upper Sacramento River tributaries.

Table 18. Clear Creek Steelhead Redd Index 2003-2014

Year	Redd index
1 641	muex
2003	78
2004	151
2005	144
2006	43
2007	165
2008	148
2009	409
2010	233
2011	218
2012	178
2013	239 <sup>a</sup>
2014	313ª

<sup>&</sup>lt;sup>a</sup> In survey years 2013 and 2014, an additional survey reach was added at the downstream end of the study area. An additional 40 steelhead redds were counted in 2013, and 93 redds were counted in 2014 in this reach. USFWS is in the process of determining how to include these redds in the annual index for comparison to other years.

#### **American River**

Steelhead spawning in the American River occurs from late December to about late March or early April. Reclamation conducts bi-weekly steelhead spawning surveys throughout the spawning period. The American River in-river steelhead population consists primarily of hatchery-produced fish that spawn in the river, and the steelhead return is dominated by fish that return to the hatchery or are harvested prior to spawning in the river (Figure 42). Seining surveys conducted by CDFW throughout the summer and fall have shown that summer rearing distribution for steelhead essentially mirrors the spawning distribution. Mark and recapture of rearing steelhead has shown strong natal site fidelity. Although few recaptures of marked fish occur, the recaptures that do occur all happen within close proximity to the marking site (i.e., at the same riffle or the next riffle upstream or downstream). No thermal refugia have ever been found in the lower American River. The coolest water is essentially in the faster flowing sections of the river and the steelhead rear and feed primarily in the faster water areas (riffles predominantly) of the river through the summer.

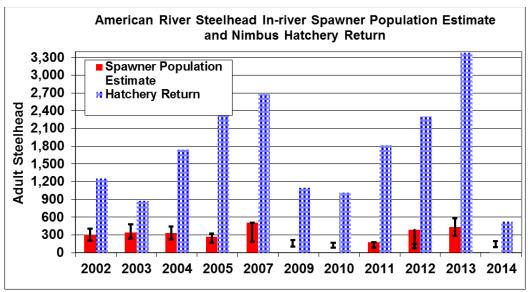


Figure 42. American River Steelhead Spawner Population Estimates Compared to Nimbus Hatchery Steelhead Return (updated from Hannon 2013). The Red Bars are Area Under the Curve Population Estimates (based on observations of adults holding on redds) and the Error Bars are the Redd Count Based Estimates. No 'Area Under the Curve' Based Estimates are Available for 2009, 2010, and 2014

Steelhead spawning surveys have identified few steelhead redds in the American River in 2015 from January through March 6 and hatchery returns have been near the lowest since the 1950s. The hatchery return for 2015 is 146 steelhead as of March 10 and only 46 of those were females. Nimbus flow releases have been 800–900 cfs throughout the spawning period, less than half the median flow of 2,000-3,000 cfs typically released during this time period. The majority of spawning is now complete based on the timing of spawning from past surveys (Hannon 2013). Figure 43 shows a comparison of spawning timing between the years surveys occurred. The 2015 spawning data are still draft but escapement appears to be very low. Coleman National Fish Hatchery steelhead eggs have been transferred to Nimbus Hatchery during January and February 2015 as part of a study evaluating replacing the Nimbus Hatchery steelhead broodstock with a broodstock that would be considered a part of the Central Valley steelhead distinct population segment. The low steelhead return has provided an opportunity to test an aspect of the broodstock replacement with Central Valley steelhead from Battle Creek/Coleman Hatchery. The goal of this egg transfer is to produce 150,000 steelhead smolts and evaluate their performance in the hatchery environment and in the American River following release from the hatchery.

The hatchery-produced steelhead in 2014 were all released into the river in May 2014 as YOY fish because water temperatures that supplied the hatchery raceways were anticipated to become lethal for fish reared in the hatchery over the summer.

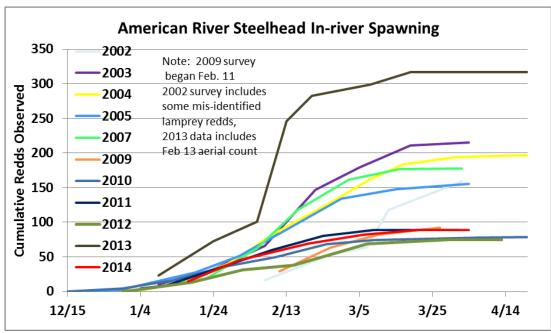


Figure 43. American River Steelhead Redd Observation Timing, 2002 - 2014

#### **Stanislaus River**

A weir on the Stanislaus River near Riverbank identifies *O. mykiss* passage using a VAKI camera. Two *O. mykiss* (> 16") and one *O. mykiss* (<16") were counted at the weir from October 2014 to December 15, 2014. Data after that have been unavailable.

Bergman et al. (2014) estimated a population of *O. mykiss* in an approximately 300 meter reach of the river immediately below Goodwin Dam to be 3,427 (SE =1,522) (95% CI = 1,492-7,873) using mark and recapture of trout identified using spot pattern recognition. This reach probably represents the highest density of trout in the river (based on snorkel survey observations) but indicates a much greater resident than anadromous component to the population. The stable cool water conditions in this tail-water area should allow at least the resident component of the population to persist through most drought conditions.

Steelhead spawn timing in the Stanislaus River is likely similar to other CVP rivers. Formal spawning surveys have not been conducted, but a trial survey was conducted by Reclamation and CDFW in February 2014 between Knights Ferry and Horseshoe Bar and near Goodwin Dam. Ten redds were found in the Knights Ferry reach and two were found in Goodwin Canyon at the cable crossing area. The redds are likely a mixture of resident and potentially anadromous *O. mykiss.* One of the redds was occupied by spawners with estimated lengths of 25 cm (10 inches) and 35 cm (14 inches). The California regulatory cutoff between steelhead and rainbow trout is 40 cm (16 inches) for anglers. The absence of abundant spawning near Goodwin Dam during this survey probably indicates mostly resident (later spawning) fish in that area.

Snorkel surveys conducted in 2003–2005 identified the first steelhead fry observations around mid-March to early April each year. Fry were observed between Goodwin Dam and Orange Blossom Bridge with observations in one year down to Valley Oak near the City of Oakdale.

None were observed below Valley Oak. This indicates that spawning was limited to the area mostly upstream of Orange Blossom Bridge. Higher rearing densities were always found from Goodwin Dam down to the Lover's Leap area. This likely coincides with the area of most spawning for both resident trout and steelhead. A majority of outmigrating steelhead smolts leave the Stanislaus River during the late winter and early spring. Based on recoveries of steelhead in the Caswell and Oakdale rotary screw traps, 50% of steelhead have emigrated by March 4 and 76% smolts have exited the Stanislaus River by the end of March (Figures 44-45).

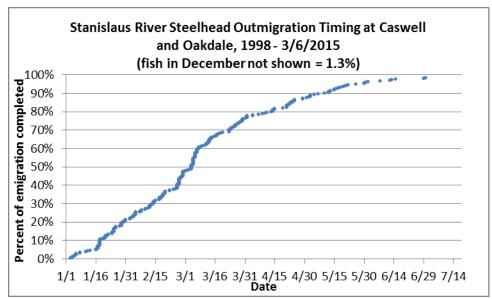


Figure 44. Stanislaus River Steelhead Outmigration Timing from Caswell Park and Oakdale Screw Traps, 1998-3/6/2015 (includes only fish rated as smolt index 5). Fish Leaving in December Constitute 1.3% of Migrants and Are Not Shown

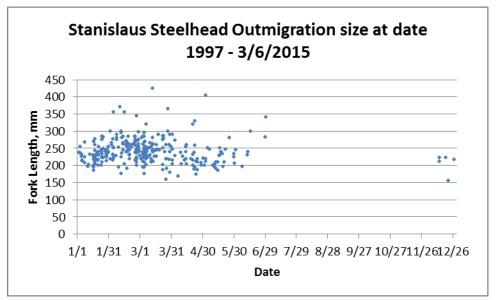


Figure 45. Stanislaus River Steelhead Outmigration Timing and Size from Oakdale and Caswell Rotary Screw Traps

**Delta** 

Information on steelhead in the Delta is extremely limited. Steelhead smolts are seldom recovered in Sacramento River and Delta fish monitoring efforts due to sampling biases related to their large size and swimming ability. False negatives (*i.e.*, zero catches when the target species is present) are more likely with steelhead smolts than smaller older juvenile Chinook Salmon, but historic data can be assessed to consider their typical periodicity in Delta monitoring efforts. From 1998 to 2011, temporal observations of wild steelhead juveniles (n=2,137) collected in Delta monitoring efforts occurred less than 10% of the time in January, >30% of the time during February, and >20% of the time during March.

The temporal occurrence of Central Valley steelhead near and within the Delta is informed by recovery of natural steelhead in various monitoring surveys (Table 19). For WY2015 (as of March 9, 2015), 36 adipose-clipped steelhead and no unmarked steelhead have been recovered in various beach seine and trawling efforts in the Delta and Lower San Joaquin River. Of these, one marked steelhead was observed in the Chipps Island mid-water trawl (228 mm clipped fish on 3/2/15) and three marked steelhead were observed (one each) at Sacramento beach seine monitoring locations: Miller Park (300 mm acoustic tagged fish on 12/8/14); Sherwood Harbor (178 mm clipped fish on 2/17/15); and Verona (203 mm clipped fish on 2/17/15). Additionally, marked steelhead were observed at three Kodiak trawling locations including: Jersey Point (four clipped fish from 2/28/15-2/20/15), Prisoner's Point (fourteen clipped fish from 2/12/15-3/3/15), and Sherwood Harbor (fourteen clipped fish; one on 1/23/15 and thirteen from 2/9/15-2/20/15). No outmigrating steelhead have been observed in the Mossdale trawl yet; however, Figure 46 indicates that most steelhead are recorded at this location during April and May. Adipose clipped steelhead from Coleman National Fish Hatchery and Feather River Hatchery, are considered ESA listed Central Valley steelhead. No steelhead have been released from Nimbus Fish Hatchery to date in 2015. These fish were released in-river in May 2014 and marked with a secondary mark of a clipped pelvic fin. Fish monitoring at Mossdale on the lower San Joaquin River also encounter steelhead entering the Delta, and based on these information it is likely steelhead may still be migrating into the Delta from the San Joaquin in April and early May (Figure 46).

An expanded salvage of 22 natural origin and 450 adipose-clipped steelhead have been estimated at the state and federal fish collection facilities at the South Delta CVP/SWP export pumps. Of these, all 22 natural origin and 382 adipose-clipped fish were salvaged at the SWP and no natural origin and 68 adipose-clipped fish were salvaged at the CVP fish collection facilities. Most steelhead have been salvaged during the past month. The high ratio of clipped to unclipped steelhead (17:1) likely indicates a low abundance of naturally-produced steelhead compared to the number of hatchery steelhead.

Table 19. Percentage of Juvenile Sacramento River Steelhead Entering the Delta, as Recovered at Various Monitoring Locations by Month. Data from the DJFMP and Chipp Island Trawl Data are from the 1976-2011 dataset

Month	DJFMP Beach Seines	Chipps Island
January	25	5
February	20	10
March	30	15
April	5	30
May	10	35
June	0	5
July	>5	0
August	0	0
September	0	0
October	0	0
November	0	0
December	<5	0

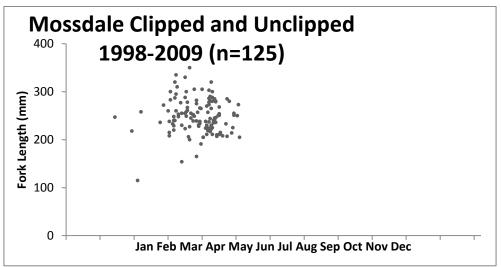


Figure 46. Fork Length by Date of Clipped and Unclipped Juvenile Steelhead Captured in the USFWS and CDFG Mossdale Trawl Fish Monitoring Study, 1998-2009

# **Effects of Project Description on Central Valley Steelhead**

The predicted distribution of steelhead during the Project Description and a summary of potential effects is presented in Table 20, followed by more details per action type and location.

Table 20. Presence of Steelhead During the Project Description Period and Potential Effects South/Central Delta Steelhead Life Life Stage Tributary **Entrainment Facility Loss** Present **Habitat Effect Effect Stage Effect** This life stage will be present in the Sacramento River and tributaries April Egg through May Sacramento R Yes Yes N/A No and tributaries San Joaquin R Yes Yes N/A No and Stanislaus R Juvenile This life stage will be present in the Sacramento River, San Joaquin River and Delta during April through September Sacramento R N/A Yes Potentially N/A and tributaries reduced survival San Joaquin R Yes Potentially N/AN/Aand Stanislaus R reduced survival Uncertain Delta (Sac River Yes N/A Increased side) Yes N/A Delta (SJR side) Increased Increased Adults This life stage will be present in the Sacramento and San Joaquin Rivers and Delta during April-May and August-September Sacramento R Yes No Change No Change No Change and tributaries

#### **Sacramento River Actions**

San Joaquin R and Stanislaus R

Delta

Yes

Yes

Monthly average flows in the Sacramento River are forecast to be at the 3,250 cfs base flow in March and then increase to a high of a monthly average of 9,594 in July and then back down to

No Change

No Change

No Change

No Change

No Change

No Change

5,000 cfs in September. Rearing habitat limitations for steelhead have not been identified at the base flow. Water temperature management for Winter-run Chinook provides suitable conditions for the steelhead lifecycle throughout the year in habitat below Keswick Dam. During these drought conditions, the length of the suitable steelhead rearing habitat will be lower but rearing habitat availability is not expected to appreciably reduce the steelhead population in the mainstem Sacramento River. The end of the juvenile emigration period occurs during March through May. The base flows in the Sacramento River may potentially result in lower emigration survival than what would occur in wetter years. This effect of reduced emigration survival for steelhead originating from the Sacramento River basin is unquantified and is attributed to the persistent drought conditions continuing in WY 2015.

Water temperature conditions in the September time period for upstream migrating adult steelhead will be stressful and could result in delay of upstream migration through the lower Sacramento River until natural cooling with shorter day length occurs.

## **Net Delta Outflow Index and Water Quality Modifications**

Similar to effects in the mainstem Sacramento River, the proposed lower outflow under drought conditions may result in lower survival of steelhead smolts emigrating to the ocean in the March through May period. This effect is unquantified and is attributed to the drought conditions necessitating modification of D-1641 Delta fish and environmental flow conditions. There is a high degree of uncertainty in this conclusion because this effect occurs largely in tidal areas so could be very slight.

#### **Delta Cross Channel Gates**

Under the Project Description, modified Delta Cross Channel Gates operations may occur based on water quality and fish presence. At this time, it is believed that an open DCC Gate has a low potential for entraining a substantial proportion of the juvenile Sacramento River steelhead. The remaining fraction of the natural and hatchery steelhead population that may still occur above the DCC location will be vulnerable to entrainment into an open DCC gate configuration as they emigrate downriver past the DCC gate location. Similar to Spring run Chinook Salmon, the Project Description's modification of the DCC gate operations will affect steelhead in the North Delta compared to the Baseline scenario, but only for a short time. It is uncertain whether the increase in the likelihood of entrainment into the Interior Delta will result in any change to facility loss of steelhead, both because the duration of the effect is expected to be short and because the limited exports in the Project Description scenarios may not result in greater entrainment into the South Delta and facility loss (see discussion in "Exports" section).

If the DCC gates were open Sacramento River water will flow through the DCC and into the Mokelumne River system. This may result in some level of straying of upstream migrating adult Winter-run Chinook Salmon into the Mokelumne River system. It is expected that this may delay these adults on their upstream spawning migration. Adult Winter-run Chinook Salmon which have entered the Mokelumne River system should be able to re-enter the Sacramento mainstem through the open DCC gates and continue their upstream movements. A delay in reaching the spawning grounds and an increase in energy expenditure may result. This could result in lower survival of juveniles produced from straying individuals, if temperatures in the upper river become unsuitable for egg and fry survival.

#### **Clear Creek Actions**

Flows on Clear Creek are forecast to range between 175 cfs and 85 cfs over the summer with the exception of springtime pulse as prescribed in the RPA to attract spring Chinook into the river. Steelhead rearing over the summer occurs in the upper reaches of Clear Creek with the downstream extent of suitable juvenile rearing habitat determined by water temperature. The extreme drought conditions will likely result in below average Trinity River diversions and thus a compressed length of the river suitable for oversummer rearing steelhead. Temperatures in the upper reaches of the stream are estimated to be suitable for rearing for the juvenile steelhead produced by the close to average number of adult spawners. A lower than average number of juvenile emigrants in 2016 per adult spawner could be expected to occur with the below normal habitat availability under the extreme drought conditions.

The temperature management for Clear Creek will be coordinated through the Sacramento River Temperature Task Group under the SWRCB 90-5 requirements and as outlined in RPA Action I.1.5. The temperature criteria are based on the Spring-run Chinook requirements and are expected to be protective of steelhead rearing through the summer. If these criteria are not met, juvenile steelhead habitat will be further restricted, predation by nonnatives may reduce survival, and disease may become more prevalent. The amount of uncertainty regarding Clear Creek effects is moderate.

#### **American River Actions**

Monthly flows in the American River are forecast to be held at 500 cfs through March and April. The lower than normal flows may enable cold water releases from Folsom to be maintained as long as possible through the summer. This will also result in a higher than normal rate of heating as water moves downstream. Flows will increase starting in May up to a peak of 3,035 cfs monthly average flows in July and then drop down to around 700 cfs in September. Reclamation will submit a draft temperature management plan to NMFS by May 1 per RPA Action II.2.

Considering the low steelhead escapement in the American River in 2015 it is hypothesized that water temperatures will be the limiting factor to the survival rate for rearing steelhead in 2015. Density dependence should not be a factor. Physical habitat and food should be less limiting than temperatures at the expected low rearing densities. However, if the Nimbus Hatchery steelhead are released in the spring or summer, as occurred in 2014, then density dependence would come into play under the low flow conditions.

American River at Hazel Avenue water temperatures were used to estimate steelhead emergence timing based on spawning timing (Figure 47). Temperatures after March 18 were estimated based on the near term weather forecast and additional warming expected to occur through April and May. The spawning timing for 2015 based on the bi-weekly spawning surveys is shown in Table 21. The emergence timing estimate used 600 accumulated temperature units to emergence (degrees C). Hazel Avenue temperatures reflect the coolest temperatures in the American River, thus emergence will be slightly earlier further downstream as water temperatures increase downstream up to a limit. The difference will be around a three to four day earlier emergence at Watt Avenue for the later season redds. High mortality is likely at over 59 F. Estimated

emergence of fry from current year spawners should be completed by around May 4 (Table 18). Note that redds were included on March 28 based on timing in past surveys. This March 28 survey has not occurred as of this writing so this is a guess. In addition the redd survey data are still draft and subject to change.

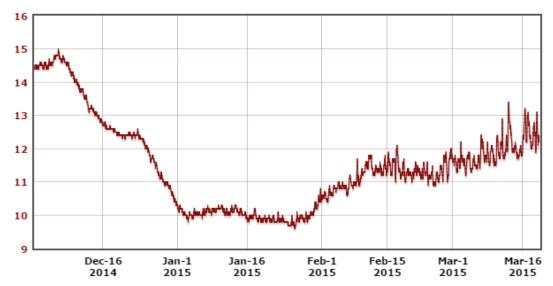


Figure 47. American River at Hazel Avenue water temperature (degrees C), December 2014 – March 19, 2015

Table 21. American River steelhead fry emergence from the gravel timing in 2015

	Redds SH	600 ATU	
Survey	and	emergence	Cumulative
Date	unknown	Date	% emerged
1/9/2015	0	3/5/2015	0%
1/23/2015	35	3/17/2015	43%
2/5/2015	35	3/27/2015	85%
2/20/2015	6	4/7/2015	93%
3/6/2015	4	4/15/2015	98%
3/28/20151	2	5/4/2015	100%

<sup>&</sup>lt;sup>1</sup> The March 28 survey has not occurred so spawning on this date is a guess based on past experience.

Based on the current preliminary spawning survey results at a fecundity of 5,732 eggs/ female (based on recent past hatchery data and size of fish observed on redds in 2015) and 1.5 redds per female about 313,000 eggs would be produced by the observed redds. A 25% egg to fry survival (lower survival than typically assumed due to currently warmer water that will reach levels that will likely reduce egg to fry survival for later spawners this year) would produce about 78,250 emergent fry. Eggs from the later spawning fish may not survive to emergence. CDFW is planning to conduct juvenile steelhead monitoring during the summer. Surveys would be conducted in close proximity to spawning areas and within restoration reaches and would enable an assessment of survival in the expected stressful water temperatures over the summer.

The steelhead smolts leaving the American River in spring of 2015are expected to complete emigration by around the end of April when temperatures under these drought conditions are expected to be affecting survival for fish leaving the river later. These fish are the progeny of steelhead that spawning in 2014 when water temperatures through the summer were stressful for rearing steelhead. These fish may have suffered mortality or left early. Estimates of fry to smolt survival for naturally spawned steelhead have ranged from 4% to 11% for brood years 2002 to 2010 (Table 22). The survival rate is likely to be lower under the drought conditions.

Table 22. Estimates of American River wild smolt production and hatchery smolt survival based on adult hatchery counts, spawner surveys and hatchery yearling releases (updated from Hannon 2013)

				4	<b>=</b> 0.10 <i>)</i>									
Adult Spawning Year	2013	2012	2011	2010	2009	2008	2007	2006	2005	2004	2003	2002	2001	2000
Year smolts released or outmigrated	2011	2010	2009	2008	2007	2006	2005	2004	2003	2002	2001	2000	1999	1998
Hatchery smolts released in Jan/Feb.														
of above year	426,920	439,490	250,440	422,380	394,292	454,570	410,330	455,140	419,160	281,705	467,023	402,300	400,060	385,887
In-river spawning adults	437	389	172	121	155		504		266	330	343	300		
Total Hatchery Produced Adult Return <sup>1</sup>	4,449	3,124	2,318	1,905	1,885	853	3,613	2,660	3,472	2,425	1,386	1,745	3,392	2,057
Unclipped Adults in hatchery	57	41	34	34	58	47	116		118	17	27	69	50	
Percent return of hatchery fish														
(clipped adult return divided by smolts														
released two years prior)	1.04%	0.71%	0.93%	0.45%	0.48%	0.19%	0.88%	0.58%	0.83%	0.86%	0.30%	0.43%	0.85%	0.53%
Wild smolts that outmigrated (two														i
years prior) <sup>2</sup>	9,664	11,241	5,531	10,222	15,374	25,041	18,900		17,457	5,808	20,661	22,827	5,896	
Estimate of fry produced based on														
redd surveys <sup>3</sup>	825,864	182,125	181,323	175,564	246,592		272,340		230,640	402,931	447,057	325,897		
Fry to smolt survival estimated	In 2016	In 2015	In 2014	6%	5%	No Estir	4%	No Estir	11%	5%	No Estir	5%		
assumes 20% recreational harvest based on angler surveys in 1999 and 2001 except 2009 and 2010 use actual creel survey estimates														
assumes same smolt to adult survival of wild smolts as for hatchery released smolts and that 10% of in-river spawners are naturally produced fish														
3 no adjustments made for potential missed redds						_								

Conditions in the American River have met the criteria for a conference year under the flow management standard in compliance with the RPA. Therefore, operations will be adaptively managed in partnership with the fishery agencies and the Water Forum to best meet needs under the extreme drought conditions. There is a moderate level of uncertainty in the conclusions about American River steelhead.

#### **Stanislaus River Actions**

Stanislaus River flows under Appendix 2E of the 2009 BO are being coordinated with the Stanislaus Operations Group to provide the best conditions as feasible under the current drought situation. Mean monthly flows are projected to be around 460 cfs and 380 cfs in April and May respectively and then drop to a baseflow of 150 cfs through September. The Ripon dissolved oxygen standard of 7.0 ppm, described in SWRCB D-1422, is modified in the Project Description by moving the compliance location upstream to Orange Blossom Bridge over the project period. Given the O. mykiss population in the Stanislaus which has been sustained under flows of 150 cfs in past years it is hypothesized that the limiting factor to oversummer survival in 2015 will be water temperatures under the extreme drought conditions affecting conditions in the Stanislaus watershed. Summer operations on the Stanislaus may not be able to meet the temperature compliance schedule described in NMFS RPA Action III.1.2. The RPA will be followed regarding notification and Stanislaus Operations Group (SOG) advice. Under the expected flows and temperatures the oversummer steelhead rearing habitat will confined to the area upstream of Orange Blossom Bridge. The relaxation of the dissolved oxygen standard from Ripon to 7.0 at Orange Blossom Bridge could result in dissolved oxygen levels reaching lethal levels for fish at times in the Ripon area. A DO of 7.0 is considered protective of salmonids.

Steelhead rearing habitat will be reduced due to temperatures and may be marginal at Orange Blossom Bridge. A dissolved oxygen level of 7.0 and greater at Orange Blossom would be protective of steelhead over the summer in the area between Orange Blossom and Goodwin as DO will be higher on average further upstream.

We expect that spawning of steelhead will be complete by the end of March based on observations in other watersheds. At a temperature of 56°F (13.3°C) emergence of steelhead fry should be completed by May 15. If water temperature becomes greater than a mean daily temperature of 56°F in the redd locations, then emergence would be completed sooner, up to a limit. Mean daily water temperatures greater than 59°F (15°C) could result in very low egg to fry survival if they occur during the incubation period. Recent water temperatures near Goodwin Dam are shown in Figure 48. Resident trout often spawn later than steelhead, so it is likely that the fry from resident fish will continue to emerge past the May 15 date. It is hypothesized that some coldwater refugia should be present, particularly in the deep pools at and upstream of Knights Ferry so that *O. mykiss* populations will persist and the resident population will continue to maintain spawner abundance and juvenile productivity of *O. mykiss* on the Stanislaus River.

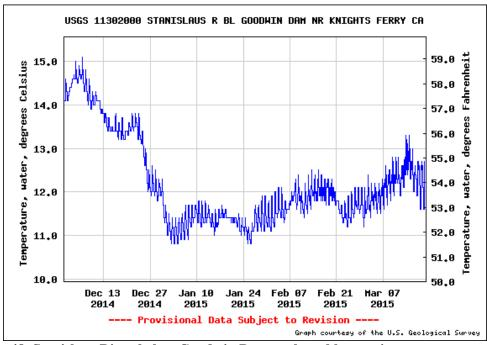


Figure 48. Stanislaus River below Goodwin Dam at the cable crossing water temperature, 12/1/2014 - 3/19/2015

Rotary screw traps in the Stanislaus at Caswell provide information on size and timing of steelhead emigrating from the Stanislaus. During late 2013 through March 6, 2015, no steelhead have been captured at Caswell. Trap calibrations are not conducted for *O.mykiss* but since capture rate is size-dependent for Chinook, larger steelhead are likely much less susceptible to capture than Chinook (Joe Merz, Cramer Fish Science, pers comm). Therefore zero steelhead captured does not represent an absence of emigration from the Stanislaus. The median date of steelhead exit from the Stanislaus based on screw trap data was March 4 for the period from 1997 to 2015.

A pulse flow as specified in the NMFS RPA (2011 amendment), based on SOG advice and NMFS determination, will be scheduled to occur sometime during the late March to April time period to provide migratory cues and flows for the last of the emigrating juvenile steelhead before downstream temperatures become inhospitable. The timing is being coordinated at the SOG. Dissolved oxygen concentration varies with temperature and the warming water temperatures in the spring may also result in stressful DO levels in the lower Stanislaus River in April and May.

The low quality habitat along routes to the ocean likely results in low emigration survival, especially in extreme drought conditions such as this and is likely a large contributor to why the steelhead component of the *O. mykiss* population in the San Joaquin basin is small. It is hypothesized that steelhead escapement in two years will be lower than during previous wetter years due to lower steelhead survival through the lower San Joaquin River between Durham Ferry (near the confluence of the Stanislaus River) and Lathrop than during previous wetter years as well as along the rest of the various routes to the ocean.

Adult steelhead upstream migration generally occurs in October and later in the Stanislaus River. A few may occasionally enter the river in September but this year conditions will likely be unsuitable in the lower San Joaquin and Stanislaus in September (low flows, high temperatures, stressful dissolved oxygen levels) so any steelhead that attempt to migrate early will likely be delayed.

There is a moderate level of uncertainty in conclusions regarding Stanislaus River steelhead.

#### **Delta Exports**

Delta exports are forecast to be at a low level due to the drought conditions. The low export levels are not expected to appreciably affect survival of steelhead emigrating through the delta from the Sacramento River. This emigration should be completed by early May when water temperature is likely to be warm for emigrating steelhead. Steelhead emigrating from the San Joaquin River prior to the HORB being in place are more likely to be salvaged at the CVP facility and be trucked downstream of the Delta. Under these extreme low flow conditions the steelhead that experience this route through the fish salvage facilities are hypothesized to have a better chance of survival to the ocean than those that continue down the mainstem San Joaquin River route. The degree of uncertainty with this conclusion is moderate.

No appreciable effect of the pumping levels on the early part of the adult upstream migration in September is expected to occur.

# San Joaquin River I:E ratio and San Joaquin River downstream of Stanislaus River Confluence

The Project Description flows at Vernalis are hypothesized to result in less suitable conditions for steelhead emigration than would otherwise occur in the Baseline modeling. These conditions reduce survival of outmigrating San Joaquin basin steelhead downstream of the Stanislaus River confluence until tidal conditions dominate the South Delta. San Joaquin River flow limits are being reduced during the Vernalis pulse flow period and then will be no less than 300 cfs after the pulse until the end of May. Summer Vernalis flows would be no less than 200 cfs monthly

average. Water temperatures are likely to be unsuitable for steelhead emigration by early May due to the drought conditions. These conditions in the San Joaquin following the pulse period are expected to be lethal to steelhead so that later emigrants are not likely to survive.

The Vernalis salinity standard is modified in the Project Description. Additional flows from the Stanislaus River and San Joaquin River tributaries would be required to meet the existing standard. The change in salinity in the San Joaquin River would not affect steelhead as they would not be present in the summer. The result of the low flows over the summer in the Stanislaus, which are enabled to occur with the salinity relaxation, are discussed above in the Stanislaus River section.

If there is a precipitation event outside of the pulse period, then the Project Description modifies RPA Action IV.2.1 to allow pumping to capture abandoned or natural flows in the Delta up to the OMR limits. If precipitation occurs then that would be the same period that steelhead would likely to emigrate. Pumping will occur preferentially at the Jones Pumping Plant if condition permit, which should increase salvage rates and reduce loss, due to lower pre-screen mortality at the Tracy Fish Collection Facility. In a future year, Reclamation and DWR would make available an amount of water equal to half the volume of any increased exports realized over the April – May period for the fishery agencies to shape. This could benefit steelhead in future years but would not benefit fish this year. The degree of uncertainty with this conclusion is moderate.

## **Summary of Effects on Steelhead**

The drought conditions are causing increased stress to steelhead populations, with or without water project operations, in the form of low flows reducing rearing and migratory habitats, above normal water temperatures affecting survival, and likely higher than normal predation on juvenile steelhead. The water management over the last year has focused on maintaining a level of reservoir storage which is generally higher than what would be in place at this time without the planning that has gone into attempting to reduce adverse effects on resources. The Project Description strives to balance spring and summer operations between Shasta and Folsom divisions of the CVP to minimize affects across CVP tributaries in WY 2015. Steelhead survival will be low in 2015 in all tributaries and migratory pathways and is likely to result in a smaller returning year class of steelhead from those juvenile steelhead emigrating this year.

Battle Creek/Coleman Hatchery experienced one of the highest adult steelhead returns that has been measured and eggs from some of those fish are being provided to Nimbus Hatchery on the American River where the steelhead currently do not contribute to the Central Valley steelhead DPS. Although an experiment at this point, if these fish are successful in surviving to emigration next spring then they could contribute to increasing the proportion of Central Valley steelhead returning to the American River in the future and improving genetic diversity for Central Valley steelhead.

#### **Status of Delta Smelt**

As California enters a fourth year of drought, abundance of Delta Smelt has continued to decline. The 2014 Fall Midwater Trawl (FMWT) annual index for Delta Smelt was 9, which is the lowest reported fall index since the beginning of this survey in 1967, and approximately one half of the previous lowest index values of 17 (2009) and 18 (2013). These results and a detailed account of the spatial distribution of the adult population based on survey data at that time were described in the Biological Review of the Feb-Mar 2015 TUCP (Reclamation, 2015c). The third Spring Kodiak Trawl (SKT) survey for March 9 – 12, 2015 (Figure 49) yielded six adult Delta Smelt, a record low number for March (Figure 50) and a number that has only occurred over the period of record at this level once before in May surveys, when catches typically tail off because of post-spawn mortality. These winter survey results provide additional evidence that the Delta Smelt population is likely at an all-time low. The recent catch data also indicate most adult Delta Smelt may be in the Sacramento River and outside the influence of the export facilities.

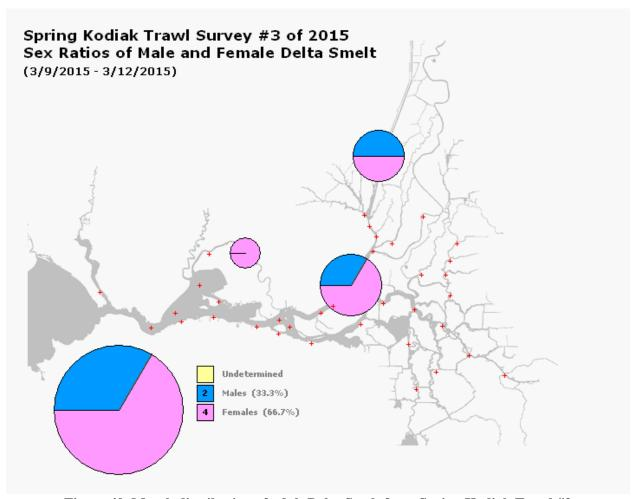


Figure 49. March distribution of adult Delta Smelt from Spring Kodiak Trawl #3

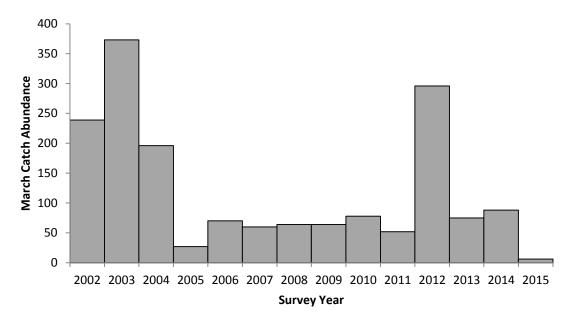


Figure 50. The number of Delta Smelt collected in March for Spring Kodiak Trawl surveys from 2002-2015

#### **Drought Impacts**

Research presented at the Interagency Ecological Program (IEP) workshop (March 18-20, 2015) showed that drought impacts Delta Smelt a number of ways. It can reduce the area of low salinity habitat to which they migrate for spawning and thereby reduce food availability for adults and for juveniles moving there to rear. Drought can indirectly impact reproductive potential by lowering the number of oocytes females produce (Hammack, 2015). This is brought about by a link between low outflow and elevated water temperature. Warming temperature shortens the spawning window, which causes fewer clutches to be produced per female (Jeffries, 2015). Both of these mechanisms combine with low adult abundance to impair population fecundity. Lower outflow also tends to reduce turbidity. Delta Smelt use turbid water to avoid predators and they also use it as foraging habitat (Hasenbein, 2015a). Otolith analysis has revealed that Delta Smelt, since 1999, experienced an 8% decline in growth between dry and wet years and spawning is more successful the north Delta during drought (Hobbs, 2015). The quality of their habitat is further compromised by concentrations of herbicides such as Diuron and Hexazinone, which increase with reduced outflow and have synergistic effects that reduce food availability for juveniles (Hasenbein, 2015b). Furthermore, warm, slow moving water characterized by drought promotes conditions in which parasites like Ich (Ichthyophthirius multifiliis;) and cyanobacteria like Microcystis thrive. Ich causes skin lesions to form on a variety of fish and has an increased prevalence among captive Delta Smelt above 17°C (Frank et al., 2015). Mycrocystis is a toxic hepatotoxin that became established throughout the Delta in 2000 and also thrives in water above 17°C with low turbulence (Lehman, 2015). Because of the extended high water temperatures associated with drought, *Microcystis* blooms extended into December of 2014 (Lehman, 2015). This highly toxic cyanobacteria is known to kill phytoplankton, zooplankton and compromise fish health (Acuña et al., 2012). Finally, the abundance of non-native Delta Smelt predators, such as black bass, increased in the Delta in response to the drought in 2014, mainly because it expanded their preferred habitat (Barnard, 2015). The same pattern was found for non-native

competitors, such as clams like *Corbicula*, which seem to be expanding throughout the Delta despite the drought (Thompson, 2015).

#### Salvage

The estimated cumulative season total for adult Delta Smelt salvage is 68. No salvage has been reported since February 21<sup>st</sup>. The State Water Project (SWP) and Central Valley Project (CVP) initiated larval fish monitoring on March 2<sup>nd</sup> and February 24<sup>th</sup>, respectively. The frequency of larval fish samples at the CVP has been reduced at times due to heavy debris load in the salvage collections. Regardless, no larval Delta Smelt have been reported at either facility to date. However, pre-screen loss of all life stages (e.g., predation) may decouple entrainment at low densities so that fish entrained at low densities are not observed in salvage.

This is further supported by regular presence of adult Delta Smelt at Jersey Point and Prisoners point surveys for most of the winter indicate likely presence of larvae in the central Delta in spring. Daily "early-warning" sampling resumed during the week of February 2<sup>nd</sup> at Jersey and Prisoners Point in anticipation of storm conditions. Weekly sampling resumed the week of March 9<sup>th</sup> and no adult Delta Smelt have been caught at Jersey Point since March 16<sup>th</sup> (when one individual was caught) and no Delta Smelt have been caught at Prisoners Point since February 15<sup>th</sup>.

The 3-station average water temperature threshold of 12°C (Action 3 of the 2008 Biological Opinion (BO)) was first exceeded on February 2<sup>nd</sup> and was reported on March 15<sup>th</sup> to be 17.8°C. This suggests Delta Smelt spawning has occurred early this year. On March 16<sup>th</sup>, the Smelt Working Group (SWG) suggested the most likely reason for steep decline in catch of Delta Smelt in the SKT #3 survey (Figure 2) was fish may not have survived after a first spawn (SWG notes from 3/16/15) or they could have been avoiding the gear (Baxter). This hypothesis is partly supported by poor condition of the few mature fish caught in SKT #3. Hatching will likely continue over the next few weeks, although the peak of the spawning season has likely passed. As water temperatures rise, larvae are beginning to recruit to juvenile size, and a broader distribution in the central Delta may become evident by way of larval field surveys. Intermittent salvage of adult Delta Smelt indicates the likely presence of larvae in the central and southern Delta within the vicinity of the SWP and CVP pumps. Those larval and juvenile Delta Smelt hatching in the central and southern Delta are vulnerable to entrainment; however, exports are currently at minimum levels, resulting in favorable Old and Middle River (OMR) flows (SWGnotes from 3/16/15). A temperature off-ramp occurs when water temperature at Clifton Court Forebay reaches 25°C for three consecutive days (BO). This off-ramp typically occurs in late June or early July, although present unseasonably warm water temperatures may suggest an earlier temperature off-ramp (the calendar-based off-ramp is June 30<sup>th</sup>).

# **Effects of Proposed Action on Delta Smelt**

The following discussion is based on DSM2 particle tracking model (PTM) simulations described earlier. When reviewing this section, it is important to remember that adult Delta Smelt do not behave as neutrally-buoyant particles so a literal translation of results into changes in entrainment or entrainment risk is not advisable. In particular, the model predictions of westward advection are not relevant. It is the changes in central/south Delta hydrodynamics that are of interest because these flow conditions may affect tide-surfing fishes seeking turbid fresh water.

To estimate the effects of the Proposed Action on Delta Smelt, a PTM from April to June was compared to baseline hydrological conditions, assuming an equally distributed population between injection points (Figure 28). Only particles located between Railroad Cut and the pumping facilities experienced flux towards the pumps. Throughout the rest of the Delta, particles either remained in the Delta or eventually moved west regardless of the outflow scenario.

The Baseline scenario represents a constant North Delta Outflow Index (NDOI) of 7100 cfs, while the Project Description scenarios (Hydrology 2 and 2') reduces NDOI to 4000 cfs, and in 2' an open DCC Gates. The Project Description uses the February 90% Operational Forecast for Central Valley hydrologic and operation conditions during the remainder of the Project Description's period. March exceedance forecast is under development and appears to be trending drier than the February 90% exceedance forecast. Reclamation and DWR are petitioning the State Water Board to adopt a Delta outflow standard of a minimum monthly NDOI for April, May and June to be no less than 4000 cfs and for July to be no less than 3000 cfs with a 7 day running average no less than 1000 cfs below the monthly average. Other input values remained constant and reflected the best information available to Department of Water Resources (DWR) modelers when models were run on March 17<sup>th</sup>, but it should be noted that particles were injected on April 1<sup>st</sup> and tracked through May 31<sup>st</sup>. The modeled conditions of the proposed reduction in NDOI resulted in slight overall increase in the final fate of particles at the facilities compared to baseline conditions (Figure 29).

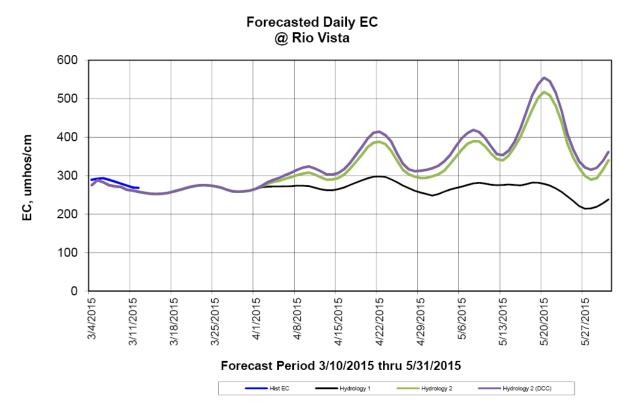


Figure 51. Forecasted electrical conductivity (EC) under different hydrologic scenarios from March
– June. 2015 at Rio Vista

Similar to the effects review from 2014 (Reclamation, 2014), if such changes would remain through the summer, the 2 ppt isohaline (X2) will shift upstream and, given the general decrease in habitat suitability when the low-salinity zone moves upstream of Suisun Bay, is assumed to result in higher predation rates, and greater exposure to contaminant effects, losses in irrigation diversions, water temperatures stress, etc. (Feyrer et al., 2007). Similar to the effects review from 2014 (Reclamation, 2014c), if such changes would remain through the summer, the 2 ppt isohaline (X2) will shift upstream and, given the general decrease in dynamic habitat with movement upstream of the low-salinity zone, would result in reduced spawning and rearing habitat (Feyrer et al., 2007). Further constraints on habitat for juvenile Delta Smelt towards upstream spawning areas in the lower Sacramento/San Joaquin Rivers and the Cache Slough Complex/Sacramento Deep Water Ship Channel will reduce the quantity of available habitat, but will be within the range of salinity generally occupied by Delta Smelt during the summer and fall. As Sommer and Mejia (2013) noted, Delta Smelt are not confined to a narrow salinity range and occur from fresh water to relatively high salinity, even though the center of distribution is consistently associated with X2 (Sommer et al., 2011). However, Nobriga et al. (2008) found the probability of occurrence of Delta Smelt was highest at low EC (1,000-5,000 umhos/cm), and declines at higher EC. EC forecasts for Rio Vista and Emmaton (Figures- 51-52) and locations upstream are within this range during the period modeled. Therefore we conclude that while changes in salinity in the lower Sacramento River are within the physiological tolerances of Delta Smelt, the proposed modifications are expected to shift the Delta Smelt population further upstream. There is a relatively high level of uncertainty in these conclusions when compared to Reclamation (2014c) due to a lack of temporally projected data.

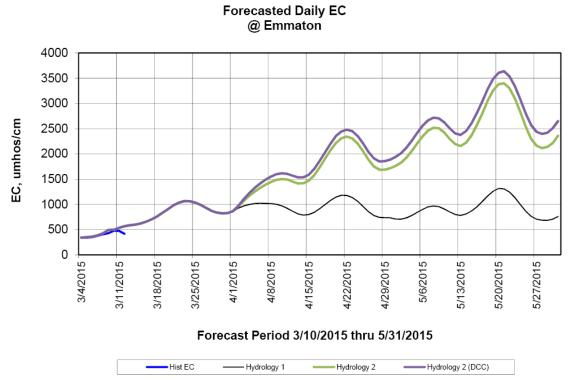


Figure 52. Forecasts of electrical conductivity (EC) under different hydrologic scenarios from March – June, 2015 at Emmaton

The upstream shift of Delta Smelt distribution on the Sacramento River will increase the potential for stochastic events to exacerbate mortality and density-dependent effects on the population (Feyrer *et al.*, 2011). As an example, there may be water temperature increases during prolonged heat waves that would pose risks to Delta Smelt. In general, summer temperatures are higher in landward channels (Wagner, 2012), so reduced inflow is expected to shift the distribution of Delta Smelt into these warmer regions. In addition, with the shifting of X2 above the Sacramento-San Joaquin confluence, salinities may be too high downstream for juvenile Delta Smelt to move substantially seaward, where the maritime influence and larger water bodies maintain cooler water temperatures.

In the San Joaquin River, modeling suggests EC at Jersey Point will increase given the proposed action although it is similar to historical EC values (Figure 53). Regardless, it is inferred there would be little physiological effect on Delta Smelt from changes in salinity in the lower San Joaquin River, as ranges are well within the physiological tolerance level for the species (Nobriga *et al.*, 2008). However, the increase in salinity may alter the distribution of Delta Smelt into less favorable areas within the lower San Joaquin (*e.g.*, Franks Tract).

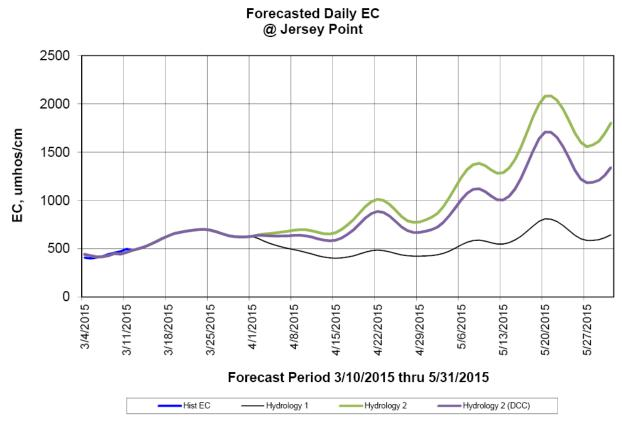


Figure 53. Forecasts of electrical conductivity (EC) under different hydrologic scenarios from March – June, 2015 at Jersey Point

#### **Hydrodynamic Effects on Entrainment**

The proposed modifications will result in lower outflows that may reduce survival of migrating young-of-year Delta smelt that are currently in the Interior Delta. For example, lower flows may expose them to loss at the CVP/SWP export facilities, and increase their travel time and exposure to degraded habitats and predators described above. For Delta Smelt residing in the north Delta, reduced outflow, while limiting available habitat, is not expected to result in additional entrainment. Modeling outputs suggest effects from the actions in the Project Description by reducing outflow are negligible through the end of May (Table 23). There is a low level of uncertainty in this conclusion.

Table 23. Presence of Delta Smelt During the Project Description Period and Potential Effects, based on the most recently available survey data<sup>16</sup>

Delta Smelt	Life stage Affected	Change in Risk of Lowered Recruitment	Change in Risk of Entrainment at Facilities	Certainty
Eggs	Attach	ed to substrate with	very low risk of entra	inment
Larvae	Presence has bee	n established based	on Smelt Larva Surve	ey #5 and 20 m

Larvae	Presence has been established based on Smelt Larva Survey #5 and 20 mm Survey #1. This life stage has not yet recruited to most sampling gear						
Juvenile	Juvenile Delta Smelt (>20mm) have not yet been detected this year						
Adults	Distribution b	based on February 201 salvage at SWP/CV	1 0	awl survey and			
No detections in South Delta	Yes	Not Applicable	Reduced	Moderate			
Present in San Joaquin River	Yes	Not Applicable	Reduced	Moderate			
Present in Sacramento River	No	Not Applicable	Not Affected	Moderate			
Present in Confluence and down	No	Not Applicable	Not Affected	High			

### **Food Availability**

Prey availability is constrained by habitat use, which in turn affects what types of prey are encountered. Larval Delta Smelt are visual feeders. They find and select individual prey organisms and their ability to see prey in the water is enhanced by turbidity (Baskerville-Bridges & Lindberg, 2004). Thus, Delta Smelt diets are largely comprised of small invertebrates (i.e., zooplankton) that inhabit the estuary's turbid, low-salinity, open-water habitats. Larval Delta

<sup>&</sup>lt;sup>16</sup> Distributions are based on monitoring data through March 16.

Smelt have particularly restricted diets (Nobriga, 2002). They do not feed on the full array of zooplankton with which they co-occur; they mainly consume three copepods: *Eurytemora affinis*, *Pseudodiaptomus forbesi*, and freshwater species of the family Cyclopidae. Further, the diets of first-feeding Delta Smelt larvae are largely restricted to the larval stages of these copepods. As Delta Smelt grow larger, mouth gape and swimming ability increase, enabling them to target larger copepods.

In the laboratory, a turbid environment (>25 Nephelometric Turbidity Units (NTU)) was necessary to elicit a first-feeding response (Baskerville-Bridges & Lindberg, 2004). Successful feeding seems to depend on a high density of food organisms and turbidity, and increases with stronger light conditions (Baskerville-Bridges & Lindberg, 2004; Mager *et al.*, 2003). The most common first prey of wild Delta Smelt larvae are larval stages of several copepod species which occur in the North Delta region. The variability of shallow and deep water habitat, and the resuspension of sediment due to wind and tidal action in the North Delta, may buffer effects of the proposed modifications because much, if not most, of the habitat in this region would remain suitable. Expectations for the North Delta contrast with the lower San Joaquin River where the upstream relocation of X2 may result in a greater proportion of the available habitat encompassing areas of high surface aquatic vegetation (SAV) and associated low turbidities. This could lower prey capture efficiency for Delta Smelt and increase predation rate on juveniles. There is moderate level of uncertainty in this conclusion.

In addition to turbidity effects, changes in flow may affect residence time, which in turn may influence planktonic production. Lower flows are expected to increase hydraulic residence times, potentially resulting in improved planktonic production (Lucas *et al.*, 2009). However, the specific effect is difficult to predict because benthic grazing can offset these benefits, hence the response of the food web to the changes in flow is unclear. There is a moderate level of uncertainty about this conclusion.

# **Summary of Effects on Delta Smelt**

#### **Adults**

Small numbers of Delta Smelt adults and larvae observed in 2015 field surveys indicates the WY 2014 drought had a significant impact on the population. Like many other species in the Delta, the Delta Smelt population is showing low recruitment again this year due to effects of continued drought. Model results indicate the Proposed Action may increase entrainment risk for Delta Smelt moving around in the San Joaquin River above baseline conditions. As indicated by forecasted daily EC results, salinity is expected to shift the centroid of the distribution associated with X2 inland. If recent SKT and USFWS Jersey Point survey results reasonably reflect the current distribution of Delta Smelt, there is a diminishing presence of adult Delta Smelt in the vicinity of Jersey Point. Entrainment of these adults is unlikely to be a management issue this year. Published analyses of a 13-year dataset of salvage records at the CVP/SWP fish collection facilities indicate that increased salvage of adult Delta Smelt at the CVP/SWP occurs when turbidities increase in the South Delta and OMR flows are highly negative (Grimaldo *et al.*, 2009). Given the present low turbidity in the South Delta, migration of remaining adults into areas of elevated entrainment risk is not expected. The salvage of adult Delta Smelt typically ends by May (Reclamation 2014c). After the onset of spawning, salvage of adult Delta Smelt

diminishes, with regulatory focus shifting from protection of adults to protection of larvae/juveniles by the end of March (as determined by water temperatures or biological triggers; BO).

#### Larvae and Juveniles

Delta Smelt have a strong positive association with the position of X2, with more downstream positions providing higher quality habitat (Feyrer *et al.*, 2011). Under the proposed action, it is likely summer Delta Smelt distributions will not be in areas optimal for growth and survival (Nobriga *et al.*, 2008). In previous low-flow years, when water quality conditions became less tolerable for Delta Smelt in the Cache Slough Complex, the North Delta population appeared to have the capability to move quickly downstream towards the low salinity zone. It is likely, given the strongly tidal nature of the Cache Slough Complex, Delta Smelt are able to ride these tidal flows to escape unfavorable habitat conditions in the North Delta. Under the current proposal, X2 would move further upstream, reducing the potential for downstream movement beyond the limitations already anticipated from the unmodified severe drought conditions. The proportion of the total population of Delta Smelt in the North Delta in summer appears to be highly variable (Feyrer, 2015), but can be relatively substantial (Sommer & Mejia, 2013). There is a moderate level of uncertainty about the expected effects in the North Delta.

Ongoing IEP monitoring, Early Warning Monitoring, and fish salvage operations, will continue to inform management and advisory groups who will be providing input to Reclamation on a near real-time basis.

# **Status of Longfin Smelt**

In Bay Study trawls conducted during the beginning of February, 2015, the majority of adult Longfin Smelt were detected in Suisun Bay, the Confluence area, and the lower Sacramento River (Figures 54-55; note the different scales between the figures). As of March 16, 2015, no adult or age-1 Longfin Smelt have been detected at either the CVP or SWP fish facilities. Earlier in the season (January), adult Longfin Smelt was detected in the Early Warning sampling in the lower San Joaquin River at Jersey Point, though recent surveys have not detected any in this area. This presence indicates that larval Longfin may be present in the central and south Delta, which is corroborated by the detection of larval Longfin in larval fish sampling at the salvage facilities (see below).

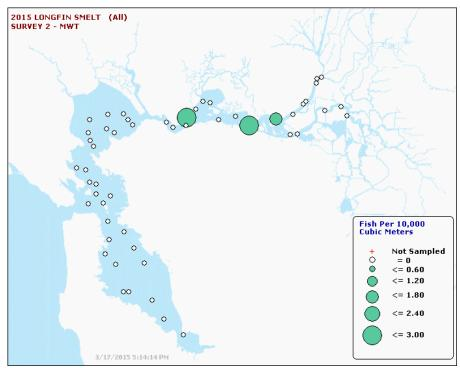


Figure 54. Distribution of adult Longfin Smelt in the Bay Study Midwater Trawl during February 2015

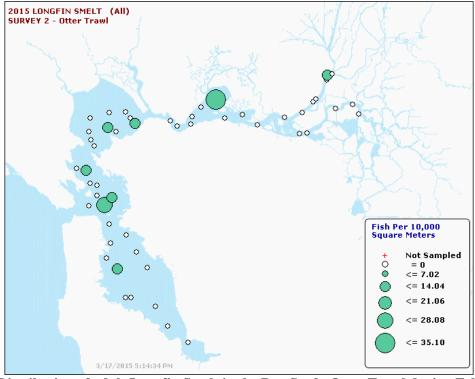


Figure 55. Distribution of adult Longfin Smelt in the Bay Study Otter Trawl during February 2015

The fifth Smelt Larva Survey (SLS), conducted during the week of March 2, 2015, found larval Longfin Smelt larvae were primarily distributed in the lower Sacramento River, at the confluence, and east of the confluence in Suisun Bay (Figure 56). Several larvae were also collected in the lower San Joaquin River at Jersey Point (n=1) and Oulton Point (n=3), and one larvae was collected in the south Delta at station 914 near Mildred Island. While larvae in these southern areas will be at a low to medium risk of entrainment during operations, larvae in the south Delta represent only 1% of the total larval catch in SLS #5 east of Carquinez Straights (n=101). As of March 16, 2015, one larvae each have been collected at the CVP and SWP salvage facilities, (February 27 and March 3, respectively). Compared to previous years, it appears Longfin Smelt spawning in 2015 is substantially reduced and larval abundances are low.

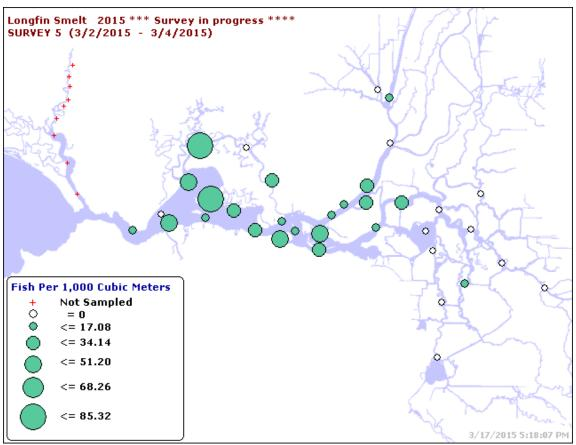


Figure 56. Distribution of larval Longfin Smelt from the Smelt Larva Survey #5 conducted in early March, 2015

It is likely that Longfin Smelt spawning is close to ending. However, the historical presence of recently-hatched larvae in sampling during March and April, indicates that spawning can continue into March (CDFG, 2009). It is possible Longfin Smelt distributed near the confluence may yet make spawning forays into the central and south Delta, which would put them at increased risk of entrainment, although these risks are inherently unquantifiable at this time due to the unprecedented circumstances of continued drought conditions (Table 24).

Life stage

Affected

**Longfin Smelt** 

<5% Sacramento River

SF Bay

95% Confluence, Suisun &

Table 24. Presence of Longfin Smelt During the Project Description Period and Potential Effects, based on the most recently available survey data 17

Change in Risk

of Lowered

Not Affected

Not Affected

Change in Risk

of Entrainment

Not Affected

Not Affected

Certainty

Moderate

High

		Recruitment	at Facilities			
Eggs	Attache	d to substrate with v	very low risk of entra	ninment		
Larvae	Distribution based on Smelt Larva Survey #5					
~1% South Delta	Yes	Increased	Increased	High		
~11% San Joaquin River	Yes	Increased	No Change	Moderate		
~22% Sacramento River	Yes	Increased	No Change	Moderate		
~66% Confluence and Suisun	Yes	Increased	No Change	Moderate		
Juvenile	Juvenile Longfin (>20mm) have not yet been detected this year					
Adults	Distribu	tion based on Febru	ary 2015 Bay Study	survey		
0% South Delta	Not Applicable	Not Applicable	Not Applicable	Moderate		
0% San Joaquin River	Not Applicable	Not Applicable	Not Applicable	Moderate		

# **Effect of Proposed Action on Longfin Smelt**

No

No

To estimate the effect of the proposed decrease in outflow on Longfin Smelt, particle tracking models were run using hydrology from the proposed action and baseline conditions, assuming an equally distributed population between injection points (Figure 29). The modeled conditions of the proposed reduced outflow to 4,000 cfs resulted in small changes in the fate of the majority of particles (at the end of the modeling period) compared to baseline conditions. Under all modeled conditions, particles originating from within the south Delta (injection node Railroad Cut) had the majority of particles arriving at the state and federal pumping facilities by May 31 (Figure 29). Of these particles, 78% were entrained at the pumping facilities as of May 31 under the proposed decrease in flows, compared to 73% under baseline. For particles originating at Prisoner's Point, 11% were entrained at the export facilities versus 5% under baseline conditions. Flux past Chipps for these particles was 17% compared to 40% for baseline conditions. Of the

79

<sup>&</sup>lt;sup>17</sup> Distributions are based on monitoring data through March 16.

particles injected at Jersey Point under the proposed action, the percentage that moved past Chipps Island by May 31 was 40% (vs. 68% for baseline conditions) and entrainment at the facilities was 2% (vs. 0% for baseline conditions). For particles seeded in the Sacramento River (station 707) at Three-mile Slough above Decker Island, only 1% were entrained to the export facilities versus 0% under baseline conditions. Flux past Chipps Island for these particles was 45% versus 66% under baseline conditions. As larval Longfin Smelt are distributed in the lower San Joaquin and Sacramento Rivers, the general reduction in flux past Chipps Island negatively affect downstream larval transport. However, the majority of larval Longfin detected in SLS #5 were downstream of Chipps Island, so the population level impacts of this reduced flux may not be substantial. However, it is impossible to quantify whether the differences between baseline conditions and the proposed action are truly biologically significant to the Longfin Smelt populations without knowledge of the size of the population and more detailed knowledge of their distribution. However, a qualitative prediction is possible based on the PTM results and a historical relationship between outflow and Longfin Smelt recruitment.

The proposed action will reduce outflow, and increased outflow is one of the best predictors of Longfin Smelt year class strength (CDFG 2009). Therefore, it is likely the proposed action will exacerbate poor Longfin Smelt recruitment and survival already expected in 2015 due to the severity of the drought. Given the results of the PTM model, it is likely that Longfin Smelt larvae in the San Joaquin River (Prisoner's Point and upstream) and in the south Delta will have a somewhat increased risk of entrainment into the south Delta as part of the Proposed Action, where they are not expected to survive warming water temperatures (Table 24). Longfin Smelt already located in the south Delta, near Frank's Tract and within Old and Middle Rivers will be at high risk of entrainment at the export facilities under both baseline conditions and the proposed action. Larvae in other parts of the San Joaquin River and elsewhere in the Delta will also see an increase, though slight, in export entrainment risk.

# **Summary of Effects on Longfin Smelt**

Like other species, Longfin Smelt are likely to experience poor recruitment this year due to effects of the continuing drought. Low spawning and larval detection rates this year seem to verify these low survival rates. The reduction in outflow due to the proposed action will likely have some negative impact on Longfin spawning and recruitment, though this effect is hard to quantify given the already poor environmental conditions due to the drought. The Proposed Action is unlikely to increase entrainment of Longfin Smelt to the export facilities in any substantive manner, as recent surveys indicate that the majorities of both adult and larval Longfin Smelt are distributed outside the zone of influence of the pumps. However, larval Longfin Smelt that are in the San Joaquin River (near Prisoner's Point), and especially those in the south Delta, will be at elevated risk of entrainment into the facilities.

# References

- Acuña, S., D.F. Deng, P. Lehman, and S. Teh. 2012. Sublethal dietary effects of *Microcystis* on Sacramento Splittail, *Pogonichthys macrolepidotus*. Aquatic Toxicology 110-111: 1-8.
- Barnard, D. 2015. Resident fish revisited: Black bass drought response. Presented at the Interagency Ecological Program 2015 Workshop, March 18-20, 2015, Folsom, CA.
- Baskerville-Bridges, B. and C. Lindberg. 2004. The effect of light intensity, alga concentration, and prey density on the feeding behavior of Delta Smelt larvae. Pages 219-228 in F. Feyrer, L.R. Brown, R.L. Brown and J.J. Orsi (eds.), Early Life History of Fishes in the San Francisco Estuary and Watershed. Am. Fish. Soc. Symp. 39, Bethesda, MD, USA.
- Baxter, R. Insights into Delta Smelt habitat provided by gear selectivity studies. Presented at the Interagency Ecological Program 2015 Workshop, March 18-20, 2015, Folsom, CA.
- Bergman, P., D. Delaney, J. Merz, and C. Watry. 2014. Memo: A pilot mark-recapture study using spot patterns of *Oncorhynchus mykiss* in the Stanislaus River, California. Prepared by Cramer Fish Sciences. Submitted to Erwin Van Nieuwenhuyse, U.S. Bureau of Reclamation, March 10, 2014.
- CDFG [California Department of Fish and Game]. 2009. Report to the Fish and Game Commission: A status review of the Longfin Smelt (*Spirinchus thaleichthys*) in California.
- del Rosario, R.B, Y.J. Redler, K. Newman, P.L. Brandes, T. Sommer, K. Reece, and R. Vincik. 2013. Migration patterns of juvenile winter-run-sized Chinook Salmon (*Oncorhynchus tshawytscha*) through the Sacramento-San Joaquin Delta. San Francisco Estuary and Watershed Science 11(1): 24p. Available at < https://escholarship.org/uc/item/36d88128>
- Feyrer, F. 2015. Drivers of pelagic fish distribution in the North Delta. Presented at the Interagency Ecological Program 2015 Workshop, March 18-20, 2015. Folsom, CA.
- Feyrer, F., K. Newman, M. Nobriga, and T. Sommer. 2011. Modeling the effects of future outflow on the abiotic habitat of an imperiled estuarine fish. Estuaries and Coasts 34:120-128.
- Feyrer, F., M.L. Nobriga, and T.R. Sommer. 2007. Multidecadal trends for three declining fish species: Habitat patterns and mechanisms in the San Francisco Estuary, California, USA. Canadian Journal of Fisheries and Aquatic Sciences 64:723-734.
- Frank, D., M. Hasenbein, K. Eder, J. Geist, N.A. Fangue, and R.E. Connon. 2015. Diagnosing disease state in *Hypomesus transpacificus* following infection by *Ichthyophthirius*

- Attachment 2. Biological Review for Endangered Species Act Compliance with the WY 2015 Drought Contingency Plan April through September Project Description
  - *multifiliis*. Presented at the Interagency Ecological Program 2015 Workshop, March 18-20, 2015, Folsom, CA.
- Grimaldo, L.F., T. Sommer, N. Van Ark, G. Jones, E. Holland, P.B. Moyle, B. Herbold, and P. Smith. 2009. Factors affecting fish entrainment into massive water diversions in a tidal freshwater estuary: Can fish losses be managed? North American Journal of Fisheries Management 29:1253-1270.
- Hammack, B. 2015. Nutritional status and fecundity of Delta Smelt in the San Francisco Estuary. Presented at the Interagency Ecological Program 2015 Workshop, March 18-20, 2015, Folsom, CA.
- Hannon, J. 2013. American River steelhead (*Oncorhynchus mykiss*) spawning 2013 with comparisons to prior years. U.S. Bureau of Reclamation. Sacramento, CA. 32 p.
- Hasenbein, M. 2015a. Physiological stress responses to turbidity in larval Delta Smelt. Presented at the Interagency Ecological Program 2015 Workshop, March 18-20, 2015, Folsom, CA.
- Hasenbein, S. 2015b. Direct and indirect effects of herbicide mixtures on primary and secondary productivity. Presented at the Interagency Ecological Program 2015 Workshop, March 18-20, 2015. Folsom, CA.
- Hobbs, J. 2015. Delta smelt in drought: Growth and life history. Presented at the Interagency Ecological Program 2015 Workshop, March 18-20, 2015, Folsom, CA.
- Israel, J.A. and A.P. Klimley, 2009. Life history conceptual model North American Green Sturgeon (*Acipenser medirostris*). Sacramento-San Joaquin Delta Regional Ecosystem Restoration Implementation Plan. 49 p.
- Jeffries, K. 2015. The effects of water temperature on Longfin Smelt and Delta Smelt. Presented at the Interagency Ecological Program 2015 Workshop, March 18-20, 2015, Folsom, CA.
- Kimmerer, W.J. 2008. Losses of Sacramento River Chinook Salmon and Delta Smelt to entrainment in water diversions in the Sacramento-San Joaquin Delta. San Francisco Estuary and Watershed Science 6(2). Available at <a href="https://escholarship.org/uc/item/7v92h6fs">https://escholarship.org/uc/item/7v92h6fs</a>>
- Lehman, P. 2015. Response of *Microcystis* to Drought. Presented at the Interagency Ecological Program 2015 Workshop, March 18-20, 2015. Folsom, CA.
- Lucas, L.V., J.K. Thompson, and L.R. Brown. 2009. Why are diverse relationships observed between phytoplankton biomass and transport time? Limnology and Oceanography 54: 381-390.
- Mager, R., S. Doroshov, J. Van Eenennaam, and R. Brown. 2003. Early life stages of Delta Smelt. American Fisheries Society Symposium 39:169-180.

- NMFS [National Marine Fisheries Service]. 2009. Biological and Conference Opinion on the Long-Term Operations of the Central Valley Project and State Water Project. Southwest Region, Long Beach, CA. June 4.
- NMFS. 2011. Amended Biological and Conference Opinion on the Long-Term Operations of the Central Valley Project and State Water Project. Central Valley Office, Sacramento, CA.
- NMFS. 2014. Letter from Mr. William Stelle to Mr. David Murillo. Interim Contingency Plan for March pursuant to Reasonable and Prudent Alternative Action I.2.3.C of the Biological and Conference Opinion on the Coordinated Long-term Operation of the Central Valley Project and State Water Project CA.
- Nobriga, M.L. 2002. Larval Delta smelt diet composition and feeding incidence: Environmental and ontogenetic influences. California Fish and Game 88:149-164.
- Nobriga, M.L.,T.R. Sommer, F. Feyrer, and K. Fleming. 2008. Long-term trends in summertime habitat suitability for Delta smelt. San Francisco Estuary and Watershed Science 6(1). Available at <a href="https://escholarship.org/uc/item/5xd3q8tx">https://escholarship.org/uc/item/5xd3q8tx</a>
- Perry, R.W. 2010. Survival and migration dynamics of juvenile Chinook Salmon (*Oncorhynchus tshawytscha*) in the Sacramento-San Joaquin River Delta. Dissertation. School of Aquatic and Fisheries Science, University of Washington, Seattle, WA. 237p.
- Poytress, W.R, J.J. Gruber, F.D. Carillo, and S.D. Voss. 2014. Compendium report of Red Bluff Diversion Dam rotary trap anadromous fish production indices for Years 2002-2012. Report of the U.S. Fish and Wildlife Service to California Department of Fish and Wildlife and U.S. Bureau of Reclamation. Red Bluff, CA. 138 p.
- Romine, J.G., R.W. Perry, S.J. Brewer, N.S. Adams, T.L. Liedtke, A.R. Blake, and J.R. Burau. 2013. The Regional Salmon Outmigration Study: Survival and migration routing of juvenile Chinook Salmon in the Sacramento-San Joaquin River Delta during the winter of 2008-2009. U.S. Geological Survey, Open File Report 2013-1142. 36 p.
- Reclamation. 2014a. Letter from Mr. Paul Fujitani to Mrs. Maria Rea. Re: Contingency Plan for February pursuant to Reasonable and Prudent Alternative (RPA) Action I.2.3.C of the 2009 Coordinated Long-term Operation of the Central Valley Project (CVP) and State Water Project (SWP) Biological Opinion (2009 BiOp). Mid-Pacific Region, Sacramento CA.
- Reclamation. 2014b. Attachment G- Revised DCC Gate Triggers Matrix in Central Valley Project and State Water Project Drought Operations Plan and Operational Forecast April 1, 2014 through November 15, 2014. Submitted to the State Water Resources Control Board on April 18, 2014.

- Attachment 2. Biological Review for Endangered Species Act Compliance with the WY 2015 Drought Contingency Plan April through September Project Description
- Reclamation. 2014c. Update to the Delta and Longfin Smelt supporting information for Endangered Species Act compliance regarding Delta water quality. April 25, 2014. Mid-Pacific Region, Sacramento CA.
- Reclamation. 2015a. Brood Year 2013 winter-run Chinook Salmon drought operation and monitoring assessment. Report. Mid-Pacific Region, Sacramento CA. March 2015.
- Reclamation. 2015b. Letter from Mr. Ron Milligan to Mrs. Maria Rea. Re: Interim Contingency Plan for February and March pursuant to Reasonable and Prudent Alternative (RPA) Action 1.2.3.C of the 2009 Coordinated Long-term Operation of the Central Valley Project (CVP) and State Water Project (SWP) Biological Opinion. (2009 BiOp). Mid-Pacific Region, Sacramento CA. January 27.
- Reclamation. 2015c. Supporting information for Endangered Species Act compliance for Old and Middle River flow management consultation framework. Mid-Pacific Region, Sacramento CA. February 2015.
- Singer, G.P, A.R Hearn, E.D Chapman, M.L. Peterson, P.E. LaCivita, W.N. Brostoff, A. Bremmer, and A.P. Klimley. 2013. Interannual variation of reach specific migratory success for Sacramento River Hatchery yearling late fall-run Chinook Salmon (*Oncorhynchus tshawytscha*) and Steelhead Trout (*Oncorhynchus mykiss*). Environmental Biology of Fishes 96:363-379.
- USFWS [U.S. Fish and Wildlife Service]. 2008. Formal Endangered Species Act Consultation on the Proposed Coordinated Operations of the Central Valley Project (CVP) and State Water Project (SWP), Service File No. 81420-2008-F-1481-5. Available at <a href="http://www.fWs.gov/sfbaydelta/ocap/">http://www.fWs.gov/sfbaydelta/ocap/</a>.
- Sommer, T. and F. Mejia. 2013. A place to call home: A synthesis of Delta Smelt habitat in the upper San Francisco Estuary. San Francisco Estuary and Watershed Science 11(2). Available at <a href="https://escholarship.org/uc/item/32c8t244">https://escholarship.org/uc/item/32c8t244</a>.
- Sommer, T., F.H. Mejia, M.L. Nobriga, F. Feyrer, and L. Grimaldo. 2011. The spawning migration of Delta Smelt in the upper San Francisco Estuary. San Francisco Estuary and Watershed Science 9(2). Available at <a href="https://escholarship.org/uc/item/86m0g5sz">https://escholarship.org/uc/item/86m0g5sz</a>.
- Thompson, J. 2015. Corbicula may be 'lying in wait'; can we restore habitat around them? Presented at the Interagency Ecological Program 2015 Workshop, March 18-20, 2015, Folsom, CA.
- Wagner, R.W. 2012. Temperature and tidal dynamics in a branching estuarine system. Dissertation. University of California, Berkeley. Available at <a href="http://gradworks.umi.com/35/55/3555978.html">http://gradworks.umi.com/35/55/3555978.html</a>.

# Attachment B

**DWR and Reclamation Request for Modifications of Revised Order** that Approved a Temporary Urgency Change in License and Permit Terms and Conditions Requiring Compliance with Delta Water Quality Objectives in Response to Drought Conditions (dated March 5, 2015)

**DWR and Reclamation Request for Modifications of Revised Order** that Approved a Temporary Urgency Change in License and Permit Terms and Conditions Requiring Compliance with Delta Water Quality Objectives in Response to Drought Conditions (dated March 5, 2015)

# Compliance with D-1641 Salinity Standards at Emmaton compared to Threemile Slough

The proposed change of the salinity compliance location from Emmaton to Threemile Slough would have very similar effects in 2015 as compared to 2014. This is because the DSM2 modeling that occurred in 2014 used the same Net Delta Outflow Index (NDOI) assumptions through the compliance season as Reclamation and DWR are requesting this year. Therefore, conclusions drawn from the 2014 request can be applied to 2015 and projected water quality results and flows will be very similar to the 2014 projections. Page 31 of the April 29, 2014 TUCP request describes the modeling assumptions used in the Delta modeling forecasts. In the DSM2 modeling simulations, a dry (90%) forecasted hydrology is used as the starting point for determining the necessary NDOI that will result in compliance with the following D-1641 water quality objectives:

- Emmaton 2.78 mmhos/cm Or Three Mile
- San Joaquin at Jersey Point 2.20 mmhos/cm\
- South Fork at Terminous 0.54 mmhos/cm
- San Joaquin at San Andreas Landing 0.87 mmhos/cm
- West Canal at Mouth of CCFB 1.0 mmhos/cm
- DMC at Tracy Pumping Plant 1.0 mmhos/cm
- Rock Slough 1.0 mmhos/cm

The forecasted hydrology is modified by adjusting the Sacramento inflow into the model. Using the minimum cost compliance tool, DSM2 is run, varying Sacramento inflow, until it just meets the salinity objectives while keeping the other inflows, exports, diversions, consumptive use and cross channel operations the same. Once the needed Sacramento flow to achieve the water quality objectives is determined, the NDOI is calculated.

Projected salinity and flow impacts for 2015 will be very similar to the 2014 impacts. The needed Net Delta Outflow for current objectives and for a movement of the Emmaton objective to Three Mile Slough will be the similar given the modeling assumptions for both forecasts. However, the needed 2015 Sacramento flow to meet the Emmaton and Three Mile objectives will be less due to lower projected exports in the summer months. A conservative comparison of salinity at Emmaton and Rio Vista is contained the 2015 Biological Review on pages 71-73, figure 51 and 52.

There may be some minor differences in salinity closer to the exports as there is not as much of a movement of Sacramento River flow upstream into Old and Middle River due to projected lower exports in 2015 (see table below). The upstream flow into Old and Middle Rivers for both 2014 and 2015 forecast will be impacted more by consumptive use in the central and south Delta.

The table below shows differences between 2014 and 2015 forecasted flows.

	2014 Forecast	2015 Forecast
Sacramento	Adjusted to meet D-1641 Water Quality	Adjusted to meet D-1641
River	Objectives	Water Quality Objectives
San Joaquin River	The 2014 forecast shows a flow of approximately 2000 cfs in April between 500 to 1000 cfs during the summer (p.49 of April 2014 petition)	A 2015 February forecast indicates that San Joaquin forecasted flows are approximately 1000 cfs in April falling to between 500 and 1000 cfs during the summer.
Exports (CVP and SWP)	Exports in the 2014 forecast were forecasted to be around 4000 in April falling to approximately 1500 in the summer months	Exports in the 2015 February forecast are estimated to be closer to 1000 cfs in the summer months.
Delta Cross Channel	D-1641 operation	D-1641operation
Consumptive Use	Delta Coordinated Operations Model	Delta Coordinated Operations Model