From: Mizell, James@DWR
Sent: Tuesday, June 30, 2015 9:54 PM
To: Cowin, Mark@DWR; Marcus, Felicia@Waterboards; Howard, Tom; Nemeth, Karla@CNRA; Murillo, D@USBR; Ren\_Lohoefener@fws.gov; Bonham, Chuck@Wildlife
Cc: Wilcox, Carl@Wildlife; Gibson, Thomas@CNRA; Crothers, Cathy@DWR; Dibble, Chad@Wildlife; Chorneau, Charlotte@DWR; Vogel, Nancy@CNRA; Rea, Maria@NOAA; Castleberry, Dan@fws; Stein, Russell@DWR; Moon, Laura
K.@DWR; Fry, Susan@USBR; Croyle, William@DWR; Hinojosa, Tracy@DWR; Kenner, Spencer@DWR; Morrow, Michelle@DWR; Reece, Kevin@DWR; Garwin.Yip@noaa.gov; Little, Shannon@Wildlife; parroyave@usbr.gov; Torgersen, Carl@DWR; Spanglet, Harry@DWR; Lauffer, Michael@Waterboards; Kim\_S\_Turner@fws.gov; Marshall, Paul@DWR; Allen, Kaylee; Mizell, James@DWR; Grober, Les@Waterboards; RMILLIGAN@usbr.gov; Idlof, Patti@usbr.gov; curtis\_mccasland@fws.gov; Leahigh, John@DWR; amy.aufdemberge@sol.doi.gov; Bogdan, Wendy@Wildlife; Rabin, Larry@fws.gov; Kundargi, Kenneth@Wildlife

Subject: Confirmation of Continued Coverage under CESA for July 1 TUC Operations

Dear Executive Director Howard,

Please find attached confirmation of continued coverage under the California Endangered Species Act by the Department of Fish and Wildlife (1) for species covered by the USFWS BiOp; (2) on an interim basis for species covered by the NMFS BiOp; and, (3) the Longfin smelt ITP based upon the petitioned changes submitted by the Department of Water Resources and U.S. Bureau of Reclamation on May 21, 2015.

Additional correspondence will follow with regard to NMFS BiOp coverage for the full term of the May 21 petition.

Best regards,

Tripp Mizell

Sr. Attorney, Office of the Chief Counsel California Department of Water Resources Office 1118-B 1416 Ninth Street Sacramento, California 95814 o: (916) 653-7533 c: (949) 395-4444 James.Mizell@water.ca.gov

This email is confidential and may be subject to confidentiality rules under the attorney work product or attorney client communication privileges. If you have received this email in error, please inform the sender and delete it.

#### From: Bonham, Chuck@Wildlife Chuck.Bonham@wildlife.ca.gov

#### Subject: Re: Request for Confirmation of Continued CESA Coverage for Drought Actions

- Date: June 30, 2015 at 9:30 PM
  - To: Mizell, James@DWR James.Mizell@water.ca.gov

Cc: Bogdan, Wendy@Wildlife Wendy.Bogdan@wildlife.ca.gov, Kundargi, Kenneth@Wildlife Kenneth.Kundargi@wildlife.ca.gov, Little, Shannon@Wildlife Shannon.Little@wildlife.ca.gov, Cowin, Mark@DWR Mark.Cowin@water.ca.gov, Chorneau, Charlotte@DWR Charlotte.Chorneau@water.ca.gov, Crothers, Cathy@DWR Cathy.Crothers@water.ca.gov, Croyle, William@DWR William.Croyle@water.ca.gov, Dibble, Chad@Wildlife Chad.Dibble@wildlife.ca.gov, Hinojosa, Tracy@DWR Tracy.Hinojosa@water.ca.gov, Kenner, Spencer@DWR Spencer.Kenner@water.ca.gov, Leahigh, John@DWR John.Leahigh@water.ca.gov, Marshall, Paul@DWR Paul.Marshall@water.ca.gov, Moon, Laura K.@DWR Laura.K.Moon@water.ca.gov, Morrow, Michelle@DWR Michelle.Morrow@water.ca.gov, Reece, Kevin@DWR Kevin.Reece@water.ca.gov, Spanglet, Harry@DWR Harry.Spanglet@water.ca.gov, Stein, Russell@DWR Russell.Stein@water.ca.gov, Torgersen, Carl@DWR Carl.Torgersen@water.ca.gov, Wilcox, Carl@Wildlife Carl.Wilcox@wildlife.ca.gov

#### Tripp and Mark:

Thank you for forwarding the correspondence related to DWR and Reclamation's pending request before the SWRCB for a modification and renewal of its April 6, 2015 temporary urgency change petition order, and for your request regarding ongoing California Endangered Species Act coverage for the operation of the State Water Project under the current consistency determinations and Longfin Smelt Incidental Take Permit. CDFW has also had the opportunity to review the currently proposed Project Description, Biological Review, and updated biological information related to the Sacramento River Temperature Management Plan.

The USFWS confirmed in a memo to Reclamation on June 26, 2015 that it accepts Reclamation's determination that the effects of operations described in the proposed Project Description are consistent with the effects previously analyzed in the USFWS 2008 Biological Opinion (BiOp) for Delta smelt. NMFS, in turn, stated today in an email from Assistant Regional Administrator Maria Rea, to the Real Time Drought Management Team, that it was providing interim concurrence for operations to commence tomorrow, <u>July 1</u>, and intends to take final action on the package within the next day or two. When NMFS takes final action related to operations for <u>July 1 through November 30, 2015</u>, we anticipate further correspondence related to CESA with you.

In their correspondence with Reclamation, FWS, and NMFS on an interim basis, have concurred that the proposed operations may continue under the operative BiOps and their Reasonable and Prudent Alternatives. Given that conclusion, you may continue to rely on the existing consistency determinations for the interim period identified by NMFS. The Longfin ITP also remains in effect.

We appreciate the close coordination of our departments under these extreme drought circumstances.

Chuck

On Jun 30, 2015, at 7:41 PM, "Mizell, James@DWR" < James.Mizell@water.ca.gov > wrote:

#### Dear Wendy, Shannon and Kenneth,

Please find attached a request from Department of Water Resources Director Cowin for a confirmation of continued California Endangered Species Act coverage for actions necessary under the drought emergency.

All the best,

Tripp Mizell

Sr. Attorney, Office of the Chief Counsel California Department of Water Resources Office 1118-B 1416 Ninth Street Sacramento, California 95814 o: (916) 653-7533 c: (949) 395-4444 James.Mizell@water.ca.gov<mailto:James.Mizell@water.ca.gov> This email is confidential and may be subject to confidentiality rules under the attorney work product or attorney client communication privileges. If you have received this email in error, please inform the sender and delete it.

<DWR Request to DFW June TUCP Coverage Confirmation Complete.pdf>

В

### Memorandum

Date:

- To: Charlton H. Bonham, Director California Department of Fish & Wildlife 1416 Ninth Street, 12<sup>th</sup> Floor Sacramento, California 94236-0001
- From: Department of Water Resources

#### Subject: Confirmation of Continued Permit Coverage

The California Department of Water Resources (DWR) requests that the California Department of Fish and Wildlife (CDFW) review the enclosed correspondence between the U.S. Department of Interior, Bureau of Reclamation (Reclamation), U.S. Fish and Wildlife Service (USFWS), and National Marine Fisheries Service (NMFS) to determine if in light of the additional requested changes to Water Rights Decision 1641 (D-1641) as last modified on April 6, 2015, submitted to the State Water Resources Control Board (State Water Board) on May 22, 2015, if DWR may continue to rely upon the existing Determinations for Delta Smelt and Salmon (CDs), and Incidental Take Permit for Longfin Smelt (Longfin ITP).

In order to adequately manage hydrologic conditions in the Sacramento-San Joaquin Delta/San Francisco Bay watershed during this critical fourth year of drought in a manner consistent with the Drought Emergency Proclamations by the Governor on January 17 and April 25, 2014, and a series of subsequent orders recognizing the continuing nature of the drought, DWR and Reclamation requested modifications to D-1641 in order to conserve water in storage upstream of the Delta in order to protect fish and wildlife, Delta water quality, and critical water supplies.

The proposed changes described in the May 22, 2015 Temporary Urgency Change Petition amendment request, if approved, would modify D-1641 requirements for July through the remainder of the water year. The request seeks 1) a minimum monthly Net Delta Outflow Index no less than 3,000 cubic feet per second (cfs) for the month of July. The 7-day running average shall not be less than 1,000 cfs below the specified monthly average, 2) the Sacramento River at Rio Vista flow requirement for the months of September, October, and November no less than 2,500 cfs. The 7-day running average shall not be less than 2,000 cfs, and 3) the Sacramento River agricultural salinity standard at Emmaton to be moved upstream to Three Mile Slough until August 15.

To confirm that operations permitted under this amendment request are consistent with the federal Endangered Species Act (ESA), Reclamation coordinated with USFWS and NMFS to confirm consistency of these actions with the 2008 Coordinated Long Term Operation of the CVP and SWP Biological Opinion (2008 Smelt BiOp) and the 2009 NMFS Coordinated Long Term Operations of the CVP and SWP Biological Opinion (2009 Salmon BiOp) (collectively BiOps). Through this letter, DWR is Charlton H. Bonham, Director

Page 2

coordinating with CDFW to confirm continued coverage under the California Endangered Species Act (CESA).

In response to Reclamation submitting NMFS and USFWS memorandum outlining the proposed modifications to D-1641, and for the purposes of the 2008 Smelt BiOp to reinitiate consultation consistent with the Reinitiation Statement for consecutive dry or critically dry years, NMFS and USFWS issued letters confirming that the changes requested in the Temporary Urgency Change Petition are within the analysis of the BiOps. These letters and associated attachments are included for your reference.

Based upon the attached correspondence and determinations, DWR requests confirmation that, for the purposes of complying with California ESA, it may continue to rely upon the existing coverage under the CDs issued by CDFW on October 14, 2011 and April 26, 2012, and Longfin ITP issued on February 23, 2009.

Malle

Mark W. Cowin Director (916) 653-7007



## United States Department of the Interior

FISH AND WILDLIFE SERVICE San Francisco Bay-Delta Fish and Wildlife Office 650 Capitol Mall, Suite 8-300 Sacramento, California 95814



JUN 26 2015

In reply refer to: 81420-2008-F-1481-15

#### **MEMORANDUM**

To:

Central Valley Office Operations Manager, Bureau of Reclamation Mid-Pacific Region, Central Valley Office

From: Acting Field Supervisor, U.S. Fish and Wildlife Service, Bay Delta Fish and Wildlife Office, Sacramento, California

Subject: Reinitiation of Endangered Species Act Consultation on the Coordinated Operations of the Central Valley Project and the State Water Project

This memorandum is in response to your May 22, 2015 memorandum, and your June 25, 2015 supplement, which continues the January 9, 2015, reinitiation of the December 15, 2008 Biological Opinion (2008 BiOp) on the Coordinated Operation of the Central Valley Project (CVP) and State Water Project (SWP) (Projects). The 2008 BiOp included a provision for the Bureau of Reclamation (Reclamation) to reinitiate consultation if the water year is classified as dry or critically dry for a second consecutive (or more) year(s). As such, Reclamation is seeking concurrence from the U.S. Fish and Wildlife Service (Service) that the drought response modifications proposed by Reclamation and the California Department of Water Resources (DWR) through the months of July to November 2015, and as described below, will result in effects that are consistent with the range of effects analyzed for Delta Smelt and its critical habitat in the 2008 BiOp and Reasonable and Prudent Alternative. This response is in accordance with section 7 of the Endangered Species Act of 1973, as amended (16 U.S.C. 1531 *et seq.*) (Act).

The following sources of information were used to develop this response: (1) your June 25, 2015 memorandum to the Service with the attached *June 90 Percent Forecast*; (2) your May 22, 2015 memorandum to the Service with the attached *Updated Project Description for July-November 2015 Drought Response Actions to Support Endangered Species Act Consultations* (Project Description) and the *Biological Review for Endangered Species Act Compliance with the WY 2015 Drought Contingency Plan July through November 15 Project Description* (Biological Review); (3) your previous January 9, 2015, reinitation request and subsequent supplemental requests dated January 27, 2015, February 9, 2015, and March 24, 2015, and respective supporting biological information; and (4) other information.

As described in the Project Description, Reclamation and DWR are specifically requesting that the State Water Resources Control Board temporarily modify D-1641 Delta outflow

#### Mr. Ron Milligan

requirements, Rio Vista flow requirements, and Western Delta salinity compliance point requirements in association with a Temporary Urgency Change Petition that we received from Reclamation and DWR on May 22, 2015. These changes would reduce reservoir releases from those otherwise required to meet D-1641 from July through November in order to conserve storage for fishery protection, future minimum human health and safety needs, and if necessary, salinity control. Reclamation is also requesting changes to the Ripon dissolved oxygen compliance point requirement contained in the State Water Board D-1422, and extension of the July through September water transfer window through November 15, 2015, to allow for the incremental conveyance of transfer water proposed to be retained in Shasta and Folsom reservoirs for diversion from the south Delta at the Jones Pumping Plant or Banks Pumping Plant. The incremental release of transfer water in the fall will both help improve in-stream fishery conditions and increase critical drought supplies south of the Delta. The incremental increase in pumping associated with the transfers will be above the reduced base Project operation limited by drought conditions, and is currently estimated to be above the rate needed to support minimum human health and safety. Reclamation is not requesting any modification to the Reasonable and Prudent Alternative (RPA) in the 2008 BiOp, such that if a Service determination is made regarding Old and Middle River flows based on Delta Smelt entrainment risk, that determination would control. The Project Description also includes possible future modifications that may be proposed in 2015 to address the ongoing drought, including: (1) San Joaquin River at Vernalis flow requirements; (2) San Joaquin River salinity requirements; and (3) New Melones October pulse flow requirements. However, Reclamation's current request and the attached Biological Review do not cover those potential future requests. Consequently, the Service will not address them in this memorandum. If it is found that any of the three potential modifications mentioned above are necessary, Reclamation will consult with the Service on the associated effects to Delta Smelt and other listed species, as appropriate.

As indicated in the Biological Review, the ongoing drought continues to affect Delta Smelt. The trend in Delta Smelt abundance has continued to decline with the 2014 Fall Midwater Trawl Delta Smelt index at 9, its lowest on record, and half of the 2013 survey index value. Spring Kodiak Trawl total catch for the five surveys conducted this year was 102 fish, just 38% of the previous low total catch in 2008. This continues to give us reason to be concerned about the impacts of drought-related stressors on the population.

Although the biological review identifies potential effects on Delta Smelt, it also acknowledges uncertainties in its conclusions. Although the proposed modifications to D-1641, changes to the Ripon dissolved oxygen compliance point, and extension of the water transfer window were not anticipated in the project description for the 2008 BiOp, the Service accepts Reclamation's determinations, in both your May 22 and June 25 memoranda, that the proposed drought response modifications for July through November 2015 are consistent with the range of effects previously analyzed in the 2008 BiOp.

Similar to the February 2015 and March 2015 reinitiation, Delta Smelt entrainment risk will be subject to reevaluation and adjustment to changing conditions, and will be based on a review of

#### Mr. Ron Milligan

Delta Smelt distribution and catch data, ongoing Interagency Ecological Program monitoring, and fish salvage operations, as well as gauge data. These data will be used to inform the Real-Time Drought Operations Management Team, Water Operations Management Team, Smelt Working Group, Delta Conditions Team and other groups who will be providing input on a near real-time basis.

We remain committed to continued close coordination with you and your staff throughout this extremely challenging water year. Please address any questions or concerns regarding this response to me or Kim S. Turner, Assistant Field Supervisor at (916) 930-5603. Please refer to Service file number 81420-2008-F-1481-15 in any future correspondence regarding this project.

#### Mizell, James@DWR

From:	Maria Rea - NOAA Federal <maria.rea@noaa.gov></maria.rea@noaa.gov>
Sent:	Tuesday, June 30, 2015 6:03 PM
То:	Hunnicutt, Maggie@DWR; Stein, Russell@DWR; Grober, Les@Waterboards; Mizell,
	James@DWR; Little, Shannon@Wildlife; Riddle, Diane@Waterboards;
	RMILLIGAN@usbr.gov; Reece, Kevin@DWR; pfujitani@usbr.gov; Murillo, D@USBR;
	Pablo R Arroyave; Cowin, Mark@DWR; Moon, Laura K.@DWR; Leahigh, John@DWR;
	Crothers, Cathy@DWR; Castleberry, Dan@fws; Kaylee Allen; Rabin, Larry@fws.gov;
	Bonham, Chuck@Wildlife; Wilcox, Carl@Wildlife; Dibble, Chad@Wildlife; William Stelle;
	Fry, Susan@USBR; Garwin.Yip@noaa.gov; Howard, Tom; Howard, Tom; Pettit,
	Tracy@DWR
Subject:	Message to RTDOT re: NMFS interim concurrence on TUCP

#### **RTDOT** members:

As discussed on RTDOT phone calls this week, the email provides interim concurrence for operations to commence tomorrow, July 1st, as described in the TUCP, and accompanying request for concurrence under the federal ESA. We are still reviewing the submittal (TUCP and Revised Shasta Temperature Plan) we received on Friday from Reclamation, and intend to take final action on the package within the next day or two. In the interim, we have worked closely on the package and have all the information to conclude at this time that interim operations according to the TUCP, specifically the modified outflow standards, are not likely to jeopardize the species that we are responsible nor adversely modify their critical habitat.

We look forward to continued work with all agencies in this very challenging drought year. - Maria Rea



BUREAU OF RECLAMATION 2800 Cottage Way, E-1604 Sacramento, California 95825



DEPARTMENT OF WATER RESOURCES 1416 Ninth Street, Room 1115-1 Sacramento, California 95814

May 21, 2015

Mr. Thomas Howard Executive Director State Water Resources Control Board 1001 I Street Sacramento, California 95814

Dear Mr. Howard:

The Department of Water Resources (DWR) and the U.S. Bureau of Reclamation (Reclamation) request a modification and renewal of the April 6, 2015 Order Modifying an Order that Approved in part and Denied in part a Petition for Temporary Urgency Changes to License and Permit Terms and Conditions Requiring Compliance with Delta Water Quality Objectives in Response to Drought Conditions (April 2015 Order). Through continued coordination between state and federal agencies, this request will help achieve the goals of the planning documents previously submitted to the State Water Board amid grave hydrologic conditions.

The existing April 2015 Order remains effective through June 30, 2015, or until amended, renewed or rescinded. The proposed changes described in the enclosed Temporary Urgency Change Petition (TUCP), if approved, would modify D-1641 requirements for July through November. The specific request seeks 1) a change in the minimum Net Delta Outflow Index (NDOI) specified in D-1641 Table 3 to reflect a monthly average 3,000 cubic-feet per second (cfs) for July. The 7-day running average shall not be less than 1,000 cfs below the specified monthly average; 2) a change in the Sacramento River Flow requirements at Rio Vista specified in Table 3 for the months of September, October and November. For these months flow shall be no less than a monthly average of 2,500 cfs. The 7-day running average shall not be less than 2,000 cfs; and, 3) extension through August 15 of the change to D-1641 Table 2 Western Delta Sacramento River salinity standards at Emmaton to a compliance location at Threemile Slough on the Sacramento River. These changes would allow management of reservoir releases on a pattern that conserves upstream storage for fish and wildlife protection and Delta salinity control while providing critical water supply needs.





This request has been considered and is supported by the RTDOT, which was established to recommend additional changes to D-1641 and temporary urgency change orders necessary to address risks presented by the ongoing and severe drought. The attached petition indicates that legal users of water will not be injured by the requested changes. Also, the requested changes should not have an unreasonable impact to fish and wildlife. Reclamation and DWR have prepared a Biological Review of these proposed changes for Endangered Species Act (ESA) consultation purposes with the National Marine Fisheries Service and U.S. Fish and Wildlife Service. When the ESA consultations are completed and determinations are made, DWR will seek a Consistency Determination from the California Department of Fish and Wildlife. The final consultation information will be submitted to the State Water Resources Control Board once it is complete.

Sincerely,

David Murillo Regional Director Bureau of Reclamation

Date: 5/221

Mark W. Cowin Director Department of Water Resources

5/21/2015 Date:

Please indicate County where your project is located here:

various

MAIL FORM AND ATTACHMENTS TO: State Water Resources Control Board DIVISION OF WATER RIGHTS P.O. Box 2000, Sacramento, CA 95812-2000 Tel: (916) 341-5300 Fax: (916) 341-5400 http://www.waterboards.ca.gov/waterrights

## **PETITION FOR CHANGE**

Separate petitions are required for each water right. Mark all areas that apply to your proposed change(s). Incomplete forms may not be accepted. Location and area information must be provided on maps in accordance with established requirements. (Cal. Code Regs., tit. 23, § 715 et seq.) Provide attachments if necessary.

Point of Diversion Wat. Code, § 1701	Poir Cal.	nt of Redive Code Regs., t	r <b>sion</b> it. 23, § 791(e)	Place of Wat. Coo	f <b>Use</b> de, § 1701	<b>Purpose of</b> Wat. Code, §	
Distribution of Sto Cal. Code Regs., tit.	orage 23, § 791(e)	Wat. Cod	<b>ary Urgency</b> e, § 1435		m Flow Dedi ode, § 1707		<b>/aste Water</b> /at. Code, § 1211
<b>Split</b> Cal. Code Regs., tit.	23, § 836	Cal. Cod	or Conditions le Regs., tit. 23,	§ 791(e)	Other		
Application	various	Permit [	various	License	various	] Statement [	various

I (we) hereby petition for change(s) noted above and described as follows:

**Point of Diversion or Rediversion** – Provide source name and identify points using both Public Land Survey System descriptions to ¼-¼ level and California Coordinate System (NAD 83).

Present:	Not requested
Proposed:	No change
	se – Identify area using Public Land Survey System descriptions to ¼-¼ level; for irrigation, list number of acres irrigated.
Present:	Not requested
Proposed:	No change
Purpose o	of Use
Present:	Not requested
Proposed:	No change
Calif	5 m

Split

Provide the names, addresses, and phone numbers for all proposed water right holders.

Not requested

In addition, provide a separate sheet with a table describing how the water right will be split between the water right holders: for each party list amount by direct diversion and/or storage, season of diversion, maximum annual amount, maximum diversion to offstream storage, point(s) of diversion, place(s) of use, and purpose(s) of use. Maps showing the point(s) of diversion and place of use for each party should be provided.

#### **Distribution of Storage**

Present:	Not requested	
Proposed:	No change	

#### **Temporary Urgency**

This temporary urgency change will be effective from

July 1, 2015

to

November 30, 2015

Include an attachment that describes the urgent need that is the basis of the temporary urgency change and whether the change will result in injury to any lawful user of water or have unreasonable effects on fish, wildlife or instream uses.

**Instream Flow Dedication** – Provide source name and identify points using both Public Land Survey System descriptions to 1/4-1/4 level and California Coordinate System (NAD 83).

Upstream Location: Not requested
Downstream Location:
List the quantities dedicated to instream flow in either: cubic feet per second or gallons per day: Jan Feb Mar Apr May Jun Jul Aug Sep Oct Nov Dec
Will the dedicated flow be diverted for consumptive use at a downstream location? O Yes O No If yes, provide the source name, location coordinates, and the quantities of flow that will be diverted from the stream.
Waste Water If applicable, provide the reduction in amount of treated waste water discharged in cubic feet per second.
Will this change involve water provided by a water service contract which prohibits O Yes O No your exclusive right to this treated waste water?
Will any legal user of the treated waste water discharged be affected? OYes ONo
General Information – For all Petitions, provide the following information, if applicable to your proposed change(s).
Will any current Point of Diversion, Point of Storage, or Place of Use be abandoned? OYes ONo
I (we) have access to the proposed point of diversion or control the proposed place of use by virtue of:
If by lease or agreement, state name and address of person(s) from whom access has been obtained.
Give name and address of any person(s) taking water from the stream between the present point of diversion or rediversion and the proposed point of diversion or rediversion, as well as any other person(s) known to you who may be affected by the proposed change.
This petition odes not involve a change in point of diversion. No person(s) will be injured by the proposed change. See supplement for additional information.
All Right Holders Must Sign This Form: I (we) declare under penalty of perjury that this change does not involve an increase in the amount of the appropriation or the season of diversion, and that the above is true and correct to the best of my (our) knowledge and belief. Dated 5/20/15 at Sacramento, CA
Mulle Ronah Milliga
Right Holder or Authorized Agent Signature Chief, SWP Water Operations Office Operations Manager CVP
<ul> <li>NOTE: All petitions must be accompanied by:</li> <li>(1) the form Environmental Information for Petitions, including required attachments, available at: http://www.waterboards.ca.gov/waterrights/publications_forms/forms/docs/pet_info.pdf</li> <li>(2) Division of Water Rights fee, per the Water Rights Fee Schedule, available at: http://www.waterboards.ca.gov/waterrights/water_issues/programs/fees/</li> </ul>

(3) Department of Fish and Wildlife fee of \$850 (Pub. Resources Code, § 10005)

State of California State Water Resources Control Board DIVISION OF WATER RIGHTS P.O. Box 2000, Sacramento, CA 95812-2000 Tel: (916) 341-5300 Fax: (916) 341-5400 http://www.waterboards.ca.gov/waterrights

### **ENVIRONMENTAL INFORMATION FOR PETITIONS**

This form is required for all petitions.

Before the State Water Resources Control Board (State Water Board) can approve a petition, the State Water Board must consider the information contained in an environmental document prepared in compliance with the California Environmental Quality Act (CEQA). <u>This form is not a CEQA document.</u> If a CEQA document has not yet been prepared, a determination must be made of who is responsible for its preparation. <u>As the petitioner, you are responsible for all costs associated with the environmental evaluation and preparation of the required CEQA documents</u>. Please answer the following questions to the best of your ability and submit any studies that have been conducted regarding the environmental evaluation of your project. If you need more space to completely answer the questions, please number and attach additional sheets.

#### DESCRIPTION OF PROPOSED CHANGES OR WORK REMAINING TO BE COMPLETED

For a petition for change, provide a description of the proposed changes to your project including, but not limited to, type of construction activity, structures existing or to be built, area to be graded or excavated, increase in water diversion and use (up to the amount authorized by the permit), changes in land use, and project operational changes, including changes in how the water will be used. For a petition for extension of time, provide a description of what work has been completed and what remains to be done. Include in your description any of the above elements that will occur during the requested extension period.

See Attachment 1

1

### Coordination with Regional Water Quality Control Board

For change petitions only, you must request consultation with the Regional Water Quality Control Board regarding the potential effects of your proposed	Date of Request		
change on water quality and other instream beneficial uses. (Cal. Code Regs., tit. 23, § 794.) In order to determine the appropriate office for consultation, see: http://www.waterboards.ca.gov/waterboards_map.shtml. Provide the date you submitted your request for consultation here, then provide the following information.			n/a
Will your project, during construction or operation, (1) generate waste or wastewater containing such things as sewage, industrial chemicals, metals, or agricultural chemicals, or (2) cause erosion, turbidity or sedimentation?	0	Yes	• No
Will a waste discharge permit be required for the project?	Ο	Yes	• No
If necessary, provide additional information below:			
Insert the attachment number here, if applicable:			
Local Permits			
For temporary transfers only, you must contact the board of supervisors for the county(ies) both for where you currently store or use water and where you propose to transfer the water. (Wat. Code § 1726.) Provide the date you submitted your request for consultation here.		Date o	f Contact n/a
For change petitions only, you should contact your local planning or public works de information below.	əpartr	ment ar	nd provide the
Person Contacted: n/a Date of Contact:			
Department: Phone Number:			
County Zoning Designation:			
Are any county permits required for your project? If yes, indicate type below.	) Ye	es	O No
Grading Permit Use Permit Watercourse C	bstru	ction P	ermit
Change of Zoning General Plan Change Other (explain b	elow)		
If applicable, have you obtained any of the permits listed above? If yes, provide cop	vies.	ОY	′es 🔿 No
If necessary, provide additional information below:			

#### **Federal and State Permits**

Check any additional agencies that may require permits or other approvals for your project:

 Regional Water Quality Control Board
 Department of Fish and Game

 Dept of Water Resources, Division of Safety of Dams
 California Coastal Commission

 State Reclamation Board
 U.S. Army Corps of Engineers
 U.S. Forest Service

 Bureau of Land Management
 Federal Energy Regulatory Commission

 Natural Resources Conservation Service

lave you obtained any of the permits listed above	? If yes, provide copies.	O Yes	💽 No
---	---------------------------	-------	------

For each agency from which a permit is required, provide the following information:

Agency	Permit Type	Person(s) Contacted	Contact Date	Phone Number
n/a				
19				

If necessary, provide additional information below:

Insert the attachment number here, if applicable:

#### **Construction or Grading Activity**

Does the project involve any construction or grading-related activity that has significantly O Yes O No altered or would significantly alter the bed, bank or riparian habitat of any stream or lake?

If necessary, provide additional information below:

Insert the attachment	number	here,	if	applicable:
-----------------------	--------	-------	----	-------------

#### Archeology

Has an archeological report been prepared for this project? If yes, provide a copy.	OYes	No
Will another public agency be preparing an archeological report?	OYes	No
Do you know of any archeological or historic sites in the area? If yes, explain below.	O <sup>Yes</sup>	No
If necessary, provide additional information below:		

Insert the attachment number here, if applicable:

#### Photographs

For all petitions other than time extensions, attach complete sets of color photographs, clearly dated and labeled, showing the vegetation that exists at the following three locations:

Along the stream channel immediately downstream from each point of diversion

Along the stream channel immediately upstream from each point of diversion

At the place where water subject to this water right will be used

#### Maps

For all petitions other than time extensions, attach maps labeled in accordance with the regulations showing all applicable features, both present and proposed, including but not limited to: point of diversion, point of rediversion, distribution of storage reservoirs, point of discharge of treated wastewater, place of use, and location of instream flow dedication reach. (Cal. Code Regs., tit. 23, §§ 715 et seq., 794.)

Pursuant to California Code of Regulations, title 23, section 794, petitions for change submitted without maps may not be accepted.

#### All Water Right Holders Must Sign This Form:

I (we) hereby certify that the statements I (we) have furnished above and in the attachments are complete to the best of my (our) ability and that the facts, statements, and information presented are true and correct to the best of my (our) knowledge. Dated 5/20/15 at Sacramento CA

Water Right Holder or Authorized Agent Signature

Water Right Holder or Authorized Agent Signature Chief, SWP Water Operations Office Operations Manager,

NOTE:

- Petitions for Change may not be accepted unless you include proof that a copy of the petition was served on the Department of Fish and Game. (Cal. Code Regs., tit. 23, § 794.)
- Petitions for Temporary Transfer may not be accepted unless you include proof that a copy of the petition was served on the Department of Fish and Game and the board of supervisors for the county(ies) where you currently store or use water and the county(ies) where you propose to transfer the water. (Wat. Code § 1726.)

#### ATTACHMENT 1

#### SUPPLEMENT TO 2015 TEMPORARY URGENCY CHANGE PETITION TO CERTAIN DWR AND RECLAMATION PERMIT TERMS AS PROVIDED IN D-1641 AS MODIFIED UNDER PRIOR TEMPORARY URGENCY CHANGE ORDERS ISSUED BY THE STATE WATER BOARD

#### California Department of Water Resources

Application Numbers 5630, 14443, 14445A, 17512, 17514A, Permits 16478, 16479, 16481, 16482, 16483

**U.S. Bureau of Reclamation Permits for the Central Valley Project** Application Numbers: 23, 234, 1465, 5626, 5628, 5638, 9363, 9364, 9366, 9367, 9368, 13370, 13371, 14858A, 14858B, 15374, 15375, 15376, 15764, 16767, 16768, 17374, 17376, 19304, 22316

License Number 1986 and Permit Numbers: 11885, 11886, 12721, 11967, 11887, 12722, 12723, 12725, 12726, 12727, 11315, 11316, 16597, 20245, 11968, 11969, 11970, 12860, 11971, 11972, 11973, 12364, 16600, 15735

#### I. Requested Change

The Department of Water Resources (DWR) and the United States Bureau of Reclamation (Reclamation) (collectively Projects) previously requested the State Water Resources Control Board (State Water Board) change the terms of the water rights permits for operation of the Projects from what is specified in Water Rights Decision 1641 (D-1641). For 2015 operations, beginning in February the Executive Director approved a series of Temporary Urgency Change Orders in response to requests by DWR and Reclamation. This petition sets forth specific modifications to the April 6, 2015 Order Modifying an Order that Approved in Part and Denied in Part a Petition for Temporary Urgency Changes to License and Permit Terms and Conditions Requiring Compliance with Delta Water Quality Objectives in Response to Drought Conditions (April 2015 Order) for the months of July through November, 2015, and a corresponding renewal of the February 3, 2015 Temporary Urgency Change Order, as subsequently amended, for 180 days from July 1, 2015.

DWR and Reclamation request a modification of D-1641requirments:

- Specified in Table 3 for July to reflect a minimum monthly Net Delta Outflow Index (NDOI) of 3,000 cubic feet per second (cfs), with a seven-day running average of no less than 1,000 cfs below the specified monthly average.
- Specified in Table 3 for September, October and November to reflect a minimum monthly Sacramento River flow as measured at Rio Vista of 2,500 cfs with a seven-day running average no less than 2,000 cfs.
- Specified in Table 2 for western Delta electrical conductivity (EC) on the Sacramento River to reflect a compliance location of Threemile Slough through August 15, 2015.

As set forth in the 2015 DCP, critical operational considerations for these and other changes includes providing essential human health and safety needs to CVP and SWP service areas throughout 2015 and 2016 if drought conditions continue, reducing critical economic losses to agriculture, municipal and industrial uses, maintaining protections for endangered species and other fish and wildlife resources, providing water for state, federal and privately managed wetlands, and maximizing operational flexibility within existing law and regulations. These critical operational considerations are detailed further in the 2015 DCP.

Before implementation of any action that may be approved by the State Water Board, Reclamation will confirm Endangered Species Act coverage with the National Marine Fisheries Service under the 2009 NMFS CVP/SWP Long Term Operation Biological Opinion, as applicable, and Fish and Wildlife Service under the 2008 CVP/SWP Long Term Operation Biological Opinion. DWR will seek confirmation of continued coverage under the California Endangered Species Act from the California Department of Fish and Wildlife.

#### 1) Modification of Net Delta Outflow Index

D-1641 requires a Delta outflow minimum monthly average NDOI of 4,000 cfs during the month of July. Reclamation and DWR petition the State Water Board to adopt a Delta outflow standard of a minimum monthly average NDOI during July to be no less than 3,000 cfs. The seven-day running average shall be no less than 1,000 cfs below the specified monthly average. This modification is necessary because of the extraordinarily dry conditions of the past several years in combination with the forecasts of limited future precipitation, low reservoir storage, and the competing demands on water supply of fish and wildlife protection, Delta salinity control, and critical water supply needs.

### 2) Modification of Sacramento River at Rio Vista Flow

D-1641 Table 3 dictates a minimum monthly Sacramento River flow requirements measured at Rio Vista of 3,000 cfs in the months of September and October, and 3,500 cfs in the month of November (for critically dry water years). This requirement also states that the seven-day running average Sacramento River flow measured at Rio Vista shall be no lower than 2,000 cfs during this time. Reclamation and DWR are petitioning the State Water Board to modify the D-1641 Table 3 Sacramento River at Rio Vista flow requirements to be no less than 2,500 cfs on a monthly average in September, October and November. The seven-day running average shall not be less than 2,000 cfs. This modification is necessary because of the extraordinarily dry conditions of the past several years in combination with the forecasts of limited future precipitation, extremely low reservoir storage, and the competing demands on water

supply of fish and wildlife protection, Delta salinity control, and critical water supply needs.

### 3) Modification of Western Delta Salinity Compliance Point

In a critical year, D-1641 requires the Agricultural Western Delta Salinity Standard at Emmaton have a 14-day running average of 2.78 millimhos per centimeter from April 1 to August 15. Reclamation and DWR petitioned the State Water Board to modify this requirement by moving the compliance location from Emmaton to Threemile Slough on the Sacramento River beginning April 1 and the Board approved this modification through June 30, 2015. Reclamation and DWR are petitioning to renew this modification through August 15, 2015.

### II. Basis to Authorize Modification of Water Rights

The California Water Code, Section 1435, authorizes the State Water Board to grant a temporary change order for any permittee or licensee who has an urgent need to change a permit or license, where the State Water Board finds: 1) the permittee has an urgent need for the proposed change, 2) the proposed change may be made without injury to any other lawful user of water, 3) the proposed change can be made without unreasonably affecting fish, wildlife, or other instream beneficial uses, 4) the proposed change is in the public interest. The law also requires consultation with representatives of the Department of Fish and Wildlife. DWR and Reclamation provide the information in this petition to support the findings necessary under California Water Code section 1435.

### 1) DWR and Reclamation Have an Urgent Need for the Change

California is well into its fourth consecutive year of below-average rainfall and very low snowpack. 2015 is also the eighth of nine years with below average runoff, which has resulted in chronic and significant shortages to municipal and industrial, agricultural, and refuge supplies and historically low levels of groundwater. As of this petition, 66% of the state is experiencing an Extreme Drought and 46% is experiencing an Exceptional Drought, as recorded by the National Drought Mitigation Center, U.S. Drought Monitor. Recent snow survey results indicate a snowpack of 1% of average, and declining. As a result of this prolonged drought, reservoir levels throughout the state are already significantly below average and alternative local supplies to surface storage for many communities are limited. Total storage in Lake Oroville is roughly 1.6 million acre-feet (MAF)(46% of capacity), and the total combined storage at Shasta and Folsom reservoirs is also very low at about 3 MAF.

Without the requested modification Reclamation and DWR could be forced to increase releases from upstream reservoirs through the summer and fall to meet Delta requirements. The estimated impact to reservoir storage decreases the likelihood that adequate cold-water reserves will be available to meet regulatory requirements

protecting salmon and other cold-water fish species in the summer and fall of 2015 and could even result in a condition in which storages at or near dead pool in the major Project reservoirs will not allow sufficient release capability to control encroachment of ocean water into the Delta, which will make the Delta water quality incompatible with in-Delta beneficial uses in 2015 and, in the worst case scenario, into 2016. This condition would persist until Northern California receives rainfall that produces sufficient runoff to flush the Delta of ocean water, which will once again allow for these in-Delta beneficial uses. Failure to sufficiently control Delta salinity will jeopardize the ability to provide for human health and safety for communities both within the Delta and those that rely upon the Delta for water supply.

### a. Authorization to Take Extraordinary Measures

As a result of the extraordinary conditions experienced throughout 2014 and into 2015, the Governor signed the January 2014 Proclamation and December 2014 Proclamation. These proclamations include or renew the following two directives:

Directive 8 - "the Water Board to consider modifying requirements for reservoir releases or diversion limitations, where existing requirements were established to implement a water quality control plan. These changes would enable water to be conserved upstream later in the year to protect cold water pools for salmon and steelhead, maintain water supply, and improve water quality."

Directive 9 – "The Department of Water Resources and the Water Board will take actions necessary to make water immediately available, and, for the purposes of carrying out directives 5 and 8, Water Code section 13247 and Division 13 (commencing with section 21000) of the Public Resources Code and regulations adopted pursuant to that Division are suspended on the basis that strict compliance with them will prevent, hinder, or delay the mitigation of the effects of the emergency."

DWR has initiated a number of actions to minimize drought impacts including aggressive conservation efforts and taking a lead role in the Governor's Interagency Drought Task Force. Under the January 2014 Proclamation, the State Water Board is authorized to modify D-1641.

### b. Real-Time Drought Operations Team

DWR and Reclamation expect to work with DFW, NMFS, and FWS to ensure that decisions made by the Real-Time Drought Operations Team (RTDOT) or proposals submitted to the State Water Board follow the principles set forth in the Interagency Strategy and meet the requirements of CESA and ESA, including complying with the drought contingency provision (RPA Action I.2.3.c.) in the 2009 NMFS Biological Opinion. This process allows the regulatory agencies to provide feedback and concur on potential project operations and related effects on an ongoing basis as the drought

emergency is addressed. As a result of this coordination, DWR and Reclamation may submit to the State Water Board additional information on developing standards appropriate for operation of the Projects during the drought.

### 2) There Will be no Impact to Other Legal Users of Water

The Projects are currently prohibited from diverting natural or abandoned flows necessary to meet in-Delta demands. The requested changes to D-1641 will reduce the Projects anticipated releases of stored water to augment natural and abandoned flow to satisfy Project regulatory requirements. These Project releases would not be flows available for downstream diverters without a contract with the Projects because those diverters have no right to Project stored water. If the State Water Board approves the requested changes that result in a reduction in stored water releases, such a reduction could not result in an injury to other legal users of water.

### 3) The Change Will Not Result in Unreasonable Impacts to Fish and Wildlife or Other Instream Uses

Extreme drought conditions are well known to stress the aquatic resources of the San Francisco estuary and its watershed. Continued dry conditions during the remainder of Water Year 2015 are expected to adversely affect rearing and migration conditions for Delta Smelt and Longfin Smelt, and spawning, hatching and rearing conditions for Winter-run and Spring-run Chinook salmon, and rearing conditions for Steelhead Trout, and Southern DPS Green Sturgeon. While maintaining full D-1641 flows would provide some short-term support for these species, continued dry conditions may lead to even worse impacts later in the year. For example, reduced flows in the winter may decrease survival of outmigrating juvenile salmonids, but a failure to maintain adequate reservoir storage could lead to a loss in ability to maintain cold water later in the year for Winterrun Chinook Salmon egg survival, and to provide suitable upstream conditions for Spring-run Chinook Salmon and Steelhead Trout rearing. Similarly, it is critical to maintain the ability to provide a water storage pool to support Delta Smelt and Longfin Smelt rearing and maturation later in the year. Hence, this proposal seeks to balance the short-term and long-term habitat needs of some of the covered anadromous and pelagic species during the entirety of water year 2015. Specifically, the proposed reduced reservoir release operations are intended to minimize adverse impacts to cold water pool for fisheries benefits, and allow for some level of salinity and temperature control later in season. Potential impacts to species of concern are described below.

<u>Winter-Run Chinook Salmon</u>: Based on daily monitoring data through May 5, 2015 the Delta Operation for Salmonids and Sturgeon (DOSS) work team believes that few (<1%) juvenile Brood Year 2014 Winter-run Chinook salmon remain upstream of or in the Delta and the majority (>99%) have migrated out of the Delta2. No salvage of juvenile Winter-run Chinook Salmon has occurred since March 31, 2015. The Sacramento River Temperature Task Group is monitoring the results of California

Department of Fish and Wildlife winter-run Chinook carcass surveys. Historic information suggests less that 10% of carcasses are observed by the end of May based on data collected between 2003-2014, with a substantial increase in carcasses during the first three weeks of June (Figure 2). Spawning has started later during the last four years compared to previous survey years.

### Modification of Net Delta Outflow Index

Based on the spatio-temporal distribution of Winter-run Chinook Salmon during July, there should not be an effect of the Project Description's modification of the Net Delta Outflow Index standard.

### Modification of Rio Vista Flow Requirement

Based on the spatio-temporal distribution of Winter-run Chinook Salmon during September, there should not be an effect of the Project Description's modification of the Rio Vista Flow Requirement.

### Modification of Western Delta Salinity Compliance Point

Based on the spatio-temporal distribution of Winter-run Chinook Salmon between July 1 and August 15, 2015 there should not be an effect of the Project Description's modification of Western Delta Salinity Compliance Point.

<u>Spring-run Chinook Salmon</u>: Based on daily monitoring data through May 5, 2015 the DOSS work team believes that a minority (20%) of young-of-year Brood Year 2014 Spring-run Chinook Salmon remain upstream of or in the Delta and the majority (80%) have migrated out of the Delta3. DOSS believes that more than 99% of BY 2013 yearling Spring-run Chinook Salmon have migrated out of the Delta. Spring-run sized juvenile Chinook have been salvaged every week since the week of March 30, 2015.

### Modification of Rio Vista Flow Requirement

Based on the spatio-temporal distribution of adult Spring-run Chinook Salmon during July, there should not be an effect of the Project Description's modification of the Net Delta Outflow Index standard.

### Modification of Western Delta Salinity Compliance Point

Based on the spatio-temporal distribution of Spring-run Chinook Salmon adults and eggs during September, there should not be an effect of the Project Description's modification of the Rio Vista Flow Requirement.

### Modification of Western Delta Salinity Compliance Point

Based on the spatio-temporal distribution of adult Spring- run Chinook Salmon between July 1 and August 15, 2015 there should not be an effect of the Project Description's modification of Western Delta Salinity Compliance Point.

*Longfin Smelt*: In Bay Study trawls conducted during early January, 2015, the majority of adult Longfin Smelt were detected in Suisun Bay, the Confluence area, and the lower Sacramento River (Figure 28). By early April, the distribution was shifted westward, with

catch occurring in San Pablo Bay and the Confluence area (Figure 29). No adult Longfin Smelt have been collected in salvage or in the Central or South Delta in the Bay Study sampling, from January-April 2015.

Fish surveys, including the Early Warning Monitoring that occurred at Jersey Point, and salvage suggest there were Longfin Smelt spawning in the West, North and South Delta this year. Based upon the most recent 20mm survey data the majority of juvenile Longfin Smelt appears to be distributed in the lower Sacramento near the confluence and in Montezuma Slough and with lower densities in near Franks Tract in the South Delta.

Longfin Smelt larvae were detected at 4 of 12 Lower San Joaquin River (SJR) and South Delta sampling stations during Smelt Larva Survey #4, conducted February 17-19, 2015. However, subsequent Smelt Larva Survey sampling indicated densities of Longfin Smelt larvae in the South Delta diminished in following weeks while densities increased in the lower SJR.

While larvae in these southern areas will be at risk of entrainment during operations due to their proximity to the export facilities, the minimal export levels should result in a low level of risk. In addition, larvae in the south Delta only represent approximately 3.5% of the total larval catch in SLS #6 east of Carquinez Straights based upon Catch Per Unit Effort (CPUE). Larvae were initially detected at the CVP and SWP salvage facilities, (on February 27 and March 3, respectively). Detection of age-0 Longfin Smelt in larval fish sampling at the facilities continued to be intermittent in March and increased to near daily detections during the latter half of April.

In WY2015 no adult Longfin smelt were observed at the salvage facilities. Based on salvage data from WY1994 through WY2015 the first 5% of total yearly salvage typically occurs in early February, and salvage of any Longfin smelt prior to December occurred in only one year during the past 21 years (WY2001). Longfin smelt migration does not appear to correlate with any single environmental variable, and the population may have a more generalized seasonal migration response. Therefore, there is potential for some migration to occur during the end of the currently proposed action with or without the occurrence of any change in predicted environmental conditions, such as a large precipitation or flow event although the probability of a large migration event during the period of the proposed actions is low. There is a moderate level of certainty in this conclusion.

Given the limited distribution of larvae and juveniles in the Central and South Delta, and the very low levels of projected exports, the proposed action will not substantially raise the entrainment risk of the Longfin Smelt population. The maximum change in daily tidal flow at Jersey Point resulting from the proposed actions is less than 500cfs, and for the majority of the period the change is less pronounced. Additionally, larval Longfin Smelt salvage has historically decreased as south Delta water temperatures rise in the spring months. Therefore salvage is likely to continue declining through the action period, and little increase in entrainment effects on BY2015 Longfin Smelt resulting from the proposed actions are expected. However, a demonstrated positive relationship between Longfin Smelt abundance and winter-spring Delta outflow (Kimmerer 2002; Rosenfeld and Baxter 2007) suggests reduced outflow in April under the proposed action will result in some reduction in overall abundance. Furthermore, the operation of West False River Emergency Drought Barrier has the potential to delay or inhibit westward migration of juvenile longfin that were in the Franks Tract area and regions further south. The modifications proposed are not likely to result in a substantial degradation of rearing habitat for Longfin Smelt over conditions that would be experienced in a dry year. There is a moderate level of certainty about this conclusion.

Like other species, inhabiting the Delta, Longfin Smelt are likely to experience poor recruitment this year due to effects of the continuing drought. Low spawning and larval detection rates this year seem to support these predicted low survival rates. The reduction in outflow due to the proposed action may have some negative impact on Longfin spawning and recruitment, though this effect is hard to quantify given the already poor environmental conditions due to the drought.

<u>Delta Smelt</u>: Effects on Delta Smelt from changes in conductivity in the lower San Joaquin River are anticipated to be minor because they are within physiological tolerance ranges for salinity in which Delta Smelt are captured (Nobriga et al. 2008). With X2 positioned above the Sacramento-San Joaquin confluence, it is possible that salinities downstream may reach levels that are less suitable for juvenile Delta Smelt and prevent substantial seaward movement to areas where the marine influence and larger water bodies maintain cooler water temperatures, although EC values at Collinsville are projected to remain below levels at which 100% survival occurred in laboratory salinity tolerance studies (Komoroske et al. 2014).

The proposed modifications will result in lower outflows that may reduce survival of outmigrating juvenile Delta Smelt that are currently in the interior Delta. For example, lower flows increase migration time and increase exposure to degraded habitats and predators. However, the projected OMR flows are at minimum levels and therefore are not likely to directly result in substantial additional impacts over unmodified conditions. For smelt residing in the North Delta, reduced outflow, while limiting the available habitat and its quality, is not expected to result in increased risk of entrainment. There is a low level of uncertainty in this conclusion.

Lower flows are expected to increase hydraulic residence times, potentially resulting in improved planktonic production (Lucas et al. 2009). However, a specific effect is difficult to predict because benthic grazing can offset these benefits and hence the response of

the food web to changes in flow is unclear. There is a high level of uncertainty about this conclusion.

If the recent SKT survey results reasonably reflect the current distribution of Delta Smelt, there is an absence of adult Delta Smelt in the central and south Delta (SKT #4). Entrainment of adults is unlikely to be a management issue for the rest of this year. Published analyses of a 13-year dataset of salvage records at the CVP/SWP fish collection facilities indicate that increased salvage of adult Delta Smelt at the CVP/SWP occurs when turbidities increase in the South Delta and Old and Middle River flows are highly negative (Grimaldo et al. 2009). Given the present low level of pumping and low turbidity in the South Delta, movement of remaining adults into areas of elevated entrainment risk is not expected. The salvage of adult Delta Smelt typically ends by May. After the onset of spawning, salvage of adults diminishes, with the regulatory focus shifting to protection of larvae/juveniles by the end of March (as determined by water temperatures or biological triggers; FWS BO 2008). Some two-year-old fish survive through the summer to spawn the following year, but this is uncommon (2.3% to 9.3% of population in 2002 and 2003, respectively; Bennett 2005). Although the proportion of fish in this category is typically small, these age 1+ Delta Smelt produce more eggs than age 1 adults and have a disproportionate effect on the population (Bennett 2005). We hypothesize that these age 1+ fish will have a greater ability to move out of areas of poor habitat quality due to their size and broader salinity tolerance, and thus will be more likely to survive compared to juvenile Delta Smelt (discussed below). For these reasons the remainder of our discussion regarding Delta Smelt during the summer will focus on effects on larvae and juveniles.

The distribution of newly hatched larval Delta Smelt in the lower San Joaquin River is assumed to be similar to the distribution of adults, which are not currently present and therefore not at a high risk of entrainment. Recent larval survey results further support this assumption. The entrainment risk of larval Delta Smelt produced in the lower San Joaquin River is expected to be moderated by the maintenance of Index OMR flows substantially less negative than -5000 cfs on a 14-day running average under the proposed action for the duration of the RPA action. There is potential that undetected larval Delta Smelt are located in the South Delta closer to the export facilities and these may be at a higher risk of entrainment. However, based on simulated fates of neutrally buoyant particles (Kimmerer and Nobriga 2008), any Delta Smelt southeast of Jersey Point in the Central/South Delta may be entrained at the south Delta export facilities even at minimum export levels. There is a low level of uncertainty about this conclusion.

Salvage of juvenile Delta Smelt during the summer and fall months is reported to be virtually non-existent, as they do not use the South Delta as habitat during these months (Sommer et al. 2011).

Juvenile Delta Smelt during the summer period typically reside in the LSZ around X2, with a substantial portion of the population remaining in the North Delta (Sommer and Mejia 2013). The CDFW Summer Townet Survey (TNS) samples the distribution of Delta Smelt throughout the summer and early fall period, and in the summer of 2014 consistently detected Delta Smelt in both of these areas. It is thought that Delta Smelt in the Cache Slough Complex use deep water areas of Cache Slough and the Sacramento Deep Water Ship Channel as thermal refuges during high summer temperatures. Delta Smelt continue to feed and grow throughout summer months and begin to move upstream in early winter periods of increased outflow and high turbidities, which typically do not commence until December. There is no evidence that substantial upstream movement relative to the salt field occurs prior to this period (Sommer et al. 2011).

Juvenile Delta Smelt have the potential to be substantially affected by the proposed actions. The effects of changes in water quality in areas such as Liberty Island, Sacramento Deep Water Ship Channel, Lindsey and Cache Sloughs, are uncertain because the hydrology of this region is strongly driven by tidal effects during the months of the proposed action. However it is relatively likely that reduced inflow will result in a more upstream distribution of Delta Smelt, increasing the risk that they will be exposed to relatively high water temperatures (e.g., >25C). In laboratory temperature tolerance studies (Komoroske et al. 2014) juvenile Delta Smelt tolerated waters several degrees warmer than adults and post-spawn adults, and thus may be more resilient to temperatures between 25-28C than previously thought. Further, it is thought the Deep Water Ship Channel and Cache Slough may provide key thermal refuges that allow Delta Smelt to persist in the North Delta. Nonetheless, it is not known how long these refuges will persist under conditions of a sustained heat wave.

Delta Smelt have a strong positive association with the position of X2, with more downstream positions providing higher quality habitat (Feyrer et al. 2011). Under the proposed action, it is likely that summer Delta Smelt distributions will not be in areas optimal for growth and survival (Nobriga et al. 2008). In previous low-flow years, when water quality conditions became less tolerable for Delta Smelt in the Cache Slough Complex, the North Delta population appeared to have the capability to move downstream quickly towards the LSZ. It is likely, given the strongly tidal nature of the Cache Slough Complex, that Delta Smelt are able to ride these tidal flows and are capable of quickly escaping unfavorable habitat conditions in the North Delta. Under the current proposal, X2 would move further upstream, limiting potential downstream movement, although conditions without the modifications would also limit potential downstream movement. The proportion of the total population of Delta Smelt in the

North Delta in summer appears to be highly variable (James Hobbs, UC Davis, unpublished data), but it can be substantial. There is a moderate level of uncertainty about the expected effects in the North Delta.

<u>Steelhead</u>: Based on daily monitoring data through May 5, 2015 the DOSS workteam believes that a minority (10-15%) of San Joaquin River juvenile steelhead remain the Delta and the majority (80-85%) have migrated out of the Delta4. Due to limited catch data, DOSS did not estimate the current distribution of Sacramento River steelhead. Wild juvenile Central Valley Steelhead were salvaged in November, February, and mid to late April.

### Modification of Rio Vista Flow Requirement

Based on the spatio-temporal distribution of steelhead during July, there should not be an effect of the Project Description's modification of the Net Delta Outflow Index standard.

Modification of Western Delta Salinity Compliance Point

Based on the spatio-temporal distribution of steelhead during September, there should not be an effect of the Project Description's modification of the Rio Vista Flow Requirement.

Modification of Western Delta Salinity Compliance Point

Based on the spatio-temporal distribution of steelhead between July 1 and August 15, 2015 there should not be an effect of the Project Description's modification of Western Delta Salinity Compliance Point.

### Green Sturgeon:

### Modification of Rio Vista Flow Requirement

Based on the spatio-temporal distribution of green sturgeon during July, there should not be an effect of the Project Description's modification of the Net Delta Outflow Index standard.

### Modification of Western Delta Salinity Compliance Point

Based on the spatio-temporal distribution of green sturgeon during September, there should not be an effect of the Project Description's modification of the Rio Vista Flow Requirement.

### Modification of Western Delta Salinity Compliance Point

Based on the spatio-temporal distribution of green sturgeon between July 1 and August 15, 2015 there should not be an effect of the Project Description's modification of Western Delta Salinity Compliance Point.

### Consultation with California Department of Fish and Wildlife

DWR and Reclamation have met numerous times during the past few months with representatives of the DFW, as well as with NMFS and FWS, to discuss the hydrologic

situation and potential measures to address it. Both direct talks concerning this petition and discussions on the drought more generally have presented opportunities to consult as required under the State Water Code.

### 4) The Change is in the Public Interest

The public interest is best served by maintaining sustainable minimum exports and water quality necessary for the protection of critical water supplies. The requested changes are in the public interest by preserving water supplies to meet health and safety needs, by increasing the duration and likelihood of maintaining minimal salinity control, and by increasing the duration and likelihood of success of maintaining a cold water pool sufficient for sensitive aquatic species through the remainder of the year.

In addition, modifying the Delta outflow as proposed in this petition will increase the probability that the Projects will be able to prevent the uncontrolled intrusion of salinity into the Delta this summer. If by meeting unmodified D-1641 outflow objectives early in the year the Projects have insufficient storage to control seawater intrusion, problematic water quality would persist until the Northern California receives a rainy season with sufficient runoff to flush the Delta of ocean water to once again allow for in-Delta beneficial uses.

### III. Due Diligence has been Exercised

DWR has exercised due diligence to avoid this circumstances necessitating this request by reducing allocations to its water supply contractors in 2013, 2014 and 2015, when the current severe dry pattern began to emerge. As discussed earlier SWP 2015 water supply contractor allocation is currently set at 20%, which is the second lowest allocation for users south of the Delta.

Prior to this petition, DWR and Reclamation pursued internally and through RTDOT all avenues to conserve water in upstream storage while continuing to meet regulatory requirements, critical needs and contractual obligations. DWR and Reclamation have met with State Water Board staff and with representatives of DFW, NMFS and FWS, to discuss the elements of this petition, and to seek their input on how best to manage multiple needs for water supply.

### Compliance with D-1641 Salinity Objectives at Emmaton Compared to Complying with the Objective Moved to Threemile Slough

The proposed change of the salinity compliance location from Emmaton to Threemile Slough has similar effects in the 2015 analysis as compared to the 2014 analysis. This is because the DSM2 modeling that occurred in 2014 used similar Net Delta Outflow Index (NDOI) assumptions through the compliance season as in 2015.

## **Modeling Assumptions**

To model the Delta flows, water levels and salinity, Delta Models such as DSM2 need boundary inflows, exports and diversions, water levels and salinity. Up to the point where the forecast begins, DSM2 uses observed historical data. For inflows to and exports from the Delta, DSM2 starts with the forecasted flows from the Delta Coordinated Operations (DCO) model that determine allocations to water contractors. Information that is fed into DCO includes hydrology data, contractor delivery requests, and regulatory and court restrictions on exports. The DCO allocation forecasts that were used for this analysis utilized an April Forecast with a 90% hydrology. This represents a forecast for a very dry year. Based on historical data, a 90% hydrology assumes that only one in ten years would be drier than this forecast.

When running the DCO forecasts this year, tradeoffs between upstream water needs and Delta water needs were made. This April forecast gives priority to Delta needs, by releasing enough water necessary to meet the requests in the temporary urgency change petition, while reducing or adjusting upstream demands.

In order to better understand the potential water quality impacts of complying with the modifications to the D-1641 objectives put forward in the Temporary Urgency Change Petition (TUCP) as compared to water quality that would occur when in compliance with D-1641, Sacramento flows were adjusted, using the Minimum Water Quality Cost Compliance Tool (available at the follow link-http://modeling.water.ca.gov/delta/reports/annrpt/2002/2002Ch10.pdf), so that DSM2 would comply with the water quality objectives in D-1641.

Figure 1 shows the locations for EC results. Figures 2, 4-8 below show EC results for the following scenarios for each location:

- Meeting D-1641 without a Barrier. These results show what could be expected for water quality if the D-1641 objectives are met.
- Meeting the modified objectives described in the TUCP without the Barrier. These results show relative impacts of modifying the D-1641 objectives without the False River Barrier.
- Meeting the modified objectives described in the TUCP with the False River Barrier. These results show the relative impacts of the full proposed project as compared to D-1641.

Figure 3 shows the additional volume of water needed to meet D-1641 objectives.

Without the additional flow required to meet the D-1641 objectives, there is greater salinity intrusion with the TUCP results. The TUCP with Barrier EC results show that salinity in the areas along Old River where Contra Costa Water District diversions and State Water Project and Central Valley Project exports occur, the Barrier provides salinity at levels closer to what would have occurred if D-1641 was in place. (Additionally, when comparing the TUCP with and without barrier simulations, the greatest benefits occur in the Central and South Delta with only a slightly higher salinity impact in northern Delta locations such as Rio Vista).



Figure 1: Location Map of DSM2 EC Results

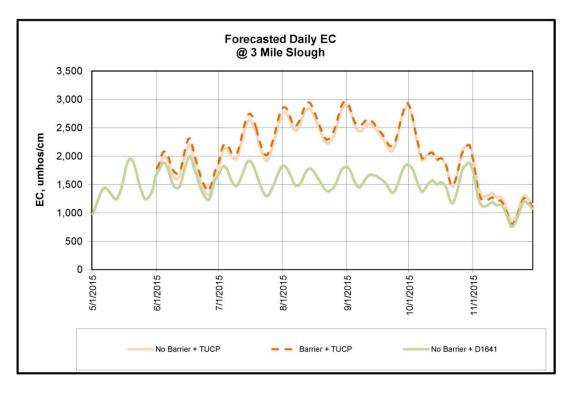


Figure 2: DSM2 EC Results at 3 Mile Slough

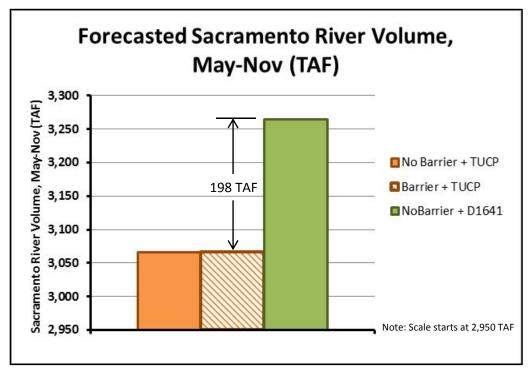


Figure 3: Sacramento River Volume for DSM2 Simulations

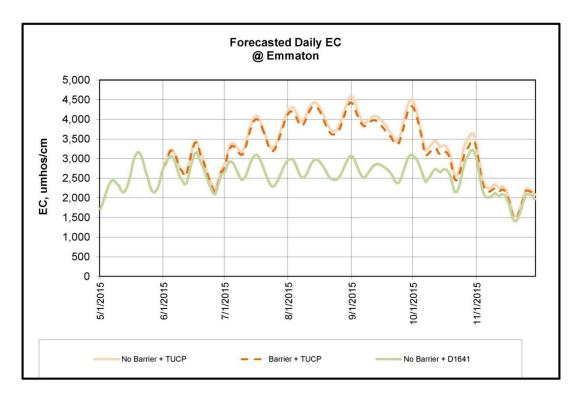


Figure 4: DSM2 EC Results at Emmaton

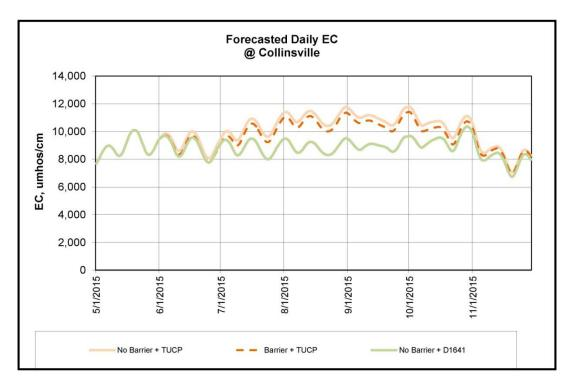


Figure 5: DSM2 EC Results at Collinsville

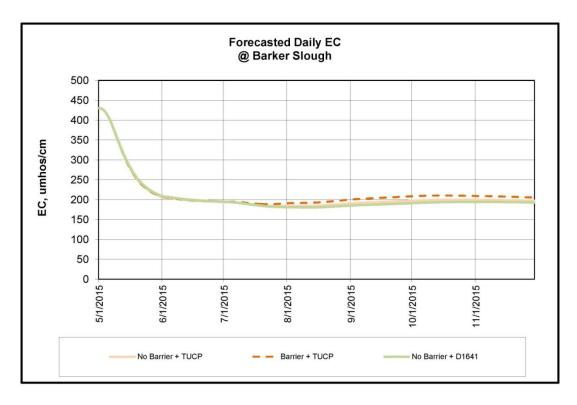


Figure 6: DSM2 EC Results at Barker Slough

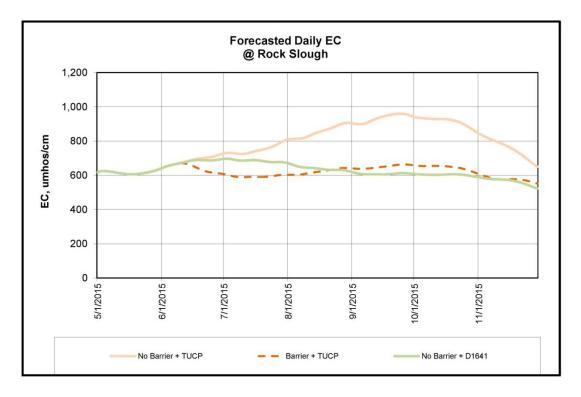


Figure 7: DSM2 EC Results at Rock Slough

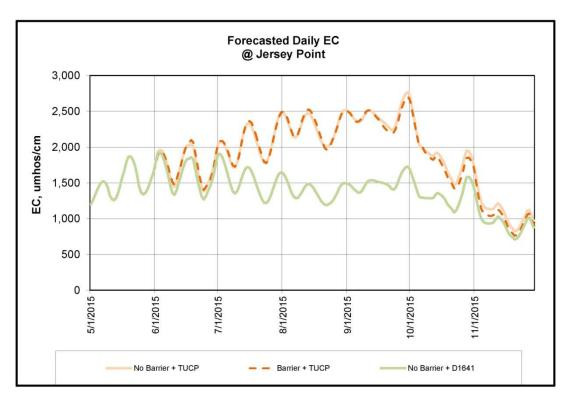


Figure 8: DSM2 EC Results at Jersey Point

Below (Figure 9 on the next page) is a spatial plot showing DSM2 results occurring on August 1, 2015. The plot shows a snapshot of the distribution of the difference in EC between the TUCP with Barrier DSM2 simulation and the D-1641 DSM2 simulation. The color in each region shows ranges of the differences in salinities that occur in the channels in that region. Blues indicate that the TUCP with Barrier simulation has better salinity water quality than the D-1641 simulation. The light green indicates a region that results in similar water quality between the two simulations. The yellows, oranges and reds indicate areas where the salinity in the channels for the TUCP with barrier are higher than the D-1641 simulation results.

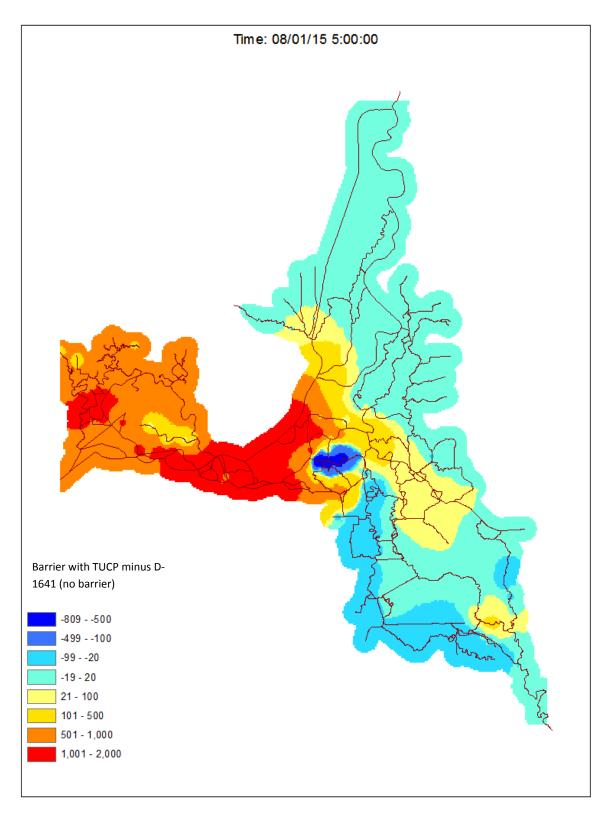


Figure 9: Difference in Salinity - Barrier with TUCP Minus D-1641 (no barrier)

Attachment 2. Biological Review for Endangered Species Act Compliance with the WY 2015 Drought Contingency Plan July through November 15 Project Description

# **Methods and Modeling**

## **Conceptual Model**

Four Chinook salmon runs, which are differentiated by the timing of the adult spawning migration (fall-run, late-fall-run, winter-run, and spring-run) are found in the Central Valley. NMFS (64 FR 50394) determined the four Central Valley Chinook salmon races comprise three distinct Evolutionarily Significant Units (ESUs): the fall/late fall-run, the spring-run, and the winter-run. The Sacramento River winter-run Chinook Salmon ESU is restricted to a single population. The Central Valley spring-run Chinook Salmon ESU is comprised of multiple selfsustaining wild populations (Mill, Deer and Butte Creek), although additional spring-run Chinook salmon populations exist in the mainstem Sacramento River, Feather River and Clear Creek. All these species share similar life stages, biological responses to habitat attributes, and exposure to environmental and management drivers (Figure 1).

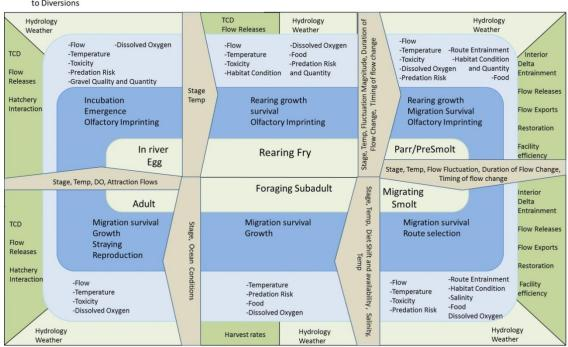


Figure 1. Conceptual Model for Central Valley Salmonids. The center are life stages nested in tiers representing biological responses, habitat attributes, and environmental and management drivers. Landscape attributes are representative of spatially diverse characteristics that can modify habitat attributes regionally. The grey arrows across tiers linking life stages represent transitional habitat attributes.

Landscape Attributes: Erodible Sediment Supply, Geology & Geomorphology, Vegetation, Proximity to Ocean, Proximity to Discharges, Proximity to Diversions

#### **Egg Mortality Model**

Egg and juvenile mortality can be estimated using a dynamic simulation framework developed by Cramer Fish Science (CFS 2010) to estimate juvenile WRCS production. Relationships for daily mortality of incubating eggs and rearing juveniles (Bartholow and Heasley 2006) are parameterized with results from temperature mortality studies undertaken by USFWS (1999). Carcass data from 2007-2013 were used to model average spawning time, in which the date of egg deposition was shifted 14 days before a carcass was observed (K. Niemela, pers comm in CFS 2010). Thus, daily cohorts of incubating eggs experience the observed temperature and flow conditions. The model used observed daily flows measured at Freeport during WY 2014 and temperatures from the May 2015 temperature management plan (USBR 2015a) to estimate egg survival and egg to fry survival. The model runs on a daily time step, and a mean proportional mortality of the incubating eggs is estimated from the daily water temperature using a polynomial daily mortality relationship. A mean mortality of rearing juveniles is predicted from the daily water temperature using an exponential relationship. The model was run for 1000 iterations and the predicted mean survivals are reported for egg and fry life stages. This prediction is compared to predictions from the WY 2014 temperature management plan (USBR 2014).

There remains uncertainty with the results from this model of egg and egg-to-fry mortality. In 2014, the observed temperature difference between Keswick and Clear Creek was 1.3°F, which is not observed in the modeled results of Clear Creek and Keswick temperatures. Additionally, modeled egg and egg-to-fry mortality has never been as high as estimates of mortality based on observed juvenile production at Red Bluff Diversion Dam. It is not assumed that all mortality of these life stages is directly linked to temperature mortality, and Reclamation (2105b) suggested that the monitoring strategy consider indirect effects, potentially linked to temperature (such as increased predation mortality, increase disease mortality, and increased stranding mortality) to understand multiple stressors of the drought mediated by temperature. Additionally, there is uncertainty due to the potential for actual operations during late summer deviating from the temperature management plan if actual storage and temperature conditions.

#### DSM2 Model

To model the Delta flows, water levels, and salinity, Delta models such as DSM2 need boundary inflows, exports, diversions, consumptive use diversions and returns, water levels, and salinity. For inflows to and exports from the Delta, the models use forecasted flows extracted from the Delta Coordinated Operations (DCO) studies that DWR's Division of Operation and Maintenance (O&M) and USBR conducts to determine State Water Project and Central Valley Project

allocations. DCO studies incorporate hydrology data, contractor delivery requests, and regulatory and court restrictions on exports<sup>1</sup>. The DCO allocation forecasts that were used for this analysis assumed a 90% hydrology. This forecast, which included the West False River Barrier, was compared to scenarios of meeting D1641 without modifications after the expiration of the current order and augmented Sacramento River flow as-needed at the expense of upstream storage, cold water pool and contract quantities (Table 1, Table 2). Scenarios of the 90% forecast with and without the West False River Emergency Drought Barrier (EBD) were also conducted for EC and flow at compliance points throughout the Delta (Table 1, Table 3). Projected salinity and flow patterns should be considered to reflect the relative influence of the proposed modifications, rather than as accurate predictions. A 90% hydrology is one that assumes, based on historical statistics, only one in ten years would be drier than this forecast. The models also use observed historical data up until the forecast period begins.

			1	April 90% 🛛	01641			
	Sacramento River (cfs)	San Joaquin River (cfs)	East Side Flow (cfs)	DCU (cfs)	CVP (cfs)	CCFB(cfs)	CCWD (cfs)	North Bay (cfs)
May-15	6,584	309	179	2,163	537	211	65	96
Jun-15	8,315	319	185	3,682	555	202	67	25
Jul-15	8,822	260	179	4,341	537	65	65	55
Aug-15	8,023	309	179	3,772	537	65	65	16
Sep-15	8,219	387	185	2,471	2,403	50	67	8
Oct-15	6,582	244	210	1,447	748	374	65	7
Nov-15	7,533	957	260	756	1,091	755	67	2
			April 90%	% with TUC	P with 1 E	DB		
	Sacramento River (cfs)	San Joaquin River (cfs)	East Side Flow (cfs)	DCU (cfs)	CVP (cfs)	CCFB (cfs)	CCWD (cfs)	North Bay (cfs)
May-15	6,586	309	179	2,163	537	211	65	96
Jun-15	8,029	319	185	3,682	555	202	67	25
Jul-15	7,626	260	179	4,341	537	65	65	55
Aug-15	6,970	309	179	3,772	537	65	65	16
Sep-15	7,429	387	185	2,471	2,403	50	67	8
Oct-15	6,620	244	210	1,447	748	374	65	7
Nov-15	7,533	957	260	756	1,091	755	67	2
Co	mparison o	f ''April 909	% with TUC	CP + D1641 minus form	-	ril 90% wit	h TUCP'' ((	he later
	Sacramento River (cfs)	San Joaquin River (cfs)	East Side Flow (cfs)	DCU (cfs)	CVP (cfs)	CCFB(cfs)	CCWD (cfs)	North Bay (cfs)
May-15	2	0	0	0	0	0	0	0
Jun-15	(286)	0	0	0	0	0	0	0
Jul-15	(1,196)	0	0	0	0	0	0	0
Aug-15	(1,053)	0	0	0	0	0	0	0
Sep-15	(791)	0	0	0	0	0	0	0
Oct-15	37	0	0	0	0	0	0	0
Nov-15	0	0	0	0	0	0	0	0

 Table 1. Modeled conditions for DSM2 modeling. Red numbers in parentheses represent negative values.

<sup>&</sup>lt;sup>1 1</sup> As noted in the Project Description, Reclamation is not requesting a modification to the October Vernalis flow requirement per D-1641 at this time, so that action is not being evaluated in this document. A October fall pulse flow was not included in the modeling (both baseline and proposed action scenarios). A baseline flow of 1,000 cfs will be used to evaluate any modification to the October Vernalis flow requirement, if that modification is deemed necessary based on late-summer New Melones storage.

Tradin	Daily Average flow	Daily average EC D-1641 v. 1 Barrier		
Location	D-1641 v. 1 Barrier			
Jersey Point	1 barrier has smaller max and min daily flows (few 100 cfs difference)	1 barrier has greater EC (>500 umhos/cm difference)		
Antioch	1 barrier has smaller max and min daily flows (few 100 cfs difference)	1 barrier has greater EC (>500 umhos/cm difference)		
Rio Vista	1 barrier has smaller max flow and greater min flow (few to many 100 cfs difference)	1 barrier has greater EC (few 100 umhos/cm difference)		
Old and Middle River	1 barrier has smaller max and min daily flows (~100 cfs difference)	1 barrier has greater EC (>500 umhos/cm difference)		
Emmaton	1 barrier has smaller max flow and greater min flow (few to many 100 cfs difference)	1 barrier has greater EC (>500 umhos/cm difference)		
Collinsville	1 barrier has smaller max flow and greater min flow (few to many 100 cfs difference)	1 barrier has greater EC (~1,000 umhos/cm difference)		
Cache Slough near Ryer Island	1 barrier does not change max flow and greater min flow (few 100 cfs difference)	1 barrier has greater EC (<100 umhos/cm difference)		
Vernalis	1 barrier does not change max and min flow	1 barrier does not change EC		
Barker Slough (NBA Pumping)	N/A	1 barrier has greater EC (<50 umhos/cm difference)		
Three Mile Slough	N/A	1 barrier has greater EC (>500 umhos/cm difference)		
Rock Slough (CCWD Pumping)	N/A	1 barrier has lower EC for half of operational period, then higher EC for second half (<100umhos/cm difference)		
Prisoners Point	N/A	1 barrier has greater EC (~100 umhos/cm difference)		

## Table 2. Daily average flow and EC at compliance locations throughout the Delta for D-1641 and with 1 barrier DSM2 and DSM2-QUAL modeling.

## Table 3. Daily average flow and EC at compliance locations throughout the Delta for the with and without 1 barrier DSM2 and DSM2 QUAL modeling.

Terretter	Daily Average flow	Daily average EC		
Location	No barrier v. 1 barrier	No barrier v. 1 barrier		
Jersey Point	1 barrier has smaller max and min daily flows (few 100 cfs difference)	1 barrier does not change EC consistently		
Antioch	1 barrier has smaller max and min daily flows (few 100 cfs difference)	1 barrier consistently lower EC (~100 umhos/cm)		
Rio Vista	1 barrier has smaller max flow and greater min flow (~100 cfs difference)	1 barrier consistently greater EC (~100 umhos/cm)		
Old and Middle River	1 barrier has smaller max and min daily flows (<100 cfs difference)	Not completed		
Emmaton	1 barrier does not change max flow and smaller min flow (~100cfs difference)	1 barrier consistently lower EC (~100 umhos/cm)		
Collinsville	1barrier has smaller max flow and greater min flow (~100 cfs difference)	1 barrier consistently lower EC (~100 umhos/cm)		
Cache Slough near Ryer Island	1 barrier has greater max flow and min flow (~100cfs difference)	1 barrier consistently greater EC (<50 umhos/cm)		
Vernalis	1 barrier does not change max and min flow	1 barrier does not change EC		
Barker Slough (NBA Pumping)	N/A	1 barrier consistently lower EC (~200 umhos/cm)		
Three Mile Slough	N/A	1 barrier consistently greater EC (<100 umhos/cm)		
Rock Slough (CCWD Pumping)	N/A	1 barrier consistently lower EC (>200 umhos/cm)		
Prisoners Point	N/A	1 barrier consistently lower EC (<100 umhos/cm)		

### Biological Review of Winter-run Chinook Salmon

#### **Updated Status of Winter-run Chinook Salmon**

An updated status of Winter-run Chinook Salmon through April 21 is welldescribed in the Emergency Drought Barrier Aquatic Biological Assessment (DWR 2015, Environmental Baseline section). Based on daily monitoring data through May 5, 2015 the Delta Operation for Salmonids and Sturgeon (DOSS) work team believes that few (<1%) juvenile Brood Year 2014 Winter-run Chinook salmon remain upstream of or in the Delta and the majority (>99%) have migrated out of the Delta<sup>2</sup>. No salvage of juvenile Winter-run Chinook Salmon has occurred since March 31, 2015. The Sacramento River Temperature Task Group is monitoring the results of California Department of Fish and Wildlife winter-run Chinook carcass surveys. Historic information suggests less that 10% of carcasses are observed by the end of May based on data collected between 2003-2014, with a substantial increase in carcasses during the first three weeks of June (Figure 2). Spawning has started later during the last four years compared to previous survey years.

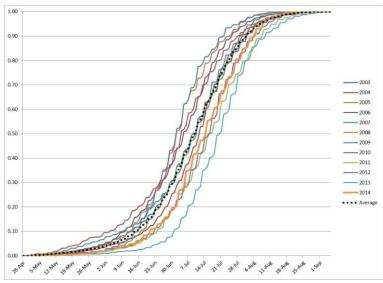


Figure 2. Temporal distribution of Winter run Chinook Salmon carcass survey between 2003 and 2014. Carcass recovery may be assumer to occur 2 weeks following spawning (K. Niemala in CFS 2009)

http://www.westcoast.fisheries.noaa.gov/central\_valley/water\_operations/ocapwy2015.html

<sup>&</sup>lt;sup>2 2</sup> May 5, 2015 DOSS notes available at:

# Effects of Project Description on Winter-run Chinook Salmon

Descri	ption Period and E	xposure to rotentia	al Effects	
Winter-run				
Chinook				
Salmon Life	Life Stage	Tributary	Delta Habitat	Facility Loss
Stage	Present	Habitat Effect	Effect	Effect
Egg/Alevin	This life stage	will be present in th	ne Sacramento River	r May through
	_	September	for BY 15.	
Sacramento R	Yes	Yes	N/A	N/A
Juvenile	This life stage will	be present in the Sa	cramento during Au	igust to November
	for BY 15, and p	otentially present in	the Delta in Octobe	er and November
Sacramento R	Yes	Yes	N/A	N/A
Delta	Potentially	N/A	No	No
Adults	This life stage	will be present in the	he Sacramento Rive	r through July
Sacramento R	Yes	Yes	N/A	N/A

Table 4: Presence of Winter run Chinook Salmon During the ProjectDescription Period and Exposure to Potential Effects

#### Proposed Upstream Tributary Operations- July Through November

Winter-run Chinook salmon adults, eggs, and juveniles will be affected by the proposed operations (Table 4). CDFW and USFWS will conduct regular carcass surveys and aerial redd surveys during the summer 2015. Surveys will be conducted in close proximity to spawning areas and will enable an assessment of egg and alevin survival. CDFW and NMFS have monitoring and research studies planned to document and describe water quality around redds more accurately. A recent review of WY 2014 drought monitoring suggested monitoring of disease and pathogen during period of suboptimal water quality (Reclamation 2015c) would provide additional information to managers about undocumented sources of mortality, which are not accounted for in the mortality modeling. These undocumented sources of mortality may be the mechanisms influencing negative bias in models used for evaluating egg and egg to fry mortality in Winter-run Chinook Salmon.

Discussions on fish distribution and temperature management will occur throughout the year in the Sacramento River Temperature Task Group to iteratively inform and update temperature control operations. Based on the April 2015 Preliminary Temperature Analysis, the Project Description's model run met a temperature target of 56°F, with a few exceedances, at the Sacramento River above Clear Creek location through October. Based on the uncertainty of observations of Sacramento River temperature at the Clear Creek location (in WY2014, observed temperature differences between Keswick and Clear Creek were 1.3°F greater than the model difference), more numerous exceedances of

56°F are predicted to be observed. This model run estimated the end of September lake volume below 56°F to be approximately 340 TAF. For comparison, the 2014 April 90% operational forecast's temperature model run predicted end of September to be approximately 150 TAF, suggesting this year's plan may result in later operation of the temperature control device's (TCD's) side gate, which decreases the risk associated with temperature control through the TCD (USBR 2015a). As mentioned in the Method section, the temperature mortality model appears to underpredict mortality of egg and fry. There is uncertainty if this is related to sources of mortality not directly estimated by the model, actual operations during late summer deviating from the temperature management plan, and actual storage and temperature conditions in Trinity and Shasta reservoirs deviating from the temperature management plan modeling, or some combination of these factors.

Proposed temperature and flow operations as part of NMFS RPA Action I.2.3.C were developed to achieve maximum use of the limited cold water reserves in Shasta, Whiskeytown, and Trinity reservoirs. The highest priority for cold water management will be to improve and maintain cold water temperatures in the upper Sacramento River for protection of early life stages of Winter-run Chinook Salmon. To evaluate the potential impact of this plan, the daily temperature data from the April 90% operational forecast temperature model run were used with a dynamic simulation model using observed spawn timing, temperature, and flow data to estimate temperature-related egg and juvenile mortality during incubation and rearing. Egg mortality was estimated to be 1%, which was the same as the WY 2014's prediction in the WY 2014 TUCP (USBR 2014). Egg to fry mortality was estimated to be 22%, which was 75% of the WY 2014 prediction in the WY 2014 TUCP (USBR 2014). There is uncertainty if this is related to sources of mortality not directly estimated by the model, actual operations during late summer deviating from the temperature management plan, actual storage and temperature conditions in Trinity and Shasta reservoirs deviating from conditions assumed in the temperature management plan, or some combination of these factors.

#### Proposed Delta Operations- July Through November

#### Modification of Net Delta Outflow Index

Based on the spatio-temporal distribution of Winter-run Chinook Salmon during July, there should not be an effect of the Project Description's modification of the Net Delta Outflow Index standard.

#### Modification of Rio Vista Flow Requirement

Based on the spatio-temporal distribution of Winter-run Chinook Salmon during September, there should not be an effect of the Project Description's modification of the Rio Vista Flow Requirement.

#### Modification of Western Delta Salinity Compliance Point

Based on the spatio-temporal distribution of Winter-run Chinook Salmon between July 1 and August 15, 2015 there should not be an effect of the Project Description's modification of Western Delta Salinity Compliance Point.

#### Modification of the Ripon Dissolved Oxygen Requirement

Based on the spatio-temporal distribution of Winter-run Chinook Salmon between July 1 and November 15, 2015 there should not be an effect of the Project Description's modification of Ripon Dissolved Oxygen Requirement.

#### **Extension of Water Transfer Window**

Juvenile Winter-run Chinook Salmon will be present in the Sacramento River and may be present in the Delta during October and November 2015 (Table 4). Juvenile Winter-run Chinook Salmon first migrate into the Delta during the Fall when river flows or turbidity increase rapidly. These physical stimuli lead to Winter-run Chinook Salmon abandoning rearing below natal areas and increase migrating until turbidity or flows decrease. The volume and rate of releases as part of the Water Transfer are not expected to result in flow or turbidity signals that will stimulate migration. However, the extension of the water transfer window is proposed into the Fall period when the likelihood of these physical stimuli occurring increases. The Project Description will utilize existing monitoring alerts and triggers identified in NMFS BiOp Actions IV.1.1, IV.1.2 and IV.3 (NMFS 2009) to reduce or suspend conveyance of transfer water while juvenile Winter-run Chinook Salmon are migrating to maintain protection of fish from potential effects of Interior Delta entrainment. Thus, the proposed activity is predicted not to measurably change the exposure of the population or likelihood of fish protection actions during the Project Description's period.

#### West False River Emergency Drought Barrier Operation

Based on the spatial distribution of adult, egg, and juvenile Winter- run Chinook Salmon, the presence of the West False River Emergency Drought Barrier operation should not have impacts on the species between July 1 and October 1, 2015. Critical habitat for Sacramento River winter-run Chinook Salmon in the Delta is limited to the Sacramento River and therefore does not include the EDB site footprint.

### Biological Review of Spring-run Chinook Salmon

#### **Updated Status of Spring-run Chinook Salmon**

An updated status of Spring-run Chinook Salmon through April 21 is welldescribed in the Emergency Drought Barrier Aquatic Biological Assessment (DWR 2015, Environmental Baseline section). Based on daily monitoring data through May 5, 2015 the DOSS work team believes that a minority (20%) of young-of-year Brood Year 2014 Spring-run Chinook Salmon remain upstream of or in the Delta and the majority (80%) have migrated out of the Delta<sup>3</sup>. DOSS believes that more than 99% of BY 2013 yearling Spring-run Chinook Salmon have migrated out of the Delta. Spring-run sized juvenile Chinook have been salvaged every week since the week of March 30, 2015.

# Effects of Project Description on Spring-run Chinook Salmon

Spring run Life Stage Tributory Delte Decion Facility L						
Spring-run	Life Stage	Tributary	Delta Region	Facility Loss		
Chinook	Present	Habitat Effect	Effect	Effect		
Salmon Life						
Stage						
Egg	This life sta	ige will be present	t in the Sacramer	nto River in		
		September a	nd October			
Sacramento R	Yes	Yes	N/A	N/A		
Clear Creek	Yes	Yes	N/A	N/A		
Juvenile	This life stage will be present in the Sacramento River and Clear					
	Creek during late October and November					
Sacramento R	Yes	Yes	No	N/A		
Clear Creek	Yes	Yes	No	N/A		
Adults	This life stage will be present in the Sacramento River between					
		July and S	eptember			
Sacramento R	Yes	No	N/A	N/A		
Clear C	Yes	Yes	N/A	N/A		
Stanislaus R	Yes	No	N/A	N/A		

 Table 5: Presence of Spring run Chinook Salmon During the Project

 Description Period and Exposure to Potential Effects

<sup>&</sup>lt;sup>3 3</sup> May 5, 2015 DOSS notes available at:

http://www.westcoast.fisheries.noaa.gov/central\_valley/water\_operations/ocapwy2015.html

#### Proposed Upstream Tributary Operations- July Through November

#### Sacramento River

Spring-run Chinook salmon adults, eggs, and juveniles will be affected by the proposed operations on the Sacramento River (Table 5). CDFW and USFWS will conduct regular carcass surveys and aerial redd surveys during the summer 2015. Surveys will be conducted in close proximity to Spring-run spawning areas and will enable an assessment of adult prespawn, egg and alevin survival in the expected stressful water temperatures. CDFW and NMFS have monitoring and research studies planned to document and describe these effects more accurately on Winter run Chinook, which may be insightful regarding potential impacts to Spring-run Chinook Salmon in WY 2015.

Discussions on fish distribution and temperature management will occur throughout the year in the Sacramento River Temperature Task Group to iteratively inform and update temperature control operations. Temperature plan submittals to NMFS will be made according to what is laid out in RPA Action I.2.4- May 14 Through October Keswick Release Schedule (Summer Action). Based on the April 2015 Preliminary Temperature Analysis, the Project Description's model run met a temperature target of 56°F, with a few exceedances, at the Sacramento River above Clear Creek location through October. This model run estimated the end of September lake volume below 56°F to be approximately 340 TAF. For comparison, the 2014 April 90% operational forecast's temperature model run predicted end of September to be approximately 150 TAF, suggesting this year's plan may result in later operation of the temperature control device's side gate, which decreases the risk associated with temperature control through the TCD (USBR 2015c). As mentioned in the Method section, the temperature mortality model appears to underpredict mortality of egg and fry. There is uncertainty if this is related to sources of mortality not directly estimated by the model, actual operations during late summer deviating from the temperature management plan, actual storage and temperature conditions in Trinity and Shasta reservoirs deviating from conditions assumed in the temperature management plan, or some combination of these factors.

Proposed temperature and flow operations as part of NMFS RPA Action I.2.3.C were developed to achieve maximum use of the limited cold water reserves in Shasta, Whiskeytown, and Trinity reservoirs. Forecasted releases during July through November 2015 have been proposed that considers operating for necessary cold water temperature in the Sacramento River for Spring-run Chinook egg and fry survival. In support of these cold water needs into the Fall, the Project Description includes Reclamation bypassing power penstocks at times this year if such operation will help access remaining cold water pool or would help preserve

cold water if blending with warmer water early in the season is appropriate to meet overall CVP obligations.

#### Clear Creek

Spring-run Chinook salmon adults, eggs, and juveniles will be affected by the proposed operations on the Sacramento River (Table 5). USFWS will conduct Spring-run Chinook Salmon adult spawner surveys during the summer 2015. Surveys will be conducted and potentially enable an assessment of adult prespawn mortality in the expected stressful water temperatures. CDFW and NMFS have monitoring and research studies planned to document and describe these effects more accurately. A recent review of WY 2014 drought monitoring suggested monitoring of disease and pathogen during period of suboptimal water quality (Reclamation 2015c) would provide additional information to managers about temperature's effect on early life stages of Spring-run Chinook Salmon.

Based on the April 2015 Preliminary Temperature Analysis, the Project Description's model run does not meet an Igo temperature compliance location or temperature target for the duration described in NMFS RPA Action I.1.4. In this temperature model run, the 60°F at Igo target between July 1 and September 15 is exceeded on 20% of these days in comparison to 18% of these modeled data in the WY 2014 April 90% operational forecast's temperature model run. Between September 16 and October 31, the 56°F at Igo is exceeded 100% of these days in comparison to 76% of these modeled data in the WY 2014 April 90% operational forecast's temperature model run. These results suggest substantial egg and egg-to fry mortality for Spring-run Chinook Salmon in Clear Creek due to an inability to maintain fall coldwater temperatures in Clear Creek.

#### Proposed Delta Operations- July Through November

#### Modification of Rio Vista Flow Requirement

Based on the spatio-temporal distribution of adult Spring-run Chinook Salmon during July, there should not be an effect of the Project Description's modification of the Net Delta Outflow Index standard.

#### Modification of Western Delta Salinity Compliance Point

Based on the spatio-temporal distribution of Spring-run Chinook Salmon adults and eggs during September, there should not be an effect of the Project Description's modification of the Rio Vista Flow Requirement.

#### Modification of Western Delta Salinity Compliance Point

Based on the spatio-temporal distribution of adult Winter- run Chinook Salmon between July 1 and August 15, 2015 there should not be an effect of the Project Description's modification of Western Delta Salinity Compliance Point.

#### Modification of the Ripon Dissolved Oxygen Requirement

Spring-running Chinook Salmon adults have been observed at the weir on the Stanislaus River, and in deep pools upstream of Knights Ferry (RM 55) in spring and summer. The Project Description's modification of the Ripon dissolved oxygen (DO) requirement from 7.0 mg/L to 5.0 mg/L is expected to reduce the extent of the river in which dissolved oxygen is at or above 7.0 mg/L. No DO gage data is available upstream of Ripon (RM 9), so it is not known how a 5 mg/L target at Ripon translates to the downstream extent of DO of 7.0 mg/L or greater. Temperatures are expected to be unsuitable for any holding adult spring-running Chinook Salmon downstream of Orange Blossom (RM 46) during the summer of WY 2015, so a contraction of suitable DO conditions upstream of Ripon (RM 9) may not impact spring-running Chinook adults in holding habitats further upstream where temperatures are cooler and dissolved oxygen levels are expected to remain at suitable levels.

#### **Extension of Water Transfer Window**

Juvenile Spring-run Chinook Salmon may be present in the Sacramento River during late October and November 2015. Young of the Year Brood Year 2015 and yearling Brood Year 2014 Spring-run Chinook will migrate into the Delta during Fall 2015 when river flows or turbidity increase rapidly and/or temperatures decrease. These physical stimuli lead to Spring-run Chinook Salmon abandoning rearing in natal areas and increasing migratory behavior until turbidity or flows decrease. The volume and rate of releases as part of the water transfer proposed action will not change the likelihood of these physical stimuli being exceeded. The extension of the water transfer window is proposed into the Fall period when the likelihood of these physical stimuli occurring increases. Thus, the Project Description will utilize existing monitoring alerts and triggers for Spring-run Chinook Salmon identified in NMFS BiOp Action IV.1.1, IV.1.2 and IV.3 (NMFS 2009). Use of these monitoring alerts and triggers to reduce or suspend conveyance of transfer water while juvenile Spring-run Chinook Salmon are migrating will maintain protection of fish from potential effects of Interior Delta entrainment. Thus, the proposed activity is predicted not to change the exposure of the population or likelihood of fish protection actions during the Project Description's period.

#### West False River Emergency Drought Barrier Operation

Based on the spatio-temporal distribution of adult, egg, and juvenile Spring-run Chinook Salmon, the presence of the West False River Emergency Drought Barrier should not have impacts on the species between approximately July 1 and October 1 2015. Impacts to critical habitat after May 1 as part of construction and as late as November 15 as part of deconstruction of the EDB are described in DWR (2015), and are being concurrently evaluated through a separate consultation process. Critical habitat for Spring-run Chinook Salmon in the Delta includes estuarine areas free of migratory obstructions, and the EDB is an

obstruction. These areas support juvenile and adult physiological transitions with suitable water quality, quantity and salinity. The EDB will modify salinity conditions while it is present, but salinity conditions will return to baseline conditions prior to a spatio-temporal overlap of adult and juvenile spring-run Chinook Salmon with the Barrier's action area of the Delta. Thus, operation of the EDB will not measurably effect juvenile or adult Spring-run Chinook Salmon physiological transitions.

### **Biological Review of Green Sturgeon**

#### **Updated Status of Green Sturgeon**

Yes

Yes

Yes

No

An updated status of green sturgeon through April 21 is well-described in the Emergency Drought Barrier Aquatic Biological Assessment (DWR 2015, Environmental Baseline section).

#### Effects of Project Description on Green Sturgeon

and Exposure to Potential Effects							
Green	Life Stage Tributary Delta Region Facility Loss						
Sturgeon Life	Present	Habitat Effect	Effect	Effect			
Stage							
Egg	This life stage will be present in the Sacramento River in early						
	July.						

Yes

Yes

N/A

N/A

This life stage will be present in the Sacramento River and Delta in July through November.

This life stage will be present in the Bay, not in the Delta.

This life stage will be present in the Sacramento River and Delta

N/A

N/A

No

No

N/A

N/A

No

No

Table 6: Presence of Green Sturgeon During the Project Description Period	
and Exposure to Potential Effects	

# July through November.RiverYesNoN/ADeltaYesN/ANo

#### Proposed Upstream Tributary Operations- July Through November

#### Sacramento River

Sacramento R

Sacramento R

Delta

Delta

Adults

**Subadults** 

Juvenile

Green sturgeon eggs, juveniles, and adults will be in Sacramento River during the project description's period (Table 6). Proposed temperature and flow operations as part of NMFS RPA Action I.2.3.C were developed to achieve maximum use of the limited cold water reserves in Shasta, Whiskeytown, and Trinity reservoirs during the remainder of WY 2015 and early WY 2016. Forecasted releases during July through November 2015 have been proposed to prioritize use of the cold water reserve for protection of early life stages of Winter run Chinook Salmon. These cold water temperatures are likely supportive of a greater length of river for

green sturgeon spawning, egg incubation, and juvenile rearing between July 1 and November 30.

#### Proposed Delta Operations- July Through November

#### Modification of Rio Vista Flow Requirement

Based on the spatio-temporal distribution of green sturgeon during July, there should not be an effect of the Project Description's modification of the Net Delta Outflow Index standard.

#### Modification of Western Delta Salinity Compliance Point

Based on the spatio-temporal distribution of green sturgeon during September, there should not be an effect of the Project Description's modification of the Rio Vista Flow Requirement.

#### Modification of Western Delta Salinity Compliance Point

Based on the spatio-temporal distribution of green sturgeon between July 1 and August 15, 2015 there should not be an effect of the Project Description's modification of Western Delta Salinity Compliance Point.

#### Modification of the Ripon Dissolved Oxygen Requirement

Because green sturgeon are not expected to be present in the Stanislaus River, there should not be an effect of the Project Description's modification of the Ripon Dissolved Oxygen Requirement.

#### West False River Emergency Drought Barrier Operation

Based on the spatio-temporal distribution of juvenile and adult green sturgeon, these lifestages may be in the Emergency Drought Barrier action area (DWR 2015) during its presence between approximately July 1 and October 1 2015. Impacts to critical habitat after May 1 as part of construction and as late as November 15 as part of deconstruction of the EDB are described in DWR (2015), and are being concurrently evaluated through a separate consultation process. Juvenile green sturgeon live in the freshwater Bay-Delta during the summer and fall, and adult green sturgeon may outmigrate during the summer back to San Francisco Bay. Critical habitat for the Southern DPS of North American green sturgeon includes the estuarine waters of the Delta, which contain the following PCEs: food resources, water flow, water quality, migratory corridors, water depth, and sediment quality.

The EDB will reduce the connectivity of green sturgeon freshwater habitats, but should not limit the foraging or rearing of juvenile or adult green sturgeon in the Delta. Little is known about the rearing habitats of green sturgeon in the Delta, but historic data found these juvenile green sturgeon along the San Joaquin River (Ratdke 1966). The extent to which habitat in the Barrier action area is a migratory corridor is unknown, but the main migratory corridor for adult green sturgeon appears to be between the Sacramento River spawning area and western Delta adult rearing/foraging habitats (Israel et al. 2010). If green sturgeon utilize

West False River for migration during the summer, it may cause delay in passage into or out of the South Delta.

### **Biological Review of Central Valley Steelhead**

#### **Updated Status of Central Valley Steelhead**

An updated status of steelhead through April 21 is well-described in the Emergency Drought Barrier Aquatic Biological Assessment (DWR 2015, Environmental Baseline section). Based on daily monitoring data through May 5, 2015 the DOSS workteam believes that a minority (10-15%) of San Joaquin River juvenile steelhead remain the Delta and the majority (80-85%) have migrated out of the Delta<sup>4</sup>. Due to limited catch data, DOSS did not estimate the current distribution of Sacramento River steelhead. Wild juvenile Central Valley Steelhead were salvaged in November, February, and mid to late April.

# Effects of Project Description on Central Valley Steelhead

Period and Exposure to Potential Effects					
Steelhead Life	Life Stage	Tributary	<b>Delta Region</b>	Facility Loss	
Stage	Present	Habitat Effect	Effect	Effect	
Egg	This life stage is not present in the Sacramento River and San Joaquin River				
		during July thro	ugh November.		
Sacramento R	No	N/A	N/A	N/A	
and tributaries					
San Joaquin R	No	N/A	N/A	N/A	
and Stanislaus R					
Juvenile	This life stage will be present in the Sacramento River and San Joaquin River				
	during July through November. Juveniles may be exiting the Delta in July				
		and No	vember		
Sacramento R	Yes	No Change	N/A	N/A	
and tributaries					
San Joaquin R	Yes	No	N/A	N/A	
and Stanislaus R					
Delta	Yes	N/A	No	No	
Adults	This life stage will be present in the Sacramento and San Joaquin Rivers and				

 Table 7: Presence of Central Valley Steelhead During the Project Description

 Period and Exposure to Potential Effects

<sup>&</sup>lt;sup>4 4</sup> May 5, 2015 DOSS notes available at:

http://www.westcoast.fisheries.noaa.gov/central\_valley/water\_operations/ocapwy2015.html

	Delta during July through November			
Sacramento R	Yes	No	N/A	N/A
and tributaries				
San Joaquin R	Yes	No	N/A	N/A
and Stanislaus R				

#### Proposed Upstream Tributary Operations- July Through November

#### American River

Juvenile and adult steelhead may be in the American River between July and November (Table 7). Based on the April 2015 Preliminary Temperature Analysis on the American River, the Project Description's iCPMM model run could maintain temperatures targeting 72°F upstream of Watt Avenue. This temperature is likely to make meeting 68°F at Watt Avenue unattainable for a portion of the period between May 15 and October 1 per NMFS RPA Action II.2. Juvenile steelhead are present in the American River year round. Over-summer rearing habitat for these fish may be reduced due to temperatures greater than 68°F in a portion of the rearing habitat. Adult steelhead enter the river in November. Key biological responses during the adult life stage such as survival and egg maturation are not predicted to be affected by the Project Description's temperature operation.

#### Proposed Delta Operations- July Through November

#### Modification of Rio Vista Flow Requirement

Based on the spatio-temporal distribution of steelhead during July, there should not be an effect of the Project Description's modification of the Net Delta Outflow Index standard.

#### Modification of Western Delta Salinity Compliance Point

Based on the spatio-temporal distribution of steelhead during September, there should not be an effect of the Project Description's modification of the Rio Vista Flow Requirement.

#### Modification of Western Delta Salinity Compliance Point

Based on the spatio-temporal distribution of steelhead between July 1 and August 15, 2015 there should not be an effect of the Project Description's modification of Western Delta Salinity Compliance Point.

#### Modification of the Ripon Dissolved Oxygen Requirement

During the summer, *O. mykiss* juvenile and adults are likely to be present primarily above Orange Blossom (RM 46). Based on Caswell Trap (RM 9) monitoring. *O. mykiss* have been observed in the lower Stanislaus River as late as the end of June (USBR 2015d). The Project Description's modification of the Ripon dissolved oxygen requirement from 7.0 mg/L to 5.0 mg/L is expected to reduce the extent of the river in which dissolved oxygen is at or above 7.0 mg/L.

Oxygen distress can occur in salmonids at DO concentrations less than 6.5 mg/L causing reduced swimming ability and growth (Carter 2005). No DO gage data is available upstream of Ripon, so it is not known how a 5 mg/L target at Ripon translates to the downstream extent of DO of 7.0 mg/L or higher. Temperatures at Ripon (RM 9) are expected to be unsuitable for rearing steelhead juveniles and adult steelhead during the summer of WY 2015, so contraction of suitable DO conditions may not impact juvenile or adult steelhead if they are holding farther upstream where temperatures are cooler and dissolved oxygen is expected to be higher.

#### West False River Emergency Drought Barrier Operation

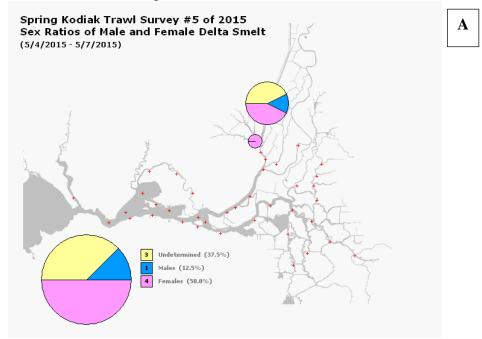
Based on the historical spatio-temporal distribution of adult Central Valley steelhead, adult lifestage may be in the EDB action area during its presence between approximately July 1 and October 1 2015. Impacts to critical habitat after May 1 as part of construction and as late as November 15 as part of deconstruction of the EDB are described in DWR (2015), and are being concurrently evaluated through a separate consultation process. Historically, adult steelhead migrated up the Sacramento River from July through October, and thus a significant proportion of upstream migrants could enter the Delta during the presence of the EDB. Historical information on upstream migration timing of San Joaquin River steelhead is lacking. Furthermore, contemporary timing and movement information for Sacramento and San Joaquin river adult steelhead upstream migrants is lacking.

Critical habitat for Central Valley steelhead in the Delta includes estuarine areas free of migratory obstructions. The EDB will reduce the connectivity of Central Valley steelhead migratory corridor habitat, however the EDB will be removed by mid-November before the majority (more than 90%) of juvenile Sacramento origin steelhead are expected to pass Knights Landing and migrate into the Delta (NMFS 2009). Less information is known about San Joaquin River steelhead, but juveniles appear to migrate between December and June, which is outside the time when the EDB will be present.

# Effects of Project Description on Delta Smelt

#### **Current Delta Smelt Distribution**

SKT #5 was in the field the week of May 4, 2015 and yielded presence of 4 adults in the Deep water shipping channel, three of which were females, and 3 juveniles (Figure 3A). One more pre-spawned female was caught in Cache Slough. One of the three females was reported to have reabsorbed her eggs, which is an indicator of spawning failure<sup>3</sup>. SKT #4 was in the field the week of April 6, 2015. A single ripe adult male was caught at station 719 (Figure 3B). A preliminary review (SWG notes 4/13/2015) of historical SKT data indicated that this is a record low catch for SKT #4. In the final week (March 30, 2015) of supplemental U.S. Fish and Wildlife Service sampling in the lower San Joaquin River (Jersey Point, Figure 4), which consisted of 15 trawls per day and concluded on March 31, 2015, catch of adult Delta Smelt declined precipitously to zero in the final month of sampling. This evidence suggests the majority of the adult population is outside the influence of the export facilities.



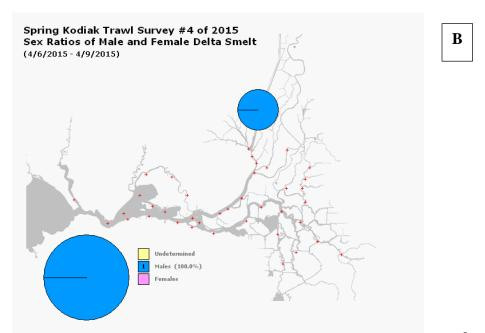


Figure 3. 2015 Spring Kodiak Trawl #5 (A) and #4 (B) Delta Smelt Catch<sup>5</sup>. Red crosses indicate surveyed stations with zero catch.

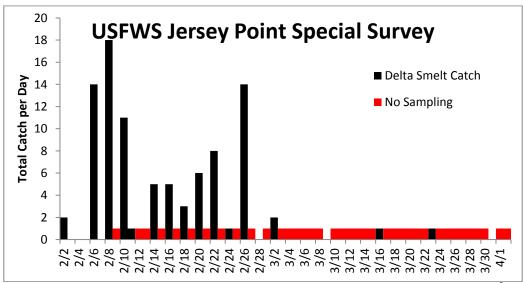


Figure 4. USFWS Jersey Point Special Sampling of adult Delta Smelt.<sup>6</sup>

No adult Delta Smelt have been observed in salvage since February 21, 2015, at the South Delta fish facilities, and low (n=1 at the SWP, n=3 at the CVP) levels of salvage of young-of-year Delta Smelt were reported on May 4, the first of the season. However, pre-screen loss and entrainment effects (e.g., predation) can occur despite lack of observed salvage at the facilities, and these effects are

<sup>&</sup>lt;sup>5</sup> Retrieved from <http://www.dfg.ca.gov/delta/projects.asp?ProjectID=SKT> on 4/22/15.

<sup>&</sup>lt;sup>6</sup> Data provided to Smelt Working Group.

difficult to detect and quantify. In addition, salvage operations at the CVP were sporadically impacted by high levels of debris and outages.

Delta Smelt spawning is likely to have peaked in March or April, with larvae detected in the Sacramento River system as of March 2-4 (Figure 5), and larvae detected in the lower San Joaquin River as of March 24-26 during the Smelt Larval Survey (Figure 6). A 20 mm survey, conducted March 30 – April 8, 2015, detected juvenile Delta Smelt in the San Joaquin River at Jersey Point (Figure 7), but subsequent two surveys reflected presence only in the deep water shipping channel in the vicinity of station 719 (Figure 8). Larvae and juveniles in the lower San Joaquin River are potentially susceptible to the effects of South Delta exports. Hatching may continue over the next couple of weeks, although the peak of the spawning season has likely passed. As water temperatures rise, larvae will start to recruit to juvenile size and may begin to disperse further throughout the system. The majority of members of the Smelt Working Group expect that larval and juvenile Delta Smelt may not be detected in salvage because numbers are so low as to be at detection levels of the larval surveys (Smelt Working Group-notes from 4/13/2015)<sup>7</sup>. A temperature off-ramp occurs when water temperatures at Clifton Court reach 25°C for three consecutive days (FWS BO 2008). This offramp typically occurs in late June, but given unseasonably warm April temperatures due to the ongoing drought, it is likely that this threshold will be met earlier in 2015 (an alternate, calendar based off ramp is June 30).

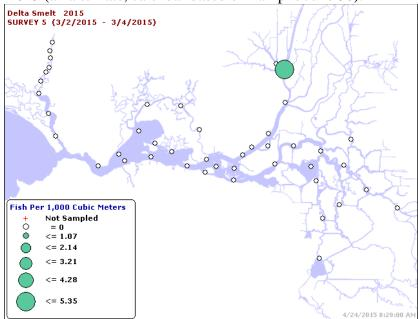


Figure 5. Smelt Larval Survey #5 larval Delta Smelt catch<sup>8</sup>.

<sup>&</sup>lt;sup>7</sup> Smelt Working Group notes, available on the internet at

<sup>&</sup>lt;http://www.fws.gov/sfbaydelta/documents/smelt\_working\_group/swg\_notes\_4\_13\_2015 .pdf>

<sup>&</sup>lt;sup>8</sup> Retrieved from <http://www.dfg.ca.gov/delta/projects.asp?ProjectID=SLS> on 4/22/15.

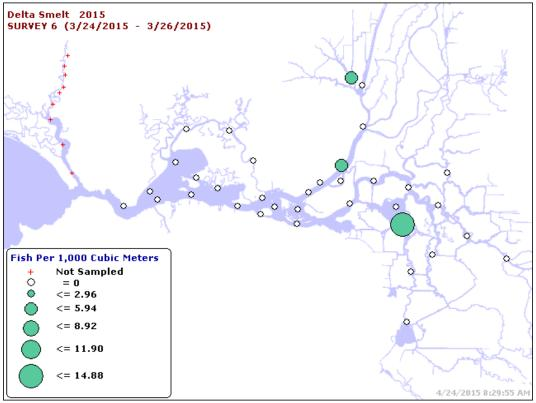
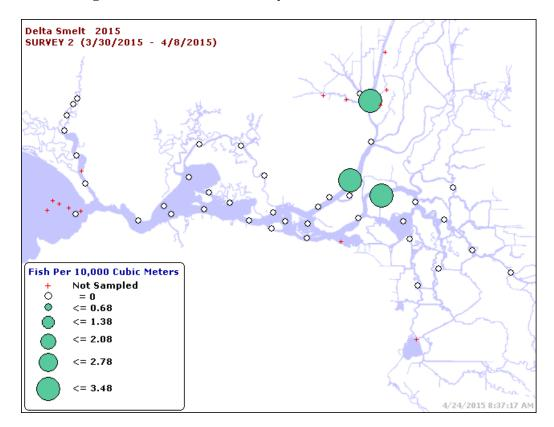


Figure 6. Smelt Larval Survey #6 larval Delta Smelt catch.



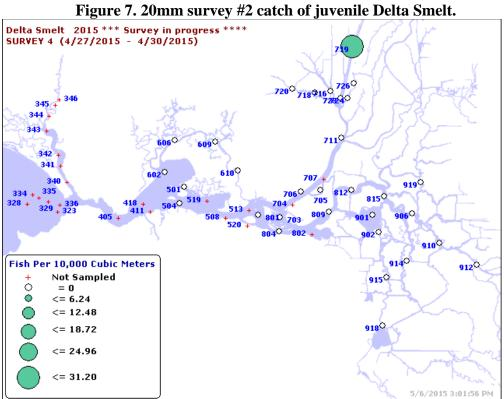


Figure 8. 20mm survey #4 catch of juvenile Delta Smelt reflected a nearly identical distribution as 20mm survey #3 (not shown).

#### Effects of Proposed Action Specific to Delta Smelt Designated Critical Habitat

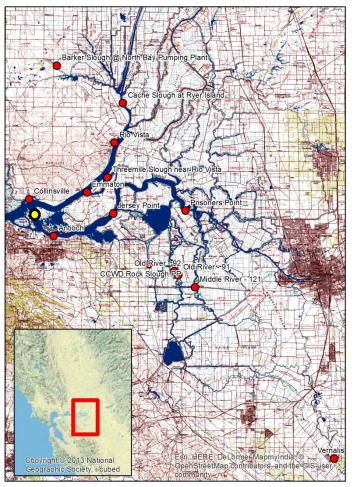


Figure 9. Modeled locations in the Delta (red) and the West False River Barrier (yellow).

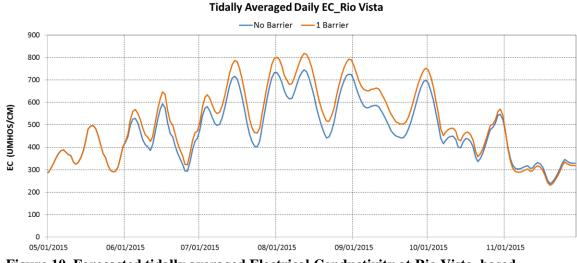


Figure 10. Forecasted tidally averaged Electrical Conductivity at Rio Vista, based on April 90% forecast from DSM2 models with and without the West False River Emergency Drought Barrier.

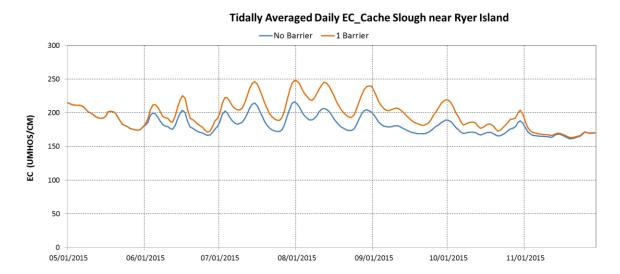


Figure 11. Forecasted tidally averaged Electrical Conductivity in Cache Slough near Ryer Island, based on April 90% forecast from DSM2 models with and without the West False River Emergency Drought Barrier.

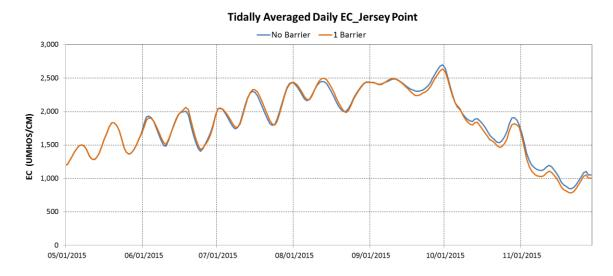


Figure 12. Forecasted tidally averaged Electrical Conductivity at Jersey Point, based on April 90% forecast from DSM2 models with and without the West False River Emergency Drought Barrier.

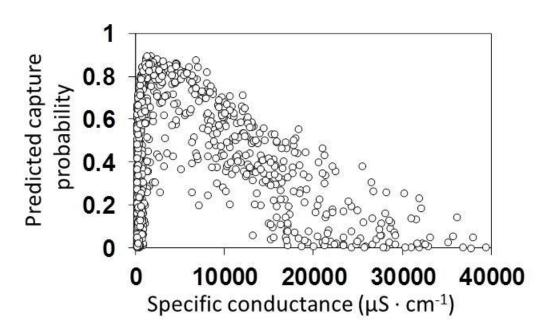


Figure 13. Predicted capture probability of Delta Smelt juveniles in 1974-2004 July Summer Townet Surveys from generalized additive modeling in relation to specific conductance (microSiemens cm<sup>-1</sup> [= micromhos cm<sup>-1</sup> ]) with scatter depicting variation caused by secchi depth and water temperature.<sup>9</sup>

<sup>&</sup>lt;sup>9</sup> Source: Nobriga et al. 2008.

DSM2 models indicate that installation of a barrier across West False River will result in elevated salinities up to approximately 100 micromhos per centimeter ( $\mu$ mhos cm<sup>-1</sup>) in the Sacramento River at Rio Vista (Figure 10) and to a lesser degree (~50  $\mu$ mhos cm<sup>-1</sup>) in the Cache Slough Complex (Figure 11). This effect was not evident in the lower San Joaquin River at Jersey Point (Figure 12) and appears to mainly be a result of increased tidal excursion. These differences are marginal in the context of the range of salinity in which Delta Smelt have been caught in the past (Nobriga et al, 2008; Figure 13). Similarly, the effects of a barrier on flows in the lower Sacramento River at Jersey Point (Figure 14) and Rio Vista (Figure 15) are minor relative to the tidal influence in those areas.

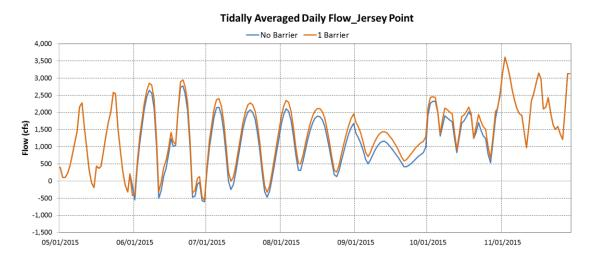


Figure 14. Forecasted tidally averaged flow at Jersey Point, based on April 90% forecast from DSM2 models with and without the West False River Emergency Drought Barrier.

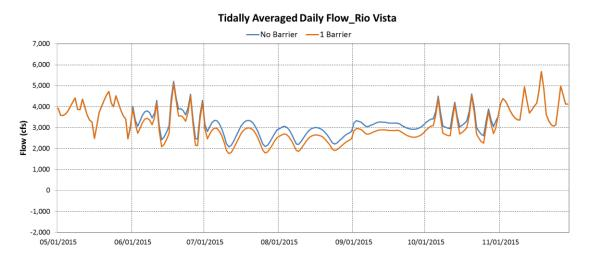


Figure 15. Forecasted tidally averaged flow at Rio Vista, based on April 90% forecast from DSM2 models with and without the West False River Emergency Drought Barrier.

Physical habitat and water quality would be affected by the proposed modifications. The upstream relocation of the Western Delta Salinity Standard from Emmaton to Three Mile Slough and reduction in outflows will result in salinity moving further upstream on the lower Sacramento and San Joaquin Rivers (Figures 16-21). Due to the potential for Sacramento River origin water to be transported through the Delta Cross Channel to the San Joaquin River, the upstream tidal excursion of higher salinity water is expected to be more pronounced on the Sacramento River than the San Joaquin River. For example, DSM2 modeling estimated that change in conductivity at Emmaton would be elevated by approximately 1000 micromhos per centimeter (µmhos cm<sup>-1</sup>) from July-November (Figure 21) whereas the difference at Prisoners Point in the lower San Joaquin is 100 µmhos cm<sup>-1</sup> over the same time period.

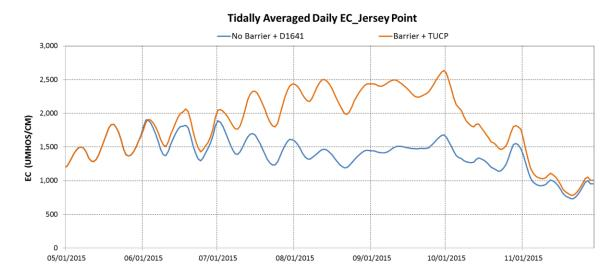


Figure 16. Forecasted tidally averaged Electrical Conductivity at Jersey Point, based on April 90% forecast from DSM2 models under TUCP conditions with the West False River Emergency Drought Barrier and without the barrier under D1641 compliance.

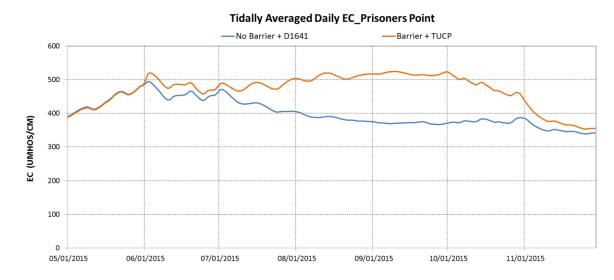


Figure 17. Forecasted tidally averaged Electrical Conductivity at Prisoners Point, based on April 90% forecast from DSM2 models under TUCP conditions with the West False River Emergency Drought Barrier and without the barrier under D1641 compliance.

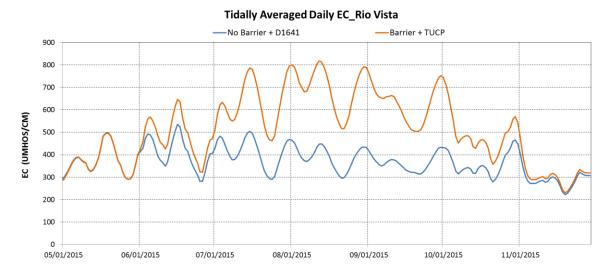


Figure 18. Forecasted tidally averaged Electrical Conductivity at Rio Vista, based on April 90% forecast from DSM2 models under TUCP conditions with the West False River Emergency Drought Barrier and without the barrier under D1641 compliance.

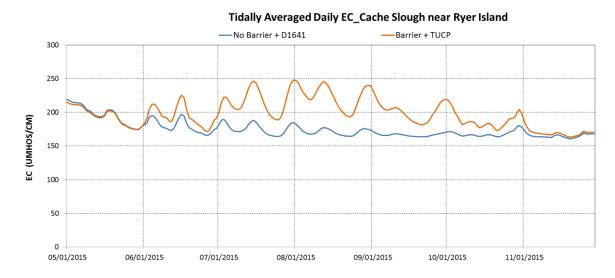


Figure 19. Forecasted tidally averaged Electrical Conductivity at Cache Slough, based on April 90% forecast from DSM2 models under TUCP conditions with the West False River Emergency Drought Barrier and without the barrier under D1641 compliance.

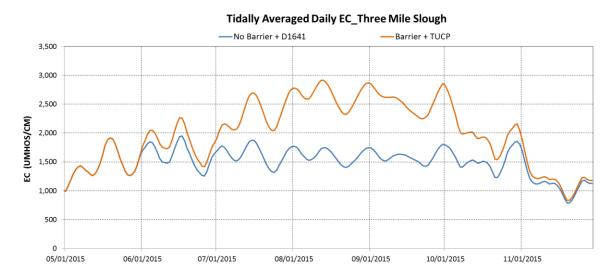
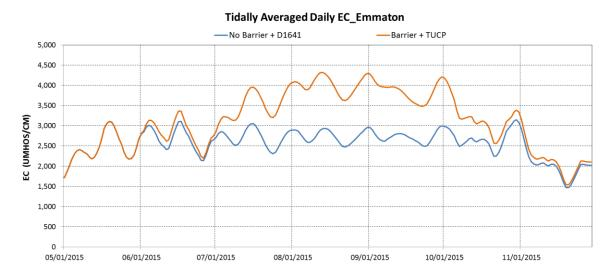
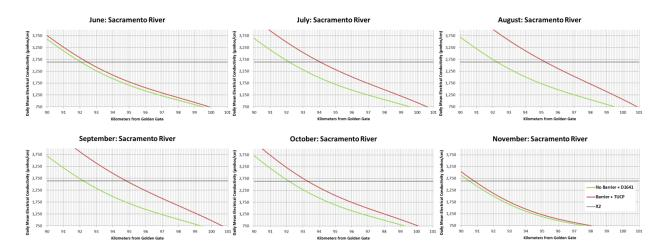


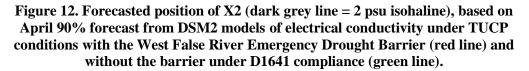
Figure 20. Forecasted tidally averaged Electrical Conductivity at Three Mile Slough, based on April 90% forecast from DSM2 models under TUCP conditions with the West False River Emergency Drought Barrier and without the barrier under D1641 compliance.



#### Figure 21. Forecasted tidally averaged Electrical Conductivity at Emmaton, based on April 90% forecast from DSM2 models under TUCP conditions with the West False River Emergency Drought Barrier and without the barrier under D1641 compliance.

This would cause an upstream relocation of X2, which is a specific point within the low salinity zone (LSZ) where the average daily salinity at the bottom of the water column is 2 psu (Jassby et al. 1995). By local convention X2 is described in terms of distance from the 2 psu isohaline to the Golden Gate Bridge. Ecologically, X2 serves as an indicator of habitat suitability for many San Francisco Estuary organisms and is associated with variance in abundance of diverse components of the ecosystem (Jassby et al. 1995). The LSZ expands and moves downstream when river flows into the estuary are high. Similarly, it contracts and moves upstream when river flows are low. During the past 40 years, monthly average X2 has varied from as far downstream as San Pablo Bay (45 km) to as far upstream as Rio Vista on the Sacramento River (95 km). At all times of year, the location of X2 influences both the area and quality of habitat available for Delta Smelt to successfully complete their life cycle. In general, Delta Smelt habitat quality and surface area are greater when X2 is located in Suisun Bay. Both habitat quality and quantity diminish the more frequently and further the LSZ moves upstream, toward the confluence of the Sacramento and San Joaquin rivers (Feyrer et al. 2007), thus further constraining the habitat for juvenile Delta Smelt closer to the upstream spawning areas in the lower Sacramento River, San Joaquin River, and the Cache Slough Complex/Sacramento Deep Water Ship Channel. DSM2 forecasts X2 towards the upstream end of the range in the Sacramento River between June and November, with greater differences between the D1641 baseline and the proposed action occurring between July and September (Figure 22).





Although these changes will reduce the quantity of available habitat, conductivity within this habitat will be within the range of salinity generally occupied by Delta Smelt during the summer and fall. Also as Sommer and Mejia (2013) noted, Delta Smelt are not confined to a narrow salinity range and occur from fresh water to relatively high salinity, even though the center of distribution is consistently associated with X2 (Sommer et al. 2011). Conductivity forecasts for Three Mile Slough (Figure 20) and locations upstream are within the range in which they have been encountered during the period modeled. Therefore we conclude that while changes in salinity in the lower Sacramento River are within the physiological tolerances of Delta Smelt, the proposed modifications may shift the Delta Smelt population upstream.

An upstream shift of Delta Smelt distribution on the Sacramento River will increase the potential for stochastic events to exacerbate mortality on the population (Feyrer et al. 2011). For example, water temperature increases during prolonged heat waves could pose risks to persistence of local populations. In general, summer temperatures are higher in landward channels (Wagner 2012), so reduced outflow associated with the proposed action (Figures 23-24) is expected to shift the distribution of Delta Smelt into these warmer regions.

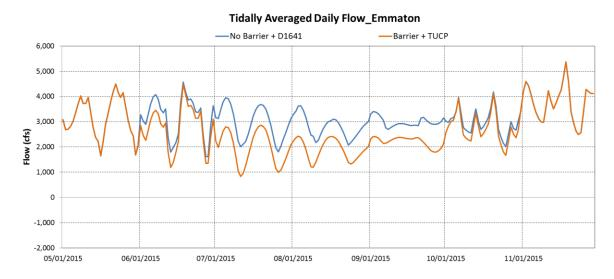


Figure 23. Forecasted flow at Emmaton, based on April 90% forecast from DSM2 models under TUCP conditions with the West False River Emergency Drought Barrier (red line) and without the barrier under D1641 compliance (blue line).

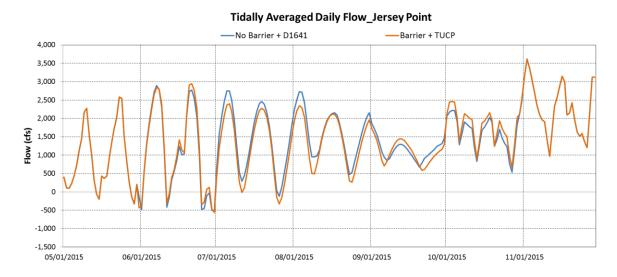
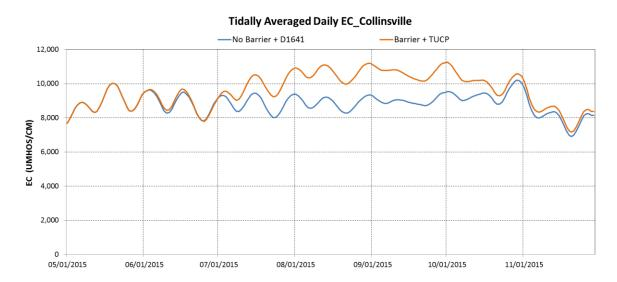
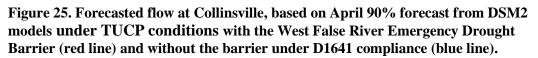


Figure 24. Forecasted flow at Jersey Point, based on April 90% forecast from DSM2 models under TUCP conditions with the West False River Emergency Drought Barrier (red line) and without the barrier under D1641 compliance (blue line).

Under these conditions, effects on Delta Smelt from changes in conductivity in the lower San Joaquin River are anticipated to be minor because they are within physiological tolerance ranges for salinity in which Delta Smelt are captured (Nobriga et al. 2008; Figure 13). With X2 positioned above the Sacramento-San

Joaquin confluence, it is possible that salinities downstream may reach levels that are less suitable for juvenile Delta Smelt and prevent substantial seaward movement to areas where the marine influence and larger water bodies maintain cooler water temperatures, although EC values at Collinsville (Figure 25) are projected to remain below levels at which 100% survival occurred in laboratory salinity tolerance studies (Komoroske et al. 2014).





#### Hydrodynamic Effects on Entrainment

The proposed modifications will result in lower outflows that may reduce survival of out-migrating juvenile Delta Smelt that are currently in the interior Delta. For example, lower flows increase migration time and increase exposure to degraded habitats and predators. However, the projected OMR flows are at minimum levels and therefore are not likely to directly result in substantial additional impacts over unmodified conditions. For smelt residing in the North Delta, reduced outflow, while limiting the available habitat and its quality, is not expected to result in increased risk of entrainment. There is a low level of uncertainty in this conclusion.

#### **Food Availability**

Prey availability is constrained by habitat use, which in turn affects what types of prey are encountered. Delta Smelt are visual feeders. They find and select individual prey organisms and their ability to see prey in the water is enhanced by turbidity (Baskerville-Bridges et al. 2004). Thus, Delta Smelt diets are largely comprised of small invertebrates (i.e., zooplankton) that inhabit the estuary's turbid, low-salinity, open-water habitats. Larval Delta Smelt have particularly restricted diets (Nobriga 2002). They do not feed on the full array of zooplankton

with which they co-occur and primarily consume three copepods: *Eurytemora affinis*, *Pseudodiaptomus forbesi*, and freshwater species of the family Cyclopidae, which inhabit the North Delta region. Further, the diets of Delta Smelt larvae are largely restricted to the larval stages of these copepods. As Delta Smelt grow larger their mouth gape increases and their swimming ability strengthens, enabling them to target larger copepods.

In the laboratory, a turbid environment (>25 Nephelometric Turbidity Units [NTU]) was necessary to elicit a first-feeding response in larval Delta Smelt (Baskerville-Bridges et al. 2000; Baskerville-Bridges 2004). Successful feeding seems to depend on a high density of food organisms and turbidity, and success increases with stronger light conditions (Baskerville-Bridges et al. 2000; Mager et al. 2004; Baskerville-Bridges et al. 2004). Variability of shallow and deep water habitat and resuspension of sediment due to wind and tidal action in the North Delta may buffer effects of the proposed modifications because much of the habitat in this region would remain suitable. Expectations for the North Delta contrast with the lower San Joaquin River where the upstream relocation of X2 may result in a greater proportion of the available habitat encompassing areas of high semi-aquatic vegetation and associated low turbidities. This could result in lower prey availability and higher predation rates on juvenile Delta Smelt. There is moderate level of uncertainty in this conclusion.

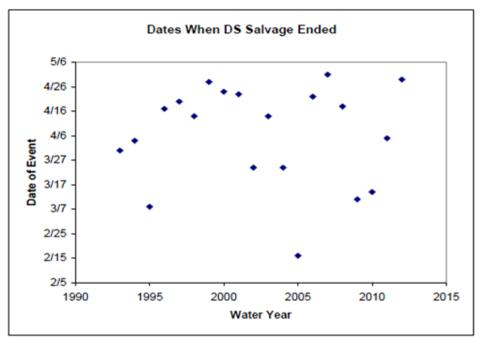
In addition to turbidity, changes in flow may affect residence time, which in turn may influence planktonic production. Lower flows are expected to increase hydraulic residence times, potentially resulting in improved planktonic production (Lucas et al. 2009). However, a specific effect is difficult to predict because benthic grazing can offset these benefits and hence the response of the food web to changes in flow is unclear. There is a high level of uncertainty about this conclusion.

#### **Summary of Delta Smelt Effects**

#### Adult Delta Smelt

If the recent SKT survey results reasonably reflect the current distribution of Delta Smelt, there is an absence of adult Delta Smelt in the central and south Delta (SKT #4). Entrainment of adults is unlikely to be a management issue for the rest of this year. Published analyses of a 13-year dataset of salvage records at the CVP/SWP fish collection facilities indicate that increased salvage of adult Delta Smelt at the CVP/SWP occurs when turbidities increase in the South Delta and Old and Middle River flows are highly negative (Grimaldo et al. 2009). Given the present low level of pumping and low turbidity in the South Delta, movement of remaining adults into areas of elevated entrainment risk is not expected. The salvage of adult Delta Smelt typically ends by May (Figure 26). After the onset of spawning, salvage of adults diminishes, with the regulatory

focus shifting to protection of larvae/juveniles by the end of March (as determined by water temperatures or biological triggers; FWS BO 2008).



# Figure 26. Dates of salvage for last adult Delta Smelt in water years (WY) 1993-2012<sup>10</sup>. Latest dates of adult Delta Smelt salvage in WY 2013-2015 were 3/25/13 in WY 2013, none salvaged in 2014, and 2/21/15 to date in WY 2015.

Some two-year-old fish survive through the summer to spawn the following year (Figure 27), but this is uncommon (2.3% to 9.3% of population in 2002 and 2003, respectively; Bennett 2005). Although the proportion of fish in this category is typically small, these age 1+ Delta Smelt produce more eggs than age 1 adults and have a disproportionate effect on the population (Bennett 2005). We hypothesize that these age 1+ fish will have a greater ability to move out of areas of poor habitat quality due to their size and broader salinity tolerance, and thus will be more likely to survive compared to juvenile Delta Smelt (discussed below). For these reasons the remainder of our discussion regarding Delta Smelt during the summer will focus on effects on larvae and juveniles.

<sup>&</sup>lt;sup>10</sup> Graph provided by Robert Fujimura, CDFW, on 1/14/13.

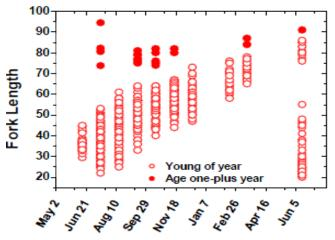


Figure 27. Length of young-of-year and 1+ adults determined from Otolith evaluations (n=876) in 1999-2000<sup>11</sup>

### Larval-Juvenile Delta Smelt

### San Joaquin River

The distribution of newly hatched larval Delta Smelt in the lower San Joaquin River is assumed to be similar to the distribution of adults, which are not currently present and therefore not at a high risk of entrainment. Recent larval survey results further support this assumption (see above). The entrainment risk of larval Delta Smelt produced in the lower San Joaquin River is expected to be moderated by the maintenance of Index OMR flows substantially less negative than -5000 cfs on a 14-day running average under the proposed action for the duration of the RPA action. There is potential that undetected larval Delta Smelt are located in the South Delta closer to the export facilities and these may be at a higher risk of entrainment. However, based on simulated fates of neutrally buoyant particles (Kimmerer and Nobriga 2008), any Delta Smelt southeast of Jersey Point in the Central/South Delta may be entrained at the south Delta export facilities even at minimum export levels. There is a low level of uncertainty about this conclusion.

Salvage of juvenile Delta Smelt during the summer and fall months is reported to be virtually non-existent (Table 8; CDFW Salvage data), as they do not use the South Delta as habitat during these months (Sommer et al. 2011).

<sup>&</sup>lt;sup>11</sup> Bennett 2005.

Facility	2008	2009	2010	2011	2012	2013	2014
CVP	6/20	6/23	5/21	N/A	6/23	6/8	5/13
SWP	7/5	6/30	6/8	N/A	6/28	6/17	5/3

 Table 8. Date of last juvenile Delta Smelt salvaged for water year<sup>12</sup>

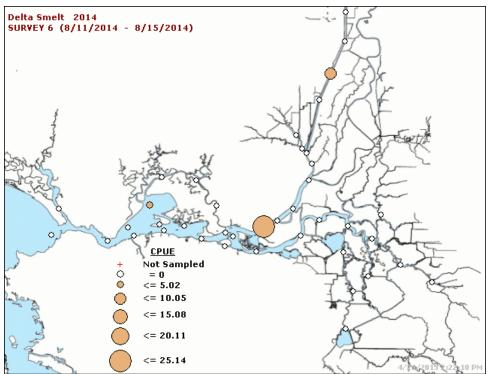


Figure 27. Townet Survey #6 Delta Smelt Distribution in mid-August<sup>13</sup> Catch per unit effort (CPUE) was the number of fish caught per 10,000 cubic meters of water sampled.

### Sacramento River/North Delta

Juvenile Delta Smelt during the summer period typically reside in the LSZ around X2, with a substantial portion of the population remaining in the North Delta (Sommer and Mejia 2013). The CDFW Summer Townet Survey (TNS) samples the distribution of Delta Smelt throughout the summer and early fall period, and in the summer of 2014 consistently detected Delta Smelt in both of these areas (Figure 27). It is thought that Delta Smelt in the Cache Slough Complex use deep water areas of Cache Slough and the Sacramento Deep Water Ship Channel as thermal refuges during high summer temperatures. Delta Smelt continue to feed and grow throughout summer months and begin to move upstream in early winter

<sup>&</sup>lt;sup>12</sup> Retrieved from

<sup>&</sup>lt;a href="http://www.dfg.ca.gov/delta/apps/salvage/SalvageExportCalendar.aspx">http://www.dfg.ca.gov/delta/apps/salvage/SalvageExportCalendar.aspx</a> on 4/24/15. <sup>13</sup> Retrieved from <a href="http://www.dfg.ca.gov/delta/projects.asp?ProjectID=TOWNET">http://www.dfg.ca.gov/delta/apps/salvage/SalvageExportCalendar.aspx</a> on 4/24/15.

during periods of increased outflow and high turbidities, which typically do not commence until December. There is no evidence that substantial upstream movement relative to the salt field occurs prior to this period (Sommer et al. 2011).

Juvenile Delta Smelt have the potential to be substantially affected by the proposed actions. The effects of changes in water quality in areas such as Liberty Island, Sacramento Deep Water Ship Channel, Lindsey and Cache Sloughs, are uncertain because the hydrology of this region is strongly driven by tidal effects during the months of the proposed action. However it is relatively likely that reduced inflow will result in a more upstream distribution of Delta Smelt, increasing the risk that they will be exposed to relatively high water temperatures (e.g., >25C). In laboratory temperature tolerance studies (Komoroske et al. 2014) juvenile Delta Smelt tolerated waters several degrees warmer than adults and post-spawn adults, and thus may be more resilient to temperatures between 25-28C than previously thought. Further, it is thought the Deep Water Ship Channel and Cache Slough may provide key thermal refuges that allow Delta Smelt to persist in the North Delta. Nonetheless, it is not known how long these refuges will persist under conditions of a sustained heat wave.

Delta Smelt have a strong positive association with the position of X2, with more downstream positions providing higher quality habitat (Feyrer et al. 2011). Under the proposed action, it is likely that summer Delta Smelt distributions will not be in areas optimal for growth and survival (Nobriga et al. 2008). In previous lowflow years, when water quality conditions became less tolerable for Delta Smelt in the Cache Slough Complex, the North Delta population appeared to have the capability to move downstream quickly towards the LSZ. It is likely, given the strongly tidal nature of the Cache Slough Complex, that Delta Smelt are able to ride these tidal flows and are capable of quickly escaping unfavorable habitat conditions in the North Delta. Under the current proposal, X2 would move further upstream. limiting potential downstream movement, although conditions without the modifications would also limit potential downstream movement. The proportion of the total population of Delta Smelt in the North Delta in summer appears to be highly variable (James Hobbs, UC Davis, unpublished data), but it can be substantial. There is a moderate level of uncertainty about the expected effects in the North Delta.

# **Biological Review of Longfin Smelt**

## Longfin Smelt Status and Distribution

In Bay Study trawls conducted during early January, 2015, the majority of adult Longfin Smelt were detected in Suisun Bay, the Confluence area, and the lower Sacramento River (Figure 28). By early April, the distribution was shifted westward, with catch occurring in San Pablo Bay and the Confluence area (Figure 29). No adult Longfin Smelt have been collected in salvage or in the Central or South Delta in the Bay Study sampling, from January-April 2015.

Fish surveys, including the Early Warning Monitoring that occurred at Jersey Point, and salvage suggest there were Longfin Smelt spawning in the West, North and South Delta this year (Figures 28 and 32). Based upon the most recent 20mm survey data the majority of juvenile Longfin Smelt appears to be distributed in the lower Sacramento near the confluence and in Montezuma Slough and with lower densities in near Franks Tract in the South Delta (Figures 30 and 31).

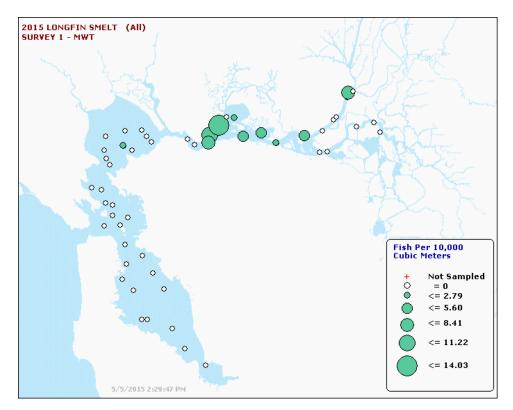


Figure 28. Distribution of adult Longfin Smelt in the Bay Study Midwater Trawl during January 2015.

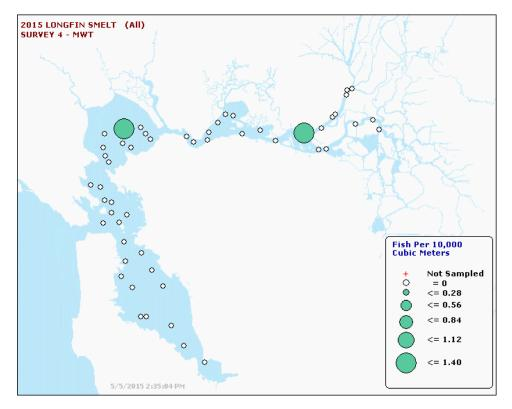


Figure 29. Distribution of adult Longfin Smelt in the Bay Study Midwater Trawl during April 2015.

Longfin Smelt larvae were detected at 4 of 12 Lower San Joaquin River (SJR) and South Delta sampling stations during Smelt Larva Survey #4, conducted February 17-19, 2015 (Figure 32). However, subsequent Smelt Larva Survey sampling indicated densities of Longfin Smelt larvae in the South Delta diminished in following weeks while densities increased in the lower SJR (Figure 33).

While larvae in these southern areas will be at risk of entrainment during operations due to their proximity to the export facilities, the minimal export levels should result in a low level of risk. In addition, larvae in the south Delta only represent approximately 3.5% of the total larval catch in SLS #6 east of Carquinez Straights based upon Catch Per Unit Effort (CPUE). Larvae were initially detected at the CVP and SWP salvage facilities, (on February 27 and March 3, respectively). Detection of age-0 Longfin Smelt in larval fish sampling at the facilities continued to be intermittent in March and increased to near daily detections during the latter half of April (Figure 34).

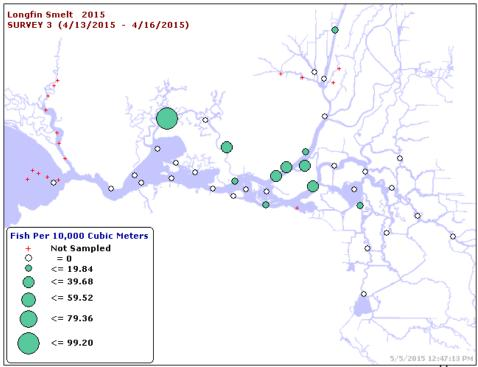


Figure 30. Longfin age-0 distribution from 20 mm survey #3<sup>14</sup>.

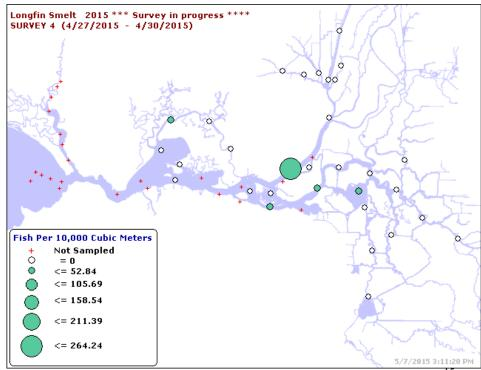


Figure 31. Longfin age-0 distribution from 20 mm survey #4<sup>15</sup>.

 <sup>&</sup>lt;sup>14</sup> Retrieved from <u>http://www.dfg.ca.gov/delta/data/</u> on 5/05/15
 <sup>15</sup> Retrieved from <u>http://www.dfg.ca.gov/delta/data/</u> on 5/07/15

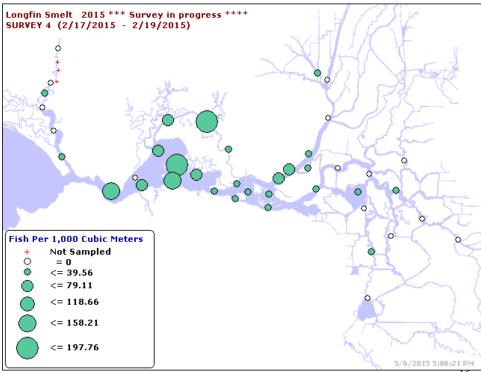
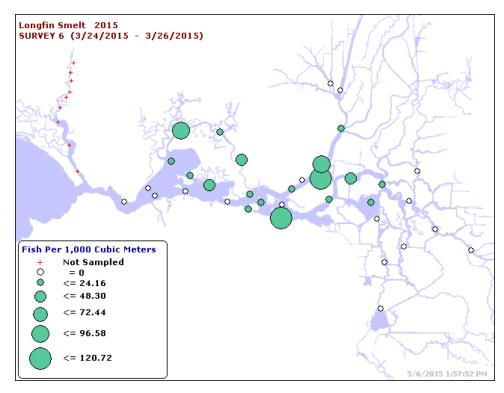


Figure 32. Longfin age-0 distribution from Smelt Larva survey #4<sup>16</sup>.



<sup>&</sup>lt;sup>16</sup> Retrieved from <u>http://www.dfg.ca.gov/delta/data/</u> on 5/05/15

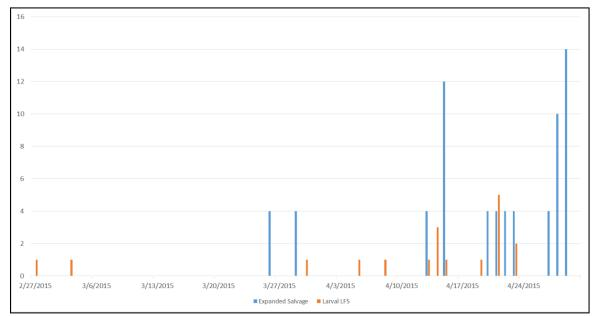


Figure 33. Longfin age-0 distribution from Smelt Larva survey #6<sup>17</sup>.

Figure 34. juvenile counts are expanded salvage, larval counts are raw sample numbers, water year 2015<sup>18</sup>.

# **Longfin Smelt Effects**

# Adult Longfin Smelt

In WY2015 no adult Longfin smelt were observed at the salvage facilities. Based on salvage data from WY1994 through WY2015 the first 5% of total yearly salvage typically occurs in early February, and salvage of any Longfin smelt prior to December occurred in only one year during the past 21 years (WY2001). Longfin smelt migration does not appear to correlate with any single environmental variable, and the population may have a more generalized seasonal migration response. Therefore, there is potential for some migration to occur during the end of the currently proposed action with or without the occurrence of any change in predicted environmental conditions, such as a large precipitation or flow event although the probability of a large migration event during the period of the proposed actions is low. There is a moderate level of certainty in this conclusion.

### Larval-Juvenile Longfin Smelt

Given the limited distribution of larvae and juveniles in the Central and South Delta, and the very low levels of projected exports, the proposed action will not substantially raise the entrainment risk of the Longfin Smelt population. The

<sup>&</sup>lt;sup>17</sup> Retrieved from <u>http://www.dfg.ca.gov/delta/data/</u> on 5/05/15

<sup>&</sup>lt;sup>18</sup> Retrieved from <u>http://www.dfg.ca.gov/delta/apps/salvage/Default.aspx</u> on 4/30/15

maximum change in daily tidal flow at Jersey Point resulting from the proposed actions is less than 500cfs, and for the majority of the period the change is less pronounced (Figure 17). Additionally, larval Longfin Smelt salvage has historically decreased as south Delta water temperatures rise in the spring months. Therefore salvage is likely to continue declining through the action period, and little increase in entrainment effects on BY2015 Longfin Smelt resulting from the proposed actions are expected. However, a demonstrated positive relationship between Longfin Smelt abundance and winter-spring Delta outflow (Kimmerer 2002; Rosenfeld and Baxter 2007) suggests reduced outflow in April under the proposed action will result in some reduction in overall abundance. Furthermore, the operation of West False River Emergency Drought Barrier has the potential to delay or inhibit westward migration of juvenile longfin that were in the Franks Tract area and regions further south. The modifications proposed are not likely to result in a substantial degradation of rearing habitat for Longfin Smelt over conditions that would be experienced in a dry year. There is a moderate level of certainty about this conclusion.

#### Summary of Effects on Longfin Smelt

Like other species, inhabiting the Delta, Longfin Smelt are likely to experience poor recruitment this year due to effects of the continuing drought. Low spawning and larval detection rates this year seem to support these predicted low survival rates. The reduction in outflow due to the proposed action may have some negative impact on Longfin spawning and recruitment, though this effect is hard to quantify given the already poor environmental conditions due to the drought.

# References

- Acuña, S., D.F. Deng, P. Lehman, and S. Teh. 2012. Sublethal dietary effects of *Microcystis* on Sacramento Splittail, *Pogonichthys macrolepidotus*. Aquatic Toxicology 110-111: 1-8.
- Arthur, J. F., M.D. Ball and S. Y. Baughman. 1996. Summary of federal and State water project impacts in the San Francisco Bay-Delta estuary, California. Pages 445-495 in J. T. Hollibaugh (editor) San Francisco Bay: the ecosystem. AAAS, San Francisco, CA.
- Barnard, D. 2015. Resident fish revisited: Black bass drought response. Presented at the Interagency Ecological Program 2015 Workshop, March 18-20, 2015, Folsom, CA.
- Bartholow, J. M. and J. Heasley. 2006. Evaluation of Shasta Dam scenarios using a salmon production model. U.S. Geological Survey, Reston, Virginia.
- Baskerville-Bridges, B., J.C. Lindberg and S.I. Doroshov. 2004. The effect of light intensity, alga concentration, and prey density on the feeding behavior of Delta Smelt larvae. Pages 219-228 in F. Feyrer, L.R. Brown, R.L. Brown and J.J. Orsi, eds. Early life history of fishes in the San Francisco Estuary and watershed. American Fisheries Society Symposium 39, Bethesda, MD, USA.
- Baskerville-Bridges, B., J.C. Lindberg, J.V. Eenennaam and S. Doroshov. 2000. Contributed Paper to the IEP: Progress and development of Delta Smelt culture, Year-end report 2000. IEP Newsletter 14(1): 24-30. Available on the internet at <http://www.water.ca.gov/iep/newsletters/2001/IEPNewsletterWinter2001. pdf#page=24>.
- Bennett, W.A. 2005. Critical assessment of the Delta Smelt population in the San Francisco Estuary, California. San Francisco Estuary and Watershed Science 3(2). Available on the internet at <a href="http://repositories.cdlib.org/jmie/sfews/vol3/iss2/artl">http://repositories.cdlib.org/jmie/sfews/vol3/iss2/artl</a>.
- Bennett, W.A., Kimmerer, W.J., Burau, J.R. 2002. Plasticity in vertical migration by native and exotic fishes in a dynamic low-salinity zone. Limnology and Oceanography 47:1496-1507.
- Carter, K. 2005. The Effects of Dissolved Oxygen on Steelhead Trout, Coho Salmon, and Chinook Salmon Biology and Function by Life Stage. Report

for California Regional Water Quality Control Board, North Coast Region, August 2005.

- Cramer Fish Sciences. 2010. A Revised Sacramento River Winter Chinook Salmon Juvenile Production Model. Prepared for NOAA. 30 p.
- Deng, X., J.P. Van Eenennaam, and S.I. Doroshov. 2002. Comparison of early life stages and growth of green sturgeon and white sturgeon. Pages 237-248 in W. Van Winkle, P.J. Anders, D.H. Secor, and D.A. Dixon, editors. Biology, management, and protection of North American sturgeon. American Fisheries Society, Symposium 28, Bethesda, Maryland.
- Department of Water Resources (DWR) 2015. Biological Assessment Of Potential Effects On Listed Fishes From The Emergency Drought Barrier Project. April 24. Prepared by ICF International (ICF 00208.14.) Sacramento, CA. Prepared for AECOM, Sacramento, CA.
- Feyrer, F., K. Newman and M.L. Nobriga. 2011. Modeling the effects of future outflow on the abiotic habitat of an imperiled estuarine fish. Estuaries and Coasts 34:120-128.
- Feyrer, F., M.L. Nobriga and T. R. Sommer. 2007. Multi-decadal trends for three declining fish species: habitat patterns and mechanisms in the San Francisco Estuary, California, USA. Canadian Journal of Fisheries and Aquatic Sciences 64:723-734.
- Grimaldo, Lenny F., Ted Sommer, Nick Van Ark, Gardner Jones, Erika Holland, Peter Moyle, Bruce Herbold, and Pete Smith. 2009. Factors affecting fish entrainment into massive water diversions in a freshwater tidal estuary: Can fish losses be managed? North American Journal of Fisheries Management 29:1253-1270, 2009.
- Hammock, B. 2015. Nutritional status and fecundity of Delta Smelt in the San Francisco Estuary. Presented at the Interagency Ecological Program 2015 Workshop, March 18-20, 2015, Folsom, CA. Hasenbein, M. 2015a. Physiological stress responses to turbidity in larval Delta Smelt. Presented at the Interagency Ecological Program 2015 Workshop, March 18-20, 2015, Folsom, CA.
- Hasenbein, M. 2015a. Physiological stress responses to turbidity in larval Delta Smelt. Presented at the Interagency Ecological Program 2015 Workshop, March 18-20, 2015, Folsom, CA.
- Hasenbein, S. 2015b. Direct and indirect effects of herbicide mixtures on primary and secondary productivity. Presented at the Interagency Ecological Program 2015 Workshop, March 18-20, 2015. Folsom, CA.

- Hobbs, J. 2015. Delta smelt in drought: Growth and life history. Presented at the Interagency Ecological Program 2015 Workshop, March 18-20, 2015, Folsom, CA.
- Israel, J.A., M. Thomas, R. Corwin, A. Hearn, R. Chase, and A.P. Klimley. 2010. "Implications of seasonal migration impediments on green sturgeon in the Sacramento River" Bay-Delta Science Conference, Sacramento CA.
- Jassby, A.D., W.J. Kimmerer, S.G. Monismith, C. Armor, J.E. Cloern, T.M. Powell, J.R. Schubel and T.J. Vendlinski. 1995. Isohaline position as a habitat indicator for estuarine populations. Ecological Applications 5(1): 272-289.
- Jeffries, K. 2015. The effects of water temperature on Longfin Smelt and Delta Smelt. Presented at the Interagency Ecological Program 2015 Workshop, March 18-20, 2015, Folsom, CA.
- Kimmerer, W. J., and M. L. Nobriga. 2008. Investigating Particle Transport and Fate in the Sacramento-San Joaquin Delta Using a Particle Tracking Model. San Francisco Estuary and Watershed Science 6(1).
- Kimmerer, W.J. 2004. Open water processes of the San Francisco Estuary: from physical forcing to biological processes. San Francisco Estuary and Watershed Science. Available on the internet at <a href="http://repositories.cdlib.org/jmie/sfews/vol2/iss1Iart1">http://repositories.cdlib.org/jmie/sfews/vol2/iss1Iart1</a>>.
- Kimmerer, W. J. 2002. Effects of freshwater flow on abundance of estuarine organisms: physical effects or trophic linkages? Marine Ecology Progress Series 243:39–55.
- Komoroske, L.M., R.E. Connon, J. Lindberg, B.S. Cheng, G. Castillo, M. Hasenbein and N.A. Fangue. 2014. Ontogeny influences sensitivity to climate change stressors in an endangered fish. Conservation Biology 2:doi:10.1093/conphys/cou008.
- Lehman, P. 2015. Response of *Microcystis* to Drought. Presented at the Interagency Ecological Program 2015 Workshop, March 18-20, 2015. Folsom, CA.
- Lucas, L.V., J.K. Thompson, and L.R. Brown. 2009. Why are diverse relationships observed between phytoplankton biomass and transport time? Limnology and Oceanography 54:381–390.

- Merz, J. E., S. Hamilton, P. S. Bergman, and B. Cavallo. 2011. Spatial perspective for Delta Smelt: a summary of contemporary survey data. California Fish and Game 97(4):164-189.
- Moyle, P.B. 2002. Inland fishes of California. University of California Press, Berkeley and Los Angeles, California.
- Murillo, D., and M. W. Cowin. 2015. Letter (dated March 24, 2015) from David Murillo (U.S. Bureau of Reclamation) and Mark W. Cowin (Department of Water Resources) to Mr. Thomas Howard (State Water Resources Control Board). Subject: Request a modification of the Revised Order that Approved a Temporary Urgency Change in License and Permit Terms and Conditions Requiring Compliance with Delta Water Quality Objectives in Response to Drought Conditions (dated March 5, 2015).
- National Marine Fisheries Service. 2009. Biological and Conference Opinion on the Long-Term Operations of the Central Valley Project and State Water Project. Central Valley Office, Sacramento, CA.
- National Marine Fisheries Service. 2011. Amended Biological and Conference Opinion on the Long-Term Operations of the Central Valley Project and State Water Project. Central Valley Office, Sacramento CA.
- National Marine Fisheries Service. 2014a. Letter from Mr. William Stelle to Mr. David Murillo. Interim Contingency Plan for March pursuant to Reasonable and Prudent Alternative Action I.2.3.C of the Biological and Conference Opinion on the Coordinated Long-term Operation of the Central Valley Project and State Water Project, CA.
- National Marine Fisheries Service. 2014b. Letter from Ms. Maria Rea to Mr. Paul Fujitani Central Valley Office, Sacramento CA. Subject: Old and Middle River Index Demonstration Project. Central Valley Office, Sacramento CA.
- National Marine Fisheries Service. 2009. Biological and Conference Opinion on the Long-Term Operations of the Central Valley Project and State Water Project. Southwest Region, Long Beach, CA. June 4.
- Nobriga, M. L., T. R. Sommer, F. Feyrer, and K. Fleming. 2008. Long-term trends in summertime habitat suitability for Delta Smelt (*Hypomesus transpacificus*). San Francisco Estuary and Watershed Science 6(1).
- Nobriga, M.L. 2002. Larval Delta Smelt diet composition and feeding incidence: environmental and ontogenetic influences. California Department of Fish and Wildlife 88:149-164.

- Rosenfield, J.A. and R. D. Baxter (2007): Population dynamics and distribution patterns of Longfin Smelt in the San Francisco Estuary. Transactions of the American Fisheries Society 136(6):1577-1592.
- Sommer, T., F. Mejia, M. Nobriga, F. Feyrer, and L. Grimaldo. 2011. The spawning migration of Delta Smelt in the Upper San Francisco Estuary. San Francisco Estuary and Watershed Science 9:2.
- Sommer, T. and F. Mejia. 2013. A place to call home: A synthesis of Delta Smelt habitat in the Upper San Francisco Estuary. San Francisco Estuary and Watershed Science 11:2.
- State Water Resource Control Board. 2014. March 18, 2014, Order modifying an Order that approved a temporary urgency change in license and permit terms and conditions requiring compliance with delta water quality objectives in response to drought conditions. State of California, California Environmental Protection Agency. 20 p.

Available on the internet at

<http://www.waterboards.ca.gov/waterrights/water\_issues/programs/droug ht/docs/20140409\_revised\_tucp\_order.pdf>

Radtke, L.D. 1966. Distribution of smelt, juvenile sturgeon and starryflounder in the Sacramento – San Joaquin Delta. Pp. 115-119 in Turner, S.L. and D.W. Kelley (Eds.), Ecological Studies of the Sacramento - San Joaquin Delta, Part II. California Department of Fish & Game, Fish Bulletin, 136.

United States Bureau of Reclamation (USBR). 2015a. Email from Mr. Ron Milligan to Mr. Tom Howard. Re: April Sacramento River Temperature Modeling. Attachment 3. Available at: http://www.waterboards.ca.gov/waterrights/water\_issues/programs/drought /tucp.shtml.

- United States Bureau of Reclamation (USBR ). 2015b. Drought monitoring and assessment report. Brood Year 2013 winter-run Chinook Salmon drought operation and monitoring assessment. Report. Mid-Pacific Region, Sacramento CA. March 2015.
- United States Bureau of Reclamation (USBR). 2015c. Initial Hindcast of Temperature Performance Sacramento River 2014. Report to State Water Resources Control Board. March 2015. Prepared by Mid-Pacific Region, Central Valley Operations Office.
- United States Bureau of Reclamation (USBR ). 2015d. Letter from Mr. Ron Milligan to Mrs. Maria Rea. Contingency Plan for Water Year (WY) 2015 Pursuant to Reasonable and Prudent Alternative (RPA) Action 1.2.3.C of the

2009 Coordinated Long-term Operation of the Central Valley Project (CVP) and State Water Project (SWP) Biological Opinion (NMFS 2009 BiOp). Attachment 2.

- United States Bureau of Reclamation (USBR ). 2014. Letter from Mr. Ron Milligan to Mrs. Maria Rea. Contingency Plan for Water Year (WY) 2014 Pursuant to Reasonable and Prudent Alternative (RPA) Action 1.2.3.C of the 2009 Coordinated Long-term Operation of the Central Valley Project (CVP) and State Water Project (SWP) Biological Opinion (NMFS 2009 BiOp).
- United States Fish and Wildlife Service (USFWS). 1999. Effects of temperature on early-life survival of Sacramento River fall-and winter-run Chinook salmon. Final Report.
- U.S Bureau of Reclamation. 2014a. Letter from Mr. Paul Fujitani to Mrs. Maria Rea. Re: Contingency Plan for February pursuant to Reasonable and Prudent Alternative (RPA) Action I.2.3.C of the 2009 Coordinated Longterm Operation of the Central Valley Project (CVP) and State Water Project (SWP) Biological Opinion (2009 BiOp). Mid-Pacific Region, Sacramento CA.
- U.S Bureau of Reclamation. 2014b. Letter from Ms. Susan Fry to Ms. Maria Rea. Re: Interim Contingency Plan for March pursuant to Reasonable and Prudent Alternative (RPA) Action I.2.3.C of the 2009 Coordinated Longterm Operation of the Central Valley Project (CVP) and State Water Project (SWP) Biological Opinion (2009 BiOp). Mid-Pacific Region, Sacramento CA.
- U.S Bureau of Reclamation. 2014c. Letter from Mr. Paul Fujitani to Ms. Maria Rea. Subject: Implementation of Old and Middle River Index Demonstration Project. Mid-Pacific Region, Sacramento CA
- U.S. Fish and Wildlife Service. 2014a. Biological Opinion on the California Department of Water Resources 2014 Georgiana Slough Floating Fish Guidance System Project, Sacramento County, California (Corps File SPK-2013-00815). February 11. Sacramento, CA: San Francisco Bay-Delta Fish and Wildlife Office, U.S. Fish and Wildlife Service.
- U.S. Fish and Wildlife Service. 2014b. Letter from Mr. Michael Chotkowski to Mr. David Murillo. Subject: Implementation of Old and Middle River Index Demonstration Project. Sacramento CA.
- U.S. Fish and Wildlife Service. 2008. Formal Endangered Species Act Consultation on the Proposed Coordinated Operations of the Central Valley

Project (CVP) and State Water Project (SWP), Service File No. 81420-2008-F-1481-5. Available on the internet at <a href="http://www.fWs.gov/sfbaydelta/ocap/>">http://www.fWs.gov/sfbaydelta/ocap/></a>.

Wagner, R.W. 2012. Temperature and tidal dynamics in a branching estuarine system. PhD dissertation. Berkeley: University of California. 78 pp. Available on the internet at <https://escholarship.org/uc/item/1wd050xm#page-86>